# **BOARD MEETING OF JULY 18, 2011**

C. Kent Conine, Chair



Tom Gann, Vice-Chair Leslie Bingham Escareño, Member Lowell Keig, Member Juan Muñoz, Member J. Paul Oxer, Member

# TEXAS DEPARTMENT OF HOUSING AND COMMUNITY AFFAIRS BOARD MEETING

#### AGENDA

9:00 a.m. July 18, 2011

Capitol Extension Auditorium 1500 North Congress Ave. Austin, TX

# CALL TO ORDER, ROLL CALL CERTIFICATION OF QUORUM

Kent Conine, Chairman

#### PUBLIC COMMENT

The Board will solicit Public Comment at the beginning of the meeting and will also provide for Public Comment on each agenda item after the presentation made by the department staff and motions made by the Board.

#### **CONSENT AGENDA**

Items on the Consent Agenda may be removed at the request of any Board member and considered at another appropriate time on this agenda. Placement on the Consent Agenda does not limit the possibility of any presentation, discussion or approval at this meeting. Under no circumstances does the Consent Agenda alter any requirements under Chapter 551 of the Texas Government Code, Texas Open Meetings Act.

Various action items below, (including consent agenda items and other items) relating to awards under different programs list specific applicants by name. These lists are informational and do not limit the Board's ability to take action with respect to others under the specific program award action items.

#### Item 1: Approval of the following items presented in the Board materials:

#### Community Affairs

 a) Presentation, Discussion, and Possible Action on Approving Program Year 2011 Emergency Shelter Grant Program awards Brooke Boston DED Community Based Programs

#### Requests for Proposals

 Authorize and direct the Executive Director to Move Forward with the Procurement of a Provider to Perform a Phase 2 Analysis of Impediments (AI) to Fair Housing Choice for the State of Texas through a Request for Proposal (RFP)

#### Multifamily Division Items - Housing Tax Credit Program

c) Presentation, Discussion, and Possible Action regarding of Housing Tax Credit Amendments

Robbye Meyer Dir. Multifamily

10709 San Elizario Palms San Elizario

HOME

d) Presentation, Discussion, and Possible Action to Ratify HOME Program Reservation System

Jeannie Arellano

Dir. HOME

- d) Presentation, Discussion, and Possible Action to Ratify HOME Program Reservation System Participants approved by the Executive Director
- e) Presentation, Discussion, and Possible Action to publish proposed amendments to the rule for the HOME Program, 10 TAC Chapter 53, Subchapters B, C, and D for public comment and publication in the *Texas Register*

#### **ACTION ITEMS**

#### Item 2: Multifamily Division Items – Tax Credit Program:

Robbye Meyer Dir. Multifamily

a) Presentation, Discussion, and Possible Action of Challenges Made in Accordance with §49.(10)(e) of the 2011 Qualified Allocation Plan and Rules (QAP) Concerning 2011 Housing Tax Credit (HTC) Applications

#### Item 3: Appeals:

a) Presentation, Discussion, and Possible Action on Multifamily Program Appeals:

Robbye Meyer Dir. Multifamily

11033	American GI Forum Village I & II	Robstown
11037	Spring Terrace	Spring
11045	Lexington Vista	Corpus Christi
11046	Buckhorn Place	Huntsville
11048	La Privada	Edinburg
11049	Palisades at Inwood	Houston
11050	Palm Gardens Apts.	Corpus Christi
11051	Sweetwater Bend	Galveston
11056	St. Paul Apartments	Dallas
11057	The Mercer	Bryan
11065	Robinson Seniors	Robinson
11066	Anson Park III	Abilene
11074	The Villas at Tuscany	Lubbock
11076	Saddlebrook Apts.	Burkburnett
11087	Tidwell Lakes Ranch	Spring
11090	Sutton Oaks II	San Antonio
11094	Mariposa at Hwy. 6	Bryan
11097	RoseHill Ridge	Texarkana
11140	Villas of Giddings	Giddings
11142	Veteran's Place	Dallas
11156	Montabella Senior	San Antonio
11157	Andalusia Pointe	Combes
11169	Merritt Bryan Station Senior Village	Bryan
11178	Esperanza Cove Senior Apts.	Fort Worth
11195	Stonebridge of Lubbock	Lubbock
11214	Cobblestone Village	Bryan
11216	The Sierra on Pioneer Road	Mesquite
11232	River Valley Apartments	Harlingen
11237	Summercrest Senior Development	San Angelo
11241	Park Hudson Senior	Bryan

Appeals Timely Filed

Presentation, Discussion, and Possible Action on Tax Credit Assistance Program Appeals:

Tom Gouris DED Housing Programs

Appeals Filed Timely

c) Presentation, Discussion and Possible Action on Neighborhood Stabilization Program Appeals:

Appeals Filed Timely

d) Presentation, Discussion, and Possible Action on HOME Program Appeals:

Tom Gouris DED Housing Programs

Appeals Filed Timely

e) Presentation, Discussion, and Possible Action on Underwriting Appeals:

Brent Stewart Dir. REA

Appeals Filed Timely

#### **EXECUTIVE SESSION**

The Board may go into Executive Session (close its meeting to the public):

Kent Conine, Chairman

The Board may go into Executive Session Pursuant to Texas Government Code §551.074 for the purposes
of discussing personnel matters including to deliberate the appointment, employment, evaluation,
reassignment, duties, discipline, or dismissal of a public officer or employee;

- 2. Pursuant to Tex. Gov't. Code, §551.071(1) to seek the advice of its attorney about pending or contemplated litigation or a settlement offer, including:
  - a) The Inclusive Communities Project, Inc. v. Texas Department of Housing and Community Affairs, et al filed in federal district court, Northern District of Texas
  - b) Claim of Gladys House filed with the EEOC;
  - c) Heston Emergency Housing, LP and Naji Al-Fouzan vs. Texas Department of Housing and Community Affairs, Michael Gerber, Martin Rivera, Jr., Marisa Callan, and Timothy Irvine; Civil Action No. H-11-1121 in the United States District Court for the Southern District of Texas, Houston Division
- 3. Pursuant to Tex. Gov't. Code, §551.071(2) for the purpose of seeking the advice of its attorney about a matter in which the duty of the attorney to the governmental body under the Texas Disciplinary Rules of Professional Conduct of the State Bar of Texas clearly conflicts with this Tex. Gov't. Code, Chapter 551; or
- 4. Pursuant to Tex. Gov't. Code, §551.072 to deliberate the possible purchase, sale, exchange, or lease of real estate because it would have a material detrimental effect on the Department's ability to negotiate with a third person.

#### **OPEN SESSION**

If there is an Executive Session, the Board will reconvene in Open Session. Except as specifically authorized by applicable law, the Board may not take any actions in Executive Session

Kent Conine, Chairman

#### **ADJOURN**

To access this agenda & details on each agenda item in the board book, please visit our website at <a href="https://www.tdhca.state.tx.us">www.tdhca.state.tx.us</a> or contact Nidia Hiroms, 512-475-3934; TDHCA, 221 East 11th Street, Austin, Texas 78701, and request the information. Individuals who require auxiliary aids, services or sign language interpreters for this meeting should contact Gina Esteves, ADA Responsible Employee, at 512-475-3943 or Relay Texas at 1-800-735-2989 at least two days before the meeting so that appropriate arrangements can be made. Non-English speaking individuals who require interpreters for this meeting should contact Nidia Hiroms, 512-475-3934 at least three days before the meeting so that appropriate arrangements can be made.

Personas que hablan español y requieren un intérprete, favor de llamar a Jorge Reyes al siguiente número (512) 475-4577 por lo menos tres días antes de la junta para hacer los preparativos apropiados.

#### COMMUNITY AFFAIRS DIVISION BOARD ACTION REQUEST July 18, 2011

Presentation, Discussion, and Possible Action on Approving Program Year 2011 Emergency Shelter Grant Program awards

#### **Recommended Action**

Approve the Emergency Shelter Grants Program (ESGP) Awards for Program Year 2011. Based on the Department's scoring and ranking of the 2011 ESGP applications, staff recommends that the Board approve the staff recommendations. A total of 44 applicants are recommended to receive funding totaling \$4,916,877, which includes \$4,000 in State administrative funds which must be shared with awardees that are units of local government. The Department has been notified by U.S. Department of Housing and Urban Development (HUD) to expect \$2,013,779 in additional funds to be awarded under the new Emergency Solutions Grant Program later in the program year. Because of the short time frame under which HUD historically requires these funds to be awarded, it is likely, based on any HUD rules or guidance on such future allocations, that staff may seek additional delegation of authority to administer those funds.

**RESOLVED,** that the 2011 Emergency Shelter Grants Program (ESGP) Awards totaling \$4,916,877 be and they hereby are approved as presented to this meeting.

#### **Background**

The Emergency Shelter Grants Program (ESGP) is funded by the U.S. Department of Housing and Urban Development (HUD). For Program Year 2011 the Department expects to receive total funding in the amount of \$5,171,449, of which 95%, or \$4,912,877, is available to be awarded. The State will retain \$258,572 for State administration and share \$4,000 of these funds with awardees that are units of local government. HUD requires that the Department commit ESGP grant awards within 65 days of official notification.

HUD will award the State an additional \$2,013,779 later this year, under separate regulations. Depending on any HUD rules or guidance on such future allocations and because of the short timeline that HUD historically requires these funds be awarded, staff may seek additional delegation of authority to administer those funds.

On November 10, 2010, the Department released a Notice of Funding Availability (NOFA) notifying prospective applicants of the availability of ESGP funds for Program Year 2011. Applications were due on January 6, 2011. The Department received 104 applications from the 13 Service Regions. The available funds were distributed to each region based on each region's allocation. Applicants were chosen based on a standardized scoring instrument that evaluated and scored eligible proposals. The attached table reflects all applications and denotes the recommended awardees, their original request and the recommended award amount. Funds that

were unallocated in a particular region were reallocated to applicants in the regions with funding below \$250,000.

The Emergency Shelter Grants Program is a limited program designed to provide additional resources and operational support to agencies assisting homeless individuals and families and those who may become homeless. Successful applicants must provide a match of 100% of the ESGP award.

		Final	Requested	
Region	Applicant Name	Score	Amount	<b>Award Amount</b>
Region 1				
1	Panhandle Crisis Center, Inc.	846.00	\$78,701	\$78,701
1	Women's Protective Services of Lubbock, Inc.	709.00	\$104,350	\$100,000
1	City of Amarillo	644.00	\$151,150	\$0
1	The Salvation Army - Lubbock	638.00	\$100,000	\$0
1	South Plains Community Action Association	345.00	\$100,000	Ineligible***
1	Subtotal			\$178,701
Region 2				
2	First Step of Wichita Falls, Inc.	524.00	\$50,000	Ineligible**
2	Subtotal			\$0
Region 3				
	City of Irving	769.00	\$300,000	Ineligible**
	The Salvation Army - Start Program	754.00	\$98,750	\$98,750
	Grayson County Juvenile Alternative, Inc. dba North		. ,	, ,
3	Texas Connection	724.00	\$599,988	\$599,988
	Mission Granbury, Inc.	698.00	\$93,755	\$93,755
	Johnson County Family Crisis Center	608.00	\$100,000	\$100,000
	Presbyterian Night Shelter	593.00	\$100,000	\$100,000
	Hope, Inc.	575.00	\$89,800	\$89,800
	SafeHaven of Tarrant County	566.00	\$100,000	\$51,950
	City of Dallas City of Dallas	538.00	\$400,000	Ineligible***
	Christian Community Action	520.00	\$100,000	Ineligible***
	Daniel's Den, Inc.	519.00	\$44,085	Ineligible***
	Denton Co Friends of the Family Inc.	510.00	\$100,000	Ineligible***
	The Salvation Army - Denton Corps	498.67	\$100,000	Ineligible***
3	Arlington Life Shelter	492.00	\$100,000	Ineligible***
3	The Salvation Army - Arlington Family Life Center	492.00	\$100,000	Ineligible***
3	City of Plano	481.00	\$200,000	Ineligible***
3	Promise House, Inc.	473.00	\$100,000	Ineligible***
2	The Salvation Army - Carr P. Collins Social Service	440.00	¢02.200	Inaligible***
	Center	440.00	\$93,200	Ineligible***
3	Subtotal			\$1,134,243
Region 4				
4	East Texas Crisis Center	734.00	\$100,000	\$100,000
	Shelter Agencies For Families in East Texas, Inc.	639.00	\$60,000	\$60,000
4	The Salvation Army - Tyler	625.00	\$100,000	\$100,000

		Final	Requested	
Region	Applicant Name	Score	Amount	Award Amount
_	Sabine Valley Regional MHMR Center Center	624.00	\$51,359	\$0
4	Randy Sams' Outreach Shelter, Inc.	581.00	\$98,999	\$0
			, ,	, -
4	Subtotal			\$260,000
Region 5				
5	Love Inc. of Nacogdoches	756.00	\$100,000	\$100,000
5	Women's Shelter of East Texas	576.33	\$35,820	\$35,820
5	Port Cities Rescue Mission Ministries	536.00	\$100,000	\$0
5	The Salvation Army - Beaumont	460.00	\$79,752	Ineligible***
5	Subtotal			\$135,820
Region 6				
	Montrose Counceling Center, Inc.	712.00	\$100,000	\$100,000
	Matagorda County Women's Crisis Center, Inc.	712.00	\$99,970	\$99,970
	Westside Homeless Partnership	676.00	\$100,000	\$100,000
	Bread of Life, Inc.	658.33	\$247,840	\$190,940
	Humble Area Assistance Ministries	647.00	\$100,000	\$100,000
	SEARCH Homeless Services	646.00	\$400,000	\$400,000
	Northwest Assistance Ministries	636.00	\$100,000	\$80,374
	Houston Area Women's Center	623.00	\$100,000	\$0
	The Bridge Over Troubled Waters, Inc.	622.00	\$77,425	\$0
	Bay Area Homeless Services, Inc.	618.00	\$94,237	\$0
	Harris County Community Services Department	606.33	\$100,000	\$0
	Covenant House Texas	594.00	\$99,720	\$0
	Memorial Assistance Ministries	583.00	\$100,000	\$0
	The Women's Home	581.00	\$95,150	\$0
	Wellsprings Village	567.33	\$100,000	\$0
	The Children's Center Inc.	553.00	\$100,000	\$0
	Bay Area Turning Point	546.67	\$61,450	\$0
	Harmony House, Inc.	538.00	\$100,000	\$0
	Fort Bend County Women's Center	515.00	\$95,036	\$0
	New Hope Counceling Center	481.67	\$199,991	Ineligible***
	Santa Maria Hostel, Inc.	480.33	\$99,981	Ineligible***
	Houston Area Urban League	473.00	\$100,000	Ineligible***
	Star of Hope Mission	461.67	\$100,000	Ineligible***
	Montgomery County Women's Center	237.00	\$44,315	Ineligible***
6	Elnita McClain Transitional Women's Center	-22.00	\$100,000	Ineligible**
6	Subtotal			\$1,071,284
Region 7	<u> </u>			
	Advocacy Outreach	819.00	\$100,000	\$100,000
7	Youth and Family Alliance dba Lifeworks	714.00	\$100,000	\$100,000

		Final	Requested	
Region	Applicant Name	Score	Amount	<b>Award Amount</b>
	Safe Place - Travis County Domestic Violence &			
7	Sexual Assault Survival Center	710.33	\$80,000	\$80,000
7	Caritas of Austin	606.00	\$100,000	\$0
7	Williamson-Burnet County Opoprtunities, Inc.	595.00	\$60,000	\$0
7	Highland Lakes Family Crisis Center	575.33	\$60,000	\$0
	Bastrop County Women's Shelter, dba Family Crisis			
7	Center	558.33	\$91,803	Ineligible**
	Community Action Inc of Hays, Caldwell and Blanco			
7	County	522.67	\$150,000	Ineligible**
7	Subtotal			\$280,000
Region 8				
8	Families In Crisis, Inc.	735.00	\$99,980	\$99,980
	Twin City Mission, Inc.	668.00	\$89,273	\$89,273
	Family Abuse Center	659.33	\$99,959	\$85,031
8	Faith Mission and Help Center, Inc.	588.00	\$99,765	\$0
8	The Salvation Army - Waco	545.67	\$100,000	\$0
	,			•
8	Subtotal			\$274,284
Region 9				
9	Seton Home	774.00	\$100,000	\$100,000
9	Family Violence Prevention Services, Inc.	688.00	\$100,000	\$100,000
9	*Bexar County	686.00	\$100,000	\$100,000
9	The Salvation Army - San Antonio	658.00	\$100,000	\$100,000
9	The Salvation Army - Kerrville	555.00	\$99,997	\$0
9	San Antonio Metropolitan Ministry, Inc.	520.00	\$500,000	Ineligible***
9	St Peter - St. Joseph Children's Home	441.00	\$100,000	Ineligible***
9	Subtotal			\$400,000
Region 1	0			
10	Mid-Coast Famiy Services, Inc.	854.00	\$99,999	\$99,999
10	The Salvation Army - Corpus Christi	674.00	\$100,000	\$100,000
10	Corpus Christi Hope House, Inc.	652.00	\$97,514	\$0
10	Women's Shelter of South Texas	638.00	\$99,996	\$0
10	Corpus Christi Metro Ministries, Inc.	518.00	\$100,000	Ineligible***
10	Subtotal			\$199,999
Region 1	1			
11	Family Crisis Center	697.00	\$94,559	\$94,559
11	Catholic Charities of the Rio Grande Valley	654.00	\$100,000	\$100,000

		Final	Requested			
Region	Applicant Name	Score	Amount	Award Amount		
11	The Bishop Enrique San Pedro Ozanam Center, Inc.	620.00	\$100,000	\$100,000		
11	Wintergarden Women Shelter	595.00	\$99,332	\$99,332		
11	Loaves & Fishes of the Rio Grande Valley, Inc.	578.00	\$100,000	\$100,000		
11	The Salvation Army - McAllen	548.00	\$99,780	\$99,780		
11	Providence Ministry Corp. dba La Posada Providencia	479.00	\$98,058	Ineligible***		
11	South Texas Adult Resource and Training Center	462.00	\$99,965	Ineligible***		
11	Starr County	0.00	\$125,000	Ineligible**		
11	Subtotal			\$593,671		
Region 1	2					
12	The Salvation Army - Big Spring	585.00	\$50,000	\$50,000		
12	The Salvation Army - Odessa	530.00	\$75,000	\$75,000		
12	Subtotal			\$125,000		
Region 1						
-	La Posada Home, Inc.	745.00	\$99,875	\$99,875		
	Center Against Family Violence, Inc.	652.00	\$60,000	\$60,000		
	El Paso Center for the Children	597.00	\$100,000	\$100,000		
13	Sin Fronteras Organizing Project, Inc.	580.00	\$150,000	\$0		
13	El Paso Human Services, Inc.	564.00	\$99,030	\$0		
	Opportunity Center for the Homeless	547.00	\$100,000	\$0		
	El Paso County	543.00	\$100,000	\$0		
<b>_</b>	Child Crisis Center of El Paso	536.00	\$60,000	\$0		
13	International AIDS Empowerment	510.00	\$89,000	Ineligible***		
13	Dame La Mano Crisis Emegency Center Inc.	422.00	\$100,000	Ineligible***		
13	Subtotal			\$259,875		
	TOTALS		\$11,872,710	\$4,912,877 \$4,000		
	* State administrative funds shared with units of local government.					
	Total Awarded to 44 Applicants			\$4,916,877		
	** Ineligible due to low expenditure rate in prior ESG		ycle.			
	*** Ineligible due to score being below funding thres	hold.				

# To Be Posted three days prior to the meeting

## MULTIFAMILY FINANCE DIVISION BOARD ACTION REQUEST

July 18, 2011

#### **Recommended Action**

Presentation, Discussion, and Possible Action regarding Housing Tax Credit Amendments.

**WHEREAS**, the tax credit award relating to TCAP 10709 (FKA 08163), San Elizario Palms, was awarded by the Board based on certain premises, including development of 8.59 acres of land, and

**WHEREAS**, .43 acres have been deeded to the county for a road, not adversely affecting the development; and,

**WHEREAS**, the development owner is seeking approval to reduce the development site to 8.16 acres of land, therefore

It is hereby:

**RESOLVED**, that staff's recommendations regarding the approval of amendments relating to Application #10709, San Elizario Palms, be and hereby are approved as presented to this meeting.

#### **Background**

§2306.6712, Texas Government Code, indicates that the Board should determine the disposition of a requested amendment if the amendment is a "material alteration," would materially alter the development in a negative manner or would have adversely affected the selection of the application in the application round. The statute identifies certain changes as material alterations and the requests presented below include material alterations.

<u>Summary of Request:</u> The owner has requested approval to reduce the development site from 8.59 acres approved at application to 8.16 acres as built. The reduction of 0.43 acres subsequently increased site density by five percent. The owner's letter stated 0.43 acres of land was deeded over to El Paso County to provide a future extension of Socorro Road (FM HWY 258). Program staff confirmed the loss of 0.43 acres did not affect the building configuration.

Pursuant to §49.13(b) of the Qualified Allocation Plan "If a proposed modification would materially alter a Development approved for an allocation of a Housing Tax Credit, or if the Applicant has altered any selection criteria item for which it received points, the Department shall require the Applicant to file a formal, written request for an amendment to the Application... The Board must vote on whether to approve an amendment. The Board by vote may reject an amendment and, if appropriate, rescind a Commitment Notice or terminate the

allocation of Housing Tax Credits and reallocate the credits to other Applicants on the Waiting List if the Board determines that the modification proposed in the amendment...would materially alter the Development in a negative manner...Material alteration of a Development includes, but is not limited to...A modification of the residential density of the Development of at least 5%...." Therefore, an amendment to the application is necessary.

Owner: San Elizario Palms, Ltd.
General Partner: El Paso San Elizario, LLC
Developer: Tropicana Building Corporation

Principals/Interested Parties: Bobby Bowling IV Syndicator: TRGHT, Inc. Construction Lender: Bank of America

Permanent Lender: TCAP, Bank of America

Other Funding: N/A

City/County: San Elizario, El Paso County

Set-Aside: N/A
Type of Area: Rural
Region: 13

Type of Development: New Construction

Population Served: General Units: 80 2010 TCAP Allocation: \$820,43

2010 TCAP Allocation: \$820,436 Allocation per HTC Unit: \$10,255

Prior Board Actions: 07/2008 – Approved award of tax credits

REA Findings: N/A

# TROPICANA BUILDING CORPORATION

4655 COHEN AVE., EL PASO, TX 79924 (915) 821-3550

June 1, 2011

Valentin DeLeon TDHCA 221 E. 11th Street Austin, TX 78701

RE: Request for amendment for San Elizario Palms, #08163

Dear Valentin,

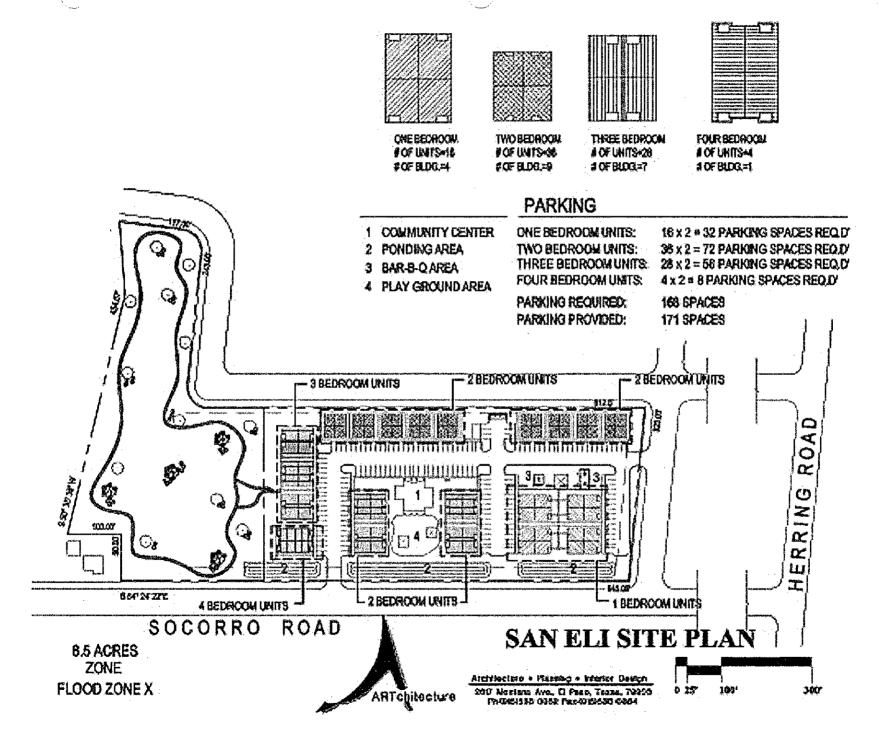
As part of the platting process for the San Elizario Palms development, our county government required that we deed over .43 acres of land to provide for a future possible extension of the right of way for Socorro Road (FM HWY 258). We were not compensated for this "taking" but we agreed to do it in order to expedite the approval of our plat, as the taking did not affect the placement of buildings or the development of San Elizario Palms as proposed.

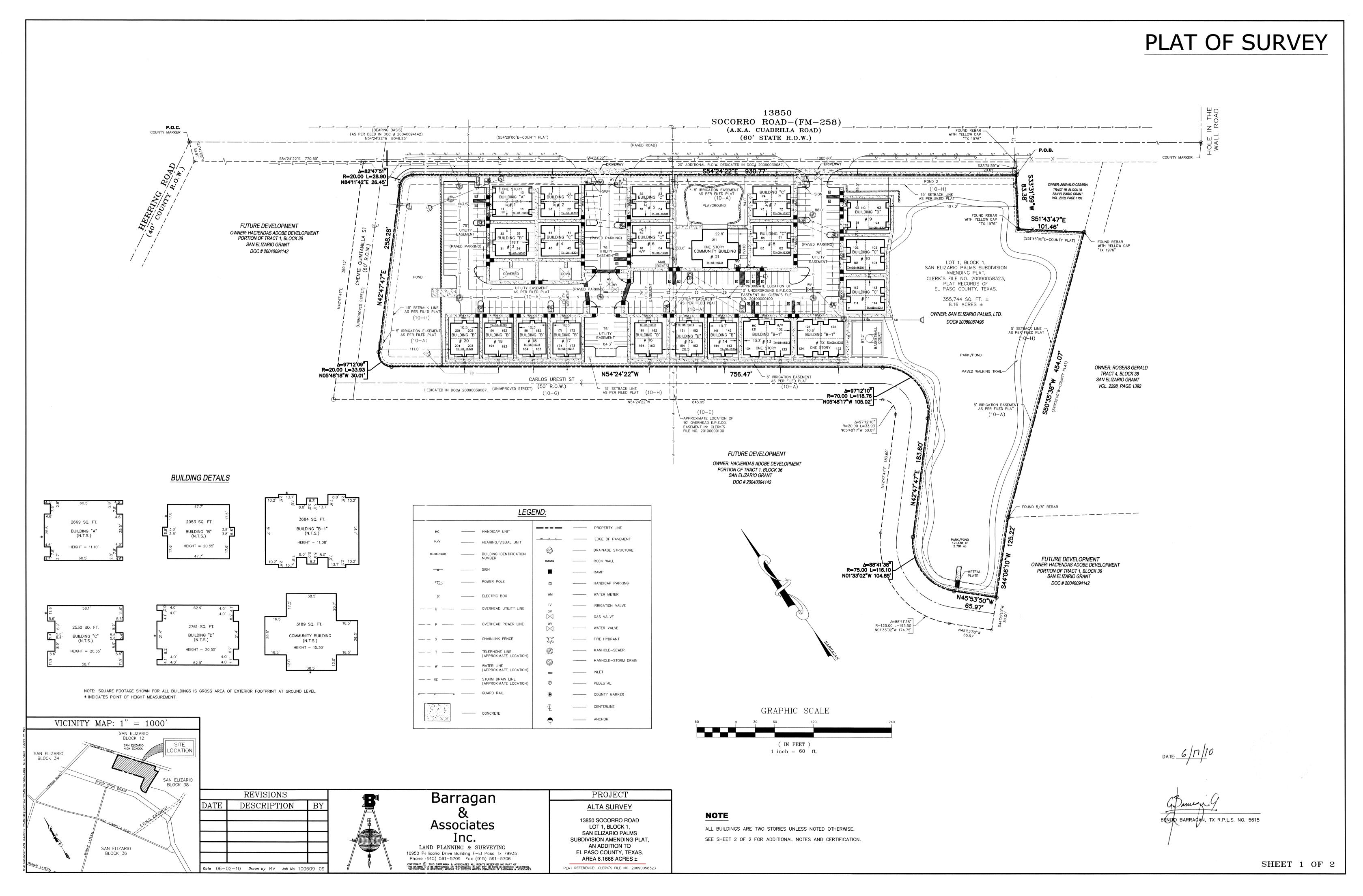
Enclosed find the \$2,500 check for processing our request to amend the site acreage in both the application and the LURA from 8.59 acres to 8.16 acres.

Sincerely

R. L. "Bobby" Bowling IV

President





#### **NOTES CORRESPONDING TO SCHEDULE B ITEMS**

PERTINENT MATTERS OF RECORD OF WHICH THE SURVEYOR HAS BEEN ADVISED. ENUMERATED AS PER OWNER'S COMMITMENT FOR TITLE INSURANCE SCHEDULE B ITEMS, AS PER STEWART TITLE GUARANTY COMPANY, FILE NO. 901500, EFFECTIVE DATE: JANUARY 6. 2010.

10. THE FOLLOWING MATTERS AND ALL TERMS OF THE DOCUMENTS CREATING OR OFFERING EVIDENCE OF THE MATTERS:

A. UTILITY EASEMENTS AS SHOWN ON PLAT, INCLUDING EASEMENTS FOR OVERHANG OF SERVICE WIRES FOR POLE TYPE UTILITIES AND BURIED SERVICE WIRES, CONDUITS, AND PIPES FOR UNDERGROUND UTILITIES, AS DEDICATED ON THE PLAT, RECORDED IN CLERK'S FILE NO. 20090058323, PLAT RECORDS OF EL PASO COUNTY, TEXAS. (AS SHOWN ON SURVEY)

B. EASEMENT TO EL PASO NATURAL GAS COMPANY, RECORDED IN VOLUME 2763, PAGE 558 AND VOLUME 2763, PAGE 560, REAL PROPERTY RECORDS OF EL PASO COUNTY, TEXAS. (AS PER MAP PROVIDED BY EL PASO NATURAL GAS COMPANY, CONTACT BILL FROST 915–587–3645, AND AS SHOWN APPROXIMATELY ON VICINITY MAP HEREON, ACTUAL LINES DO NOT AFFECT THIS PROPERTY)

E. EASEMENT TO EL PASO ELECTRIC COMPANY, RECORDED IN CLERK'S FILE NO. 20100000100, REAL PROPERTY RECORDS OF EL PASO COUNTY, TEXAS. (AS SHOWN ON SURVEY)

F. TERMS PROVISIONS, COVENANTS, CONDITIONS AND RESTRICTIONS SET FORTH IN THAT CERTAIN CONTRACT ESTABLISHING THE EL PASO COUNTY LOWER VALLEY WATER DISTRICT AUTHORITY INCLUDING, BUT NOT LIMITED TO, THE INSTRUMENTS RECORDED IN VOLUME 2104, PAGE 675; VOLUME 2852, PAGE 399 AND CLERK'S FILE NO. 20050118809, REAL PROPERTY RECORDS OF EL PASO COUNTY, TEXAS. (AFFECTS PROPERTY BUT UNABLE TO PLOT)

G. TERMS, CONDITIONS AND STIPULATIONS TO SUBJECT PROPERTY BEING EASEMENT RIGHTS RESERVED BY THE GRANTOR FOR INGRESS AND EGRESS BY PEDESTRIANS AND VEHICLES, THE INSTALLATION AND MAINTENANCE OF UTILITIES AND/OR FOR DRAINAGE, INCLUDING THE INSTALLATION AND MAINTENANCE OF ANY NECESSARY IMPROVEMENTS AND WATER RIGHTS AND OIL GAS AND MINERAL INTEREST RESERVED BY THE GRANTOR AS CITED IN SPECIAL WARRANTY DEED DATED 08–15–2008, RECORDED IN CLERK'S FILE NO. 20080067049, REAL PROPERTY RECORDS OF EL PASO COUNTY, TEXAS. AMENDMENT AND PARTIAL WAIVER OF EASEMENT DATED 06–30–2009 BETWEEN TROPICANA BUILDING CORPORATION AND HACIENDAS ADOBE DEVELOPMENT, L.P., RECORDED IN CLERK'S FILE NO. 20090047647, REAL PROPERTY RECORDS OF EL PASO COUNTY. TEXAS. (AS SHOWN ON SURVEY)

H. TERMS, CONDITIONS, RESTRICTIONS AND STIPULATIONS AS SET OUT ON THE PLAT OF SAN ELIZARIO PALMS SUBDIVISION AMENDING PLAT, FILED ON AUGUST 18, 2009, RECORDED IN CLERK'S FILE NO. 20090058323, REAL PROPERTY RECORDS OF EL PASO COUNTY, TEXAS. (AS SHOWN HEREON)

K. TERMS, CONDITIONS AND STIPULATIONS OF DECLARATION OF LAND USE RESTRICTIVE COVENANTS/LAND USE RESTRICTION AGREEMENT FOR LOW — INCOME HOUSING TAX CREDITS BETWEEN SAN ELIZARIO PALMS, LTD. AND THE TEXAS DEPARTMENT OF HOUSING AND COMMUNITY AFFAIRS DATED 08/24/2009, FILED ON 12/23/2009, RECORDED IN CLERK'S FILE NO. 20090090447, REAL PROPERTY RECORDS OF EL PASO COUNTY, TEXAS. (AFFECTS PROPERTY BUT UNABLE TO PLOT)

#### STATEMENT OF ENCHROACHMENTS

A. THERE ARE NO VISIBLE ENCROACHMENTS EXCEPT AS SHOWN.

### **ZONING DATA**

NONE

# GENERAL HEIGHT STANDARDS

NONE

# YARD STANDARDS

BUILDINGS SHALL BE SET BACK AS FOLLOWS: SETBACKS FROM ROADS AND RIGHT-OF-WAYS SHALL BE A MINIMUM OF TWENTY (15) FEET, SETBACKS FROM SIDE PROPERTY LINES SHALL BE A MINIMUM OF FIVE (5) FEET,

THESE SETBACKS DISTANCES SHALL NOT CONFLICT WITH SEPARATION OR SETBACK DISTANCES REQUIRED BY RULES GOVERNING PUBLIC UTILITIES, ON—SITE SEWAGE FACILITIES, OR DRINKING WATER SUPPLIES.

AS PER PLAT FILED IN CLERK'S FILE NO. 20090058323. (10-G)

# VICINITY MAP: 1" = 1000' SAN ELIZARIO BLOCK 12 SAN ELIZARIO BLOCK 34 SAN ELIZARIO BLOCK 34 SAN ELIZARIO BLOCK 34 SAN ELIZARIO BLOCK 36 SAN ELIZARIO BLOCK 36 SAN ELIZARIO BLOCK 38

# REVISIONS DATE DESCRIPTION BY ate 06-02-10 Drawn by RV Job No. 100609-09

# Barragan & Associates

ASSOCIACES

INC.

LAND PLANNING & SURVEYING

10950 Pellicano Drive Building F-EI Paso Tx 79935

Phone (915) 591-5709 Fax (915) 591-5706

COPYRIGHT © 2010 BARRAGAN & ASSOCIATES ALL RICHTS RESERVED NO PART OF THIS DRAWING NAY BE REPRODUCED OR RETRANSMITTED IN ANY WAY OR FORM (EECTRONIC, MECHANICAL PHOTOCOPYRIGH & ROTHERMES WITHOUT THE EXPRESS WITHOUT THE EXPRESS WITHOUT THE PEPERSON OF BARRAGAN & ASSOCIATES

13850 SOCORRO ROAD
LOT 1, BLOCK 1,
SAN ELIZARIO PALMS
SUBDIVISION AMENDING PLAT,
AN ADDITION TO
EL PASO COUNTY, TEXAS.
AREA 8.1668 ACRES ±

PLAT REFERENCE: CLERK'S FILE NO. 20090058323

PROJECT

**ALTA SURVEY** 

PROPERTY DESCRIPTION

**DESCRIPTION** OF A PARCEL OF LAND BEING LOT 1, BLOCK 1, SAN ELIZARIO PALMS SUBDIVISION AMENDING PLAT, AN ADDITION TO EL PASO COUNTY, TEXAS, ACCORDING TO THE PLAT THEREOF ON FILE IN CLERK'S FILE NO. 20090058323, REAL PROPERTY RECORDS OF EL PASO COUNTY, TEXAS, AND BEING MORE PARTICULARLY DESCRIBED BY METES AND BOUNDS AS FOLLOWS:

COMMENCING FOR REFERENCE AT A FOUND COUNTY MARKER AT THE CENTERLINE INTERSECTION OF HERRING ROAD (40' WIDE) AND CUADRILLA ROAD (60' WIDE); THENCE, S 21'41'08" W, A DISTANCE OF 30.91 FEET TO A POINT AT THE INTERSECTION OF THE SOUTHERLY RIGHT—OF—WAY LINE OF HERRING ROAD AND THE WESTERLY RIGHT—OF—WAY LINE OF CUADRILLA ROAD; THENCE, S 54'24'22" E (S 54'26'00" E — COUNTY PLAT), ALONG SAID WESTERLY RIGHT—OF—WAY LINE OF CUADRILLA ROAD, A DISTANCE OF 770.59 FEET TO A POINT; THENCE, S 54'24'22" E, A DISTANCE OF 1005.63 FEET TO A FOUND REBAR WITH CAP STAMPED "TX 1976" FOR THE COMMON NORTHEASTERLY CORNER OF TRACT 1B, BLOCK 36, SAN ELIZARIO GRANT AND SAID LOT 1; THENCE, S 33'31'59" W, ALONG THE COMMON LINE OF SAID TRACT 1B AND LOT 1, A DISTANCE OF 20.01 FEET TO A SET 5/8" REBAR WITH CAP STAMPED "B&A", SAID REBAR ALSO BEING THE POINT OF BEGINNING OF THIS PARCEL;

THENCE, S 33'31'59" W, CONTINUING ALONG THE COMMON LINE OF SAID TRACT 1B AND LOT 1, A DISTANCE OF 83.38 FEET TO A FOUND REBAR WITH CAP STAMPED "TX 1976" FOR A CORNER OF THIS PARCEL;

THENCE, S 51.43'47" E, CONTINUING ALONG SAID COMMON LINE OF TRACT 1B AND LOT 1, A DISTANCE OF 101.46 FEET TO A FOUND REBAR WITH CAP STAMPED "TX 1976" ON THE COMMON LINE SAID LOT 1 AND TRACT 4, BLOCK 38, SAN ELIZARIO GRANT, FOR A CORNER OF THIS PARCEL:

THENCE, S 50'35'38" W, ALONG SAID COMMON LINE OF LOT 1 AND TRACT 4, A DISTANCE OF 454.07 FEET TO A FOUND 5/8" REBAR FOR A CORNER OF THIS PARCEL;

THENCE, S 44°06'10" W, A DISTANCE OF 125.22 FEET TO A SET 5/8" REBAR WITH CAP STAMPED "B&A" ON THE EASTERLY RIGHT—OF—WAY LINE OF CARLOS URESTI STREET (50' WIDE) FOR A CORNER OF THIS PARCEL;

THENCE, N 45°53'50" W, ALONG SAID EASTERLY RIGHT—OF—WAY LINE OF CARLOS URESTI STREET, A DISTANCE OF 65.97 FEET TO A SET 5/8" REBAR WITH CAP STAMPED "B&A" FOR A POINT OF CURVATURE OF THIS PARCEL;

THENCE, 116.10 FEET, ALONG THE ARC OF A CURVE TO THE RIGHT, WITH A RADIUS OF 75.00 FEET, AN INTERIOR ANGLE OF 88'41'38", AND WHOSE CHORD BEARS N 01'33'02" W, A DISTANCE OF 104.85 FEET TO A SET 5/8" REBAR WITH CAP STAMPED "B&A" ON THE SOUTHERLY RIGHT-OF-WAY LINE OF CARLOS URESTI STREET FOR A CORNER OF THIS PARCEL;

THENCE, N 42'47'47" E, ALONG SAID SOUTHERLY RIGHT—OF—WAY LINE OF CARLOS URESTI STREET, A DISTANCE OF 183.60 FEET TO A SET 5/8" REBAR WITH CAP STAMPED "B&A" FOR A POINT OF CURVATURE OF THIS PARCEL;

THENCE, 118.76 FEET, ALONG THE ARC OF A CURVE TO THE LEFT, WITH A RADIUS OF 70.00 FEET, AN INTERIOR ANGLE OF 97'12'10", AND WHOSE CHORD BEARS N 05'48'17" W, A DISTANCE OF 105.02 FEET TO A SET 5/8" REBAR WITH CAP STAMPED "B&A" ON THE EASTERLY RIGHT-OF-WAY LINE OF CARLOS URESTI STREET FOR A CORNER OF

THENCE, N 54°24'22" W, ALONG SAID EASTERLY RIGHT—OF—WAY LINE OF CARLOS URESTI STREET, A DISTANCE OF 756.47 FEET TO A SET 5/8" REBAR WITH CAP STAMPED "B&A" FOR A POINT OF CURVATURE OF THIS PARCEL:

THENCE, 33.93 FEET, ALONG THE ARC OF A CURVE TO THE RIGHT, WITH A RADIUS OF 20.00 FEET, AN INTERIOR ANGLE OF 97\*12'09", AND WHOSE CHORD BEARS N 05\*48'18" W, A DISTANCE OF 30.01 FEET TO A SET 5/8" REBAR WITH CAP STAMPED "B&A" ON THE SOUTHERLY RIGHT-OF-WAY LINE OF CHENTE QUINTANILLA STREET FOR A CORNER OF THIS PARCEL:

THENCE, N 42'47'47" E, ALONG SAID SOUTHERLY RIGHT—OF—WAY LINE OF CHENTE QUINTANILLA STREET, A DISTANCE OF 258.28 FEET TO A SET 5/8" REBAR WITH CAP STAMPED "B&A" FOR A POINT OF CURVATURE OF THIS PARCEL;

THENCE, 28.90 FEET, ALONG THE ARC OF A CURVE TO THE RIGHT, WITH A RADIUS OF 20.00 FEET, AN INTERIOR ANGLE OF 82.47.51", AND WHOSE CHORD BEARS N 84.11.42" E, A DISTANCE OF 26.45 FEET TO A SET 5/8" REBAR WITH CAP STAMPED "B&A" ON THE WESTERLY RIGHT-OF-WAY LINE OF CUADRILLA ROAD FOR A CORNER OF THIS PARCEL;

THENCE, S 54'24'22" E, ALONG SAID WESTERLY RIGHT—OF—WAY LINE OF CUADRILLA ROAD, A DISTANCE OF 930.77 FEET TO THE POINT OF BEGINNING OF THIS PARCEL AND CONTAINING IN ALL 355,744 SQ. FT. OR 8.1668 ACRES OF LAND MORE OR LESS.

# MISCELLANEOUS NOTES

- 1. BEARINGS SHOWN ARE BASED ON THE FILED PLAT FOR SAN ELIZARIO PALMS SUBDIVISION AMENDING PLAT, RECORDED IN CLREK'S FILE NO. 20090058323, PLAT RECORDS OF EL PASO COUNTY, TEXAS.
- 2. ONLY RECORDED EASEMENTS AS PER STEWART TITLE GUARANTY COMPANY FILE NO. 901500 ARE SHOWN.
- 3. THE PROPERTY OWNERS ARE SOLELY RESPONSIBLE FOR COMPLYING WITH ALL TITLE COMMITMENT PROVISIONS AND CONFIRMING THE SIZE AND USE OF ALL RECORDED EASEMENTS PERTAINING TO THIS PROPERTY, IN SPITE OF THE ACCURACY OR DEFECTS OF THIS PLAT.
- 4. SET 5/8" REBAR WITH CAP STAMPED "B&A" AT ALL EXTERIOR LOT CORNERS. (UNLESS NOTED OTHERWISE)
- 5. ALL FIELD MEASUREMENTS MATCHED RECORD DIMENSIONS WITHIN THE PRECISION REQUIREMENTS OF ALTA/ACSM SPECIFICATIONS.
- 6. THE SURVEYOR MAKES NO GUARANTEE THAT THE UNDERGROUND UTILITIES SHOWN COMPRISE ALL SUCH UTILITIES IN THE AREA, EITHER IN SERVICE OR ABANDONED. THE SURVEYOR FURTHER DOES NOT WARRANT THAT THE UNDERGROUND UTILITIES ARE IN THE EXACT LOCATION INDICATED. THEY ARE LOCATED AS ACCURATE AS POSSIBLE FROM INFORMATION AVAILABLE. THE SURVEYOR HAS NOT PHYSICALLY LOCATED THE UNDERGROUND UTILITIES. PLEASE CALL THE TEXAS EXCAVATION SAFETY SYSTEM AT 1-800-344-8377 FOR VERIFICATION OF UNDERGROUND UTILITIES. PLEASE CONTACT THE EL PASO DIG SAFE NUMBER (811) BEFORE DIGGING.
- 7. (10-A), (10-B), ETC., REFERS TO SCHEDULE B ITEMS.
- 8. AS EVIDENCED BY THE TELEPHONE BOXES NEAR THE PROPERTY, THERE MAY EXIST AN UNDERGROUND TELEPHONE LINE. PLEASE CONTACT THE EL PASO DIG SAFE NUMBER (811) BEFORE DIGGING. (NOT MARKED, UNABLE TO LOCATE)
- 9. THE PROPERTY IS LOCATED WITHIN AN AREA HAVING A ZONE DESIGNATION "X" BY THE SECRETARY OF HOUSING AND URBAN DEVELOPMENT, ON FLOOD INSURANCE RATE MAP NO. 279 B, WITH A DATE OF IDENTIFICATION OF SEPTEMBER 4, 1991, FOR COMMUNITY NUMBER 480212, IN EL PASO COUNTY, TEXAS.
- 10. SEE SHEET 1 OF 2 FOR SURVEY PLAT.

#### SURVEYOR'S CERTIFICATE

The undersigned, being a registered surveyor of the State of Texas certifies to Stewart Title Guaranty Company, Greenberg Traurig LLP, San Elizario Palms, LTD, TRGHT, Inc., their successors and assigns, The Richman Group Capital Corporation, its successors and/or assigns and Bank of America, N.A., its successors and assigns as follows:

- 1. This map or plat and the survey on which it is based were made in accordance with the "Minimum Standard Detail requirements for ALTA/ACSM Land Title Surveys," jointly established and adopted by the ALTA and NSPS in 2005, and include optional items 1, 2, 3, 4 (in square feet or acres), 6, 7(a), 7(b)(1), 7(b)(2), 8, 9, 10, 11(b), 13, 16, 17 and 18 of Table A thereof. Pursuant to the Accuracy Standards as adopted by ALTA and NSPS and in effect on the date of this certification, undersigned further certifies that in my professional opinion, as a land surveyor registered in the State of Texas, the Relative Accuracy of this survey does not exceed that which is specified therein.
- The survey was made on the ground June 1, 2010 and correctly shows the area of the subject property, the location and type of all buildings situated on the subject property, and any other matters situated on the subject property.
- 3. Except as shown on the survey, there are no recorded easements or rights of way of which the undersigned has been advised.
- 4. Except as shown on the survey, there are no observable, above ground encroachments (a) by the improvements on the subject property upon adjoining properties, streets, or alleys, or (b) by the improvements on adjoining properties, streets, or alleys upon the subject property.
- 5. The location of each easement, right of way, servitude, and other matter affecting the subject property and listed in the title insurance commitment dated January 6, 2010, issued by Stewart Title Guaranty Company (file no. 901500) with respect to the subject property, has been shown on the survey, together with appropriate recording references, to the extent that such matters can be located. The property shown on the survey is the property described in that title commitment. The location of all improvements on the subject property is in accord with minimum setback provisions and restrictions of record referenced in such title commitment.
- 6. The subject property has access to and from a duly dedicated and accepted public street or highway.
- 7. Except as shown on the survey, the subject property does not serve any adjoining property for drainage, utilities, or ingress or egress.
- 8. The record description of the subject property forms a mathematically closed figure.
- 9. Except as shown on the survey, no portion of the property shown on the survey lies within a Special Hazard Area, as described on the Flood Insurance Rate Map for the community in which the subject property is located. The survey correctly indicates the zone designation of any area shown as being within a Special Hazard Area.

The parties listed above are entitled to rely on the survey and this certificate as being true and accurate.

# SURVEYOR'S CERTIFICATE

TO: Stewart Title Guaranty Company, Greenberg Traurig LLP, San Elizario Palms, LTD, TRGHT, Inc., their successors and assigns, The Richman Group Capital Corporation, its successors and/or assigns and Bank of America, N.A., its successors and assigns:

- 1. The survey reflected by this plat was actually made upon the ground, that the attached plat of survey is made at least in accordance with the minimum standards established by the State of Texas for surveyors and with the "Minimum Standard Detail Requirements for ALTA/ACSM Land Title Surveys" jointly established and adopted by ALTA and ACSM in 2005 and meets the Accuracy Standards (as adopted by ALTA and ACSM and in effect on the date of this certification) of an Urban Survey, and contains and correctly shows Items 1, 2, 3, 4, 6, 7(a), 7(b)(1), 7(b)(2), 7(c), 8, 9, 10, 11, and 13 of Table A thereof. Pursuant to the Accuracy Standards as adopted by ALTA and NSPS and in effect on the date of this certification, undersigned further certifies that in my professional opinion, as a land surveyor registered in the State of Texas, the Relative Accuracy of this survey does not exceed that which is specified therein.
- 2. The survey correctly shows the location of all buildings, structures and other improvements situated on the Property.
- 3. Except as shown, all utilities serving the Property enter through adjoining public streets and/or easements of record; that, except as shown, there are no visible easements or rights of way across said Property; that the Property is the same as the Property described in Stewart Title Guaranty Company Commitment No. 901500 with an effective date of January 6, 2010 and that all easements, covenants and restrictions referenced in said title commitment, or easements of which the undersigned has been advised or has knowledge, have been plotted hereon or otherwise noted as to their effect on the Property.
- 4. Except as shown, there are no encroachments onto adjoining premises, streets or alleys by any buildings, structures or other improvements, and no encroachments onto said Property by buildings, structures or other improvements situated on adjoining premises.
- 5. The Property is located within an area having a zone Designation "X" by the Secretary of Housing and Urban Development, on Flood Insurance Rate Map No. 279 B, with a date of identification of September 4, 1991, for Community Number 480212, in El Paso County, Texas, which is the current Flood Insurance Rate Map for the community in which the Property is situated.
- 6. The Property has direct physical access to Socorro Road, a publicly dedicated street or highway.
- 7. The Property comprises a single, separate tax lot.
- 8. The number of striped parking spaces located on the Property is <u>164</u> (including <u>16</u> handicapped spaces), and to the extent possible, are graphically shown hereon.
- Except as shown, no existing improvements violate applicable set back lines and front, side and rear yard requirements.
- 10. The Property contains 355,744 square feet  $\pm$ .
- 11. The record description of the Property forms a mathematically closed figure.

DATE: 6/17/10

BENITO BARRAGAN, X R.P.L.S. NO. 561

SHEET 2 OF 2

#### Memorandum

To: File

**From:** David Burrell & Cameron Dorsey,

Real Estate Analysis

cc: Val Deleon,

**Multifamily Finance Production** 

**Date:** July 7, 2011

**Re:** Amendment Request for #10709/08163, San Elizario Palms

#### **Background**

The Development is a 2008 housing tax credit transaction that was subsequently awarded and closed a TCAP Loan.

#### **Amendment Request**

In a letter dated June 1, 2011, the Applicant requested an amendment to the site plan to reduce the size of the site from 8.59 acres down to 8.16 acres due to the dedication of a public right-of-way by El Paso County for the future extension of Socorro Road (FM Hwy 258). The Applicant is not being compensated for this "taking", as they agreed to deed the acreage in order to expedite the approval of their development plat. This will be a reduction in the size of the site of .43 acres.

#### **Analysis**

The Applicant submitted a revised site plan for review by the Department, and according to the Applicant the proposed change covers only a variance of the land and no other aspect of the application. The reduction in the acreage will have no impact on the development costs of the project, nor will it alter the income or rent restrictions of the development. There is to be no change in the number of buildings, unit mix, direct construction costs or sitework costs. The Applicant purchased the entire 8.59 acre site on October 29, 2008, and transferred the .43 acres to the County of El Paso on June 8, 2009 as public right-of-way with the filing and recordation of the plat (rather than by a deed). Accordingly, it is determined that the site change will have no negative impact on the underwriting of the transaction.

#### Conclusion

The requested change does not negatively impact the underwriting of the transaction and the previously awarded Housing Tax Credit and TCAP Loan amounts would not have been affected.

#### Memorandum

To: File

**From:** Brent Stewart, Real Estate Analysis

Date: December 6, 2010

**Re:** 2<sup>nd</sup> Addendum to San Elizario Palms, TDHCA #10709\_08163

Through closing and in conjunction with final negotiations with the lender (Bank of America), the Applicant is requesting changes to the structure of the TCAP loan such that the "must-pay" portion of the debt service is no greater than \$172k.

After discussion with the Applicant, Bank of America and Verizon (equity), the Underwriter reviewed the request and recommends a TCAP loan not to exceed \$680,000 structured as a fully amortizing loan over 30 years at a 5.5% interest rate. The loan shall be bifurcated into two repayment tranches: (A) \$385,000 structured as fully amortizing over 30 years on a must-pay basis; and (B) \$295,000 structured as fully amortizing over 30 years with annual payments subject to cash flow through the end of Year 18. Tranche B payment verification based on annual audit as certified to by the borrower and equity partner. Any unpaid interest on Tranche B shall not accrue additional interest. At the end of 18 years, all outstanding principal and unpaid interest shall be due and payable (the "Maturity Date"). The TCAP loan shall remain in a second lien position throughout the permanent repayment period.

#### MULTIFAMILY COMPARATIVE ANALYSIS

#### San Elizario Palms , San Elizario, R3 TCAP / 9% HTC $\#10709\_08163$

TC 30%         1         1         1         706         \$288         190         \$190         \$0.27         \$98.00         \$18.00           TC 30%         4         2         1.5         905         \$346         226         \$904         \$0.25         \$120.00         \$18.00           TC 30%         2         3         2         1,035         \$400         259         \$518         \$0.25         \$141.00         \$18.00           TC 30%         1         4         2         1,221         \$446         282         \$282         \$0.23         \$164.00         \$18.00           TC 60%         3         1         1         706         \$576         478         \$1,434         \$0.68         \$98.00         \$18.00           TC 60%         36         2         1.5         905         \$693         573         \$20,628         \$0.63         \$120.00         \$18.00           TC 60%         30         3         2         1,035         \$800         659         \$19,770         \$0.64         \$141.00         \$18.00           TC 60%         3         4         2         1,221         \$892         728         \$2,184         \$0.60         \$164.	Type of Unit Number	Bedrooms	No. of Baths	Size in SF	Gross Rent Lmt.	Rent Collected			Rent per Month	Rent per SF	Tnt-Pd Util	Trash Only
Description   Process									-		<u> </u>	
Topic   1		-	+						-		<del> </del>	
Company   Comp	TC 30% 2	3	2	1,035	\$400	259			\$518	\$0.25	\$141.00	\$18.00
Corp.   So	TC 30% 1	4	2	1,221	\$446	282			\$282	\$0.23	\$164.00	\$18.00
The Color	TC 60% 3	1	1	706	\$576	478			\$1,434	\$0.68	\$98.00	\$18.00
TOTALL   S.   S.   S.   S.   S.   S.   S.	TC 60% 36	2	1.5	905	\$693	573			\$20,628	\$0.63	\$120.00	\$18.00
NOONE	TC 60% 30	3	2	1,035	\$800	659			\$19,770	\$0.64	\$141.00	\$18.00
NO.001   True Not New York   True   True Not New York   True   True Not New York   True   T	TC 60% 3	4	2	1,221	\$892	728			\$2,184	\$0.60	\$164.00	\$18.00
NO.001   True Not New York   True   True Not New York   True   True Not New York   True   T	TOTAL: 80		AVERAGE:	963		\$574			\$45,910	\$0.60	\$129.50	\$18.00
POTENTIAL GROSS NET   1						ψο				ψο.σο	Ψ.20.00	ψ.σ.σσ
Policies   Policie			Rentable Sq Ft	77,028							IREM REGION	COMPT. REGION
Potest	POTENTIAL GROS	S RENT				\$550,920	\$449,856	\$443,496	\$550,920	El Paso		13
POTENTIAL GROSS INCOME	Secondary Income			Per Unit Per Month:	\$10.00	9,600	9,600	9,600	9,600	\$10.00	Per Unit Per Month	
Parametric   Pa	Other Support Incom	e:								\$0.00	Per Unit Per Month	
EMPERCENCY GROSS NOCOME  EMPERSS	POTENTIAL GROS	S INCOME				. ,						
EPEPANESS	Vacancy & Collection	Loss	% of Po	tential Gross Income:	-7.50%	(42,039)	(34,459)	(33,984)	(42,036)	-7.50%	of Potential Gross In	come
EMPRISS	Employee or Other N	on-Rental Un	its or Concess	sions		0	0					
Secret A Administrative	EFFECTIVE GROS	S INCOME				\$518,481	\$424,997	\$419,112	\$518,484			
Paragrie Parignet   5,00%   344   348   25,242   21,250   30,000   31,000   0.00   318   5,00%   17,00%   11,00%   11,00%   17	<b>EXPENSES</b>		% OF EGI	PER UNIT	PER SQ FT					PER SQ FT	PER UNIT	% OF EGI
Management   5,0%   344   345   25,244   21,255   20,000   31,000   304   388   5,9%	General & Administra	tive	4.54%	\$294	0.31	\$23,527	\$26,424	\$23,000	\$23,000	\$0.30	\$288	4.44%
Payroll & Payroll & Payroll   Report & Macros   1,079   1,120   1,205   1,2	Management					. ,						
Paper   Memirenance   4,29%   277   0.29	•											
Diffece   4,19%   270   0.28						,		,				
Valex Sewer, Train   Valex	•	ce						,	· · · · · ·			
Properigination   Properig	Utilities		4.16%	270	0.28	21,564		18,000	18,000	0.23	225	3.47%
Poperty Tax   2.9945   7.11%   481   0.48   36.856   34.440   34.000   34.000   0.44   425   6.598   Reserver for Replacements   3.89%   226   0.200   20.000   20.000   20.000   20.000   20.000   20.000   20.000   20.000   20.000   20.000   20.000	Water, Sewer, Trash		4.18%	271	0.28	21,654	19,224	15,000	15,000	0.19	188	2.89%
Peesente Free Free Free Free Free Free Free Fr	Property Insurance		2.97%	193	0.20	15,406	15,406	16,000	16,000	0.21	200	3.09%
Peesente Free Free Free Free Free Free Free Fr	Property Tax	2.094084	7.11%	461	0.48	36,856	34,440	34,000	34,000	0.44	425	6.56%
TOHCA Compliance Fees								,				
TOAP Asset Oversight Fue												
Differ Supportive Services						·			3,200			
Total Empersion   Total Emp	•					·			4 000			
NETOPERATING INC   16.588   18.281   18.307   18.28   18.49.889   18.48.412   18.287.284   18.308   18.286   18.596   18.48.418   18.28   1												
Debt	TOTAL EXPENSES	i	54.32%	\$3,520	\$3.66	\$281,627	\$275,107	\$270,700	\$281,200	\$3.65	\$3,515	54.24%
Bark of America   28.20%   \$1,828   \$1.90   \$146,235   \$112,901   \$178,308   \$2.31   \$2.20   \$4.39%   Frankin Bulding Materials   5.06%   \$328   \$0.34   \$26,246   0   \$26,224   \$0.34   \$3.28   \$5.09%   \$0.0000   \$0.0000   \$0.0000   \$0.0000   \$0.0000   \$0.0000   \$0.0000   \$0.0000   \$0.0000   \$0.0000   \$0.0000   \$0.0000   \$0.0000   \$0.0000   \$0.0000   \$0.000000   \$0.000000   \$0.000000   \$0.000000   \$0.000000   \$0.0000000   \$0.0000000000	NET OPERATING I	NC	45.68%	\$2,961	\$3.07	\$236,854	\$149,889	\$148,412	\$237,284	\$3.08	\$2,966	45.76%
Frankin Building Materials   S.06%   \$328   \$0.34   \$26.246   0   \$0.00   \$	DEBT SERVICE											
Additional Financing   1	Bank of America		28.20%	\$1,828	\$1.90	\$146,235	\$112,901	\$112,901	\$178,308	\$2.31	\$2,229	34.39%
Additional Financing   1	Franklin Building Mate	rials	5.06%	\$328	\$0.34	26.246	0		26,224	\$0.34	\$328	5.06%
NET CASH FLOW   12.42%   3806   \$0.84   \$64.374   \$336,988   \$35.511   \$32,752   \$0.43   \$409   6.32%									- ,			
AGGREGATE DEBT COVERAGE RATIO   1.37   1.33   1.31   1.16	•							¢25 511	¢22.752			
RECOMMENDED DEBT COVER   RATIO   Per UNIT   Per SOFT   TDHCA   TDHCA - UW   APPLICATION   APPLICATION   PER SOFT   PER UNIT   Sed TOTAL   Per UNIT   Sed TOTAL   PER SOFT   PER UNIT   Sed TOTAL			-	\$605	\$0.64	, , , ,			. ,	\$0.43	\$409	0.32%
CONSTRUCTION COST           Description         Factor         ½ of TOTAL         PER UNIT         PER SQ FI         TOHCA         TDHCA - UW         APPLICATION         APPLICANT         PER SQ FI         Net UNITAL         X of TOTAL         X of TOTAL         X of TOTAL         ACQUISITION COST (site or bidg)         2.96%         \$3.125         \$3.25         \$250,000         \$250,000         \$250,000         \$3.250         \$3.125         2.98%           Off-Sites         0.00%         0         0.00         0         0         0         0         0.00         0         0         0.00         0         0         0.00         0         0.00%         0         0.00%         0         0.00%         0         0.00%         0         0.00%         0         0.00%         0         0.00%         0         0.00%         \$3.25         \$3.152         \$3.25         \$2.98%         8.388         8.938         \$2.98%         715,000         715,000         715,000         \$4.220,000         \$4.220,000         \$4.220,000         \$4.220,000         \$4.220,000         \$4.220,000         \$4.220,000         \$4.220,000         \$4.220,000         \$4.220,000         \$4.220,000         \$4.220,000         \$4.220,000         \$8.636         \$8.278						1.37	1.33	1.31				
Description         Factor         ½ (al TOTAL)         PER UNIT         PER SOFT         TOHCA         TOHCA - UW         APPLICATION         APPLICATION         PER SOFT         ½ (al TOTAL)         ½ (al TOTAL)         ACQUISITION COST (site or bidg)         2.96%         \$3.125         \$3.25         \$250,000         \$250,000         \$250,000         \$250,000         \$3.25         \$3.125         2.98%           Off-Sites         0.00%         0         0.00         0         0         0         0         0         0         0.00         0         0.00%         0         0.00%         0         0.00%         0         0.00%         0         0.00%         0         0.00%         0         0.00%         0         0.00%         0         0.00%         0         0.00%         0         0.00%         0         0.00%         0         0.00%         0         0.00%         0         0.00%         0         0.00%         0         0.00%         0	RECOMMENDED DE	BT COVERA	GE RATIO						1.15			
Acquisition Cost (site or bidy) 2.96% \$3,125 \$3.25 \$250,000 \$250,000 \$250,000 \$3250,000 \$0.00 0.00 0 0 0 0 0 0 0 0 0 0 0 0 0 0 0	CONSTRUCTION (	COST				_						
Acquisition Cost (site or bidy)         2.96%         \$3.125         \$3.25         \$250,000         \$250,000         \$250,000         \$3.25         \$3.125         2.98%           Off-Sites         0.00%         0         0.00         0         0         0         0.00         0         0.00         0         0.00%         0         0.00%         0         0.00%         0         0.00%         0         0.00%         0         0.00%         0         0.00%         0         0.00%         0         0.00%         0         0.00%         0         0.00%         0         0.00%         0         0.00%         0         0.00%         0         0.00%         0         0.00%         8.938         8.53%         8.53%         0         0         0         2.81,500         3.65         52,750         50.37%         2.75%         50.37%         2.51,085         0         0         0         2.81,500         3.62%         5.2750         50.37%         2.50%         2.51,085         0         0         0         2.81,500         3.68         8.25%         10.00%         3.182         3.00%         2.51,085         0         0         0         2.81,500         3.68         8.25%         10.	Description	Factor	% of TOTAL	PER UNIT	PER SQ FT	TDHCA	TDHCA - UW	APPLICATION	APPLICANT	PER SQ FT	PER UNIT	% of TOTAL
Off-Sites         0.00%         0         0.00         9.28         8.938         8.53%           Direct Construction         51.06%         53.834         55.91         4.306,700         4.306,700         4.220,000         4.220,000         54.79         52.750         50.37%           Contractor's Fees         13.76%         8.19%         8.636         8.97         690,900         669,900         690,900         890,900         8.97         8.636         8.25%           Indirect Construction         5.62%         5.925         6.15         473,976         334,000         334,000         473,976         6.15         5,925         5.66%           Ineligible Costs         3.02%         3,182         3.30         254,561         86,000         86,000         254,561         3.30         3,182         3.04%           Interim Financing         4,95%	· · · · · · · · · · · · · · · · · · ·						\$250,000	\$250,000				
Sitework   8.48%   8.938   9.28   715,000	•	, or brug)				. ,			φ250,000			
Direct Construction												
Contingency         5.0%         2.98%         3,139         3.26         251,085         0         0         281,500         3.65         3,519         3.36%           Contractor's Fees         13.76%         8.19%         8.636         8.97         690,900         669,900         669,900         690,900         8.97         8.636         8.25%           Indirect Construction         5.62%         5.925         6.15         473,976         334,000         334,000         473,976         6.15         5.925         5.66%           Ineligible Costs         3.02%         3,182         3.30         254,561         86,000         86,000         254,561         3.30         3,182         3.04%           Developer's Fees         12.76%         10.37%         10.938         11.36         875,000         845,000         845,000         875,000         11.36         10,938         10.44%           Interim Financing         4.95%         5.221         5.42         417,706         136,000         136,000         417,706         5.42         5.21         4.99%           Reserves         2.37%         2,500         2.60         199,992         171,279         200,000         20,000         2.60         2,501			8.48%	8,938	9.28	-				9.28	8,938	8.53%
Contractor's Fees         13.76%         8.19%         8.636         8.97         690,900         669,900         669,900         690,900         8.97         8.636         8.25%           Indirect Construction         5.62%         5,925         6.15         473,976         334,000         334,000         473,976         6.15         5,925         5.66%           Ineligible Costs         3.02%         3,182         3.30         254,561         86,000         86,000         254,561         3.30         3,182         3.04%           Developer's Fees         12.76%         10.37%         10,938         11.36         875,000         845,000         875,000         11.36         10,938         10.44%           Interim Financing         4.95%         5,221         5.42         417,706         136,000         136,000         417,706         5.42         5.21         4.99%           Reserves         2.37%         2,500         2.60         199,992         171,279         200,000         200,000         2.60         2,500         2.39%           TOTAL COST         100.00%         \$105,436         \$109.50         \$8,434,920         \$7,513,880         \$7,455,900         \$8,689         \$73,843         70.51%	Direct Construction		51.06%	53,834	55.91	4,306,700	4,306,700	4,220,000	4,220,000	54.79	52,750	50.37%
Indirect Construction         5.62%         5.925         6.15         473,976         334,000         334,000         473,976         6.15         5.925         5.66%           Ineligible Costs         3.02%         3,182         3.30         254,561         86,000         86,000         254,561         3.30         3,182         3.04%           Developer's Fees         12.76%         10.37%         10.938         11.36         875,000         845,000         875,000         11.36         10,938         10.44%           Interim Financing         4.95%         5,221         5.42         417,706         136,000         136,000         417,706         5.42         5.21         4.99%           Reserves         2.37%         2,500         2.60         199,992         171,279         200,000         200,000         2.60         2,500         2.39%           TOTAL COST         100.00%         \$105,436         \$109.50         \$8,434,920         \$7,513,880         \$7,455,900         \$8,378,643         \$108.77         \$104,733         100.00%           Construction Cost Recap         70.70%         \$74,546         \$77.42         \$5,963,685         \$5,907,400         \$76.69         \$73,843         70.51%	Contingency	5.00%	2.98%	3,139	3.26	251,085	0	0	281,500	3.65	3,519	3.36%
Indirect Construction         5.62%         5.925         6.15         473,976         334,000         334,000         473,976         6.15         5.925         5.66%           Ineligible Costs         3.02%         3,182         3.30         254,561         86,000         86,000         254,561         3.30         3,182         3.04%           Developer's Fees         12.76%         10.37%         10.938         11.36         875,000         845,000         875,000         11.36         10,938         10.44%           Interim Financing         4.95%         5,221         5.42         417,706         136,000         136,000         417,706         5.42         5.21         4.99%           Reserves         2.37%         2,500         2.60         199,992         171,279         200,000         200,000         2.60         2,500         2.39%           TOTAL COST         100.00%         \$105,436         \$109.50         \$8,434,920         \$7,513,880         \$7,455,900         \$8,378,643         \$108.77         \$104,733         100.00%           Construction Cost Recap         70.70%         \$74,546         \$77.42         \$5,963,685         \$5,907,400         \$76.69         \$73,843         70.51%	Contractor's Fees	13.76%	8.19%	8,636	8.97	690,900	669,900	669,900	690,900	8.97	8,636	8.25%
Religible Costs   3.02%   3,182   3.30   254,561   86,000   86,000   254,561   3.30   3,182   3.04%     Developer's Fees   12.76%   10.37%   10,938   11.36   875,000   845,000   845,000   875,000   11.36   10,938   10.44%     Interim Financing   4.95%   5,221   5.42   417,706   136,000   136,000   417,706   5.42   5,221   4.99%     Reserves   2.37%   2,500   2.60   199,992   171,279   200,000   200,000   2.60   2,500   2.39%     TOTAL COST   100.00%   \$105,436   \$109.50   \$8,434,920   \$7,513,880   \$7,455,900   \$8,378,643   \$108.77   \$104,733   100.00%     Construction Cost Recap   70.70%   \$74,546   \$77.42   \$5,963,685   \$5,907,400   \$76.69   \$73,843   70.51%     SOURCES OF FUNDS   SCURCES OF FUNDS   SCU	Indirect Construction											
Developer's Fees         12.76%         10.37%         10,938         11.36         875,000         845,000         845,000         875,000         11.36         10,938         10.44%           Interim Financing         4.95%         5.221         5.42         417,706         136,000         136,000         417,706         5.42         5,221         4.99%           Reserves         2.37%         2.500         2.60         199,992         171,279         200,000         200,000         2.60         2,500         2.39%           TOTAL COST         100.00%         \$105,436         \$109.50         \$8,434,920         \$7,513,880         \$7,455,900         \$8,378,643         \$108.77         \$104,733         100.00%           Construction Cost Recap         70.7%         \$74,546         \$77.42         \$5,963,685         \$5,907,400         \$8,378,643         \$104,733         \$100.00%           SOURCES OF FUNDS         RECOMMENDED           Bank of America         21.26%         \$22,419         \$23.28         \$1,793,500         \$1,400,000         \$1,400,000         \$1,793,500         \$1,793,500         \$680,000         \$76.69         \$875,00           TCAP Permanent Loan Replaceme         8.06%         \$8,500												
Reserves   2,37%   2,500   2.60   199,992   171,279   200,000   200,000   2.60   2,500   2.39%     TOTAL COST   100,00%   \$105,436   \$109.50   \$8,434,920   \$7,513,880   \$7,455,900   \$8,378,643   \$108.77   \$104,733   100.00%     Construction Cost Recap   70,70%   \$74,546   \$77.42   \$5,963,685   \$7,513,880   \$7,455,900   \$8,378,643   \$108.77   \$104,733   100.00%     SOURCES OF FUNDS   SECOMMENDED   SECOMMENDED   SECOMMENDED     Franklin Building Materials   0.00%   \$0   \$0.00   0   \$1,400,000   \$1,400,000   \$1,793,500   \$1,793,500   \$8,750,00     TCAP Permanent Loan Replaceme   8.06%   \$8,500   \$8.83   680,000   0   150,000   150,000   680,000     TRGHT, Inc Equity Proceeds   65,16%   \$68,705   \$71.36   5,496,372   5,639,983   5,837,960   5,496,372   5,496,372   % of Dev. Fee Deferred Developer Fees   0.03%   \$28   \$0.03   2,271   67,940   67,940   2,271   408,771   47%     Additional (Excess) Funds Reqid   5.49%   \$5,785   \$6.01   462,777   255,957   406,500   0   15-Yr Cumulative Cash Flow	•											
Reserves         2.37%         2.500         2.60         199,992         171,279         200,000         200,000         2.60         2.500         2.39%           TOTAL COST         100.00%         \$105,436         \$109.50         \$8,434,920         \$7,513,880         \$7,455,900         \$8,378,643         \$108.77         \$104,733         100.00%           Construction Cost Recap         70.70%         \$74,546         \$77.42         \$5,963,685         \$5,907,400         \$76.69         \$73,843         70.51%           SOURCES OF FUNDS           Bank of America         21.26%         \$22,419         \$23.28         \$1,793,500         \$1,400,000         \$1,400,000         \$1,793,500         \$1,793,500         Developer Fee Available           Franklin Building Materials         0.00%         \$0         \$0.00         0         150,000         150,000         \$150,000         \$150,000         \$80,000         \$875,000         \$875,000           TCAP Permanent Loan Replaceme         8.06%         \$8,500         \$8.83         680,000         0         680,000         680,000         680,000         \$680,000         \$60,000         \$60,000         \$60,000         \$60,000         \$60,000         \$60,000         \$60,000         \$60,000<	-	12.76%	10.37%							11.36	10,938	10.44%
TOTAL COST         100.00%         \$105,436         \$109.50         \$8,434,920         \$7,513,880         \$7,455,900         \$8,378,643         \$108.77         \$104,733         100.00%           Construction Cost Recap         70.70%         \$74,546         \$77.42         \$5,963,685         \$5,907,400         \$76.69         \$73,843         70.51%           SOURCES OF FUNDS           Bank of America         21.26%         \$22,419         \$23.28         \$1,793,500         \$1,400,000         \$1,400,000         \$1,793,500         \$1,793,500         Developer Fee Available           Franklin Building Materials         0.00%         \$0         \$0.00         \$0         \$150,000         \$150,000         \$150,000         \$875,000           TCAP Permanent Loan Replaceme         8.06%         \$8,500         \$8.83         680,000         0         680,000         680,000         680,000           TRGHT, Inc Equity Proceeds         65.16%         \$68,705         \$71.36         5,496,372         5,639,983         5,837,960         5,496,372         5,496,372         \$408,771         47%           Deferred Developer Fees         0.03%         \$28         \$0.03         2,271         67,940         67,940         2,271         408,771         47%	Interim Financing		4.95%	5,221	5.42	417,706	136,000	136,000	417,706	5.42	5,221	4.99%
Construction Cost Recap         70.70%         \$74,546         \$77.42         \$5,963,685         \$5,907,400         \$76.69         \$73,843         70.51%           SOURCES OF FUNDS           Bank of America         21.26%         \$22,419         \$23.28         \$1,793,500         \$1,400,000         \$1,793,500         \$1,793,500         Developer Fee Available           Franklin Building Materials         0.00%         \$0         \$0.00         0         150,000         150,000         0         \$875,000           TCAP Permanent Loan Replaceme         8.06%         \$8,500         \$8.83         680,000         0         680,000         680,000         680,000           TRGHT, Inc Equity Proceeds         65.16%         \$68,705         \$71.36         5,496,372         5,639,983         5,837,960         5,496,372         5,496,372         % of Dev. Fee Deferred           Deferred Developer Fees         0.03%         \$28         \$0.03         2,271         67,940         67,940         2,271         408,771         47%           Additional (Excess) Funds Req'd         5.49%         \$5,785         \$6.01         462,777         255,957         406,500         0         15-Yr Cumulative Cash Flow	Reserves		2.37%	2,500	2.60	199,992	171,279	200,000	200,000	2.60	2,500	2.39%
Construction Cost Recap         70.70%         \$74,546         \$77.42         \$5,963,685         \$5,907,400         \$76.69         \$73,843         70.51%           SOURCES OF FUNDS           Bank of America         21.26%         \$22,419         \$23.28         \$1,793,500         \$1,400,000         \$1,793,500         \$1,793,500         Developer Fee Available           Franklin Building Materials         0.00%         \$0         \$0.00         0         150,000         150,000         0         0         \$875,000           TCAP Permanent Loan Replaceme         8.06%         \$8,500         \$8.83         680,000         0         680,000         680,000         680,000           TRGHT, Inc Equity Proceeds         65.16%         \$68,705         \$71.36         5,496,372         5,639,983         5,837,960         5,496,372         5,496,372         % of Dev. Fee Deferred           Deferred Developer Fees         0.03%         \$28         \$0.03         2,271         67,940         67,940         2,271         408,771         47%           Additional (Excess) Funds Req'd         5.49%         \$5,785         \$6.01         462,777         255,957         406,500         0         15-Yr Cumulative Cash Flow	TOTAL COST		100.00%	\$105,436	\$109.50	\$8,434,920	\$7,513,880	\$7,455,900	\$8,378,643	\$108.77	\$104,733	100.00%
SOURCES OF FUNDS           Bank of America         21.26%         \$22.419         \$23.28         \$1,793,500         \$1,400,000         \$1,793,500         \$1,793,500         \$1,793,500         Developer Fee Available           Franklin Building Materials         0.00%         \$0         \$0.00         0         150,000         150,000         0         0         \$875,000           TCAP Permanent Loan Replaceme         8.06%         \$8,500         \$8.83         680,000         0         680,000         680,000         680,000           TRGHT, Inc Equity Proceeds         65.16%         \$68,705         \$71.36         5,496,372         5,639,983         5,837,960         5,496,372         5,496,372         % of Dev. Fee Deferred           Deferred Developer Fees         0.03%         \$28         \$0.03         2,271         67,940         67,940         2,271         408,771         47%           Additional (Excess) Funds Req'd         5.49%         \$5,785         \$6.01         462,777         255,957         406,500         0         15-Yr Cumulative Cash Flow	Construction Cost R	есар	70.70%			\$5,963,685				\$76.69		70.51%
Bank of America         21.26%         \$22,419         \$23.28         \$1,793,500         \$1,400,000         \$1,793,500         \$1,793,500         Developer Fee Available           Franklin Building Materials         0.00%         \$0         \$0.00         0         150,000         150,000         0         0         \$875,000           TCAP Permanent Loan Replaceme         8.06%         \$8,500         \$8.83         680,000         0         680,000         680,000         680,000           TRGHT, Inc Equity Proceeds         65.16%         \$68,705         \$71.36         5,496,372         5,639,983         5,837,960         5,496,372         5,496,372         % of Dev. Fee Deferred           Deferred Developer Fees         0.03%         \$28         \$0.03         2,271         67,940         67,940         2,271         408,771         47%           Additional (Excess) Funds Req'd         5.49%         \$5,785         \$6.01         462,777         255,957         406,500         0         15-Yr Cumulative Cash Flow	SOURCES OF EUR	IDS								DECOMMENDED		
Franklin Building Materials         0.00%         \$0         \$0.00         0         150,000         150,000         0         0         \$875,000           TCAP Permanent Loan Replaceme         8.06%         \$8,500         \$8.83         680,000         0         680,000         680,000         680,000           TRGHT, Inc Equity Proceeds         65.16%         \$68,705         \$71.36         5,496,372         5,639,983         5,837,960         5,496,372         5,496,372         % of Dev. Fee Deferred           Deferred Developer Fees         0.03%         \$28         \$0.03         2,271         67,940         67,940         2,271         408,771         47%           Additional (Excess) Funds Req'd         5.49%         \$5,785         \$6.01         462,777         255,957         406,500         0         15-Yr Cumulative Cash Flow		.50				04 700 701	<b>#</b> 4 400 005	04 400 000	<b>#4 700 50</b> -		1 -	
TCAP Permanent Loan Replaceme         8.06%         \$8,500         \$8.83         680,000         0         680,000         680,000         680,000           TRGHT, Inc Equity Proceeds         65.16%         \$68,705         \$71.36         5,496,372         5,639,983         5,837,960         5,496,372         5,496,372         % of Dev. Fee Deferred           Deferred Developer Fees         0.03%         \$28         \$0.03         2,271         67,940         67,940         2,271         408,771         47%           Additional (Excess) Funds Req'd         5.49%         \$5,785         \$6.01         462,777         255,957         406,500         0         15-Yr Cumulative Cash Flow											•	
TRGHT, Inc Equity Proceeds         65.16%         \$68,705         \$71.36         5,496,372         5,639,983         5,837,960         5,496,372         5,496,372         % of Dev. Fee Deferred           Deferred Developer Fees         0.03%         \$28         \$0.03         2,271         67,940         67,940         2,271         408,771         47%           Additional (Excess) Funds Req'd         5.49%         \$5,785         \$6.01         462,777         255,957         406,500         0         15-Yr Cumulative Cash Flow	Franklin Building Mate	rials	0.00%	\$0	\$0.00	0	150,000	150,000	0	0	\$875	,000
Deferred Developer Fees         0.03%         \$28         \$0.03         2,271         67,940         67,940         2,271         408,771         47%           Additional (Excess) Funds Req'd         5.49%         \$5,785         \$6.01         462,777         255,957         406,500         0         15-Yr Cumulative Cash Flow	TCAP Permanent Loa	an Replacem	€ 8.06%	\$8,500	\$8.83	680,000	0		680,000	680,000		
Deferred Developer Fees         0.03%         \$28         \$0.03         2,271         67,940         67,940         2,271         408,771         47%           Additional (Excess) Funds Req'd         5.49%         \$5,785         \$6.01         462,777         255,957         406,500         0         15-Yr Cumulative Cash Flow	TRGHT, Inc Equity F	Proceeds	65.16%	\$68,705	\$71.36	5,496,372	5,639,983	5,837,960	5,496,372	5,496,372	% of Dev. F	ee Deferred
Additional (Excess) Funds Req'd 5.49% \$5,785 \$6.01 462,777 255,957 406,500 0 15-Yr Cumulative Cash Flow	Deferred Developer Fe	ees	0.03%		\$0.03		67.940	67.940	2.271	408.771	47	7%
	•						·	5.,5.0	·			
\$6,434,92U \$7,513,88U \$7,405,9UU \$8,378,043 \$8,778,043 \$877,777	, ,	iiuo ived a	3.49%	ψυ, 1 ο ο	φυ.υ ι			Φ7 4FF 000			†	
	TOTAL SOURCES					φσ,434,920	088,616,14	φ1,455,900	φο,378,643	φσ,378,b43	] \$8//	,,,,,

#### MULTIFAMILY COMPARATIVE ANALYSIS (continued)

San Elizario Palms , San Elizario, R3 TCAP / 9% HTC #10709\_08163

#### DIRECT CONSTRUCTION COST ESTIMATE

Marshall & Swift Residential Cost Handbook
Average Quality Multiple Residence Basis

CATEGORY	FACTOR	UNITS/SQ FT	PER SF	AMOUNT
Base Cost				\$0
Adjustments				
Exterior Wall Finish			\$0.00	\$0
Elderly			0.00	C
9-Ft. Ceilings			0.00	C
Roofing			0.00	C
Subfloor			(2.42)	(186,408
Floor Cover			2.38	183,327
Breezeways/Balconies	\$22.95		0.00	C
Plumbing Fixtures	\$835		0.00	C
Rough-ins	\$410		0.00	C
Built-In Appliances	\$1,800	80	1.87	144,000
Exterior Stairs	\$1,875		0.00	(
Enclosed Corridors	(\$9.92)		0.00	C
Heating/Cooling			1.83	140,961
Garages/Carports			0.00	(
Comm &/or Aux Bldgs			0.00	C
Other: fire sprinkler	\$2.15	77,028	2.15	165,610
SUBTOTAL			5.81	447,490
Current Cost Multiplier	1.01		0.06	4,475
Local Multiplier			(5.81)	(447,490
TOTAL DIRECT CONSTRUC	CTION COST	S	\$0.06	\$4,475
Plans, specs, survy, bld prm	3.90%		(\$0.00)	(\$175
Interim Construction Interes	3.38%		(0.00)	(151
Contractor's OH & Profit	11.50%		(0.01)	(515
NET DIRECT CONSTRUCTI	ON COSTS		\$0.05	\$3,63

#### PAYMENT COMPUTATION

Primary	\$1,793,500	Amort	360
Int Rate	7.21%	DCR	1.62

Secondary	\$680,000	Amort	360
Int Rate	1.00%	Subtotal DCR	1.37

Additional	\$5,496,372	Amort	
Int Rate		Aggregate DCR	1.37

# RECOMMENDED FINANCING STRUCTURE APPLICANT'S NOI:

Primary Debt Service \$146,235 26,232 Secondary Debt Service Additional Debt Service 20,100 NET CASH FLOW \$29,184

Primary	\$1,793,500	Amort	360
Int Rate	7.21%	DCR	1.52

Secondary	\$385,000	Amort	360
Int Rate	5.50%	Subtotal DCR	1.29

Additional	dditional \$295,000		360
Int Rate	5.50%	Aggregate DCR	1.15

#### OPERATING INCOME & EXPENSE PROFORMA: RECOMMENDED FINANCING STRUCTURE (APPLICANT'S NOI)

INCOME	at 2.	00%	YEAR 1	YEAR 2	YEAR 3	YEAR 4	YEAR 5
POTENTIA	AL GROSS R	ENT	\$550,920	\$561,938	\$573,177	\$584,641	\$596,334
Secondar	y Income		9,600	9,792	9,988	10,188	10,391
Other Sup	pport Income:		0	0	0	0	0
POTENTIA	AL GROSS IN	COME	560,520	571,730	583,165	594,828	606,725
Vacancy a	& Collection L	oss	(42,036)	(42,880)	(43,737)	(44,612)	(45,504)
Employee	or Other No	n-Rental	0	0	0	0	0
EFFECTIV	E GROSS IN	ICOME	\$518,484	\$528,851	\$539,428	\$550,216	\$561,221
EXPENSE	S at 3.0	00%					
General 8	Administrativ	ve	\$23,000	\$23,690	\$24,401	\$25,133	\$25,887
Managem	nent		31,000	31,620	32,252	32,897	33,555
Payroll &	Payroll Tax		90,000	92,700	95,481	98,345	101,296
Repairs &	Maintenance	Э	30,000	30,900	31,827	32,782	33,765
Utilities			18,000	18,540	19,096	19,669	20,259
Water, Se	ewer & Trash		15,000	15,450	15,914	16,391	16,883
Insurance	)		16,000	16,480	16,974	17,484	18,008
Property 1	Гах		34,000	35,020	36,071	37,153	38,267
Reserve f	or Replaceme	ents	20,000	20,600	21,218	21,855	22,510
TDHCA C	Compliance F	ee	3,200	3,296	3,395	3,497	3,602
TCAP As	set Oversight	Fee	0	0	0	0	0
Other			1,000	1,030	1,061	1,093	1,126
TOTAL EX	PENSES	-	\$281,200	\$289,326	\$297,689	\$306,298	\$315,158
NET OPER	RATING INCO	OME	\$237,284	\$239,525	\$241,738	\$243,919	\$246,063
DE	BT SERVICE	•					
First Lien F	inancing		\$146,235	\$146,235	\$146,235	\$146,235	\$146,235
Second Lie	en		26,232	26,232	26,232	26,232	26,232
Other Final	ncing	_	20,100	20,100	20,100	20,100	20,100
NET CASH	H FLOW		\$44,718	\$46,959	\$49,172	\$51,353	\$53,497
DEBT COV	VERAGE RA	TIO	1.23	1.24	1.26	1.27	1.28

YEAR 10	YEAR 15	YEAR 20	YEAR 30
\$658,400	\$726,927	\$802,586	\$978,348
11,473	12,667	13,985	17,048
0	0	0	0
669,873	739,594	816,572	995,396
(50,240)	(55,470)	(61,243)	(74,655)
0	0	0	0
\$619,633	\$684,125	\$755,329	\$920,742
\$30,010	\$34,790	\$40,331	\$54,201
37,048	40,904	45,161	55,051
117,430	136,133	157,816	212,091
39,143	45,378	52,605	70,697
23,486	27,227	31,563	42,418
19,572	22,689	26,303	35,348
20,876	24,201	28,056	37,705
44,362	51,428	59,619	80,123
26,095	30,252	35,070	47,131
4,175	4,840	5,611	7,541
0	0	0	0
1,305	1,513	1,754	2,357
\$363,502	\$419,354	\$483,888	\$644,664
\$256,131	\$264,771	\$271,441	\$276,078
\$146,235	\$146,235	\$146,235	\$146,235
26,232	26,232	26,232	26,232
20,100	20,100	20,100	20,100
\$63,565	\$72,205	\$78,875	\$83,512
1.33	1.37	1.41	1.43

	APPLICANT'S	TDHCA	APPLICANT'S	TDHCA	
	TOTAL	TOTAL	REHAB/NEW	REHAB/NEW	
CATEGORY	AMOUNTS	AMOUNTS	ELIGIBLE BASIS	ELIGIBLE BASIS	
Acquisition Cost					
Purchase of land	\$250,000	\$250,000			
Purchase of buildings					
Off-Site Improvements					
Sitework	\$715,000	\$715,000	\$715,000	\$715,000	
Construction Hard Costs	\$4,220,000	\$4,306,700	\$4,220,000	\$4,306,700	
Contractor Fees	\$690,900	\$690,900	\$690,900	\$690,900	
Contingencies	\$281,500	\$251,085	\$246,750	\$251,085	
Eligible Indirect Fees	\$473,976	\$473,976	\$473,976	\$473,976	
Eligible Financing Fees	\$417,706	\$417,706	\$417,706	\$417,706	
All Ineligible Costs	\$254,561	\$254,561			
Developer Fees					
Developer Fees	\$875,000	\$875,000	\$875,000	\$875,000	
Development Reserves	\$200,000	\$199,992			
TOTAL DEVELOPMENT COSTS	\$8,378,643	\$8,434,920	\$7,639,332	\$7,730,367	

Deduct from Basis:		
All grant proceeds used to finance costs in eligible basis		
B.M.R. loans used to finance cost in eligible basis		
Non-qualified non-recourse financing		
Non-qualified portion of higher quality units [42(d)(3)]		
Historic Credits (on residential portion only)		
TOTAL ELIGIBLE BASIS	\$7,639,332	\$7,730,367
High Cost Area Adjustment	130%	130%
TOTAL ADJUSTED BASIS	\$9,931,132	\$10,049,477
Applicable Fraction	100%	100%
TOTAL QUALIFIED BASIS	\$9,931,132	\$10,049,477
Applicable Percentage	9.00%	9.00%
TOTAL AMOUNT OF TAX CREDITS	\$893,802	\$904,453

Syndication Proceeds 0.6699 \$5,987,874 \$6,059,229

Total Tax Credits (Eligible Basis Method) \$893,802 \$904,453 Syndication Proceeds \$5,987,874 \$6,059,229

Previously Awarded Tax Credits \$820,436

Syndication Proceeds \$5,496,372

Gap of Syndication Proceeds Needed \$5,905,143

Total Tax Credits (Gap Method) \$881,453



#### TEXAS DEPARTMENT OF HOUSING AND COMMUNITY AFFAIRS

Real Estate Analysis Division Underwriting Report - R3 TCAP / 9% HTC ADDENDUM

Development Name:	San Elizario Palms	Date:	June 25, 2010
Address:	808 ft Southeast of Herring Rd, off Socorro Rd	FILE NUMBER:	10709 / 08163
City:	San Elizario	Population:	Family
County:	El Paso	Activity:	New Construction

	Amount	Interest	Amort/Term	<b>Lien Position</b>
Request: Permanent Loan Replacement	\$680,000	1.00%	30/30	2nd
Recommendation: Permanent Loan Replacement	\$680,000	1.00%	30/18	2nd
Request: Housing Tax Credit (Annual)	\$820,436			
Recommendation: Housing Tax Credit (Annual)	\$820,436			

The recommended Housing Tax Credit award amount was calculated using the previously awarded housing tax credit allocation.

#### **Conditions to Recommendation**

1 Should the terms and rates of the proposed debt or syndication change, the transaction should be reevaluated and an adjustment to the credit allocation amount may be warranted.

Property Summary						
# Units	80	Acreage:	8.6			
Year Built	N/A	Units/Acre:	9.30			
Current Occupancy	0%	Flood Zone:	Yes			
Number Buildings	20	Zoning:	0			
Units/Building	4	Stabilized DCR:	1.15			

TDHCA SET-ASIDES for LURA							
Income Limit	Rent Limit	Number of Units					
30% of AMI	30% of AMI	8					
60% of AMI	60% of AMI	72					

The Applicant is requesting funds under the TCAP Round 3 Permanent Loan Replacement initiative in the amount of \$680,000 primarily to fund a gap in financing due to higher total development costs and lower syndication proceeds.

#### **Operating Pro Forma**

The Applicant's projected rents collected per unit were calculated by subtracting tenant-paid utilities as of 2009, maintained by the Housing Authority of the City of El Paso from 2009 program rent limits. Tenants will be required to pay electric and gas utilities and water and sewer costs. The Underwriter's projected rents collected per unit were calculated by subtracting tenant paid utilities from the 2009 program rents. The Applicant's estimate of secondary income and vacancy and collection loss are in line with underwriting guidelines.

The Applicant's total annual operating expense projection of \$3,515 per unit is within 5% of the Underwriter's estimate of \$3,520 per unit derived from the TDHCA database and third party data sources.

The Underwriter's estimate includes a TCAP Asset Oversight Fee of \$50/unit/year, which the Applicant's estimate does not. If the fee was included in the Applicant's estimate, the Applicant's total expenses would still be within 5% of the Underwriter's, and the Applicant's DCR would fall to 1.14.

The Applicant's effective gross income, expenses and net operating income are all within 5% of the Underwriters estimate; therefore, the Applicant's year one pro forma will be used to determine the development's debt capacity. The Applicant's submitted pro forma does meet current Department guidelines with regard to the DCR limit. Additionally, both the Applicant's and the Underwriter's expense to income ratio of 54.24% and 52.68% respectively are within the Department's maximum allowable 65%, and the development is considered to be financially feasible.

#### **Uses of Funds/Scope of Work**

Since the previous underwriting, the Applicant purchased the property for \$250K on 10/29/2008.

The Underwriter reduced the Applicant's eligible interim financing fees by \$181,344 to bring the eligible interest expense down to one year of fully drawn interest expense. This results in an equivalent reduction to the Applicant's eligible basis estimate.

The Applicant's total development costs increased by \$922,743 from original underwriting. This increase includes the addition of \$281K in contingency (no contingency was included at original application), and interim financing fees, which is the result of a \$3.95M increase in the loan amount.

The Applicant had indicated no increases in sitework, direct construction, nor reserve costs since the original underwriting of the development.

The Applicant's eligible contingency costs were adjusted down by \$34,750 to meet the Department quideline of 5% of eligible sitework and direct construction costs for new construction developments.

The Applicant's cost schedule will be used to determine the development's need for permanent funds and to calculate eligible basis because the Applicant's total development cost is within 5% of the Underwriter's estimate.

An eligible basis of \$7,639,332 supports annual tax credits of \$893,802.

#### Source of Funds

The syndication rate of \$0.67 is \$0.11 lower than the syndication rate utilized during the most recent underwriting, resulting in a decrease in proceeds created by the tax credit allocation.

Bank of America will continue to provide financing for the development. The construction loan has increased from \$2,150,000 to \$6,100,000 since original underwriting, and will have a term of 24 months with an interest rate of LIBOR plus 3.5%. The permanent loan has increased from \$1,400,000 to \$2,200,000 and will have an amortization of 30 years with a term of 18 years at a fixed interest rate of 7.21%.

The previously proposed loan from Franklin Building Materials has been eliminated from the financing structure.

The Applicant has requested that the TCAP Permanent Replacement Loan be in the amount of \$680,000, with an interest rate of 1.0%, and a term and amortization of 30 years. This loan is to be in a second lien position.

#### **Underwriting Assumptions/Limiting Conditions**

Only those portions of the report that are materially affected by the proposed changes are discussed above. This report should be read in conjunction with the original underwriting report for a full evaluation of the originally proposed development plan and structure.

The Applicant's total development cost estimate less permanent loans of \$2,880,000 indicate the need for \$5,498,643 in gap funds. Based on the requested syndication terms, a tax credit allocation of \$820,775 annually would be required to fill this gap in financing. Of the three possible tax credit allocations, previously awarded credits (\$820,436), the gap-driven amount (\$820,775), and the eligible basis-derived estimate (\$893,802), the previously awarded amount is recommended resulting in proceeds of \$5,496,372 based on a syndication rate of 67%. The Underwriter's recommended financing structure indicates a need for \$2,271 in additional funds. Deferred developer fees in this amount appear to be repayable within 1 year of stabilized operation.

The Underwriter recommends a TCAP Permanent Replacement loan not to exceed \$680,000, at a 1.0% interest rate. Pursuant to the TCAP policy, "the loan term shall be parity of term with the first lien." Therefore, consistent with the first lien debt, the TCAP loan is recommended to be structured with a 18 year term and 30 year amortization period.

Underwriter:	D.P. Burrell	Date:	25-Jun-10	
Manager of Real Estate Analysis:	Audrey Martin	Date:	25-Jun-10	
Director of Real Estate Analysis:	Brent Stewart	Date:	25-Jun-10	

#### MULTIFAMILY COMPARATIVE ANALYSIS

#### San Elizario Palms , San Elizario, R3 TCAP / 9% HTC #10709

Type of Unit Number	Bedrooms	No. of Baths	Size in SF	Gross Rent Lmt.	Rent Collected			Rent per Month	Rent per SF	Tnt-Pd Util	Trash Only
TC 30% 1	1	1	706	\$288	190	·		\$190	\$0.27	\$98.00	\$18.00
TC 30% 4	2	1.5	905	\$346	226			\$904	\$0.25	\$120.00	\$18.00
TC 30% 2	3	2	1,035	\$400	259			\$518	\$0.25	\$141.00	\$18.00
TC 30% 1	4	2	1,221	\$446	282			\$282	\$0.23	\$164.00	\$18.00
TC 60% 3	1	1	706	\$576	478			\$1,434	\$0.68	\$98.00	\$18.00
TC 60% 36	2	1.5	905	\$693	573			\$20,628	\$0.63	\$120.00	\$18.00
TC 60% 30	3	2	1,035	\$800	659			\$19,770	\$0.64	\$141.00	\$18.00
TC 60% 3	4	2	1,221	\$892	728			\$2,184	\$0.60	\$164.00	\$18.00
TOTAL: 80		AVERAGE:	963		\$574			\$45,910	\$0.60	\$129.50	\$18.00
INCOME	Total Net	Rentable Sq Ft:	77,028		TDHCA	TDHCA - UW	APPLICATION	APPLICANT	COUNTY	IREM REGION	COMPT. REGION
POTENTIAL GROSS	RENT				\$550,920	\$449,856	\$443,496	\$550,920	El Paso		13
Secondary Income			Per Unit Per Month:	\$10.00	9,600	9,600	9,600	9,600	\$10.00	Per Unit Per Month	
Other Support Income:	INICOME				\$560,520	0	\$4E2.006	\$560.530	\$0.00	Per Unit Per Month	
POTENTIAL GROSS  Vacancy & Collection Lo		% of Pot	ential Gross Income:	-7.50%	(42,039)	\$459,456 (34,459)	\$453,096 (33,984)	\$560,520 (42,036)	-7.50%	of Potential Gross In	
Employee or Other Non				7.50%	0	0	(00,001)	(12,000)	7.50%	or rotertial Gross in	ilicome
EFFECTIVE GROSS					\$518,481	\$424,997	\$419,112	\$518,484			
EXPENSES		% OF EGI	PER UNIT	PER SQ FT			·		PER SQ FT	PER UNIT	% OF EGI
General & Administrativ	/e	4.54%	\$294	0.31	\$23,527	\$26,424	\$23,000	\$23,000	\$0.30	\$288	4.44%
Management		5.00%	324	0.34	25,924	21,250	20,500	31,000	0.40	388	5.98%
Payroll & Payroll Tax		16.65%	1,079	1.12	86,322	86,322	90,000	90,000	1.17	1,125	17.36%
Repairs & Maintenance	,	4.28%	277	0.29	22,175	27,282	30,000	30,000	0.39	375	5.79%
Utilities		4.16%	270	0.28	21,564	20,560	18,000	18,000	0.23	225	3.47%
Water, Sewer, Trash		4.18%	271	0.28	21,654	19,224	15,000	15,000	0.19	188	2.89%
Property Insurance		2.97%	193	0.20	15,406	15,406	16,000	16,000	0.21	200	3.09%
Property Tax	2.094084	7.11%	461	0.48	36,856	34,440	34,000	34,000	0.44	425	6.56%
Reserve for Replaceme	ents	3.86%	250	0.26	20,000	20,000	20,000	20,000	0.26	250	3.86%
TDHCA Compliance Fe	es	0.62%	40	0.04	3,200	3,200	3,200	3,200	0.04	40	0.62%
TCAP Asset Oversight	Fees	0.77%	50	0.05	4,000	0	0		0.00	0	0.00%
Other: Supportive Servi	ices	0.19%	13	0.01	1,000	1,000	1,000	1,000	0.01	13	0.19%
TOTAL EXPENSES		54.32%	\$3,520	\$3.66	\$281,627	\$275,107	\$270,700	\$281,200	\$3.65	\$3,515	54.24%
NET OPERATING INC	С	45.68%	\$2,961	\$3.07	\$236,854	\$149,889	\$148,412	\$237,284	\$3.08	\$2,966	45.76%
DEBT SERVICE											
Bank of America		34.60%	\$2,242	\$2.33	\$179,379	\$112,901	\$112,901	\$178,308	\$2.31	\$2,229	34.39%
Franklin Building Materia	ıls	5.06%	\$328	\$0.34	26,246	0		26,224	\$0.34	\$328	5.06%
Additional Financing		0.00%	\$0	\$0.00	0	0			\$0.00	\$0	0.00%
NET CASH FLOW		6.02%	\$390	\$0.41	\$31,230	\$36,988	\$35,511	\$32,752	\$0.43	\$409	6.32%
AGGREGATE DEBT CO	VERAGE F	RATIO			1.15	1.33	1.31	1.16			<del></del> -
RECOMMENDED DEBT	COVERAC	SE RATIO				•		1.15			
CONSTRUCTION CO	<u>ost</u>						•				
Description	Factor	% of TOTAL	PER UNIT	PER SQ FT	TDHCA	TDHCA - UW	APPLICATION	APPLICANT	PER SQ FT	PER UNIT	% of TOTAL
Acquisition Cost (site of		2.96%	\$3,125	\$3.25	\$250.000	\$250,000	\$250,000	\$250.000	\$3.25	\$3,125	2.98%
Off-Sites	0,	0.00%	0	0.00	0	0	0	<b>V</b> _00,000	0.00	0	0.00%
Sitework		8.48%	8,938	9.28	715,000	715,000	715,000	715,000	9.28	8,938	8.53%
Direct Construction		51.06%	53,834	55.91	4,306,700	4,306,700	4,220,000	4,220,000	54.79	52,750	50.37%
Contingency	5.00%	2.98%	3,139	3.26	251,085	0	0	281,500	3.65	3,519	3.36%
Contractor's Fees	13.76%	8.19%	8,636	8.97	690,900	669,900	669,900	690,900	8.97	8,636	8.25%
Indirect Construction		5.62%	5,925	6.15	473,976	334,000	334,000	473,976	6.15	5,925	5.66%
Ineligible Costs		3.02%	3,182	3.30	254,561	86,000	86,000	254,561	3.30	3,182	3.04%
Developer's Fees	12.76%	10.37%	10,938	11.36	875,000	845,000	845,000	875,000	11.36	10,938	10.44%
Interim Financing		4.95%	5,221	5.42	417,706	136,000	136,000	417,706	5.42	5,221	4.99%
Reserves		2.37%	2,500	2.60	200,000	171,279	200,000	200,000	2.60	2,500	2.39%
TOTAL COST		100.00%	\$105,437	\$109.50	\$8,434,928	\$7,513,880	\$7,455,900	\$8,378,643	\$108.77	\$104,733	100.00%
Construction Cost Rec	ар	70.70%	\$74,546	\$77.42	\$5,963,685	ψ1,010,000	ψ1,100,000	\$5,907,400	\$76.69	\$73,843	70.51%
SOURCES OF FUND	•				,			. , . ,			
Bank of America	<u>~</u>	26 000/	\$27 F00	\$30 FC	\$2,200,000	\$1,400,000	\$1,400,000	\$2,200,000	\$2,200,000	Dovedent 5	ioo Avoilette
	le.	26.08% 0.00%	\$27,500	\$28.56 \$0.00	\$2,200,000	150,000	150,000	\$2,200,000	\$2,200,000	\$875	ee Available
Franklin Building Materia  TCAP Permanent Loan			\$0 \$8 500		680,000	0	130,000	680,000	680,000	φστο	,,,,,,,,,,
	•		\$8,500	\$8.83	5,496,372	5,639,983	5,837,960	5,496,372	5,496,372	0/ af Day 5	ion Deferred
TRGHT, Inc Equity Pro		65.16%	\$68,705	\$71.36							ee Deferred
Deferred Developer Fees		0.03%	\$28	\$0.03	2,271	67,940	67,940	2,271	2,271		%
Additional (Excess) Fund	rs ked.q	0.67%	\$704	\$0.73	56,285 \$9,434,039	255,957 \$7,512,990	¢7 455 000	0 \$0.270.642	0 \$0.279.642		tive Cash Flow
TOTAL SOURCES					\$8,434,928	\$7,513,880	\$7,455,900	\$8,378,643	\$8,378,643	\$681	,033

#### MULTIFAMILY COMPARATIVE ANALYSIS (continued)

San Elizario Palms , San Elizario, R3 TCAP / 9% HTC #10709

#### DIRECT CONSTRUCTION COST ESTIMATE

Marshall & Swift Residential Cost Handbook Average Quality Multiple Residence Basis

CATEGORY	FACTOR	UNITS/SQ FT	PER SF	AMOUNT
Base Cost				\$0
Adjustments				
Exterior Wall Finish			\$0.00	\$0
Elderly			0.00	0
9-Ft. Ceilings			0.00	0
Roofing			0.00	0
Subfloor			(2.42)	(186,408)
Floor Cover			2.38	183,327
Breezeways/Balconies	\$22.95		0.00	0
Plumbing Fixtures	\$835		0.00	0
Rough-ins	\$410		0.00	0
Built-In Appliances	\$1,800	80	1.87	144,000
Exterior Stairs	\$1,875		0.00	0
Enclosed Corridors	(\$9.92)		0.00	0
Heating/Cooling			1.83	140,961
Garages/Carports			0.00	0
Comm &/or Aux Bldgs			0.00	0
Other: fire sprinkler	\$2.15	77,028	2.15	165,610
SUBTOTAL			5.81	447,490
Current Cost Multiplier	1.01		0.06	4,475
Local Multiplier			(5.81)	(447,490)
TOTAL DIRECT CONSTRU	CTION COST	S	\$0.06	\$4,475
Plans, specs, survy, bld prm	3.90%		(\$0.00)	(\$175)
Interim Construction Interes	3.38%		(0.00)	(151)
Contractor's OH & Profit	11.50%		(0.01)	(515)
NET DIRECT CONSTRUCT	ION COSTS		\$0.05	\$3,635

#### PAYMENT COMPUTATION

Primary	\$2,200,000	Amort	360
Filliary	\$2,200,000	AIIIUIT	300
Int Rate	7.21%	DCR	1.32

Secondary	\$680,000	Amort	360	
Int Rate	1.00%	Subtotal DCR	1.15	

Additional	\$5,496,372	Amort	
Int Rate		Aggregate DCR	1.15

# RECOMMENDED FINANCING STRUCTURE APPLICANT'S NOI:

 Primary Debt Service
 \$179,379

 Secondary Debt Service
 26,246

 Additional Debt Service
 0

 NET CASH FLOW
 \$31,659

Primary	\$2,200,000	Amort	360
Int Rate	7.21%	DCR	1.32

Secondary	Secondary \$680,000		360	
Int Rate	1.00%	Subtotal DCR	1.15	

Additional	\$5,496,372	Amort	0
Int Rate	0.00%	Aggregate DCR	1.15

#### OPERATING INCOME & EXPENSE PROFORMA: RECOMMENDED FINANCING STRUCTURE (APPLICANT'S NOI)

INCOME at 2.00%	YEAR 1	YEAR 2	YEAR 3	YEAR 4	YEAR 5
POTENTIAL GROSS RENT	\$550,920	\$561,938	\$573,177	\$584,641	\$596,334
Secondary Income	9,600	9,792	9,988	10,188	10,391
Other Support Income:	0	0	0	0	0
POTENTIAL GROSS INCOME	560,520	571,730	583,165	594,828	606,725
Vacancy & Collection Loss	(42,036)	(42,880)	(43,737)	(44,612)	(45,504)
Employee or Other Non-Rental	0	0	0	0	0
EFFECTIVE GROSS INCOME	\$518,484	\$528,851	\$539,428	\$550,216	\$561,221
EXPENSES at 3.00%					
General & Administrative	\$23,000	\$23,690	\$24,401	\$25,133	\$25,887
Management	31,000	31,620	32,252	32,897	33,555
Payroll & Payroll Tax	90,000	92,700	95,481	98,345	101,296
Repairs & Maintenance	30,000	30,900	31,827	32,782	33,765
Utilities	18,000	18,540	19,096	19,669	20,259
Water, Sewer & Trash	15,000	15,450	15,914	16,391	16,883
Insurance	16,000	16,480	16,974	17,484	18,008
Property Tax	34,000	35,020	36,071	37,153	38,267
Reserve for Replacements	20,000	20,600	21,218	21,855	22,510
TDHCA Compliance Fee	3,200	3,296	3,395	3,497	3,602
TCAP Asset Oversight Fee	0	0	0	0	0
Other	1,000	1,030	1,061	1,093	1,126
TOTAL EXPENSES	\$281,200	\$289,326	\$297,689	\$306,298	\$315,158
NET OPERATING INCOME	\$237,284	\$239,525	\$241,738	\$243,919	\$246,063
DEBT SERVICE					
First Lien Financing	\$179,379	\$179,379	\$179,379	\$179,379	\$179,379
Second Lien	26,246	26,246	26,246	26,246	26,246
Other Financing	0	0	0	0	0
NET CASH FLOW	\$31,659	\$33,900	\$36,114	\$38,294	\$40,438
DEBT COVERAGE RATIO	1.15	1.16	1.18	1.19	1.20

YEAR 10	YEAR 15	YEAR 20	YEAR 30
\$658,400	\$726,927	\$802,586	\$978,348
11,473	12,667	13,985	17,048
0	0	0	0
669,873	739,594	816,572	995,396
(50,240)	(55,470)	(61,243)	(74,655)
0	0	0	0
\$619,633	\$684,125	\$755,329	\$920,742
\$30,010	\$34,790	\$40,331	\$54,201
37,048	40,904	45,161	55,051
117,430	136,133	157,816	212,091
39,143	45,378	52,605	70,697
23,486	27,227	31,563	42,418
19,572	22,689	26,303	35,348
20,876	24,201	28,056	37,705
44,362	51,428	59,619	80,123
26,095	30,252	35,070	47,131
4,175	4,840	5,611	7,541
0	0	0	0
1,305	1,513	1,754	2,357
\$363,502	\$419,354	\$483,888	\$644,664
\$256,131	\$264,771	\$271,441	\$276,078
-			
\$179,379	\$179,379	\$179,379	\$179,379
26,246	26,246	26,246	26,246
0	0	0	0
\$50,506	\$59,146	\$65,816	\$70,454
1.25	1.29	1.32	1.34

#### HTC ALLOCATION ANALYSIS -San Elizario Palms , San Elizario, R3 TCAP / 9% HTC #10709

	APPLICANT'S	TDHCA	APPLICANT'S	TDHCA
	TOTAL	TOTAL	REHAB/NEW	REHAB/NEW
CATEGORY	AMOUNTS	AMOUNTS	ELIGIBLE BASIS	ELIGIBLE BASIS
Acquisition Cost				
Purchase of land	\$250,000	\$250,000		
Purchase of buildings				
Off-Site Improvements				
Sitework	\$715,000	\$715,000	\$715,000	\$715,000
Construction Hard Costs	\$4,220,000	\$4,306,700	\$4,220,000	\$4,306,700
Contractor Fees	\$690,900	\$690,900	\$690,900	\$690,900
Contingencies	\$281,500	\$251,085	\$246,750	\$251,085
Eligible Indirect Fees	\$473,976	\$473,976	\$473,976	\$473,976
Eligible Financing Fees	\$417,706	\$417,706	\$417,706	\$417,706
All Ineligible Costs	\$254,561	\$254,561		
Developer Fees				
Developer Fees	\$875,000	\$875,000	\$875,000	\$875,000
Development Reserves	\$200,000	\$200,000		
TOTAL DEVELOPMENT COSTS	\$8,378,643	\$8,434,928	\$7,639,332	\$7,730,367

Deduct from Basis:		
All grant proceeds used to finance costs in eligible basis		
B.M.R. loans used to finance cost in eligible basis		
Non-qualified non-recourse financing		
Non-qualified portion of higher quality units [42(d)(3)]		
Historic Credits (on residential portion only)		
TOTAL ELIGIBLE BASIS	\$7,639,332	\$7,730,367
High Cost Area Adjustment	130%	130%
TOTAL ADJUSTED BASIS	\$9,931,132	\$10,049,477
Applicable Fraction	100%	100%
TOTAL QUALIFIED BASIS	\$9,931,132	\$10,049,477
Applicable Percentage	9.00%	9.00%
TOTAL AMOUNT OF TAX CREDITS	\$893,802	\$904,453

Syndication Proceeds 0.6699 \$5,987,874 \$6,059,229

Total Tax Credits (Eligible Basis Method) \$893,802 \$904,453 Syndication Proceeds \$5,987,874 \$6,059,229

Previously Awarded Tax Credits \$820,436

Syndication Proceeds \$5,496,372

Gap of Syndication Proceeds Needed \$5,498,643

Total Tax Credits (Gap Method) \$820,775



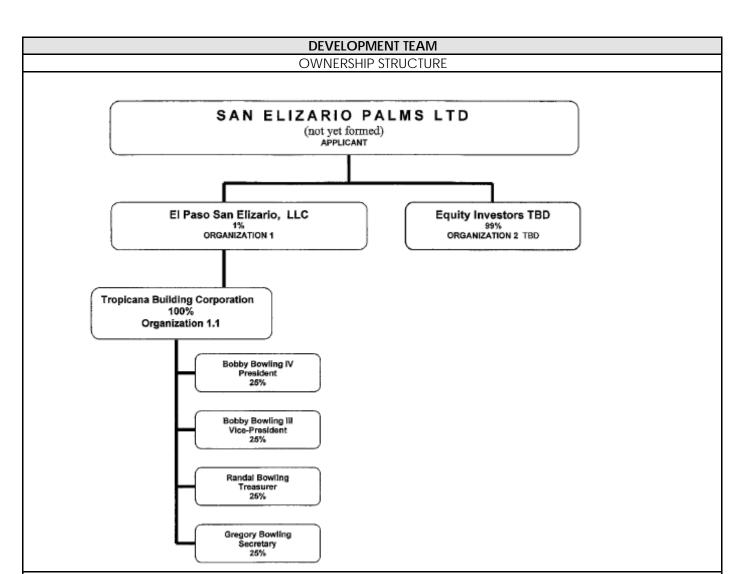
#### TEXAS DEPARTMENT OF HOUSING AND COMMUNITY AFFAIRS

Real Estate Analysis Division Underwriting Report

REPORT DATE: 06/19/08 PROGRAM: 9% HTC FILE NUMBER: 08163

		DE\	VELOPME <b>N</b>	JT			
		San E	Elizario Pa	ılms			
Location: 8	308 feet Southeast of He	rring Road, off S	ocorro Roa	ad		Re	gion: 13
City: San Eliz	zario	County: El Pas	6O	Zip:	79849	x QCT	DDA
Key Attribute	s: Family, New Const	ruction, Rural		<del></del>			<del></del>
		AL	LOCATIO	N .			
			REQUEST			OMMENDATI	_
TDHCA Progr		Amount	Interest	Amort/Term	Amount	Interest	Amort/Term
Housing Tax Cr	redit (Annual)	\$748,456			\$748,456		
		C(	ONDITION	S			
more than 2 Should the	eview, and acceptance in 30 days old . e terms and rates of the id and an adjustment to t	proposed debt	or syndica	tion change,	the transaction		
		SAI	LIENT ISSU	ES			
Γ		TDHCA S	ET-ASIDES f	or LURA			]
	Income Limit		Rent Limit		Number of	f Units	
	30% of AMI		30% of AIV		8		
L	60% of AMI	6	0% of AM		72		]
	PROS				CONS	S	
0				income ratio guideline, re targeting, bu The propose	nt's and Under o is only slightly iflecting exten: ut still accepta id number of to % households	less than th sive deep re able. wo-bedroor	ne maximum ent m units
targeting 60% households may be more than the demand for such units given the Market Analyst's high capture rates for this unit type.							
		PREVIOUS UN	DERWRITII	NG REPORTS			
No previous r	reports.						

This section intentionally left blank.



#### CONTACT

Contact: R.L. "Bobby" Bowling IV Phone: (915) 821-3550 Fax: (915) 821-3556

Email: bbowling4@aol.com

#### **KEY PARTICIPANTS**

Name	Net Assets	Liquidity <sup>1</sup>	# Completed Developments
El Paso San Elizario, LLC	N/.	A	N/A
Tropicana Building Corporation	N/.	A	16
Bobby Bowling IV	N/A		16
Bobby Bowling III	N/A		16
Randall Bowling	N/A		16
Gregory Bowling	N/.	A	16

<sup>&</sup>lt;sup>1</sup> Liquidity = Current Assets - Current Liabilities

#### **IDENTITIES of INTEREST**

 The Applicant, Developer, General Contractor, property manager, and supportive services provider are related entities. These are common relationships for HTC-funded developments.

#### **PROPOSED SITE** SITE PLAN **PARKING** COMMUNITY CENTER ONE BEDROOM UNITS: 18 x 2 \* 32 PARKING SPACES REQUI PONDING AREA TWO BEDROOM UNITS: 38 x 2 = 72 PARKING SPACES REQ.D THREE BEDROOMUNITS: 28 x 2 = 56 PARKING SPACES REQ.D' BAR-B-QAREA FOUR BEDROOM UNITS: 4 x 2 = 8 PARKING SPACES REQ.D\* PLAY GROUND AREA PARKING REQUIRED: 168 SPACES PARKING PROVIDED: 171 SPACES 2 BEDROOM UNITS 2 BÉDROOM UNITS 3 BEDROOM UNITS BEFRIE 2 BEDROOM UNITS 1 BEDROOM UNIT 4 BEDROOM UNITS SOCORRO ROAD SAN ELI SITE PLAN RE ACCUR **BUILDING CONFIGURATION Building Type** IV Ш Ш Total Floors/Stories 2 Buildings Number 20 1 10 8 **Total Units** BR/BA Units Total SF SF 1/1 706 2,824 2/1.5 905 4 40 36,200 33,120 3/2 1,035 4 32 4/2 1,221 4 4,884 4 Units per Building 4 4 4 4 80 77,028 SITE ISSUES Scattered site? Total Size: 8.6 Yes Χ No acres Flood Zone: Zone x Within 100-yr floodplain? Yes Χ No Needs to be re-zoned? Zoning: N/A x N/A Yes No **TDHCA SITE INSPECTION** Inspector: ORCA Date: 5/19/2008 Overall Assessment: Poor Excellent Acceptable Questionable Unacceptable Surrounding Uses: North: Socorro Road & San Elizario High School. vacant farm land. South: vacant farm land East: West: Herring Road and vacant farm land.

ovider: Soil Mechanics	er: Soil Mechanics International						Date:	3/19/20	800
ecognized Environmental Concerns (RECs) and Other Concerns:  None									
		N	1ARKET HIGH	HLIGH	TS				
ovider: The Powers Gro	oup						Date:	3/17/20	800
ontact: Linda Powers			Pho	none:	(915) 479-2	2093	Fax:	(915) 6	13-2354
umber of Revisions:	1	Date	e of Last App	olicant	Revision:	4/22/	<u>-</u> 2008		
imary Market Area (PMA) "The primary market are Lower Valley Planning A of San Elizario, Texas." (p The estimated 2007 pop 101,345 by 2012. Within	o: a encom area of El F p.53) pulation of	70.55 squa passes a se Paso, the C	ity of Socorro vas 94,416 an	theaston, the and is e	ern El Paso ( Township of xpected to	Clint a	nd the ur e by 7% t	incorpora o approxi	nted ar mately
imary Market Area (PMA) "The primary market are Lower Valley Planning A of San Elizario, Texas." (p The estimated 2007 pop	a encom area of ELF 0.53) oulation of the prima	70.55 squa passes a se Paso, the C the PMA v ary market a	ection of soutl ity of Socorro vas 94,416 an area there we	theaston, the individual is expensed to the control of the control	ern El Paso Township of xpected to timated to	Clint a increas	nd the ur se by 7% t 07 family	incorpora o approxi	ated ar mately
imary Market Area (PMA) "The primary market are Lower Valley Planning A of San Elizario, Texas." (p The estimated 2007 pop 101,345 by 2012. Within econdary Market Area (SI The Market Analyst did i	a encom area of ELF 5.53) oulation of the prima MA): not define	70.55 squa passes a se Paso, the C the PMA v ary market a	ection of soutl ity of Socorro vas 94,416 an area there we	theaston, the solution that solution the solu	ern El Paso ( Township of expected to timated to subject dev	increas be 25,2	nd the ur e by 7% t 07 family ent.	o approxi	ated ar mately
imary Market Area (PMA) "The primary market are Lower Valley Planning A of San Elizario, Texas." (p The estimated 2007 pop 101,345 by 2012. Within econdary Market Area (SI The Market Analyst did i	a encom area of ELF 5.53) oulation of the prima MA): not define	70.55 squa passes a se Paso, the C the PMA v ary market a	ection of soutl ity of Socorro was 94,416 an area there we ary market fo	theaston, the solution that solution the solu	ern El Paso ( Township of expected to timated to subject dev	increas be 25,2	nd the ur e by 7% t 07 family ent. EVELOPM	o approxi	ated ar mately
imary Market Area (PMA) "The primary market are Lower Valley Planning A of San Elizario, Texas." (p The estimated 2007 pop 101,345 by 2012. Within econdary Market Area (SI The Market Analyst did i	a encom area of ELF 0.53) oulation of the prima MA): not define	70.55 squa passes a se Paso, the C the PMA v ary market a	ection of soutl ity of Socorro was 94,416 an area there we ary market fo	theaston, the one of the service es	ern El Paso ( Township of expected to timated to subject dev	Clint a increase be 25,2 relopme	nd the urse by 7% to 07 family ent.	o approxi household	ated ar mately
imary Market Area (PMA) "The primary market are Lower Valley Planning A of San Elizario, Texas." (p The estimated 2007 pop 101,345 by 2012. Within econdary Market Area (SI The Market Analyst did r	a encom area of El F 0.53) oulation of the prima MA): not define , UNDER C	70.55 squa passes a se Paso, the C the PMA v ary market a e a seconda	ection of soutlity of Socorrovas 94,416 and area there we ary market for Comp	theaston, the one of the service es	ern El Paso ( Township of expected to timated to subject dev	Clint a increas be 25,2 relopme	nd the urse by 7% to 07 family ent.	o approxi household	mately ds in 20
imary Market Area (PMA) "The primary market are Lower Valley Planning A of San Elizario, Texas." (p The estimated 2007 pop 101,345 by 2012. Within econdary Market Area (SI The Market Analyst did i	a encom rea of ELF 5.53) pulation of the prima MA): not define , UNDER C PMA File #	70.55 squa passes a se Paso, the C the PMA v ary market a a seconda CONSTRUCT	ection of south ity of Socorro  vas 94,416 an area there we  ary market fo  TION & UNSTA  Comp  Units	theaston, the one of the service es	ern El Paso ( Township of expected to timated to subject dev	Clint a increas be 25,2 relopme	nd the ur se by 7% t 07 family ent.  EVELOPM IA # Total	o approxi household	mately ds in 20

INCOME LIMITS								
	El Paso							
% AMI	1 Person	2 Persons	3 Persons	4 Persons	5 Persons	6 Persons		
30	\$9,150	\$10,500	\$11,800	\$13,100	\$14,150	\$15,200		
60	\$18,300	\$20,940	\$23,520	\$26,160	\$28,260	\$30,360		

Market analyst's PMA Demand by Unit Type								
Unit Type	Turnover Demand	Growth Demand	Other Demand	Total Demand	Subject Units	Unstabilized Comparable (PMA)	Capture Rate	
1 BR/30% Rent Limit	39	2		41	1	0	2%	
1 BR/60% Rent Limit	54	2		56	3	4	13%	
2 BR/30% Rent Limit	35	0		35	4	4	23%	
2 BR/60% Rent Limit	43	1		44	36	12	109%	
3 BR/30% Rent Limit	34	0		34	2	4	18%	
3 BR/60% Rent Limit	52	0		52	30	8	73%	
4 BR/30% Rent Limit	32	0		32	1	0	3%	
4 BR/60% Rent Limit	37	1		38	3	0	8%	

It should be noted, while the Market Analyst has identified and included the unstabilized units at Hacienda Santa Barbara and Ysleta del Sur Pueblo Homes I in the overall inclusive capture rate calculation, only the unstabilized units for Mission Palms are included in the demand by unit types calculations. While 2 bedroom units are already over 100% capture, which suggests there may be limited demand for additional units at this unit size and income level, including the Hacienda and Ysleta del Sur units, would not cause any other unit type to exceed 100% capture.

This section intentionally left blank.

OVERALL DEMAND												
			Target H	Households	House	ehold Size	Incom	e Eligible	Te	enure	Der	mand
			-			PMA DE	MAND	from TUF	RNOVER	?		
Market Analyst	p.	96		25,207 95% 23,967 17% 4,089 Included in Eligible 40% 1,63							1,635	
Underwriter			100%	25,215	95%	23,975	37%	8,976	24%	2,176	32%	688
	PMA DEMAND from HOUSEHOLD GROWTH											
Market Analyst	p.	96	100% 73									
Underwriter					95%	408	37%	145	24%	35	100%	35

INCLUSIVE CAPTURE RATE								
Subject Units Unstabilized Comparable (PMA) Unstabilized Comparable (25% SMA) Total Supply Total Demand (w/25% of SMA) Inclusive Capture Ra								
Market Analyst p. 98	80	176	0	256	1,708	15.0%		
Underwriter	80	176	0	256	723	35.4%		
HISTA-based Data Alternate	80	176	0	256	388	66.0%		

The Underwriter was not able to corroborate the Market Analyst's calculations but independently evaluated demand for the subject using both the traditional method of calculating demand and the HISTA-based data alternative. The Underwriter found the revised inclusive capture rates using both methods to be acceptable at 35.4% and 66% for rural developments.

#### Primary Market Occupancy Rates:

"The subject property is located in San Elizario to the south of the Lower Valley sector of the city. In this sector the occupancy rates were reported as 92.68% in the fourth quarter 2007...According to Apartment Market Data, the primary market area has an overall occupancy rate of 96.7%. the LIHTC units located within the market area have an overall occupancy rate of 97.5%, substantially higher that market occupancies." (pps. 67-68)

#### Absorption Projections:

"Based on this analysis, I believe the subject should absorb at a rate of 15 units per month." (p.68)

	RENT ANALYSIS (Tenant-Paid Net Rents)									
U	Unit Type (% AMI)		Proposed Rent	Program Maximum	Market Rent	Underwriting Rent	Savings Over Market			
1 BR	706 SF	30%	\$137	\$140	\$520	\$140	\$380			
1 BR	706 SF	60%	\$380	\$385	\$520	\$385	\$135			
2 BR	905 SF	30%	\$171	\$175	\$589	\$175	\$414			
2 BR	905 SF	60%	\$462	\$468	\$589	\$468	\$121			
3 BR	1,035 SF	30%	\$197	\$201	\$659	\$201	\$458			
3 BR	1,035 SF	60%	\$533	\$541	\$659	\$541	\$118			
4 BR	1,221 SF	30%	\$214	\$219	\$757	\$219	\$538			
4 BR	1,221 SF	60%	\$589	\$598	\$757	\$598	\$159			

#### Market Impact:

The Market Analyst did not explicitly comment on the impact the construction of the subject development will have on the market area.

#### Comments

The Underwriter found the market study provided sufficient information on which to base a funding recommendation.

1.32 (i)(2) of the Texas Adr concentration of 1.86 unit Market Area concentration	oncentration rate of the areas ministrative Code approved in 2 s per square mile which is less the of 21.27 units per square mile levelopment is in an area which ent's standard criteria.	2007. The Underwriter has a nan the 1,432 units per squ which is less than the 1,00	concluded a census tract are mile limit and a Primary 0 units per square mile limit.					
OPERATING PROFORMA ANALYSIS								
Income: Number of Revisi	ons: 1 Da	nte of Last Applicant Revision	on: <u>3/31/2008</u>					
The Applicant's projected rents collected per unit were calculated by subtracting tenant-paid utility allowances as of July 1, 2007, maintained by the Housing Authority of the City of El Paso, from the 2008 program gross rent limits. Tenants will be required to pay electric, natural gas, water, and sewer costs. The Applicant has elected for an evaporative cooler and furnace for each unit. The Applicant's secondary income and vacancy and collection loss assumptions are in line with current TDHCA underwriting guidelines and effective gross income is within 5% of the Underwriter's estimate.								
Expense: Number of Revisi	ons: 1 Da	nte of Last Applicant Revision	on: <u>3/31/2008</u>					
• •	ual operating expense projection of from the TDHCA database, a	·						
The Applicant's effective Underwriter's estimates; the development's debt capa	Conclusion:  The Applicant's effective gross income, operating expenses, and net operating income are within 5% of the Underwriter's estimates; therefore, the Applicant's year one proforma will be used to determine the development's debt capacity. The proposed permanent financing structure results in an initial year's debt coverage ratio (DCR) of 1.31, which is within the Department's DCR guideline of 1.15 to 1.35.							
deep rent targeting proportions of the coverage ratio that								
ACQUISITION INFORMATION								
	ASSESSED VALUE							
Land Only: 46.9 acres 1 acre:	\$131,184 \$2,799	Tax Year:	2007					
Existing Buildings:	\$14,580	Valuation by:	El Paso CAD					
Total Prorated Value (8.6 ac):	\$38,650	Tax Rate:	1.956805					
	EVIDENCE of PROPE	RTY CONTROL						
Type: Unimproved Proper			Acreage: 8.6					

Concentration:

Contract Expiration:

Acquisition Cost:

Seller:

7/1/2008

\$250,000

Haciendas Adobe Development LP

Other:

Valid Through Board Date?

Related to Development Team?

Yes x No

	С	ONSTRUCTION CO	OST ESTIM	1ATE EVAL	UATION	
COST SCHE	EDULE Number of Revis	sions: (	0	Date of La	ast Applicant Revision:	N/A
arm's-le Sitework Co The App	cost of \$29,070 per acre ngth transaction.	rk costs of \$8,938 p				
The App Residen for this c include for the c installers the plar	struction Cost: blicant's direct constructial Cost Handbook-der development than that 100% ceramic tile throu cost of ceramic tile espes make the use of ceram n for ceramic tile is mod mended tax credit amou	ived estimate. The of a more typical d ghout the units. The cially in El Paso and tile more cost effed in the future, a	direct co levelopm e Departi d other b ffective th	onstruction ent in the a ment's cost order area nan in othe	costs are \$7 to \$8 per sarea because the Appliting tool is believed to a swhere the materials are areas of the state. To	quare foot higher licant proposes to overcompensate and skilled the extent that
leaving	cy & Fees: e Applicant's fees are v less margin for error in c nat offset by the cushior	ost estimation than	the typic	cal transac	tion. The lack of a cust	nion here may be
cost sch eligible compar	olicant's total developmedule will be used to de basis. An eligible basis of the Applicant's reduction to the Applicant's reduction of the recommediate.	etermine the develor \$6,919,900 suppo equest and the tax nended allocation.	opment's orts annua credits ca	s need for pal tax credital	permanent funds and t ts of \$748,456. This figure	o calculate e will be
			ing stru			
SOURCES &	2 USES Number of Revis	sions:	<u>1</u>	Date of La	ast Applicant Revision:	3/31/2008
Source:	Bank of America			Туре:	Interim Financing	
Principal: Comments	\$2,150,000	Interest Rate:	4.7%	Х	Fixed Term:	24 months
	dex: 30 day LIBOR plus 2	%; Construction loa	ın to be ir	nterest only	for initial term.	
Source:	Bank of America			Туре:	Permanent Financin	g
Principal:	\$1,400,000	Interest Rate:	7.1%		Fixed Amort:	360 months
Source:	Franklin Building Mate	ial		Туре:	Grant	
Principal:	\$150,000	Conditions:		_		
Source:	Richman Group	•		Туре:	Syndication	
Proceeds:	\$5,639,983	Syndication R	Rate:	<del>-</del> 78%	Anticipated HTC:	\$ 723,147
amount may jec more th may be	the recent volatility in cropher of deferred developer opardize the financial via an \$0.789, all deferred owarranted. The later in er and other benchmar	and contractor fee ability of the transa developer fees wou npact of pricing at	e. Additic ction. Alte uld be elir or above	onally, a de ernatively, minated ar s \$0.79 is rel	ecrease below \$0.696 p should the final credit p nd an adjustment to the atively likely and should	er dollar of credit orice increase to e credit amount d be reviewed at

Amount: \$67,940	Туре:	Deferred Develope	er Fees					
Market Uncertainty:  The financial market for tax credit developments from both a loan and equity perspective are in their greatest period of uncertainty since the early 1990's and fluctuations in pricing and private funding are expected to continue to occur. The Underwriter has evaluated the pricing flexibility independently for credits and interest rates under which this development could continue to be considered financially feasible. Because of the significant number of potential scenarios, the Underwriter has not modeled the potential impact of movement on both interest rates and equity pricing occurring at the same time.								
Due to the uncertainty in the market and the potential for such movement in both equity pricing and interest rates, this report is conditioned upon updated loan and equity commitments at the submission of carryover. Should the revised commitments reflect changes in the anticipated permanent interest rate(s) and equity price, a re-evaluation of the financial feasibility of the transaction should be conducted.								
	CONCLUSIONS							
Recommended Financing Structure:  The Applicant's total development cost estimate less the permanent loan of \$1,400,000 and \$150K in grant funds indicates the need for \$5,905,900 in gap funds. Based on the submitted syndication terms, a tax credit allocation of \$757,242 annually would be required to fill this gap in financing. Of the three possible tax credit allocations, Applicant's request (\$748,456), the gap-driven amount (\$757,242), and eligible basis-derived estimate (\$748,456), the eligible basis-derived estimate of \$748,456 is recommended resulting in proceeds of \$5,837,373 based on a syndication rate of 78%.  The Underwriter's recommended financing structure indicates the need for \$68,527 in additional permanent funds. Deferred developer are fees in this amount appear to be repayable from development cashflow within two years of stabilized operation.								
Underwriter:		Date:	June 19, 2008					
	Diamond Unique Thompson							
Reviewing Underwriter:		Date:	June 19, 2008					
	Raquel Morales							
Director of Real Estate Analysis:		Date:	June 19, 2008					
	Tom Gouris							

#### MULTIFAMILY COMPARATIVE ANALYSIS

#### San Elizario Palms, San Elizario, 9% HTC #08163

Type of Unit	Other	Number	Bedrooms	No. of Baths	Size in SF	Gross Rent Lmt.	Rent Collected	Rent per Month	Rent per SF	Tnt-Pd Util	Trash Only
TC 30%		1	1	1	706	\$245	\$140	\$140	\$0.20	\$105.00	\$15.00
TC 60%		3	1	1	706	\$490	\$385	\$1,155	\$0.55	\$105.00	\$15.00
TC 30%		4	2	1.5	905	\$295	\$175	\$700	\$0.19	\$120.00	\$15.00
TC 60%		36	2	1.5	905	\$588	\$468	\$16,848	\$0.52	\$120.00	\$15.00
TC 30%		2	3	2	1,035	\$340	\$201	\$402	\$0.19	\$139.00	\$15.00
TC 60%		30	3	2	1,035	\$680	\$541	\$16,230	\$0.52	\$139.00	\$15.00
TC 30%		1	4	2	1,221	\$380	\$219	\$219	\$0.18	\$161.00	\$15.00
TC 60%		3	4	2	1,221	\$759	\$598	\$1,794	\$0.49	\$161.00	\$15.00
TOTAL:		80		AVERAGE:	963		\$469	\$37,488	\$0.49	\$128.90	\$15.00

<u>INCOME</u>	Total Net	Rentable Sq Ft:	77,028		TDHCA	APPLICANT	COUNTY	IREM REGION	COMPT. REGION
POTENTIAL GROSS RENT					\$449,856	\$443,496	El Paso		13
Secondary Income			Per Unit Per Month:	\$10.00	9,600	9,600	\$10.00	Per Unit Per Month	ı
Other Support Income:					0		\$0.00	Per Unit Per Month	ı
POTENTIAL GROSS INCOME					\$459,456	\$453,096			
Vacancy & Collection Loss		% of Pote	ential Gross Income:	-7.50%	(34,459)	(33,984)	-7.50%	of Potential Gross	Income
Employee or Other Non-Rental Uni	its or Conces	sions			0				
EFFECTIVE GROSS INCOME					\$424,997	\$419,112			
<u>EXPENSES</u>		% OF EGI	PER UNIT	PER SQ FT			PER SQ FT	PER UNIT	% OF EGI
General & Administrative		6.22%	\$330	0.34	\$26,424	\$23,000	\$0.30	\$288	5.49%
Management		5.00%	266	0.28	21,250	20,500	0.27	256	4.89%
Payroll & Payroll Tax		20.31%	1,079	1.12	86,322	90,000	1.17	1,125	21.47%
Repairs & Maintenance		6.42%	341	0.35	27,282	30,000	0.39	375	7.16%
Utilities		4.84%	257	0.27	20,560	18,000	0.23	225	4.29%
Water, Sewer, & Trash		4.52%	240	0.25	19,224	15,000	0.19	188	3.58%
Property Insurance		3.62%	193	0.20	15,406	16,000	0.21	200	3.82%
Property Tax	1.96	8.10%	430	0.45	34,440	34,000	0.44	425	8.11%
Reserve for Replacements		4.71%	250	0.26	20,000	20,000	0.26	250	4.77%
TDHCA Compliance Fees		0.75%	40	0.04	3,200	3,200	0.04	40	0.76%
Other: supportive services		0.24%	13	0.01	1,000	1,000	0.01	13	0.24%
TOTAL EXPENSES		64.73%	\$3,439	\$3.57	\$275,107	\$270,700	\$3.51	\$3,384	64.59%
NET OPERATING INC		35.27%	\$1,874	\$1.95	\$149,889	\$148,412	\$1.93	\$1,855	35.41%
DEBT SERVICE									
Bank of America		26.57%	\$1,411	\$1.47	\$112,901	\$112,901	\$1.47	\$1,411	26.94%
Franklin Building Material		0.00%	\$0	\$0.00	0		\$0.00	\$0	0.00%
Additional Financing		0.00%	\$0	\$0.00	0		\$0.00	\$0	0.00%
NET CASH FLOW		8.70%	\$462	\$0.48	\$36,988	\$35,511	\$0.46	\$444	8.47%
AGGREGATE DEBT COVERAGE R	RATIO				1.33	1.31			
RECOMMENDED DEBT COVERAGE	SE RATIO					1.31			
CONSTRUCTION COST									
Description	Factor	% of TOTAL	PER UNIT	PER SQ FT	TDHCA	APPLICANT	PER SQ FT	PER UNIT	% of TOTAL
Acquisition Cost (site or bldg)		3.33%	\$3,125	\$3.25	\$250,000	\$250,000	\$3.25	\$3,125	3.35%
Off-Sites		0.00%	0	0.00	0	0	0.00	0	0.00%
Sitework		9.52%	8,938	9.28	715,000	715,000	9.28	8,938	9.59%
Direct Construction		57.32%	53,834	55.91	4,306,700	4,220,000	54.79	52,750	56.60%
Contingency	0.00%	0.00%	0	0.00	0	0	0.00	0	0.00%

Contingency 0.00% 0.00% 0.00% 0 0.00 0 0.00 0 669,900 669,900 Contractor's Fees 13.34% 8.92% 8,374 8.70 8.98% 8.70 8,374 Indirect Construction 4.45% 4,175 4.34 334,000 334,000 4.34 4,175 4.48% Ineligible Costs 1.14% 1,075 1.12 86,000 86,000 1.12 1,075 1.15% Developer's Fees 845,000 845,000 13.71% 11.25% 10,563 10.97 10.97 10,563 11.33% Interim Financing 1.81% 1,700 1.77 136,000 136,000 1.77 1,700 1.82%

TOTAL COST 100.00% \$93,923 \$97.55 \$7,513,880 \$7,455,900 \$96.79 \$93,199 100.00% Construction Cost Recap 75.75% \$71,145 \$73.89 \$5,691,600 \$5,604,900 \$72.76 \$70,061 75.17%

171,279

200,000

2.60

2.22

SOURCES OF FUNDS						RECOMMENDED
Bank of America	18.63%	\$17,500	\$18.18	\$1,400,000	\$1,400,000	\$1,400,000
Franklin Building Material	2.00%	\$1,875	\$1.95	150,000	150,000	150,000
Richman Group	75.06%	\$70,500	\$73.22	5,639,983	5,837,960	5,837,373
Deferred Developer Fees	0.90%	\$849	\$0.88	67,940	67,940	68,527
Additional (Excess) Funds Req'd	3.41%	\$3,199	\$3.32	255,957	0	0
TOTAL SOURCES				\$7,513,880	\$7,455,900	\$7,455,900

2,141

2.28%

Reserves

Developer Fee Available \$845,000 % of Dev. Fee Deferred 8% 15-Yr Cumulative Cash Flow \$701,593

2.68%

2,500

#### MULTIFAMILY COMPARATIVE ANALYSIS (continued)

San Elizario Palms, San Elizario, 9% HTC #08163

#### **DIRECT CONSTRUCTION COST ESTIMATE**

Marshall & Swift Residential Cost Handbook Average Quality Townhome Residence Basis

CATEGORY	FACTOR	UNITS/SQ FT	PER SF	AMOUNT
Base Cost			\$60.57	\$4,665,521
Adjustments				
Exterior Wall Finish	0.00%		\$0.00	\$0
Elderly			0.00	0
9-Ft. Ceilings			0.00	0
Roofing			0.00	0
Subfloor			(0.95)	(73,078)
Floor Cover			10.84	834,984
Balconies	\$32.00	621	0.26	19,872
Plumbing Fixtures	\$965	28	0.35	27,020
Rough-ins	\$425		0.00	0
Built-In Appliances	\$1,850	80	1.92	148,000
Interior Stairs	\$1,575	76	1.55	119,700
Enclosed Corridors	\$50.65		0.00	0
Heating/Cooling			0.00	0
Garages/Carports			0.00	0
Comm &/or Aux Bldgs	\$72.63	2,967	2.80	215,493
Other: fire sprinkler	\$2.15		0.00	0
SUBTOTAL			77.34	5,957,512
Current Cost Multiplier	1.00		0.00	0
Local Multiplier	0.89		(8.51)	(655,326)
TOTAL DIRECT CONSTRUCTION COST	S		\$68.83	\$5,302,186
Plans, specs, survy, bld prmts	3.90%		(\$2.68)	(\$206,785)
Interim Construction Interest	3.38%		(2.32)	(178,949)
Contractor's OH & Profit	11.50%		(7.92)	(609,751)
NET DIRECT CONSTRUCTION COSTS	•		\$55.91	\$4,306,700

#### PAYMENT COMPUTATION

Primary	\$1,400,000	Amort	360
Int Rate	7.10%	DCR	1.33
Secondary	\$150,000	Amort	
Int Rate		Subtotal DCR	1.33
Additional	\$5,837,960	Amort	
Int Rate		Aggregate DCR	1.33

#### RECOMMENDED FINANCING STRUCTURE APPLICAL

Primary Debt Service	\$112,901
Secondary Debt Service	0
Additional Debt Service	0
NET CASH FLOW	\$35,511

Primary	\$1,400,000	Amort	360	
Int Rate	7.10%	DCR	1.31	

Secondary	\$150,000	Amort	0
Int Rate	0.00%	Subtotal DCR	1.31

Additional \$5,837,960		Amort	0
Int Rate	0.00%	Aggregate DCR	1.31

#### OPERATING INCOME & EXPENSE PROFORMA: RECOMMENDED FINANCING STRUCTURE (APPLICANT'S NOI)

INCOME at 3.00%	YEAR 1	YEAR 2	YEAR 3	YEAR 4	YEAR 5	YEAR 10	YEAR 15	YEAR 20	YEAR 30
POTENTIAL GROSS RENT	\$443,496	\$456,801	\$470,505	\$484,620	\$499,159	\$578,662	\$670,827	\$777,673	\$1,045,127
Secondary Income	9,600	9,888	10,185	10,490	10,805	12,526	14,521	16,834	22,623
Other Support Income:	0	0	0	0	0	0	0	0	0
POTENTIAL GROSS INCOME	453,096	466,689	480,690	495,110	509,964	591,188	685,348	794,507	1,067,750
Vacancy & Collection Loss	(33,984)	(35,002)	(36,052)	(37,133)	(38,247)	(44,339)	(51,401)	(59,588)	(80,081)
Employee or Other Non-Rental Units or Concess	0	0	0	0	0	0	0	0	0
EFFECTIVE GROSS INCOME	\$419,112	\$431,687	\$444,638	\$457,977	\$471,716	\$546,848	\$633,947	\$734,919	\$987,669
EXPENSES at 4.00%									
General & Administrative	\$23,000	\$23,920	\$24,877	\$25,872	\$26,907	\$32,736	\$39,829	\$48,458	\$71,729
Management	20,500	21,115	21,749	22,401	23,073	26,748	31,008	35,947	48,310
Payroll & Payroll Tax	90,000	93,600	97,344	101,238	105,287	128,098	155,851	189,616	280,679
Repairs & Maintenance	30,000	31,200	32,448	33,746	35,096	42,699	51,950	63,205	93,560
Utilities	18,000	18,720	19,469	20,248	21,057	25,620	31,170	37,923	56,136
Water, Sewer & Trash	15,000	15,600	16,224	16,873	17,548	21,350	25,975	31,603	46,780
Insurance	16,000	16,640	17,306	17,998	18,718	22,773	27,707	33,710	49,898
Property Tax	34,000	35,360	36,774	38,245	39,775	48,393	58,877	71,633	106,034
Reserve for Replacements	20,000	20,800	21,632	22,497	23,397	28,466	34,634	42,137	62,373
Other	4,200	4,368	4,543	4,724	4,913	5,978	7,273	8,849	13,098
TOTAL EXPENSES	\$270,700	\$281,323	\$292,365	\$303,842	\$315,772	\$382,861	\$464,274	\$563,081	\$828,596
NET OPERATING INCOME	\$148,412	\$150,364	\$152,273	\$154,135	\$155,945	\$163,988	\$169,674	\$171,838	\$159,073
DEBT SERVICE									
First Lien Financing	\$112,901	\$112,901	\$112,901	\$112,901	\$112,901	\$112,901	\$112,901	\$112,901	\$112,901
Second Lien	0	0	0	0	0	0	0	0	0
Other Financing	0	0	0	0	0	0	0	0	0
NET CASH FLOW	\$35,511	\$37,463	\$39,372	\$41,234	\$43,043	\$51,086	\$56,772	\$58,937	\$46,171
DEBT COVERAGE RATIO	1.31	1.33	1.35	1.37	1.38	1.45	1.50	1.52	1.41

	APPLICANT'S	TDHCA	APPLICANT'S	TDHCA
	TOTAL	TOTAL	REHAB/NEW	REHAB/NEW
CATEGORY	AMOUNTS	AMOUNTS	ELIGIBLE BASIS	ELIGIBLE BASIS
Acquisition Cost				
Purchase of land	\$250,000	\$250,000		
Purchase of buildings				
Off-Site Improvements	_			
Sitework	\$715,000	\$715,000	\$715,000	\$715,000
Construction Hard Costs	\$4,220,000	\$4,306,700	\$4,220,000	\$4,306,700
Contractor Fees	\$669,900	\$669,900	\$669,900	\$669,900
Contingencies				
Eligible Indirect Fees	\$334,000	\$334,000	\$334,000	\$334,000
Eligible Financing Fees	\$136,000	\$136,000	\$136,000	\$136,000
All Ineligible Costs	\$86,000	\$86,000		
Developer Fees				
Developer Fees	\$845,000	\$845,000	\$845,000	\$845,000
Development Reserves	\$200,000	\$171,279		
TOTAL DEVELOPMENT COSTS	\$7,455,900	\$7,513,880	\$6,919,900	\$7,006,600

Deduct from Basis:					
All grant proceeds used to finance costs in eligible basis					
B.M.R. loans used to finance cost in eligible basis					
Non-qualified non-recourse financing					
Non-qualified portion of higher quality units [42(d)(3)]					
Historic Credits (on residential portion only)					
TOTAL ELIGIBLE BASIS	\$6,919,900	\$7,006,600			
High Cost Area Adjustment	130%	130%			
TOTAL ADJUSTED BASIS	\$8,995,870	\$9,108,580			
Applicable Fraction	100%	100%			
TOTAL QUALIFIED BASIS	\$8,995,870	\$9,108,580			
Applicable Percentage	8.32%	8.32%			
TOTAL AMOUNT OF TAX CREDITS	\$748,456	\$757,834			

Syndication Proceeds 0.7799 \$5,837,376 \$5,910,514

Total Tax Credits (Eligible Basis Method) \$748,456 \$757,834

Syndication Proceeds \$5,837,376

\$5,910,514

Requested Tax Credits \$748,456 Syndication Proceeds \$5,837,373

Gap of Syndication Proceeds Needed \$5,905,900

Total Tax Credits (Gap Method) \$757,242

# HOME PROGRAM DIVISION BOARD ACTION REQUEST JULY 18, 2011

Presentation, Discussion, and Possible Action to Ratify HOME Program Reservation System Participants approved by the Acting Director

#### **RECOMMENDED ACTION**

**RESOLVED**, that 3 HOME Program Reservation System Participants, Callahan County, City of Ballinger, and City of Memphis, are hereby ratified and approved as presented to this meeting.

#### **BACKGROUND**

On September 9, 2010 the Board approved the HOME Program Rule at 10 TAC Chapter 53 and it was published in the Texas Register on September 24, 2010. The adopted rule includes provisions for a new allocation method for eligible Applicants to access HOME funds through a Reservation System.

On May 5, 2011 the Board approved the 2011 HOME Single Family Programs Reservation System Notice of Funding Availability (NOFA) and subsequently published the NOFA in the Texas Register on May 27, 2011. The NOFA announced the availability of approximately \$10,000,000 in funding from the HOME Investment Partnerships Program (HOME) for single family housing programs under a Reservation System. The NOFA expires on August 1, 2011.

The 3 Reservation System Participants (RSP) recommended for ratification by the Board have completed the application review process and were approved by the Acting Director. Following is a chart reflecting the program activities in which each RSP has elected to participate.

RSP Administrator Name	HOME Program Activity
Callahan County	Homeowner Rehabilitation Assistance
City of Ballinger	Homeowner Rehabilitation Assistance
City of Memphis	Homeowner Rehabilitation Assistance
	Callahan County City of Ballinger

The RSP approvals being presented for ratification are currently being reviewed by the Compliance and Asset Oversight Division for issues of material non-compliance, unresolved audit findings, or questioned or disallowed costs. After clearance is received, the RSP Agreements will be sent to the RSP for execution.

# HOME PROGRAMS DIVISION BOARD ACTION REQUEST

**JULY 18, 2011** 

Presentation, Discussion, and Possible Action to publish proposed amendments to the rule for the HOME Program, 10 TAC Chapter 53, Subchapters B, C, and D for public comment and publication in the *Texas Register* 

#### **RECOMMENDED ACTION**

**RESOLVED**, that the proposed amendments to the rule for the HOME Program, 10 Texas Administrative Code Chapter 53, Subchapters B, C, and D are ordered and approved, together with the preambles presented to this meeting, for publishing in the *Texas Register*, and

**FURTHER RESOLVED,** that the Acting Director and his designees be and each them hereby are authorized, empowered, and directed, for and on behalf of the Department, to cause the draft amendments to the rule for the HOME Program, in the form presented to this meeting, to be published in the *Texas Register* for public comment and, in connection therewith, make such non-substantive technical corrections as they may deem necessary to effectuate the foregoing.

#### **BACKGROUND**

Staff recommends amendments to the HOME Program Rule that was published in the *Texas Register* on September 24, 2010 as follows:

- The removal of the requirement that applications for participation in the Reservation System approved by the Executive Director will be subject to ratification by the Board. Staff will continue to report the approval of Reservation System Participants to the Board.
- A suspension of Match requirements for the Homeowner Rehabilitation Assistance (HRA) and Homebuyer Assistance (HBA) Program Activities until August 31, 2012. This amendment serves as an extension of the match suspension adopted by the Board on December 17, 2010, which suspended match requirements until August 31, 2011. Since most HOME Contract Administrators are located in and serving rural areas of the State and eligible match contributions have become increasingly difficult to obtain, staff recommends extending the match reduction for an additional year to overcome one of the most common challenges cited by applicants and consultants for applying for the HRA and HBA Program Activities. The Department will continue to report matching contributions to HUD during the annual reporting period in order to carry-forward all eligible match received or contributed by the Department.

• A clarification of the "Extremely Low-Income Household" requirement for the Reservation System, and its applicability to the households assisted with Disaster Relief funds.

#### Attachment A: Preamble and Chapter 53, Subchapter B

The Texas Department of Housing and Community Affairs (the "Department") proposes amendments to 10 TAC Chapter 53, Subchapter B, §53.23(a), §53.26(c), and 53.26(d). These amendments are proposed in order to temporarily suspend match requirements for the Homeowner Rehabilitation Assistance and Homebuyer Assistance Program Activities, and clarify the "Extremely Low-Income Household' requirement for households assisted with disaster relief funds.

Mr. Tim Irvine, Acting Director, has determined that for the first five-year period the proposed sections are in effect there will be no fiscal implications for state or local governments as a result of enforcing or administering the sections as proposed.

Mr. Irvine has also determined that for each year of the first five years the sections are in effect the public benefit anticipated as a result of enforcing the sections will be enhanced compliance with formalized policy, all contractual and statutory requirements.

There will be no effect on small businesses or persons. There is no anticipated economic cost to persons who are required to comply with the sections as proposed. The proposed sections will not impact local employment.

The public comment period will be held between August 5, 2011 and August 15, 2011 to receive input on these amendments. Written comments may be submitted to Texas Department of Housing and Community Affairs, 2011 Rule Comments, P.O. Box 13941, Austin, Texas 78711-3941, by e-mail to the following address: tdhcarulecomments@tdhca.state.tx.us, or by fax to (512) 475-0220. ALL COMMENTS MUST BE RECEIVED BY 5:00 P.M. August 15, 2011.

These amendments are proposed pursuant to the authority of the Texas Government Code, §2306.1091(b), which provides the Department the authority to adopt rules governing the administration of the Department and its programs.

The proposed amendments affect no other code, article or statute.

#### §53.23. Reservation System Participant Review Process.

- (a) In order for an Applicant to participate in the reservation system, the Department must review and approve an Application to become a Reservation System Participant (RSP). Applications will be reviewed and presented to the Executive Director for approval in the order they are received. Any such approval will be subject to ratification by the Board prior to Commitment of Funds.
- (b) Applications for recertification may be submitted ninety (90) days prior to the end of the RSP agreement term and will be required to demonstrate that all Application requirements are met.

(c) Administrative Deficiencies must be cured within ten (10) business days of the date of the deficiency notice. If Administrative Deficiencies are not clarified or corrected within ten business days from the deficiency notice date, the Application may be terminated.

#### §53.26. Reservation System Participant (RSP) Agreements.

- (a) Terms of agreement. RSP agreements will have a twenty-four (24) month term for all Program Activities. Execution of an RSP agreement does not guarantee the availability of funds under a reservation system.
- (b) Limits on Number of Reservations. The number of Homeowner Rehabilitation, Homebuyer Assistance or Single Family Development reservations for an RSP is limited to five (5) per county within the RSP's Service Area at any given time. The number of Tenant-Based Rental Assistance reservations for an RSP is limited to thirty (30) at any given time.
- (c) Extremely Low-Income Households. Except for Households served with <u>disaster relief</u>, HBA or SFD funds, each RSP will be required to serve at least one (1) Household at or below 30% of AMFI out of every four (4) Households submitted and approved for assistance.
- (d) Match. The requirements of this subsection are waived until August 31, 2012 2011. An RSP must meet the tiered Match requirements per Program Activity for at least every fourth Household submitted and approved for assistance. For example, if Match is not provided for the first three (3) Households assisted by an RSP, the Match provided to the fourth Household must meet the Match requirement for all four (4) Households. (e) Completion of Construction. For Activities involving construction, an RSP must complete construction and submit all requests for disbursement within nine (9) months from the Commitment of Funds for the Activity.
- (f) Extensions. The Division Director may approve one three (3) month time extension to the Commitment of Funds to allow for the completion of construction and submission of requests for disbursement.
- (g) An RSP must remain in good standing with the Department, the State of Texas, and HUD. If an RSP is not in good standing, participation in the reservation system will be suspended and may result in termination of the RSP agreement.

## Attachment B: Preamble and Chapter 53, Subchapter C

The Texas Department of Housing and Community Affairs (the "Department") proposes an amendment to 10 TAC Chapter 53, Subchapter C, §53.30(1). This amendment is proposed in order to temporarily suspend match requirements for the Homeowner Rehabilitation Assistance Activity.

Mr. Tim Irvine, Acting Director, has determined that for the first five-year period the proposed section is in effect there will be no fiscal implications for state or local governments as a result of enforcing or administering the section as proposed.

Mr. Irvine has also determined that for each year of the first five years the section is in effect the public benefit anticipated as a result of enforcing the section will be enhanced compliance with formalized policy, all contractual and statutory requirements.

There will be no effect on small businesses or persons. There is no anticipated economic cost to persons who are required to comply with the section as proposed. The proposed section will not impact local employment.

The public comment period will be held between August 5, 2011 and August 15, 2011 to receive input on this amendment. Written comments may be submitted to Texas Department of Housing and Community Affairs, 2011 Rule Comments, P.O. Box 13941, Austin, Texas 78711-3941, by e-mail to the following address: tdhcarulecomments@tdhca.state.tx.us, or by fax to (512) 475-0220. ALL COMMENTS MUST BE RECEIVED BY 5:00 P.M. August 15, 2011.

This amendment is proposed pursuant to the authority of the Texas Government Code, §2306.1091(b), which provides the Department the authority to adopt rules governing the administration of the Department and its programs.

The proposed amendment affects no other code, article or statute.

# §53.30. Homeowner Rehabilitation Assistance (HRA) Program Threshold and Selection Criteria.

All Applicants and Applications must submit or comply with the following:

(1) The requirements of this subsection are waived until August 31, <u>2012</u> <u>2011</u>. An itemized schedule of the proposed Match and evidence to support the Applicant's ability to provide the required Match. For Applications submitted to become an RSP, the Department may withhold disbursements if after every four reservations sufficient Match documentation has not been provided. The Department shall use population figures from the most recently available U.S. Census to determine the applicable tier for an Application. The Department may incentivize or provide preference to Applicants committing to provide additional Match above the requirement of this subsection. Such incentives may be established in the form of a threshold or selection

criteria and may be different for each Program Activity. Except for Applications for disaster relief, Match shall be required based on the following tiers:

- (A) zero percent of Project funds if serving a city of less than 3,000 Persons or an unincorporated area of a county with less than 20,000 Persons;
- (B) ten percent of Project funds if serving a city of between 3,001 and 5,000 Persons or an unincorporated area of a county of between than 20,001 and 75,000 Persons; and
- (C) twelve and one-half percent of Project funds for all other applications.
- (2) Documentation of a commitment of at least \$80,000 or for a Contract award 80% of the award amount, whichever is less, in cash reserves to facilitate administration of the program and to ensure the capacity to cover costs prior to reimbursement or costs determined to be ineligible for reimbursement. Evidence of this commitment and the amount of the commitment must be included in the Applicant's resolution. To meet this requirement, Applicants must submit:
  - (A) Financial statements indicating adequate local unrestricted cash or cash equivalents to utilize as cash reserves and a letter from the Applicant's bank(s) or financial institution(s) indicating that current account balances are sufficient; or
  - (B) Evidence of an available line of credit or equivalent in an amount equal to or exceeding the above requirement; or
  - (C) The CPA opinion letter from the most recent audit and a statement from the CPA that indicates, based on past experience with grant programs and past audits, the applicant has in place the best practices and financial capacity necessary in order to effectively administer a HOME Program award.
- (3) Housing construction plans must be certified by a licensed architect. The Department may procure and make architect certified plans available.
  - (A) The Department will reimburse only for the first time a set of architectural plans are used unless any subsequent site specific fees are paid to a Third Party architect, or a licensed engineer; and
  - (B) A NOFA may include incentives or otherwise require architectural plans to incorporate "green building" elements.

### Attachment C: Preamble and Chapter 53, Subchapter D

The Texas Department of Housing and Community Affairs (the "Department") proposes an amendment to 10 TAC Chapter 53, Subchapter D, §53.40(1). This amendment is proposed in order to temporarily suspend match requirements for the Homebuyer Assistance Program Activity.

Mr. Tim Irvine, Acting Director, has determined that for the first five-year period the proposed section is in effect there will be no fiscal implications for state or local governments as a result of enforcing or administering the section as proposed.

Mr. Irvine has also determined that for each year of the first five years the section is in effect the public benefit anticipated as a result of enforcing the sections will be enhanced compliance with formalized policy, all contractual and statutory requirements.

There will be no effect on small businesses or persons. There is no anticipated economic cost to persons who are required to comply with the section as proposed. The proposed section will not impact local employment.

The public comment period will be held between August 5, 2011 and August 15, 2011 to receive input on this amendment. Written comments may be submitted to Texas Department of Housing and Community Affairs, 2011 Rule Comments, P.O. Box 13941, Austin, Texas 78711-3941, by e-mail to the following address: tdhcarulecomments@tdhca.state.tx.us, or by fax to (512) 475-0220. ALL COMMENTS MUST BE RECEIVED BY 5:00 P.M. August 15, 2011.

This amendment is proposed pursuant to the authority of the Texas Government Code, §2306.1091(b), which provides the Department the authority to adopt rules governing the administration of the Department and its programs.

The proposed amendment affects no other code, article or statute.

#### §53.40. Homebuyer Assistance (HBA) Threshold and Selection Criteria.

All Applicants and Applications must submit or comply with the following:

(1) The requirements of this subsection are waived until August 31, 2012 2011. An itemized schedule of the proposed Match and evidence to support the Applicant's ability to provide the required Match. The Department may not require such support at the time an Application is submitted when the funds are made available under a reservation system. Except for Applications for disaster relief and Persons with Disabilities set-asides, the amount of Match required must be at least 5% of Project funds requested. The Department may incentivize or provide preference to Applicants committing to provide additional Match above the requirement

of this subsection. Such incentives may be established in the form of a threshold or selection criteria and may be different for each Program Activity.

- (2) Documentation of a commitment of at least \$80,000 or for a Contract award 100% of the award amount, whichever is less, in cash reserves to facilitate administration of the program and to ensure the capacity to cover costs prior to reimbursement or costs determined to be ineligible for reimbursement. Evidence of this commitment and the amount of the commitment must be included in the Applicant's resolution. To meet this requirement, Applicants must submit:
  - (A) Financial statements indicating adequate local unrestricted cash or cash equivalents to utilize as cash reserves and a letter from the Applicant's bank(s) or financial institution(s) indicating that current account balances are sufficient; or
  - (B) Evidence of an available line of credit or equivalent in an amount equal to or exceeding the above requirement; or
  - (C) The CPA opinion letter from the most recent audit and a statement from the CPA that indicates, based on past experience with grant programs and past audits, the applicant has in place the best practices and financial capacity necessary in order to effectively administer a HOME Program award.

## MULTIFAMILY FINANCE DIVISION BOARD ACTION REQUEST July 18, 2011

#### **Requested Action**

Presentation, Discussion and Possible Action of Challenges Made in Accordance with §49.10(e) of the 2011 Qualified Allocation Plan (QAP) Concerning 2011 Housing Tax Credit (HTC) Applications.

WHEREAS, the Department allows unrelated parties to an application to submit challenges against any application pursuant to §49.10(e) of the 2011 Qualified Allocation Plan (QAP); and

**WHEREAS**, the Department received forty-two challenges; against twenty-three applications that are competing in the 2011 competitive application cycle; and

**WHEREAS**, staff has reviewed all the challenges received and has completed the evaluation on forty challenges. Staff has determined no action needed at this time; therefore

It is hereby:

**RESOLVED**, that no additional action is taken with regard to challenges at this time.

#### **Background**

The Department has received an unusually high number of challenges this year compared to recent years. The challenges are particularly detailed and specific. Several challenges reference scoring items that were difficult and indistinct for staff during the review and evaluation process.

A challenge may pertain to any part of the application including but not limited to eligibility, selection (scoring) and threshold. Staff reviews the challenge and submits a request to the applicant for a response to the challenge. Staff researches both sides of the challenge and makes a determination of appropriate resolution to the challenge. A summary of the challenge and the resolution is provided in the Challenge Status Log and is published on the Department's website.

To the extent that the Applicant related to the challenge responds to the eligible challenge(s), point reductions and/or terminations could possibly be made administratively. In these cases, the Applicant will be been given an opportunity to appeal pursuant to §49.10(d) of the 2011 QAP, as is the case with all point reductions and terminations. To the extent that the evidence does not confirm a challenge, a memo will be written to the file for that Application relating to the challenge.

The table attached reflects a summary of all challenges that have been reviewed completely as of July 11, 2011.

TDHCA	Development Name	Challenger	Nature and Basis of Challenge	Status
11045	Lexington Villa	Gilbert M. Piette	The challenge is regarding points under §49.9(a)(5), Commitment of Funding by Governmental Instrumentality. The Challenger questions the support of a local government instrumentality because the City of Corpus Christi has not supported these applications with any funds. The City Council passed a resolution supporting the Palms at Leopard, #11166, on February 22, 2011. The Challenger has submitted minutes from the April 16, 2011, Corpus Christi City Council meeting at which the Palms at Leopard was recommended for funding in the amount of \$865,000. In the meeting minutes it was noted that initially both Dolphin's Landing and Palms at Leopard were recommended equally. However, the minutes state that staff has "checked with the Department and it was determined that the City essentially needs to support one project so the project may receive the points for the tax credits." The Challenger added that none of the other applications have obtained consent as evidenced by an Inter-Local Agreement.	Analysis: Pursuant to §49.9(a)(5) of the 2011 QAP, up to 18 points may be awarded for the commitment of development funding by a Governmental Instrumentality. In accordance with this section of the QAP, if not already provided, at the time the executed (TDHCA) Commitment is required to be submitted, the Applicant must provide evidence of a commitment approval by the Governing Body of the Unit of General Local Government, or its designee or agent, for the Development Funding to the Department. Documentation of the interlocal agreement is not required at the time of application. Due to the many variables associated with the financing of tax credit developments, Applicants are allowed to substitute funding sources for this particular scoring item after an application is submitted to the Department, without the request of staff.
			The Challenger further asserts that the applications for Dolphin's Landing, #11227, Lexington Vista, #11045, Palm Gardens, #11050, and 11115, Castle Manor have included the HOME funds as part of their financial feasibility and that without the commitment of The City of Corpus Christi funding, the applications are not financially feasible.	<b>Resolution:</b> The Department has evaluated the challenge pursuant to the methodology outlined in the §49.9(a)(5) of the 2011 QAP and has determined no action is required, at this time.

	_	_		
TDHCA ID#	Development Name	Challenger	Nature and Basis of Challenge	Status
11050	Palm Gardens	Gilbert M. Piette	The challenge is regarding points under §49.9(a)(5), Commitment of Funding by Governmental Instrumentality. The Challenger questions the support of a local government instrumentality because the City of Corpus Christi has not supported these applications with any funds. The City Council passed a resolution supporting the Palms at Leopard, #11166, on February 22, 2011. The Challenger has submitted minutes from the April 16, 2011, Corpus Christi City Council meeting at which the Palms at Leopard was recommended for funding in the amount of \$865,000. In the meeting minutes it was noted that initially both Dolphin's Landing and Palms at Leopard were recommended equally. However, the minutes state that staff has "checked with the Department and it was determined that the City essentially needs to support one project so the project may receive the points for the tax credits." The Challenger added that none of the other applications have obtained consent as evidenced by an Inter-Local Agreement.	Analysis: Pursuant to §49.9(a)(5) of the 2011 QAP, up to 18 points may be awarded for the commitment of development funding by a Governmental Instrumentality. In accordance with this section of the QAP, if not already provided, at the time the executed (TDHCA) Commitment is required to be submitted, the Applicant must provide evidence of a commitment approval by the Governing Body of the Unit of General Local Government, or its designee or agent, for the Development Funding to the Department. Documentation of the interlocal agreement is not required at the time of application. Due to the many variables associated with the financing of tax credit developments, Applicants are allowed to substitute funding sources for this particular scoring item after an application is submitted to the Department, without the request of staff.

The Challenger further asserts that the applications for Dolphin's Landing, #11227, Lexington Vista, #11045, Palm Gardens, #11050, and 11115, Castle Manor have included the HOME funds as part of their financial feasibility and that without the commitment of The City of Corpus Christi funding, the applications are not financially feasible.

**Resolution:** The Department has evaluated the challenge pursuant to the methodology outlined in the \$49.9(a)(5) of the 2011 QAP and has determined no action is required, <u>at this time</u>.

TDHCA	Development			
ID#	Name	Challenger	Nature and Basis of Challenge	Status

11051 Sweetwater Bend W. Barry Kahn

The challenge is regarding points under §49.9(a)(8), Cost per Square Foot. The Challenger contends that the Applicant is not eligible for the points for three reasons: costs of \$90.76 exceed the \$87 psf allowed for First Tier counties; not all buildings are 4-stories as required; and the Applicant erroneously included common area square footage in calculation of Net Rentable Area(which is not allowed).

Analysis: Pursuant to §49.9(a)(7) of the 2011 QAP, 10 points may be awarded for the direct hard costs per net rentable area. The documentation in the application indicated total direct hard costs of \$7,304,360 per total NRA of 80,476 square feet exceeded the \$87 requirement for First Tier Counties. The QAP does allow for SRO, Elderly, high rise or four-story building developments to use common area space in the calculation of cost per square foot. The development is not an SRO or elderly development and does not contain all four story buildings. Staff did not award points for the item. The Applicant has responded that the decision is being formally appealed.

**Resolution:** The Department has evaluated the challenge pursuant to the methodology outlined in the §49.9(a)() of the 2011 QAP. Points were not awarded; however, an appeal on this item is pending.

TDHCA Development	
ID# Name Challenger Nature and Basis of Challenge Status	
ion italia dia dia dia dia dia dia dia dia dia d	

11051 Sweetwater Bend W. Barry Kahn

The challenge is regarding points under §49.9(a)(13), Community Revitalization Plan. The basis of the challenge brings into question whether the 3-year consolidated plan for the City of Galveston meets the definition of Community Revitalization Plan. The Challenger contends that if the Plan could be deemed appropriate to serve as a plan, it does not meet the intended purpose because the Galveston plan is intended for disaster recovery and not revitalization. Additionally, the plan specifically references the word "revitalization" of non-housing community development activities. Finally, if the plan could be deemed to target specific areas, they would be CDBG Target Areas which serve areas with 51% or more low-to moderate-income residents. The proposed development is located in an area that is 151% of MSA median family income.

Analysis: Pursuant to §49.9(a)(13) of the QAP, 3 points may be awarded to an application proposing New Construction in an area that is part of a Community Revitalization Plan. The application includes a copy of the 2010-2012 City of Galveston Strategic Plan. Strategic Plans are generally broad in nature; however, some plans do cover revitalization. The Galveston plan is such a plan with specific target areas. The Applicants admits that the development is not located in one of the target areas.

**Resolution:** The Department has evaluated the challenge pursuant to the methodology outlined in the §49.9(a)(13) of the 2011 QAP and has determined that the application is not eligible for the point item. Therefore, the points originally awarded will be rescinded and a revised scoring notice will be issued.

TDHCA	Development			
ID#	Name	Challenger	Nature and Basis of Challenge	Status

11051 Sweetwater Bend W. Barry Kahn

The challenge is regarding §49.4(b)(11), Application Ineligibility. The basis for the challenge is that there is more than 50% of the developer fee being deferred. Challenger contends that the one year loan from Strategic Housing Finance Corporation (included on the permanent side of the sources and uses exhibit) will be paid from developer fee and that this loan should be included in the calculation of deferred developer fee. By including that loan in the calculation it will increase developer fee from \$108,847 to \$736,752 or more than 50% of total, thus making application ineligible for consideration.

Pursuant to §49.4(b)(11) of the QAP an **Analysis:** application is ineligible if more than 50% of the Developer Fee is deferred as reflected in the Sources and Uses exhibit or in the commitments from the lender or syndicator. The application's financing structure includes a \$627K permanent loan from Strategic Housing Finance Corporation with a 1 year term. It was confirmed that this source of funding would be prepaid in one year from developer fee. Therefore, this amount should have been included in the application test to determine if more than 50% of the developer fee is being deferred. The Applicant has since responded that after discussions with the Department it was determined that Strategic Housing Finance Corporation is no longer able to provide funding. The Applicant wants to substitute the source with an interim loan (1 year minimum term with interest rate at AFR) from Capital Area Housing Finance Corporation for §49.9 (a)(5), Commitment of Development Funding By Governmental Instrumentality points.

The QAP does allow Applicants to substitute funding sources for this particular scoring item after an application is submitted to the Department, without the request of staff. However, in this case the Applicant is doing so to avoid termination of the application.

**Resolution:** The Department has evaluated the challenge pursuant to the methodology outlined in the §49.9(a)(11) of the 2011 QAP and has determined that the application is ineligible. The application was terminated and the Applicant has appealed whici is still pending.

TDHCA	Development Name	Challenger	Nature and Basis of Challenge	Status
11051	Sweetwater Bend	W. Barry Kahn	The challenge is regarding omissions under §49.7(a)(2), Administrative Deficiencies. The basis of the challenge is the Applicant omitted two exhibits from the Application including the required financing narrative and debt service for the 2nd mortgage amount from Strategic Site Partners. The commitment from Strategic Site Partners calls for an eighteen year term and 30-year amortization; this implies a loan that will be repaid over 18 years. This would cause DCR to fall below TDHCA 1.15 minimum DCR.	Analysis: The application documentation did not include the Financing Narrative. The omission was clarified via the Administrative Deficiency process. The information was received by the Department. The DCR would have met the Department's requirements.
				<b>Resolution:</b> The Department has evaluated the challenge pursuant to the methodology outlined in the §49.7(a)(2)) of the 2011 QAP and has determined no action is required.

TDHCA	Development Name	Challenger	Nature and Basis of Challenge		Status
11057	The Mercer	Cynthia Bast on behalf of Colby Denison	The challenge is regarding points under §49.9(a)(2), Quantifiable Community Participation. The Challenger questions the award of QCP points to the Booneville Town Center Neighborhood Association because no person/residents live within the association's boundaries; therefore, the organization should not qualify for points. The organization identified 3 residential properties within the boundaries; however, none of the individuals identified in the submission live within the boundaries. The Challenger contends that participation is restricted by residential owners actually having to file an instrument in the real property records of the county. The Challenger contends this is an extraordinary burden for single family homeowners and none of the 3 residential owners identified by the association have made such a filing in real property records, thus none of the residential owners participated in the decision to support the application.	por re O th co at of Bo Su pe	nalysis: Pursuant to §49.9(a)(2) of the 2011 QAP, 24 oints may be awarded for written statements of support eceived by March 1, 2011 from Neighborhood organizations on record with the state or county in which the Development is to be located and whose boundaries contain the proposed Development site. Staff originally tempted to contact the residents listed in the boundaries of the organization but did not attend the meeting of the coneville Town Center Neighborhood Association. Subsequent to this challenge, staff has verified that no ersons "live" within the boundaries of the organization. Therefore, the organization does not qualify for articipation in QCP.

	Г							
TDHCA	Development							
ID#	Name	Challenger	Nature and Basis	of Challenge			Status	
11057	The Mercer	Thomas F. Vetters	The challenge is regarding	§49.9(a)(2), Q	Quantifiable	Analysis:	Pursuant to §49.9(a)(2	) of the 2011 QAP, 24
			Community Participation (QCP). The basis for the challenge is		points may	be awarded for writter	statements of support	
			questioning the qualification of the organization and the		received	by March 1, 2011	from Neighborhood	
			support letter submitted by the Neighborhood Organization.		Organizatio	ons on record with the s	tate or county in which	
			Mr Vetters states that he rec	ently hecame aw	are of the	the Develo	nment is to be located	and whose houndaries

Community Participation (QCP). The basis for the challenge is questioning the qualification of the organization and the support letter submitted by the Neighborhood Organization. Mr. Vetters states that he recently became aware of the newly formed neighborhood association and that the property he owns at 2430 Boonville Road is included within its boundaries. He would like to clarify that he does not live at 2430 Boonville Road and Ms. Barbara Coker does not live at her property located at 2416 Boonville Road. Further, Dr. Donald Coker is deceased and the property at 2422 Boonville Road is owned by Ms. Barbara Coker. Mr. Vetters noted that he is not aware of any residents that actually live within the Association's boundaries. Mr. Vetters states that both he and Ms. Coker strongly oppose the project.

Analysis: Pursuant to §49.9(a)(2) of the 2011 QAP, 24 points may be awarded for written statements of support received by March 1, 2011 from Neighborhood Organizations on record with the state or county in which the Development is to be located and whose boundaries contain the proposed Development site. Staff originally attempted to contact the residents listed in the boundaries of the organization but did not attend the meeting of the Booneville Town Center Neighborhood Association. Subsequent to this challenge, staff has verified that no persons "live" within the boundaries of the organization. Therefore, the organization does not qualify for participation in QCP.

**Resolution:** The Department has evaluated the challenge pursuant to the methodology outlined in the §49.9(a)(2) of the 2011 QAP and has determined that the application is not eligible for the point item. Therefore, the points originally awarded will be rescinded and a revised scoring notice will be issued.

TDHCA	Development Name	Challenger	Nature and Basis of Challenge	Status
11073	Cypress Run	Cynthia Bast on behalf of Granger MacDonald	The challenge is regarding §49.8(8), Site Control. The basis for the challenge is discrepancies throughout application regarding amount of acreage to be purchased. This is critical for determining the purchase price for TDHCA underwriting purposes.	Analysis: The site acreage is stated as 6.95 acres in Volume 3, Tab 1, Specifications and Amenities, 6.95 on the Site Plan, and approximately 6 acres in The Contract for Purchase of Real Estate in Volume 3, Tab 2. An Administrative Deficiency was issued during the Threshold review to clarify the acreage and Exhibit A to the Contract for Purchase was found to contain 6.95 acres. Staff has reviewed the documentation in the challenge and the Applicant's response and has determined that the Applicant fulfilled the requirements of the QAP with regard to site control.  Resolution: The Department has evaluated the challenge
				pursuant to the methodology outlined in the §49.8(8) of the 2011 QAP and has determined no action is required.
11073	Cypress Run	Cynthia Bast on behalf of Granger MacDonald	The challenge is regarding §49.8(8), Site Control. The basis of the challenge is that the Applicant did not include accurate information related to all sellers of the property for 36 months prior to first day of Application Acceptance; therefore, the Applicant did not meet threshold criteria, as required by §49.8(8).	Analysis: The Applicant's statement regarding the ownership within the application is that "Frank Barron and/or his estate have been in control of the site for the last 36 months". The Applicant has responded that Frank Barron is stated on the Title Commitment as the owner since May 23, 2008. Prior to May 23, 2008, Austex, Inc. is listed as the owner. The Applicant contends that Austex, Inc. is "now an inactive Texas corporation that was controlled by Frank Barron, Adrian Barron, and Stan Barron". The Applicant provided a Business Organization search from the Texas Secretary of State for Austex, Inc. which indicated Stan Barron, Adrian Barron, and Frank Barron as principals of the forfeited corporation. With this clarification, the applicant has met the requirement of the QAP.
				<b>Resolution:</b> The Department has evaluated the challenge pursuant to the methodology outlined in the §49.8(8) of the 2011 QAP and has determined no action is required.

TDHCA	Development Name	Challenger	Nature and Basis of Challenge	Status
ID# Name 11073 Cypress Run		Challenger Cynthia Bast on behalf of Granger MacDonald	st on The challenge is regarding points under §49.9(a)(1), Financial ranger Feasibility. The basis for the challenge is the assertion that	Analysis: Pursuant to §49.9 (a)(1)(D) of the 2011 QAP, 8 additional points may be awarded if the commitment letter from the permanent or construction lender indicates they have reviewed the Applicant's financial position and credit worthiness. The Applicant has responded that the Department was contacted prior to application submission to verify whether related party loans could be utilized for the point item. The Applicant added that the Underwriting Report states that Pedcor Funding Corporation and Pedcor Bancorp have the "significant financial capacity." Further, the Applicant states that Pedcor Bancorp and Pedcor Funding Corporation are the providers of the funding and that these entities have "no limitations from regulatory authorities."
				The Real Estate Analysis Underwriting Report states that the related financing parties have "significant financial capacity and resources, which mitigate risk of changes in the lending and equity markets." However, the report also lists a potential risk because the "related nature of the lender, syndicator, owner, developer, and management company removes the benefits of third party asset management and compliance oversight."
				<b>Resolution:</b> At the present time there is no restriction on the ability of an applicant to achieve points under §49.9 (a)(1)(D) even if there is an identity of interest in the lending institution as long as the institution is an active commercial lender providing construction for permanent

financing.

			<u> </u>	
TDHCA ID#	Development Name	Challenger	Nature and Basis of Challenge	Status
11073	Cypress Run	Cynthia Bast on behalf of Granger MacDonald	The challenge relates to points under §49.9(a)(13), Community Revitalization. The basis of the challenge questions the utilization of the city's zoning ordinance to qualify as Community Revitalization Plan. The Challenger asserts that if a zoning ordinance is allowed to qualify as a Community Revitalization Plan then every application in a zoned municipality would qualify for these points.	Analysis: Pursuant to §49.9(a)(13) of the QAP, 3 points may be awarded to an application proposing New Construction in an area that is part of a Community Revitalization Plan. Staff originally did not award points for this scoring item because the Zoning Ordinance could not be tied to any area being re-zoned for the expressed purpose of revitalization. The Applicant appealed staff's determination stating that the Zoning Ordinance fits the QAP definition of a Community Revitalization Plan because it is a published document that was approved by the local governing body. The Applicant added that the "Zoning Ordinance created target zoning overlay districts for the purposes of redevelopment and revitalization." The appeal was granted by the Executive Director and the points were awarded because a letter from the city was submitted that confirmed the city's intent to revitalize the area by encouraging this type of development in the proposed area.
				<b>Resolution:</b> The Department has evaluated the challenge pursuant to the methodology outlined in the §49.9(a)(13) of the 2011 QAP and has determined no action is required.
11073	Cypress Run	Cynthia Bast on behalf of Granger MacDonald	The challenge relates to points under §49.9(a)(23). Sponsor Characteristics. The Challenger contends that the original application submission did not include the Historically Underutilized Business (HUB) certificate and that there was no evidence that the HUB will materially participate in the development. No points should have been awarded.	Analysis: Pursuant to §49.9(a)(23)(B)of the QAP, in order to qualify for 2 points a certification from the Texas Comptroller of Public Accounts that the Person is a HUB at the close of the Application Acceptance Period must be submitted. The HUB Certificate was not included in the original application submission. However, the HUB was indicated in Volume 1, Tab 5, ownership chart, Volume 4, Tab 1, Self Score, and on the Volume 4, Tab 23 exhibits. The omission of the HUB certification was clarified during the Selection review via the Administrative Deficiency

process.

TDHCA	Development			
ID#	Name	Challenger	Nature and Basis of Challenge	Status

**Resolution:** The Department has evaluated the challenge pursuant to the methodology outlined in the §49.9(a)(5) of the 2011 QAP and has determined no action is required.

				_
TDHCA	Development			
ID#	Name	Challenger	Nature and Basis of Challenge	Status
11073	Cypress Run	Cynthia Bast on behalf of Granger MacDonald	The challenge relates to points under §49.9(a)(27), 3rd Party Funding Outside of a Qualified Census Tract (QCT). The basis of the challenge is that the Application Manual indicates funding can't come from a commercial lender. The Challenger contends that the commitment is from Michael F. Petrie, who is a Certified Mortgage Banker and co-founder of P/R Investment & Mortgage Corp. in Carmel, Indiana; therefore, the points should not be awarded.	Analysis: Pursuant to §49.9(a)(27)of the QAP, applications may qualify to receive 1 point for this item. Evidence required is committed Third-Party funding sources and the Development must be located outside of a Qualified Census Tract serving 10% of households at 30% AMGI or less. The provider of the funds must attest that they are not the Applicant, the Developer, Consultant, Related Party, or an individual or entity acting on behalf of the application. The commitment of funds must be equal to or greater than 2% of the Total Development Costs.
				The application documentation includes a firm commitment letter from Mr. Petrie that meets the requirements of the QAP. The Applicant's response is that Mr. Petrie is not acting as a broker or commercial lender for the application. The Applicant stated that Mr. Petrie is providing the loan as an individual.
				The application includes a commitment letter from Mr. Petrie. Mr. Petrie attests that he is participating in this development as an individual not a commercial lender. Staff has reviewed the challenge and the Applicant's response and has determined that the commitment letter met the requirements of the 2011 QAP for the point item.
				<b>Resolution:</b> The Department has evaluated the challenge pursuant to the methodology outlined in the §49.9(a)(27) of the 2011 QAP and has determined that no action is required.

	HCA Development D# Name	Challanger	Notice and Resis of Challenge	Status
		Challenger	Nature and Basis of Challenge  The shallenge relates to points under \$40.0(a)(12)	
1107	4 The Villas of Tuscany		The challenge relates to points under §49.9(a)(13), Community Revitalization Plan. The basis for the challenge questions whether the Lubbock Consolidated Plan qualifies as a Community Revitalization Plan. The Challenger contends that the Consolidated Plan does not implement its objectives, nor does it specifically target areas for revitalization. The Challenger states if a city's broadly written, HUD mandated consolidated plan qualified as a CRP, then every development located in a city with a consolidated plan would automatically qualify for these points. The clear intent is to reward only those developments located in areas specifically targeted to be revitalized under a plan specifically addressing housing. Further, if the consolidated plan does qualify, the only targeted areas are CDBG Target Areas and the proposed development is not located within one of these areas. The Lubbock Consolidated plan, together with the Action Plan, constitute a Community Revitalization Plan. The Action Plan specifies both where funds go and the areas targeted for revitalization. The proposed development is not located in either the current target areas or the eligible areas set forth in the Action Plan either.	Analysis: Pursuant to §49.9(a)(13) of the QAP, 3 points may be awarded to an application proposing New Construction in an area that is part of a Community Revitalization Plan. The documentation submitted in the application includes a Certificate of Consistency from the Mayor of the City of Lubbock. The letter states that the proposed development is located within the boundaries of an area covered by the Consolidated Plan and that the Plan acts as its concerted Community Revitalization Plan. The letter also states that the proposed development contributes to the revitalization objectives of the consolidated plan. However, the Applicant agrees that the Development is not located in a "Target" Area. Therefore, the development is not eligible for the points.
			Finally, there is no evidence that the Plan utilized for this point request was adopted by the local Governing Body by ordinance, resolution or specific vote. This constitutes an omission not curable by deficiency and points should not be awarded for this item.	<b>Resolution:</b> The Department has evaluated the challenge pursuant to the methodology outlined in the §49.9(a)(13) of the 2011 QAP and has determined that the application is not eligible for the point item if it is not located within the target areas of revitalization outlined in the City of San

Angelo's Consolidated Plan. A revised Scoring Notice will be

issued.

TDHCA	Development Name	Challenger	Nature and Basis of Challenge	Status
11077	Main Street Commons	Robert H. Voelker, Munsch, Hardt, Kopf, & Harr	The challenge is regarding points under §49.9(a)(13), Community Revitalization. The basis of the challenge as reflected in the documentation is that the Applicant submitted only a city comprehensive plan and not a community revitalization plan. The Challenger contends that a Revitalization Plan is a "distinct plan that is adopted by a municipality that specifically describes in detail a community's intention for revitalization and redevelopment." The Challenger also contends that the Applicant did not provide evidence that shows the plan was adopted by the local Governing Body by ordinance, resolution or specific vote. The Challenger does not believe points should be awarded for 49.9(a)(13).	Analysis: Pursuant to §49.9(a)(13) of the QAP, 3 points may be awarded to an application proposing New Construction in an area that is part of a Community Revitalization Plan. The documentation submitted in the application includes a letter from the City of Taylor indicating that the City's Comprehensive Plan acts as its Community Revitalization Plan. Additionally, the letter and the Comprehensive Plan itself identifies the geographical planning area to include the city limits of Taylor and the one-mile ETJ. Therefore, the proposed development is located within the targeted area identified in the City of Taylor's Comprehensive Plan.

TDHCA	Development Name	Challenger	Nature and Basis of Challenge		Status
11077	Main Street Commons	Robert H. Voelker, Munsch, Hardt, Kopf, & Harr	The challenge is regarding points under §49.9(a)(26), Leveraging of Private, State, and Federal Resources. The basis of the challenge reflected in the challenge documentation is: points should not be awarded because the only evidence presented was a brief letter addressed to TDHCA and not a legally binding contract between the Applicant and the provider of the funds.	t r a f S	Analysis: Pursuant to §49.9(a)(26) of the QAP, 1 point may be awarded for providing evidence of funding from a private, state, or federal resource. Acceptable evidence may include "a commitment of funds or a copy of the application to the funding entity and a letter from the funding entity indicating that the application was received." Staff has reviewed the documentation provided by the Applicant and has determined that the Applicant met the requirements of the QAP for the purpose of these points.
				þ	Resolution: The Department has evaluated the challenge pursuant to the methodology outlined in the §49.9(a)(26) of the 2011 QAP and has determined that no action is

required.

TDHCA	Development Name	Challenger	Nature and Basis of Challenge	Status
11077	Main Street Commons	Robert H. Voelker, Munsch, Hardt, Kopf, & Harr	The challenge is regarding points under §49.9(a)(27), Third Party Funding Outside of Qualified Census Tracts. The basis of the challenge reflected in the challenge documentation is: points should not be awarded because the letter submitted does not amount to a commitment of funds and is not addressed to the Applicant.	Analysis: Pursuant to §49.9(a)(27) of the QAP, 1 point may be awarded for providing evidence of a firm commitment of funds and the Development must be located outside of a Qualified Census Tract. The documentation submitted with the application clearly states that a formal commitment of funds is in place and outlines the terms of the loan to meet the requirements of the QAP. Staff has reviewed the documentation provided the Applicant and has determined that the Applicant met the requirements of the QAP for the purposes of these points.
				<b>Resolution:</b> The Department has evaluated the challenge pursuant to the methodology outlined in the §49.9(a)(27) of the 2011 QAP and has determined that no action is required.

TDHCA	Development Name	Challenger	Nature and Basis of Challenge	Status
11077	Main Street Commons	Robert H. Voelker, Munsch, Hardt, Kopf, & Harr	The challenge relates to 10 TAC §53.80, HOME Match Funds Requirement. The basis of the challenge as presented is: the party offering the matching funds is a consultant for the Applicant and will financially benefit from the development. The Challenger contends that the HOME rules specify that the match must originate from a source other than the development owner, developer, consultant, or building contractor.	Analysis: Pursuant to the HOME Program Rule at 10 TAC §53.80, Match equal to 2% of the HOME award must be provided. The HOME Program guidelines state that professional services can be donated and counted as Match if those services were not part of a contract. Staff has not completed the review of the HOME portion of the application. The Applicant would be allowed to substitute or correct the provider through the Department's Administrative Deficiency process.

**Resolution:** The Department has evaluated the challenge pursuant to the methodology outlined in the §49.10(e) of the 2011 QAP and has determined that no action is

required, at this time.

			1	
TDHCA ID#	Development Name	Challenger	Nature and Basis of Challenge	Status
11077	Main Street Commons	Robert H. Voelker, Munsch, Hardt, Kopf, & Harr	The challenge is regarding the Development Cost Schedule exhibit submitted in the application. The basis of the challenge regarding bond fees as presented in the documentation is: the Development Cost Schedule indicates that the project fund uses include "Credit Enhancement Fees" and a "Bond Premium" but that it is not a bond transaction. The Challenger asserts these costs are associated with tax-exempt bond developments and result in an overstatement of eligible basis for the development. Therefore, the request for credits should be reduced which will render the development financially infeasible.	Analysis: The Applicant has responded by stating that the "Credit Enhancement Fee" included in the Development Cost Schedule is a fee that Herman & Kittle (a member of the Applicant) collects from the LP/taxpayer for providing payment, performance, completion, and repayment guaranty to the construction lender. The Applicant also states that the "Bond Premium Fee" included in the Development Cost Schedule is the projected cost of having to bond the AIA construction contract. Staff has not completed a Threshold or Real Estate Analysis, at this time. The Applicant will have the opportunity to explain the cost associated with the development with the REA staff to determine the financial feasibility.
				<b>Response:</b> The Department has evaluated the challenge pursuant to the methodology outlined in the §49.10(e) of the 2011 QAP and has determined that no action is required, at this time.
11077	Main Street Commons	Robert H. Voelker, Munsch, Hardt, Kopf, & Harr	The challenge is regarding Threshold criteria in §49.8(C)(IV)(iii). The basis of the challenge is the Applicant failed to meet the Threshold requirement. The Challenger states a commitment from the syndicator was not provided in the application. The Challenger contends that the letter or	Analysis: Pursuant to §49.8(C)(IV)(iii) a term sheet or letter of commitment from a syndicator is required. The Applicant's response to the challenge is that the omission of the syndicator letter does not constitute a Material Deficiency as defined in the 2011 QAP because the

commitment from the syndicator is a mandatory

requirement pursuant to §49.8(C)(IV)(iii) of the 2011 QAP.

The Challenger further asserts that per the 2011 QAP

§49.7(a)(2), "if exhibits and other information required

under §49.8 of this chapter (relating to Threshold criteria)

are not originally submitted in the Application then staff will

recommend termination of the Application."

Applicant's response to the challenge is that the omission of the syndicator letter does not constitute a Material Deficiency as defined in the 2011 QAP because the "information related to the financing commitment as a whole was submitted" and that "enough information related to the financing commitment was submitted." Staff has reviewed the documentation included in the challenge as well as the Applicant's response and determined that the issue would be addressed via the Administrative Deficiency process during the Threshold review. A Threshold review has not been conducted at this time.

TDHCA	Development Name	Challenger	Nature and Basis of Challenge	Status
			,	<b>Response:</b> The Department has evaluated the challenge pursuant to the methodology outlined in the §49.10(e) of the 2011 QAP and has determined that no action is required, at this time.
11077	Main Street Commons	Robert H. Voelker, Munsch, Hardt, Kopf, & Harr	The challenge is regarding points under §49.9(a)(2), Quantifiable Community Participation (QCP). The basis of the challenge as reflected in the challenge documentation is that points should not be awarded because the neighborhood organization was formed solely for purposes of receiving points for QCP. The Challenger asserts that the neighborhood organization was formed on February 9, 2011, at a meeting, afterwhich the developer had made a presentation about the proposed development. The Challenger further contends that the only evidence of the existence of the organization was the minutes of the February 9 meeting.	Analysis: Pursuant to §49.9(a)(2) of the 2011 QAP, 24 points may be awarded for written statements of support received by March 1, 2011 from Neighborhood Organizations on record with the state or county in which the Development is to be located and whose boundaries contain the proposed Development site. There was a meeting held on February 9, 2011 for the purpose of forming the neighborhood organization and providing a letter of support for the development. A member of the development team was present to discuss the proposed development with the community members that were present. Staff reviewed the submission of this QCP and determined, although it is not the intent of QCP to form an organization for the sole purpose as to garner points for the application, the QAP does not prohibit the action either. Therefore, the points were awarded.
				<b>Resolution:</b> The Department has evaluated the challenge pursuant to the methodology outlined in the §49.9(a)(2) of the 2011 QAP and has determined that no action is required.

TDHCA	Development Name	Challenger	Nature and Basis of Challenge	Status
11080	Hidden Valley Estates		The challenge relates to points under §49.9(a)(13), Community Revitalization. The challenge questions whether the development is located in an area covered by the plan provided. The City of Houston Consolidated Plan directs their housing efforts to Low to Moderate Income Areas. The Challenger asserts the development is not located within the LMI area as claimed.	<b>Pending:</b> Challenge being processed pursuant to §49.10(e) of the 2011 QAP.
11080	Hidden Valley Estates		The challenge relates to points under §49.9(a)(23), Sponsor Characteristics. The challenge questions the two points awarded for having a HUB as 51% owner of general partner. The Challenger contends that the HUB ownership structure has an expired certificate and, upon further review on Comptroller's website, the HUB is inactive. The Challenger believes the application should not receive points for the item.	Analysis: Pursuant to §49.9(a)(23) of the QAP, a maximum of 2 points may be awarded for Sponsor Characteristics. The application reflects that Option B was originally selected to receive 2 points. The Applicant had originally submitted a HUB certificate and plan to utilize a Historically Underutilized Business. The Applicant changed to Option A in response to an Administrative Deficiency because the HUB certificate appeared to have expired. The item received 1 point under Option A for the submittal of a plan to utilize a Historically Underutilized Business.
				<b>Resolution:</b> The Department has evaluated the challenge pursuant to the methodology outlined in the §49.9(a)(23) of the 2011 QAP and has determined that no action is required.

TDHCA ID#	Development Name	Challenger	Nature and Basis of Challenge	Status
11087	Tidwell Lakes	Randall Ackerman	The challenge relates to points under §49.9(a)(13),	Analysis: Pursuant to §49.9(a)(13) of the QAP, 3 points may
	Ranch	on behalf of client	Community Revitalization. The Challenger questions whether	be awarded to an application proposing New Construction
			being consistent with the goals of a Consolidated Plan is the	in an area that is part of a Community Revitalization Plan.
			same as being consistent with the goals of a Community	The development is located within an unincorporated area
			Revitalization Plan. Additionally, the site is not located in	of Harris County and is therefore subject to the Harris
				County Connelled and Dian. The Hamis County's Dian towards

Community Revitalization. The Challenger questions whether being consistent with the goals of a Consolidated Plan is the same as being consistent with the goals of a Community Revitalization Plan. Additionally, the site is not located in one of Harris County's Consolidated Plan Target Areas or the specific Revitalization Area. The Challenger submitted pages of the Harris County Consolidated Plan Neighborhood Revitalization Strategies to illustrate that the only area indicated in the Plan for revitalization is the Airline Improvement District. The proposed site is not located within the boundaries of this area. The Challenger added that the Applicant states that the site lies within a state enterprise zone but does not provide evidence that the Governing Body has "lawfully assigned responsibility for oversight of communication or activities to a body created or sponsored by that Governing Body."

hariysis: Pursuant to §49.9(a)(13) of the QAP, 3 points may be awarded to an application proposing New Construction in an area that is part of a Community Revitalization Plan. The development is located within an unincorporated area of Harris County and is therefore subject to the Harris County Consolidated Plan. The Harris County's Plan targets areas of low-and moderate-income. In addition, the 2011 Action Plan, which uses the concentration of low-income persons as a criterion to determine priorities, includes a map that identifies areas with 51% or greater low-income population. However, Harry County confirmed that the development is not located within the target area for Harris County as published.

**Resolution:** The Department has evaluated the challenge pursuant to the methodology outlined in the §49.9(a)(13) of the 2011 QAP and has determined that the application is not eligible for the point item. Therefore, the points originally awarded will be rescinded and a revised scoring notice will be issued.

TDHCA	Development Name	Challenger	Nature and Basis of Challenge	Status
11115	Castle Manor	Gilbert M. Piette	The challenge relates to points under §49.9(a)(5), Commitment of Funding by Governmental Instrumentality. The Challenger questions the support of a local government instrumentality because The City of Corpus Christi has not supported this application with any funds. The City Council passed a resolution supporting the Palms at Leopard, #11166, on February 22, 2011. The Challenger has submitted minutes from the April 16, 2011 Corpus Christi City Council meeting at which the Palms at Leopard was recommended for funding in the amount of \$865,000. In the meeting minutes it was noted that initially both Dolphin's Landing and Palms at Leopard were recommended equally. However, the minutes state that staff has "checked with the Department and it was determined that the City essentially needs to support one project so the project may receive the points for the tax credits." The Challenger added that none of the other applications has obtained consent as evidenced by an Inter-Local Agreement.	Analysis: Pursuant to §49.9(a)(5) of the 2011 QAP, up to 18 points may be awarded for the commitment of development funding by a Governmental Instrumentality. In accordance with this section of the QAP, if not already provided, at the time the executed (TDHCA) Commitment is required to be submitted, the Applicant must provide evidence of a commitment approval by the Governing Body of the Unit of General Local Government, or its designee or agent, for the Development Funding to the Department. Documentation of the interlocal agreement is not required at the time of application. Due to the many variables associated with the financing of tax credit developments, Applicants are allowed to substitute funding sources for this particular scoring item after an application is submitted to the Department, without the request of staff.
			The Challenger further asserts that the applications for Dolphin's Landing, #11227, Lexington Vista, #11045, Palm Gardens, #11050, and 11115, Castle Manor have included the HOME funds as part of their financial feasibility and that without the commitment of The City of Corpus Christi	<b>Resolution:</b> The Department has evaluated the challenge pursuant to the methodology outlined in the §49.9(a)(5) of the 2011 QAP and has determined no action is required, <u>at this time</u> .

funding, the applications are not financially feasible.

TDHCA	Development			
ID#	Name	Challenger	Nature and Basis of Challenge	Status
11124	People's El Shaddai	A.C. Gonzalez, Assistant City Manager, City of Dallas	The challenge is related to points under §49.9(a)(5), Commitment of Development Funding by Governmental Instrumentality. The basis of the challenge as reflected in the challenge documentation is: the Dallas City Council voted not to support the project. The Challenger contends that the Applicant has requested funds from Capital Area Housing Finance Corporation and that the corporation's bylaws require the consent of the applicable Local Political Subdivision as evidenced by an executed Interlocal Agreement. The Challenger contends that the City of Dallas does not intend to execute such an Interlocal Agreement.	Analysis: Pursuant to §49.9(a)(5) of the 2011 QAP, up to 18 points may be awarded for the commitment of development funding by a Governmental Instrumentality. In accordance with this section of the QAP, if not already provided, at the time the executed (TDHCA) Commitment is required to be submitted, the Applicant must provide evidence of a commitment approval by the Governing Body of the Unit of General Local Government, or its designee or agent, for the Development Funding to the Department. Due to the many variables associated with the financing of tax credit developments, Applicants are allowed to substitute funding sources for this particular scoring item after an application is submitted to the Department, without the request of staff. The Applicant has requested to substitute the source of funds with a Development Based Rental Subsidy submitted with the application in response to the challenge.
				Staff has concerns whether this, in fact, constitutes local support as contemplated by this provision; however, the source does not need to be confirmed until Commitment.
				<b>Resolution:</b> The Department has evaluated the challenge pursuant to the methodology outlined in the §49.9(a)(5) of the 2011 QAP and has determined no action is required, <u>at this time</u> .

TDHCA	Development			
ID#	Name	Challenger	Nature and Basis of Challenge	Status
11124	People's El Shaddai	State Representative Barbara Mallory Caraway	The challenge is related to points under §49.9(a)(5), Commitment of Funding by Governmental Instrumentality. The basis for the challenge questions the support of the project by a local governmental instrumentality because the City of Dallas voted to deny the project and does not intend to execute the Interlocal Agreement required by Capital Area Housing Corporation.	Analysis: Pursuant to §49.9(a)(5) of the 2011 QAP, up to 18 points may be awarded for the commitment of development funding by a Governmental Instrumentality. In accordance with this section of the QAP, if not already provided, at the time the executed (TDHCA) Commitment is required to be submitted, the Applicant must provide evidence of a commitment approval by the Governing Body of the Unit of General Local Government, or its designee or agent, for the Development Funding to the Department. Due to the many variables associated with the financing of tax credit developments, Applicants are allowed to substitute funding sources for this particular scoring item after an application is submitted to the Department, without the request of staff. The Applicant has requested to substitute the source of funds with a Development Based Rental Subsidy submitted with the application in response to the challenge.
				Staff has concerns whether this, in fact, constitutes local support as contemplated by this provision; however, the source does not need to be confirmed until Commitment.
				<b>Resolution:</b> The Department has evaluated the challenge pursuant to the methodology outlined in the §49.9(a)(5) of the 2011 QAP and has determined no action is required, at this time.

TDHCA ID#	Development Name	Challenger	Nature and Basis of Challenge	Status
11136	Sphinx at Lawnview	Kristian Teleki	The challenge relates to points under §49.9(a)(16), Development Location. The basis for the challenge questions whether the development qualifies as a high opportunity area. The building elevations and site plan indicate the development is one story and does not include detached garage spaces. Additionally, the Area Median Gross income (AMGI) for the census tract is not greater than the AMGI for the area, and the project's census tract does not have greater than 10% poverty population.	This application has been withdrawn from consideration by the applicant.

**Resolution:** The Department has evaluated the challenge pursuant to the methodology outlined in the §49.9(a)(5) of the 2011 QAP and has determined no action is required.

TDHCA	Development Name	Challenger	Nature and Basis of Challenge	Status
11140	Villas of Giddings	Robert H. Voelker, Munsch, Hardt, Kopf, & Harr	The challenge relates to points under §49.9(a)(18), Developments in Census Tracts with No Other Existing Same Type Developments Supported By Tax Credits. The basis to the challenge as reflected in the documentation submitted is that the Applicant requested points for being in a census tract where no other existing same type developments are located. The Challenger contends that the Reference Manual indicates that a development of the same type does exist within the census tract and that points should not be awarded.	Analysis: Pursuant to §49.9(a)(18) of the QAP, 4 points may be awarded if the proposed Development is located in a census tract in which no other existing Developments are supported by Housing Tax Credits. The census tracts are outlined in the 2011 Housing Tax Credit Demographic Characteristics Report. The Applicant submitted an explanation that while there is another Development within the census tract serving the general population the proposed Development will "provide single-family housing units for larger families." Staff has reviewed the documentation included in the challenge as well as the Applicant's response and has determined that the census tract for the Development is not eligible if the application proposes to serve the general population.
				<b>Resolution:</b> The Department has evaluated the challenge pursuant to the methodology outlined in the §49.9(a)(18) of the 2011 QAP and has determined that the Application is not eligible for points under §49.9(a)(18), Developments in Census Tracts with no Other Existing Same Type

Developments Supported By Tax Credits.

TDHCA	Development Name	Challenger	Nature and Basis of Challenge	Status
11140	Villas of Giddings	Robert Voelker on behalf of client	The challenge relates to 10 TAC §53.80, HOME Funds Match Requirement. The basis for the challenge questions whether the application will receive HOME funds because the source of the match was not identified and there is not a commitment for the matching funds included in the application. The Challenger asserts that the source of the match is probably ineligible.	Analysis: Pursuant to the HOME Program Rule at 10 TAC §53.80, Match equal to 2% of the HOME award must be provided. The HOME Program guidelines state that professional services can be donated and counted as Match if those services were not part of a contract. The Applicant's response appears to acknowledge that a firm commitment was omitted in error. Staff has not completed the review of the HOME portion of the application. The Applicant would be allowed to correct the provider's information through the Department's Administrative Deficiency process.
				Resolution: The Department has evaluated the challenge pursuant to the methodology outlined in the §49.10(e) of the 2011 QAP and has determined that no action is required, at this time.

TDHCA	Development			
IDHCA	Name	Challenger	Nature and Basis of Challenge	Status
11163	The Grove at Elm		The challenge relates to points under §49.9(a)(13),	<b>Pending:</b> Challenge being processed pursuant to §49.10(e)
	Park		Community Revitalization Plan. The basis of the challenge	of the 2011 QAP.
			questions the Lubbock Consolidated Plan qualifying as a	
			Community Revitalization Plan. The Challenger asserts that	
			the Consolidated Plan does not implement its objectives nor	
			does it specifically target areas for revitalization. If a city's	
			broadly written HUD mandated consolidated plan qualified	
			as a CRP, then every development located in a city with a consolidated plan would automatically qualify for these	
			points when clear intent is to reward only those	
			developments located in areas specifically targeted to be	
			revitalized. Further, if consolidated plan is eligible, the only	
			targeted areas are CDBG Target Areas and the proposed	
			development is not located within one of these areas.The	
			Lubbock Consolidated plan, together with the Action Plan,	
			constitute a Community Revitalization Plan. The Action Plan	
			specifies both where funds go and the areas targeted for	
			revitalization. The proposed development is not located in	
			either the current target areas or the eligible areas set forth in the Action Plan either.	
			in the Action Flan either.	
			Finally, there is no evidence that the Plan utilized for this	
			point request was adopted by the local Governing Body by	
			ordinance, resolution or specific vote. This constitutes an	
			omission not curable by deficiency and points should not be	
			awarded for this item.	

TDHCA	Development Name	Challenger	Nature and Basis of Challenge	Status
S	Merritt Bryan Station Senior Development	Mark Musemeche	The challenge relates to points under §49.9(a)(2), Quantifiable Community Participation. The basis of the challenge questions whether the neighborhood organization was formed by an agent of the Applicant. Managing Members of the entity that is the seller of the site for the project, and the broker representing the seller, appear to serve as a Registered Agent , Director, and Secretary of Old Reliance Neighborhood Association. The Challenger asserts that the October 16, 2010 edition of the Austin American Statesman includes an article titled, "Investors form neighborhood groups to help get public financing for housing." Several of the persons stated as being involved in the Old Reliance Neighborhood Organization were indicated as being organizers of four neighborhood associations in order to get QCP participation support for the proposed projects.	Analysis: Pursuant to §49.9(a)(2) of the 2011 QAP, 24 points may be awarded for written statements of support received by March 1, 2011 from Neighborhood Organizations on record with the state or county in which the Development is to be located and whose boundaries contain the proposed Development site. The Department received separate responses from the Applicant, Gary A. Welch, Chair of Old Reliance Neighborhood Association, and Mr. Blake Rue, Director of Old Reliance Neighborhood Association. Mr. Benton is the real estate broker for the land seller and Mr. Rue is the land seller for the proposed property. The Applicant asserts that Mr. Rue and Mr. Benton took the initiative to form the Neighborhood Organization on behalf of the neighborhood, but that once the paperwork was completed the members elected officers and directors for the Organization and Mr. Rue and Mr. Benton were replaced. Although there may be appearances of "agency", the QAP does not currently prohibit the land owner from forming a neighborhood organization.

**Resolution:** The Department has evaluated the challenge pursuant to the methodology outlined in the §49.9(a)(2) of the 2011 QAP and has determined no action is required.

TDHCA	Development Name	Challenger	Nature and Basis of Challenge	Status
11217	The Overlook at Plum Creek	Kenneth Lewis	The challenge relates to points under §49.(a)(13), Community Revitalization. The basis of the challenge questions the use of the City of Kyle's Comprehensive Plan as a Community Revitalization Plan. The Challenger asserts that although the letter from the City of Kyle verifies that the site is within the area covered by the Comprehensive Plan, the site is not located within the target area of revitalization. The area of revitalization includes downtown Kyle but the site is located in the North Ranch District. The North Ranch District is in a new development district and there is no indication in the Plan of revitalization in that area. The Challenger further contends that Comprehensive plans are general and are intended to "cover visionary planning and growth objectives" while a Revitalization Plan "targets specific areas for revitalization and redevelopment."	Analysis: Pursuant to §49.9(a)(13) of the QAP, 3 points may be awarded to an application proposing New Construction in an area that is part of a Community Revitalization Plan. The application documentation includes a letter from the Mayor of the City of Kyle that states the Overlook at Plum Creek development site is located within the area covered by the City of Kyle Comprehensive plan. The letter also states that the City of Kyle's Comprehensive Plan acts as a community revitalization plan. The site is located in North Ranch District, which is targeted for development in the Plan.
				Resolution: The Department has evaluated the challenge

pursuant to the methodology outlined in the §49.9(a)(13) of the 2011 QAP and has determined that no action is

required.

Nature and Basis of Challenge	Status
The challenges relate to points under §49.9(a)(26),	Analysis: Pursuant to §49.9(a)(26) and §49.9(a)(27) one
Leveraging of Private, State, and Federal Resources and	point may be awarded for leveraging private, state, and
§49.9(a)(27), Third Party Funding Outside of Qualified Census	federal resources and for a third party funding source
Tracts. The basis for the challenge questions whether a	outside of a qualified census tract, respectively. The
r	Leveraging of Private, State, and Federal Resources and §49.9(a)(27), Third Party Funding Outside of Qualified Census

The challenges relate to points under §49.9(a)(26), Leveraging of Private, State, and Federal Resources and §49.9(a)(27), Third Party Funding Outside of Qualified Census Tracts. The basis for the challenge questions whether a Principal of the source of the funds has a direct relationship to the General Partner and Developer of the Applicant. The Challenger contends that Tom McVay is President of Arlington Capital Corporation, the funding source. A Dun and Bradstreet report was submitted to illustrate that Tom McVay is an officer and owner of Arlington Capital Corporation. The Challenger asserts that Mr. Richard Whaley, a Board Member/Trustee of Atlantic Housing Foundation, Inc., a member of the Applicant ownership structure, is listed as an officer of the funding source in the Dun and Bradstreet report. Further, the Challenger submitted a Dun and Bradstreet report that lists Tom McVay and Richard Whaley as officers for MAS Apartment Corporation, dba MAS properties. The Challenger believes the points should not be awarded.

Analysis: Pursuant to §49.9(a)(26) and §49.9(a)(27) one point may be awarded for leveraging private, state, and federal resources and for a third party funding source outside of a qualified census tract, respectively. The application reflects the source of the funding for both point items is Arlington Capital Corporation. Mr. Whaley is an owner of Arlington Capital Corporation and is a Board member of the Applicant non-profit. This would appear to be an identity of interest and not represent a true third party source of funding.

**Resolution:** The Department has evaluated the challenge pursuant to the methodology outlined in the §49.9(a)(26) and (27) of the 2011 QAP and has determined that the application is not eligible for the point item. Therefore, the points originally awarded will be rescinded and a revised scoring notice will be issued.

TDHCA	Development Name	Challenger	Nature and Basis of Challenge	Status
11227	Dolphin's Landing	Gilbert M. Piette	The challenge relates to points under §49.9(a)(5), Commitment of Funding by Governmental Instrumentality. The Challenger questions the support of a local government instrumentality because The City of Corpus Christi has not supported this application with any funds. The City Council passed a resolution supporting the Palms at Leopard, #11166, on February 22, 2011. The Challenger has submitted minutes from the April 16, 2011 Corpus Christi City Council meeting at which the Palms at Leopard was recommended for funding in the amount of \$865,000. In the meeting minutes it was noted that initially both Dolphin's Landing and Palms at Leopard were recommended equally. However, the minutes state that staff has "checked with the Department and it was determined that the City essentially needs to support one project so the project may receive the points for the tax credits." The Challenger added that none of the other applications has obtained consent as evidenced by an Inter-Local Agreement.	Analysis: Pursuant to §49.9(a)(5) of the 2011 QAP, up to 18 points may be awarded for the commitment of development funding by a Governmental Instrumentality. In accordance with this section of the QAP, if not already provided, at the time the executed (TDHCA) Commitment is required to be submitted, the Applicant must provide evidence of a commitment approval by the Governing Body of the Unit of General Local Government, or its designee or agent, for the Development Funding to the Department. Documentation of the interlocal agreement is not required at the time of application. Due to the many variables associated with the financing of tax credit developments, Applicants are allowed to substitute funding sources for this particular scoring item after an application is submitted to the Department, without the request of staff.
			The Challenger further asserts that the applications for Dolphin's Landing, #11227, Lexington Vista, #11045, Palm Gardens, #11050, and 11115 Castle Manor have included the HOME funds as part of their financial feasibility and that without the commitment of The City of Corpus Christi	<b>Resolution:</b> The Department has evaluated the challenge pursuant to the methodology outlined in the §49.9(a)(5) of the 2011 QAP and has determined that no action is required, at this time.

funding, the applications are not financially feasible.

TDHCA	Development Name	Challenger	Nature and Basis of Challenge	Status
11237	Summer Crest Senior Development	Robert Salas, Director, Neighborhood and Family Services Department, City of San Angelo	The challenge relates to points under §49.9(a)(13), Community Revitalization. The basis of the challenge as reflected in the challenge documentation is that points should not be awarded for Community Revitalization because the Development is not located within the	Analysis: Pursuant to §49.9(a)(13)(D) of the QAP, up to 3 points may be awarded if the Development is New Construction and is proposed to be located in an area that is part of a Community Revitalization Plan. The Applicant contends that while it is correct that the Development is not located within the City of San Angelo's targeted revitalization area, the City's Consolidated Plan includes all areas of the city. The Applicant believes that the proposed Development location is in compliance with the requirements of the QAP because the Consolidated Plan qualifies as a Community Revitalization Plan, the Plan includes targeted areas of revitalization, and the Plan includes the entire City of San Angelo. Staff has evaluated the documentation submitted by the Challenger as well as the Applicant's response and has determined that it is the intent of the QAP that if the Consolidated Plan includes specific areas of revitalization, the Development should be

**Resolution:** The Department has evaluated the challenge pursuant to the methodology outlined in the §49.9(a)(13) of the 2011 QAP and has determined that the application is not eligible for the point item if it is not located within the target areas of revitalization outlined in the City of San Angelo's Consolidated Plan. A revised Scoring Notice will be issued.

located within the boundaries of the targeted area.

TDHCA	Development Name	Challenger	Nature and Basis of Challenge	Status
11241	Park Hudson	Cynthia Bast on behalf of Colby Dension	The challenge relates to points under §49.9(a)(2), Quantifiable Community Participation (QCP). The Challenger questions whether the organization qualifies as a Neighborhood Organization for the purposes of points. The Challenger asserts that the sole purpose of the Association is to enforce the Restrictive Covenants. There were not reasonable measures taken to allow participation because only the board of directors has operational authority and is not elected by its members. Additionally, the Association did not notify its members of the intent to support the Development until after the letter of support was submitted. The Challenger further contends that there are inconsistencies for the true boundaries of the Association and with the information submitted to the Department. Evidence should be submitted that the site is located within the area described in the covenants or evidence that the covenant has expanded and there is additional acreage should be present.	Analysis: Pursuant to §49.9(a)(2) of the 2011 QAP, an application may receive up to 24 points for statements provided by qualified neighborhood organizations. The Park Hudson Property Owners Association, Inc. has existed for many years and the Association provided the certifications required by the Department in accordance with the QAP. Without evidence to the contrary, staff must presume that they have followed their by-laws even if their method appears less than democratic.
				<b>Resolution:</b> The Department has evaluated the challenge pursuant to the methodology outlined in the §49.9(a)(2))of

the 2011 QAP and and has determined that no action is

required.

TDHCA	Development			
ID#	Name	Challenger	Nature and Basis of Challenge	Status
11245	Bar T Apartments		The challenge relates to a potential violation of the §49.5(b), \$2 Million Cap Limit. The Challenger asserts there are related parties between the principals of applications for 11245, 11246, and 11248 and there is a violation of the \$2 million	Analysis: Pursuant to §49.5(b) of the 2011 QAP, the Department shall not allocate more than \$2 million of tax credits in any given Application Round to any Applicant, eveloper, Related Party, Affiliate or Guarantor. These
11246	Tylor Grand		credit limit cap. The basis of the challenge is: the principals of the referenced applications operate as one development company, Pinnacle Housing Group, LLC, and as such are related parties that should be subject to the \$2 million cap.	applications are still under review by the Department and until final recommendations for awards are solidified, the \$2 million test will not be finalized.
11248	Singing Oaks		The principals did not disclose that they are related parties and changed the names of the managing General Partners in each application to remove any reference to Pinnacle Housing Group, LLC.	<b>Resolution:</b> The Department has evaluated the challenge pursuant to the methodology outlined in the §49.5(b)of the 2011 QAP and and has determined that no action is required, at this time.
11258	Brook Village Apartments	A.C. Gonzalez, Assistant City Manager, City of Dallas	The challenge relates to points under §49.9(a)(5), Commitment of Development Funding by Governmental Instrumentality. The basis of the challenge as reflected in the challenge documentation is: the Dallas City Council voted not to support the project. The Challenger contends that the Applicant has requested funds from Capital Area Housing Finance Corporation and that the corporation's bylaws require the consent of the applicable Local Political Subdivision as evidenced by an executed Interlocal Agreement. The Challenger contends that the City of Dallas does not intend to execute such an Interlocal Agreement.	Analysis: Pursuant to §49.9(a)(5) of the 2011 QAP, up to 18 points may be awarded for the commitment of development funding by a Governmental Instrumentality. In accordance with this section of the QAP, if not already provided, at the time the executed (TDHCA) Commitment is required to be submitted, the Applicant must provide evidence of a commitment approval by the Governing Body of the Unit of General Local Government, or its designee or agent, for the Development Funding to the Department. Due to the many variables associated with the financing of tax credit developments, Applicants are allowed to substitute funding sources for this particular scoring item after an application is submitted to the Department, without the request of staff. The Applicant's response

refers to §49.9(a)(5)(ix) and states there is time to "continue working with the neighborhood, City Council,

and City staff to garner support for the application."

TDHCA	Development			
ID#	Name	Challenger	Nature and Basis of Challenge	Status

Staff has reviewed the documentation included in the challenge as well as the Applicant's response and has determined that the Applicant submitted the appropriate documentation at the time of application and because the QAP allows for a substitution, the Applicant has until the time of Commitment to provide an appropriate substitution of funds.

**Resolution:** The Department has evaluated the challenge pursuant to the methodology outlined in the §49.9(a)(5) of the 2011 QAP and has determined that no action is required, <u>at this time</u>.

TDHCA	Development			
ID#	Name	Challenger	Nature and Basis of Challenge	Status
11258	Brook Village	Kristian Teleki	The challenge relates to points under §49.9(a)(16),	This application has been withdrawn from consideration by
	Apartments		Development Location. The basis of the challenge is that	the applicant.
			points should not be awarded because the Development	
			does not meet the requirements of an urban core. The	
			zoning information provided does not show adjacent block	
			groups zoned to accommodate a mix of medium high density	
			residential and commercial uses. The Challenger submitted	
			census tract and aerial photographs as evidence that the	
			project is located in Census Tract 78.18, which is 100% 1,2,	
			and 3 story multifamily. The surrounding census tracts are	
			as follows: Census tract 78.19 is zoned commercial and	
			currently has one-story retail and parking lots, Census Tract	
			78.15 is primarily a middle school, and Census Tract 78.16 is	
			entirely 1, 2, and 3 story multifamily. The Downtown Dallas	
			360 Plan was submitted as evidence that high density areas	
			are considered developments with 10 or more stories and	
			100 or more units per acre. The Challenger asserts that the	

Development does not qualify for the points.



Gilbert M. Piette Executive Director and CEO

#### **Board of Directors**

John Longoria President

Eugenie A. Blaskovitz Vice President

George H. Rodriguez Secretary

Marvin Melson Treasurer

BJ Burns
Joan Cortinas
Perry Deckard
Gloria Flores
Carl Forinash
Diamantina Garcia
Nancy Hard
Adolph D. Jacobson
Lucy Martinez
Anthony Nanes
Rafael Torres
Ernestine Trujillo

# Housing and Community Services, Inc.

8610 North New Braunfels, Suite 500 San Antonio, Texas 78217-6397

Phone 210.821.4300

Fax 210.821.4303 • Toll Free 888.732.3394

Email: qilp@hcscorp.org

June 14, 2011

Robbye Meyer
Director of Multifamily Finance
Texas Department of Housing and Community Affairs
P.O. Box 13941
Austin, Texas 78711-3941

Re: Low Income Housing Tax Credit Applications:

11227 Dolphin's Landing Apartments 11115 Castle Manor Apartments

11045 Lexington Vista 11050 Palm Gardens

Clarification QAP – 49.9(a)(5)Commitment of Development Funding by Units of General Local Government Clarification of economic viability

Dear Ms. Meyer:

The purpose of this letter is to request clarification and justification for the points awarded to the above noted applications under 49.9(a)(5) and to inquire how these applications are economically viable without an award of Corpus Christi HOME funds. Region 10 of the 2011 Texas Qualified Allocation Plan incorporates the City of Corpus Christi where six of the project applications are located.

First and foremost, the City of Corpus Christi has not supported the above four referenced applications with any funds. On February 22, 2011 the City Council of Corpus Christi passed a resolution supporting tax credit application 11166, The Palms at Leopard (see Exhibit 1). Further emphasizing this project as a priority for the City, on April 26, 2011 the Corpus Christi City Council awarded all of its 2011 funding for housing (HOME funds) to tax credit application 11166, The Palms at Leopard as it meets multiple housing priorities for the City (see Exhibit 2), including but not limited to, building a new project in an area targeted for redevelopment, transferring residents from an obsolete property which in turn will be torn down, and transferring the project based

section 8 subsidy to the new location. Consequently, none of the above four referenced applications have local funding nor are they a priority for the City.

Second, none of the four referenced applications have obtained consent from the applicable Unit of General Local Government as evidenced by an executed Inter-local Agreement. The City of Corpus has not executed an Inter-local Agreement and does not intend to execute one that would allow another application to circumvent the 2011 top priority established by the Corpus Christi City Council at its meeting on February 22, 2011.

In addition, please verify the financial feasibility of applications 11227, 11045 and 11050 each of which included funding from the City of Corpus Christi as part of their financial feasibility. It appears that without funding from the City of Corpus Christi these applications are not financially feasible.

We respectfully request that you deduct the 18 points for the commitment of development funding by units of general local government as the local Governing Body (City of Corpus Christi) where the four referenced projects are located has not provided 2011 general local government support. If these points are deducted from these applications then tax credit application 11166 The Palms at Leopard, which the City of Corpus Christi has designated as its highest priority, would be the top application in Region 10 and would qualify for tax credit funding.

Your earliest consideration of this matter would be greatly appreciated.

Sincerely,

Gilbert M. Piette Executive Director

Attachments: Exhibits 1 and 2

## EXHIBIT 1

## City of Corpus Christi Council Resolution

#### RESOLUTION

# DECLARING THE CITY OF CORPUS CHRISTI'S SUPPORT OF THE DEVELOPMENT OF THE PALMS AT LEOPARD STREET

WHEREAS, The Palms at Leopard Street, Ltd. Has proposed a development for affordable rental housing on a tract of land on Palm Avenue between Lipan Street and Leopard Street named The Palms at Leopard Street in the City of Corpus Christi, Texas; and,

WHEREAS, The Palms at Leopard Street, Ltd. Intends to submit an application to the Texas Department of Housing and Community Affairs (TDHCA) for 2011 Housing Tax Credits funds; and,

WHEREAS, The Palms at Leopard Street is intended to serve as a replacement site for the units at the existing Northside Manor Apartments which is in dire need of demolition and relocation of families due to substandard living conditions and deterioration of the neighborhood; and,

WHEREAS, the development of The Palms at Leopard Street will bring much needed reinvestment to a major Urban Core area of the City marked by a medium and high density residential and commercial uses;

NOW, THEREFORE, BE IT RESOLVED BY THE CITY COUNCIL OF THE CITY OF CORPUS CHRISTI, TEXAS THAT:

**Section 1.** The City of Corpus Christi supports the development of The Palms at Leopard Street as its first priority application in the Region 10-Urban area designated by the State of Texas that includes the City.

DULY adopted at a regular meeting of the City Council of the City on the day of Jebruary, 2011.

ATTEST:

CITY OF CORPUS CHRISTI

By:

Armando Chapa City Secretary Rv

Joe Adame, Mayor

#### APPROVED AS TO LEGAL FORM:

FEBRUARY 17, 201.

Ву:

Carlos Valdez, City Attorney

Corpus Christi, Texas	
22nd day of Jebru	ary 2011
The above Resolution wa	s passed by the following vote:
Joe Adame	-Aye
Chris N. Adler	An
Larry R. Elizondo, Sr.	Ay_
Kevin Kieschnick	- Ay
Priscilla Leal	Aix
John E. Marez	Any
Nelda Martinez	- Aye
Mark Scott	Absent
Linda Strong	Anc

## **EXHIBIT 2**

# Excerpts from Corpus Christi City Council Meeting – 4/26/2011 Award of HOME Funds to The Palms at Leopard

#### **MINUTES**

CITY OF CORPUS CHRISTI, TEXAS Regular Council Meeting April 26, 2011 - 12:00 p.m.

PRESENT

Mayor Joe Adame Mayor Pro Tem Nelda Martinez

> Council Members: Chris Adler Larry Elizondo, Sr.\*\* Kevin Kieschnick John Marez Mark Scott Linda Strong\*

City Staff: Interim City Manager Margie C. Rose City Attorney Carlos Valdez City Secretary Armando Chapa

**ABSENT** 

Priscilla Leal

\*Arrived at 12:32 p.m. \*\*Arrived at 1:38 p.m.

Mayor Adame called the meeting to order in the Council Chambers of City Hall.

The invocation was delivered by Council Member Martinez and the Pledge of Allegiance to the United States flag was led by Council Member Marez.

City Secretary Chapa called the roll and verified that the necessary quorum of the Council and the required charter officers were present to conduct the meeting.

Mayor Adame called for approval of the minutes of the Workshop meeting of April 12, 2011 and the regular Council meeting of April 19, 2011. A motion was made and passed to approve the minutes as presented.

Mayor Adame called for consideration of the consent agenda (Items 2 - 18). There were no comments from the public. Council members requested that Items 4, 5, 7, 8, 12 and 15 be pulled for individual consideration. City Secretary Chapa polled the Council for their votes as follows:

#### 2. <u>MOTION NO. 2011-096</u>

Motion approving a supply agreement with Ferguson Enterprises, Corpus Christi, Texas for approximately 3,755 non-shear flexible couplings ranging in size from 3" to 10", in accordance with Bid Invitation No. BI-0030-11, based on low bid, for an estimated annual expenditure of \$76,069.52 of which \$19,017.38 is budgeted for FY10-11. The term of the contract is for twelve months with options to extend for up to two additional twelve-month periods, subject to the approval of the contractor and the City Manager, or designee. These items are purchased into the Warehouse Inventory and charged out to the Wastewater Department.

The foregoing motion was passed and approved with the following vote: Adame, Adler, Kieschnick, Marez, Martinez, and Scott, voting "Aye"; Elizondo, Leal, and Strong were absent.

Minutes - Regular Council Meeting April 26, 2011 - Page 11

owners were not informed by the City that there were problems with the property at 1414 Leopard and so the property owners concentrated their efforts to demolish the property at 1420 Leopard.

The following topics pertaining to this item were discussed: the date of the last inspection; the anticipated costs to restructure the property; whether the owner has received bids that include a structural analysis; the proposed use for the property; when the property owner would begin improvements to the property if an appeal is granted; concern with the deterioration of the property; and notification to the property owner for 1414 Leopard.

Mayor Adame called for comments from the audience. Abel Alonzo, 1701 Thames, stated that it is not easy to demolish someone's property however based on the presentation by staff the City has no choice but to deny the appeal.

Mr. Kieschnick made a motion to deny the appeal. The motion was seconded by Ms. Martinez. City Secretary Chapa polled the Council for their votes as follows:

#### 23. <u>MOTION NO. 2011-104</u>

Motion to deny an appeal by Mr. Manuel N. Cantu, Jr., of the Building Standards Board's decision to require demolition of a structure(s) located at Lot 4, Block 1, West End, commonly known as 1414 Leopard Street.

The foregoing motion was passed and approved with the following vote: Adame, Adler, Elizondo, Kieschnick, Marez, Martinez, Scott, and Strong, voting "Aye"; Leal was absent.

Mayor Adame opened discussion on Item 25 regarding the Downtown Street (Chaparral) project. Director of Engineering Services Pete Anaya introduced the presentation team including Raymond Gignac with Gignac & Associates and Carl Crull with HDR Engineering. Mr. Anaya explained that this is item is for the design of the project and allows the City to go out for bids on Chaparral Street. Mr. Anaya reported that the project would be bid two ways including a complete closure and a partial closure. Mr. Anaya also stated that the City is going to resubmit the U.S. Department Economic Development Administration (EDA) grant in the amount of \$3.7 million. Mr. Gignac referred to a powerpoint presentation including the proposed design for the crosswalks, intersections parking and travel lanes; sidewalk paving; an aerial view; a realistic view of intersection; example of catenary lighting; and the proposed schedule.

The following topics pertaining to this item were discussed: the EDA grant funding; status of the kiosks at the Bayfront Park; start of construction date; and landscaping.

Council Member Martinez requested a future agenda item on the kiosks at the Bayfront Park. There were no comments from the audience. City Secretary Chapa polled the Council for their votes as follows:

#### 25. <u>MOTION NO. 2011-103</u>

Motion authorizing the City Manager or designee to execute Amendment No. 2 to the Contract for Professional Services with Gignac Architects of Corpus Christi, Texas, in the amount of \$407,503, for a total re-stated fee of \$757,883 for the Downtown Street (Chaparral) project. (BOND ISSUE 2008)

The foregoing motion was passed and approved with the following vote: Adame, Adler, Elizondo, Kieschnick, Marez, Martinez, Scott, and Strong, voting "Aye"; Leal was absent.

Minutes - Regular Council Meeting April 26, 2011 - Page 12

Mayor Adame opened discussion on Item 24 regarding the adoption of the FY2011-2012 Consolidated Annual Action Plan. Director of Neighborhood Services Eddie Ortega reported that the City has received the further estimates from the U.S. Department of Housing and Urban Development with a reduction of 16 ½ % and highlighted the following changes: an additional reduction for CDBG- Program Administration in the amount of \$30,315 for a total funding level of \$401,309; a reduction of CDBG-Code Enforcement Program in the amount of \$25,000; a reduction of \$25,000 for the CDBG- Comprehensive Planning Assistance Program; funding of \$100,000 for the CDBG-Ethel Eyerly Senior Center by eliminating funding from the CDBG-Neighborhood Initiative Program & Model Block Revitalization Program in the amount of \$100,000 (working on the assumption that have available funding from previous years to support this year); reduction of \$25,000 for CDBG-Rehabilitation Services; funding for CDBG-Amistad Community Health Center in the amount of \$31,024; reduction from CDBG-Coastal Bend Alcohol & Drug Rehabilitation Center d/b/a Charlie's Place in the amount of \$31,024; and a reduction of \$5,766 to all of the agencies recommended for funding with the exception of CDBG-Boys and Girls Club which was reduced in the amount of \$5,756.

Mr. Ortega announced that the Emergency Shelter Grant (ESG) program received an additional \$56,424 and each ESG program received an additional \$5,936 with the exception of the ESG-Administrative Costs which received an additional \$2,811. Mr. Ortega announced that the HOME program received an additional \$4,174 and highlighted the following changes: HOME Administration/Technical Assistance receiving an additional \$7,745 for a total of \$156,662; HOME-Major Rehabilitation program receiving a total of \$764,965; HOME-Nueces County Community Action Agency receiving a total of \$300,000; and The Palms at Leopard will be recommended for funding in the amount of \$865,000. Mr. Ortega reported that after the last meeting, staff recommended funding Dolphin's Landing and The Palms at Leopard equally, however, after checking with the Texas Department of Housing and Community Affairs, it was determined that the City essentially needs to support one project so that the project can receive the 16 points for tax credits.

Mayor Adame called for comments from the audience. Abel Alonzo, 1701 Thames, stated that MHMR is extremely grateful for the funding that was provided. Eric Martinez, Association Coordinator for the World Changers Projects, thanked Mr. Ortega and Neighborhood Services employees Diana Garza and Tony Recio for their support of the World Changers Project and the CDBG-Neighborhood Initiative Program & Model Block Revitalization Project. Mr. Martinez asked the Council to continue to support the use of anticipated funds available for the Model Block Program. Therese Perez, Corpus Christi Hope House, expressed gratitude for the funding provided for the shelter. Michael Wynn, Atlantic Housing, spoke on behalf of Dolphin's Landing and thanked the Council for listening to concerns during the April 12th meeting. Council Member Martinez reiterated that staff was not supporting funding for Dolphin's Landing. Jaime Nodarse, Amistad Community Health Center, thanked the Council for their reconsideration for funding CDBG-Amistad Community Health Center. Mark Lechner, Lexington Vista and Palm Gardens, stated that it was hard to argue with staff's recommendation for their support to one HOME project to receive tax credits. Mr. Lechner provided information on both proposed projects and requested that Council consider a mechanism to transfer HOME funds to the project that gets awarded by TDHCA. Jose Mascorro, Housing and Community Services, spoke regarding The Palms at Leopard Project and thanked staff for their hard work on this project and the importance of the City supporting the project 100% to ensure tax funding does come to the City of Corpus Christi.

Mr. Scott made a motion to amend the Consolidated Annual Action Plan to include changes as recommended by staff in today's handout. The motion was seconded by Mr. Elizondo.

Minutes - Regular Council Meeting April 26, 2011 - Page 13

The foregoing motion was passed and approved with the following vote: Adame, Adler, Elizondo, Kieschnick, Marez, Martinez, Scott, and Strong, voting "Aye"; Leal was absent.

City Secretary Chapa polled the Council for their votes as follows:

#### 24. RESOLUTION NO. 029047

Resolution adopting the Fiscal Year 2011-12 Consolidated Annual Action Plan ("CAAP") which includes the Community Development Block Grant (CDBG), Emergency Shelter Grant (ESG), and Home Programs (HOME); authorizing the City Manager or designee to submit the Fiscal Year 2011-12 CAAP to the U. S. Department of Housing and Urban Development ("HUD"); and authorizing the City Manager or designee to execute all necessary documents to make changes in the Fiscal Year 2011-12 CAAP if required by HUD.

The foregoing resolution was passed and approved as amended with the following vote: Adame, Adler, Elizondo, Kieschnick, Marez, Martinez, Scott, and Strong, voting "Aye"; Leal was absent.

\*\*\*\*\*

Mayor Adame returned to discussion on Item 8 regarding the acceptance of an anonymous donation for the decorative lighting of the Harbor Bridge project. City Secretary Chapa polled the Council for their votes as follows:

#### 8.a. RESOLUTION NO. 029036

Resolution authorizing the City Manager or designee to accept an anonymous donation in the amount of \$300,000 for support of the decorative lighting of the Harbor Bridge project.

The foregoing resolution was passed and approved with the following vote: Adame, Adler, Elizondo, Marez, Martinez, Scott, and Strong, voting "Aye"; Kieschnick voting "No"; Leal was absent.

#### 8.b. ORDINANCE NO. 029037

Ordinance appropriating \$300,000 from an anonymous donation into the No. 1020 General Fund for support of the decorative lighting of the Harbor Bridge project; changing the FY 2010-2011 Operating Budget adopted by Ordinance No. 028683 to increase revenues and appropriations by \$300,000 each.

An emergency was declared, and the foregoing ordinance was passed and approved with the following vote: Adame, Adler, Elizondo, Marez, Martinez, Scott, and Strong, voting "Aye"; Kieschnick voting "No"; Leal was absent.

Mayor Adame opened discussion on Item 12 regarding the Memorial Coliseum Demolition Project. Director of Engineering Services Pete Anaya provided a project budget showing the construction liquidated damages in the amount of \$70,000 and the \$28,000 for Amendment No. 1 to the contract with R.H. Shackelford, Inc. In response to Council Member Scott, the net savings on the project is approximately \$42,000. City Secretary Chapa polled the Council for their votes as follows:

Ms. Raquel Morales Texas Department of Housing and Community Affairs 221 East 11<sup>th</sup> Street Austin, TX 7870-2410

RE: Lexington Vista #11045 Challenge

Dear Raquel,

We represent Downing Place, LP, the Applicant for Lexington Vista, TDHCA application #11045. This letter is in response to a challenge submitted by Housing and Community Services, Inc. with respect to our Application located in Corpus Christi, Texas. Below are our responses to the item being challenged.

- 1. The first item relates to Housing and Community Services, Inc. assertion that Lexington Vista points awarded related 49.9(a)(5) needs justification since the City of Corpus Christi isn't in support of the project and The Palms at Leopard received priority for HOME funds on April 26<sup>th</sup>, 2011 by the City of Corpus Christi City Council. Per the QAP under 49.9(a)(5)(iii), "an applicant may substitute any source in response to an Administrative Deficiency Notice or after the application has been submitted to the department." If the applicant doesn't receive HOME funds from the City of Corpus Christi, the applicant will request Capital Area Housing Finance Corporation to replace the finance commitment at that time.
- 2. Secondly, the Housing and Community Services, Inc. argues Lexington Vista has not obtained consent from the applicable Unit of General Local Government as evidenced by an executed Inter-Local Agreement. Per the QAP under 49.9 (a)(5)(ix),"at the time the executed Commitment is required to be submitted, the Applicant or Development Owner must provide evidence of a commitment approved by the Governing Body of the Unit of General Local Government or its designee or agent, for the Development Funding to the Department." The applicant has already been in correspondence with the City of Corpus Christi to have an interlocal agreement to be executed in the month of July.
- 3. Lastly, Housing and Community Services, Inc. are simply wrong about City of Corpus Christi not supporting the project. The applicant has met with the City multiple times as

a result; the City of Corpus Christi Mayor and Councilmember are in support of project. Please see support letters in Exhibit "A."

We appreciate Housing and Community Services, Inc. comments and concerns regarding our Application, but believe that they have already been appropriately addressed with the Department at this time.

Please do not hesitate to contact me at 502-639-8032 or email at mlechner1@bellsouth.net.

Sincerely

Mark Lechner

Manager





April 15, 2011

Senator Juan "Chuy" Hinojosa TX Senate District 20 P.O. Box 12068 Austin, TX 78711

RE: Local Support for Lexington Vista

**OFFICE OF THE MAYOR** 

Joe Adame

PO Box 9277 Corpus Christi Texas 78469-9277 Phone 361-826-3100 Fax 361-826-3103

www.cctexas.com

Dear Senator Hinojosa,

Please let this letter serve as a letter of support for the proposed Lexington Vista Apartment development.

Our offices and constituency have met with the development team and feel they will fill the need for quality and safe affordable housing for our senior residents of Corpus Christi and surrounding communities.

If you have any questions, please feel free to contact me at 361.826.3100 or via email at joea@cctexas.com

Sincerely,

Joe Adame Mayor

JA/kd





Texas Department of Housing and Community Affairs 221 East 11<sup>th</sup> Street Austin, TX 7870-2410 RE: Lexington Vista Development

May 25, 2011

#### CITY COUNCIL

Larry Elizondo, Sr. COUNCIL MEMBER DISTRICT 5

lrefizondosr@hotmail.com

7230 Yaupon Drive Corpus Christi Texas 78414 Phone 361-826-3105 www.cctexas.com Dear TDHCA Directors and Staff,

TDHCA Board Members,

This letter is written to demonstrate the full support of the proposed Lexington Vista Senior Development project by MBL Derby City Development, LLC to be located in Corpus Christi. The City of Corpus Christi, along with Brighton Village Neighborhood Association is excited and anxiously awaiting for the project to be funded by TDHCA.

City of Corpus Christi additionally requests the project to receive a forward commitment for tax credits if the project doesn't receive a 2011 allocation. The City of Corpus Christi is in need of senior affordable housing. The City of Corpus Christi hasn't received a new senior affordable housing for over 10 years. The proposed site is ideal, centrally located near Kindred Hospital and Christus Spohn Memorial Hospital, local library and commercial strip centers.

The City of Corpus Christi thanks the Texas Department of Housing and Community Affairs for its efforts to provide housing for seniors in Corpus Christi. We certainly are optimistic that Lexington Vista be approved by your full Board of Directors and staff.

Please do not hesitate to contact me or my office if you need additional information.

Sincerely,

Larry Elizondo, Sr.

City Councilman District 5

Land. Elijah dr.

City of Corpus Christi



June 27, 2011

Ms. Raquel Morales
Texas Department of Housing and Community Affairs
221 East 11<sup>th</sup> Street
Austin, TX 7870-2410

RE: Palm Gardens #11050 Challenge

Dear Raquel,

We represent Sandra Place, LP, the Applicant for Palm Gardens, TDHCA application #11050. This letter is in response to a challenge submitted by Housing and Community Services, Inc. with respect to our Application located in Corpus Christi, Texas. Below are our responses to the item being challenged.

- 1. The first item relates to Housing and Community Services, Inc. assertion that Palm Gardens points awarded related 49.9(a)(5) needs justification since the City of Corpus Christi isn't in support of the project and The Palms at Leopard received priority for HOME funds on April 26<sup>th</sup>, 2011 by the City of Corpus Christi City Council. Per the QAP under 49.9(a)(5)(iii), "an applicant may substitute any source in response to an Administrative Deficiency Notice or after the application has been submitted to the department." If the applicant doesn't receive HOME funds from the City of Corpus Christi, the applicant will request Capital Area Housing Finance Corporation to replace the finance commitment at that time.
- 2. Lastly. Housing and Community Services, Inc. are simply wrong about City of Corpus Christi not supporting project. The applicant has met with the City multiple times as a result; the City of Corpus Christi Mayor is in support of project. Please see support letter in Exhibit "A."

We appreciate Housing and Community Services, Inc. comments and concerns regarding our Application, but believe that they have already been appropriately addressed with the Department at this time.

Please do not hesitate to contact me at 502-639-8032 or email at mlechner1@bellsouth.net.

Sincerely

Mark Lechner Manager

Jehn .



April 15, 2011

Senator Juan "Chuy" Hinojosa TX Senate District 20 P.O. Box 12068 Austin, TX 78711

RE: Local Support for Palm Gardens

OFFICE OF THE MAYOR

Joe Adame

PO Box 9277 Corpus Christi Texas 78469-9277 Phone 361-826-3100 Fax 361-826-3103

www.cctexas.com

Dear Senator Hinojosa,

Please let this letter serve as a letter of support for the proposed Palm Gardens Apartment development.

Our offices and constituency have met with the development team and feel they will fill the need for quality and safe affordable housing for our senior residents of Corpus Christi and surrounding communities.

If you have any questions, please feel free to contact me at 361.826.3100 or via email at joea@cctexas.com

Sincerely,

Joe Adame Mayor

JA/kd



100 Congress, Suite 300 Austin, TX 78701 Telephone: 512-305-4700 Fax: 512-305-4800 www.lockelord.com

### Locke Lord Bissell & Liddell

Attorneys & Counselors

Cynthia L. Bast Direct Telephone: 512-305-4707 Direct Fax: 512-391-4707 cbast@lockelord.com

June 14, 2011

#### **VIA HAND DELIVERY**

Ms. Raquel Morales Texas Department of Housing and Community Affairs 221 East 11th Street Austin, Texas 78701-2410

Re: Sweetwater Bend, TDHCA No. 11051 (the "Application")

Dear Raquel:

We represent the housing tax credit applicant for Tidwell Lakes Ranch, TDHCA No. 11087 in Urban Region 6 (the "Client"). Contact information for the Client is as follows:

W. Barry Kahn 5325 Katy Freeway Suite One Houston, Texas 77007-2257 (713) 871-1916 fax bkahn@hettig-kahn.com

On behalf of the Client, and in accordance with Section 49.10(e) of the Qualified Allocation Plan, we present the following questions or concerns about the Application referenced above. Capitalized terms used but not defined in this letter will have the meanings given them in the Qualified Allocation Plan.

(1) The first question is with regard to the request for points under 49.9(a)(8), **The Cost of the Development by Square Foot**. The total direct construction costs listed in the Application are \$7,304,360 and the rentable square footage is 80,476, for costs per square foot of \$90.76. The QAP only allows \$87 per square foot for a family development in a First Tier County. Thus the request for points fails under this section.

We recognize that if a building has four or more stories with interior corridors that are enclosed, heated and/or cooled and otherwise finished, the interior corridor space can be included for purposes of this calculation. However, in Volume 1 Tab 2, the Applicant did not identify any such interior corridor space. Moreover, in Volume 1, Tab 8 and Volume 3, Tab 1, the Applicant identified the maximum number of stories as 3. This is consistent with the elevation drawings, which show the buildings to either be two or three story buildings. While there is an indication there may be some sort of ground floor

elevation, it is not clear as to how high, if any, the buildings are elevated and whether such amount equates to the height of a story. The narrative does not describe the buildings as being elevated. Two of the buildings only have two floors and thus would not qualify as four story buildings under any circumstance. Further if the remaining two buildings were elevated buildings, guard rails (like on the upper floors) would be needed at the first floor stairs and patios. And stairs would be needed on the side entry door shown on the side elevation. Otherwise this apparent maintenance room would be left hanging.

Further, based on the drawings, the corridors are open on the remaining two 3 floor buildings. This is proven on the plan elevations which show no building entry doors (see crosshatching on patio doors and doors shown on side elevation drawings), no windows for upper floor corridor ventilation, stairs that are shown to be visible, open and unprotected, and no enclosure with door for access below the first floor. Thus the exception for four story buildings with enclosed corridors is not met (see Exhibit "A").

It appears that the error made by this Applicant was including the common area in the square footage for the calculation. If the common area identified on Volume 1, Tab 2 is included, the cost per square foot is less than \$87. However, common area is not considered "Net Rentable Area" for purposes of this scoring item. **The ten points should be disallowed.** 

(2) The next question with regard to points is under 49.9(a)(13)(D), Community Revitalization. This section awards points for a Development located in an area identified in a published and adopted Community Revitalization Plan. A Community Revitalization Plan is defined as a document that targets specific geographic areas for revitalization and residential development.

The Applicant included the 3-Year Consolidated Plan for the entire City of Galveston for the CDBG and HOME programs in its application (the "Plan"). It is questionable whether the Plan constitutes a Community Revitalization Plan under the definition of the QAP. The Plan is mandated by HUD as part of the City's receipt of CDBG and HOME funds. It is not a document that is intended to target specific geographic areas for revitalization. The applicant tried to equate the disaster recovery efforts outlined in the Plan to revitalization, by making handwritten notations throughout the Plan. Disaster recovery and revitalization are two different things. Moreover, the word "revitalization" is only used in the Plan with reference to non-housing community development activities (see pages 20, 134, and 146) and public housing (see pages 90 and 140).

If the Plan could be deemed to target specific geographic areas, those would be the "CDBG Target Areas" described in the Plan. On page 22 of the Plan, it states the mission of the housing department is to "take the city, especially the CDBG Target Areas and low- to moderate-income residents, beyond pre-lke conditions. A CDBG Target Area is described as having 51% or more low- and moderate-income residents. Sweetwater Bend is located in census tract 48167726000 which is deemed an upper income tract with a median income of \$98,444 (see Exhibit "B") which is 151% of the MSA/MD Median Family Income. This is not a CDBG Target Area, and new

development in an upper income neighborhood by its nature is not part of a community revitalization plan.

For all these reasons, we believe the Consolidated Plan delivered to HUD is not a Community Revitalization Plan. But even if it is, the Plan identifies CDBG Target Areas to be benefitted, and Sweetwater Bend is not located in a CDBG Target Area. **The three points should be disallowed.** 

- (3) The referenced application appears to be an Ineligible Application under 49.4(b)(11) as more than 50% of the Developer Fee will have to be deferred. On Applicant's sources and uses and on the syndicator's listing of financing sources, both attached hereto as Exhibit "C", it is noted that part of the permanent financing is a one year loan from Strategic Housing Finance Corporation. Funding that otherwise would be used for Developer Fee will need to be used to repay this one-year loan in the amount of \$627,905. Thus the deferred developer fee will be increased from \$108,847 to \$736,752 (see Exhibit "C1"). With a total Developer Fee of \$1,270,000, the revised deferred amount would exceed 50% of the Developer Fee and would thus would make the Application ineligible.
- (4) The Applicant did not include a required financing narrative, as required for Volume 1, Tab 4, Part B. The Applicant included a syndicator letter, which has a section describing anticipated debt sources and uses, and copies of the commitment letters for those sources, but these items do not constitute a financing narrative.

Moreover, the Applicant did not include the debt service of the second mortgage in the 30 year proforma on Volume 1, Tab 2. The commitment for the loan from Strategic Site Partners calls for an 18 year term with a 30 year amortization. This implies that the loan will be repaid in regular installments over 18 years, with a final balloon payment to cover the remainder of the principal. If this additional debt service is added to Volume 1, Tab 2, the DSC in Year 1 is reduced to 1.148, below the Department minimum requirement (see Exhibit "D"), further **disqualifying** the application.

Please note this is a nonconforming third party loan providing 18 year financing at AFR with a 30 year amortization as a second mortgage. If this below market loan does not occur and it would have to be replaced in the open market, the interest rate would be higher, and the DSC will be further reduced.

If the Applicant tries to cure item 3 above by reducing deferred Developer Fee by increasing the debt, then item 4 is more of a problem with an even lower debt service coverage. Vice versa, if the Applicant tries to cure item 4 by decreasing the debt, then the deferred Developer Fee in item 3 would be even higher, and it is already beyond 50%.

Ms. Raquel Morales June 14, 2011 Page 4

In summary, we trust the Department will reduce the points on the referenced Application for the flaws identified in paragraphs (1) and (2) above and, more importantly, terminate the Application for failure to meet threshold requirements if appropriate because of the flaws described in paragraphs (3) and (4) above.

Cyrillia & Bast

Cynthia L. Bast

cc: Robbye Meyer


W. Barry Kahn

Exhibit A -- Building elevations and construction Exhibit B -- Census tract and Consolidated Plan

Exhibit C -- Sources and uses
Exhibit C1 -- Deferred developer fee

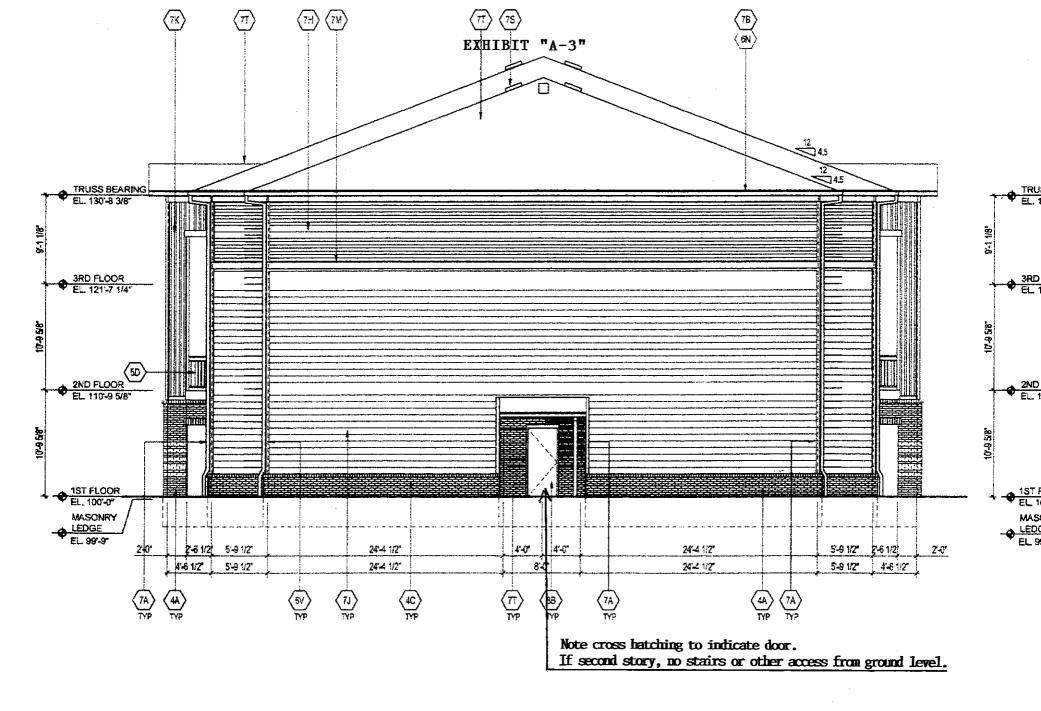
Exhibit D -- Debt service

# EXHIBIT "A"











Volume 3. PART B. SPECIFICATIO	
SITE ATTRIBUTES (mark with a "x")	***
Total Acquisition Acreage: 9.24 Development St.	ite Acreage: 9.24 # Units per Acre: 8.225
Single Site Contiguous Multiple Sites (#	Scattered Sites (# Sites )*
* Note: If Scattered Site, submit evidence of scattered site pursuant to	ASPM behind this tab.
DEVELOPMENT ATTRIBUTES Selections must be consistent with su	bmitted architectural plans
# of Residential Buildings: 4 Maximum # of Floors:	3 # of Non-Residential Buildings: 1
Configuration:	
Duplex Fourplex Townhome	Transitional (per §42(i)(3)(B))
X >4 units per building Scattered Site Single fami	ily construction SRO (per §42(i)(3)(B))
X Fire Sprinkler in all residential areas #	of Passenger Elevators: Wt. Capacity:
EXTERIOR Selections must be consistent with submitted architectural p	olans
Subfloor	Walls
X Wood	% Plywood/Hardboard
X Concrete Slab	% Vinyl or Aluminum Siding
Other	5 % Masonry Veneer
	95 % Fiber Cement Siding
	% Stucco
	% Other (Describe)
Parking	Roofs
#Shed or Flat Roof Carport Spaces	Built-Up Tar and Gravel
#Detached Garage Spaces	X Comp. Shingle
#Attached Garage Spaces	Comp. Roll
#Uncovered Spaces	Elastomeric
167 #Parking Garage Spaces	Wood Shake
	Other (Describe)
INTERIOR Selections must be consistent with submitted architectural p.	lans
Flooring	Air System
60 % Carpet	Forced Air
40 % Resilient Covering	Furnace
% Ceramic Tile	Hot Water
% Light Concrete	X Warm and Cooled Air
% Other ( <u>Describe)</u>	X Heat Pump, packaged
	Wall Units
	Other (Describe)
Walls	Other
X Drywall	Washer and Dryers onsite (#
Plaster	Fireplace included in all Units
X 8 Foot Ceilings	Fireplace onsite (# )
[]	Other (Describe)

	Volume 1, Tab 8	
L		
	PART A. RELEVANT DEVELOPMENT INFORMATION	ON FORM

### This form, Parts 1 and 2 must be completed by the Applicant in its entirety.

The information will be utilized by the Department to notify officials required under §49.17(a) of the QAP. Note: The Department is not responsible for notifying Applicants if information contained herein is inaccurate. It is the Applicants' sole responsibility to ensure all information contained in this form is accurate and that any errors identified are corrected and proper re-notifications are made.

NOTE: IF A PRE-APPLICATION WAS SUBMITTED, AND THERE HAS BEEN A CHANGE FROM PRE-APPLICATION TO APPLICATION THAT RESULTED IN A TOTAL UNIT INCREASE OF GREATER THAN 10% AND INCREASE OF GREATER THAN 10% FOR ANY GIVEN LEVEL OF AMGI, OR A CHANGE IN POPULATION SERVED (FAMILY, ELDERLY OR INTERGENERATIONAL) THE APPLICANT MUST RE-NOTIFY AS REQUIRED BY \$49.8(9)(A).

Development Name:	Sweetwater Bend	WW-2-1	<u> </u>	Deve	lopment City:	Galveston	
Building/Unit Configu	ration (place "x" by appropriate	e boxes:					
Duplex X >4 units per	r building	Scattered Site Development		Townhome Single family construction		Transitional (per §42(i)(3)(B))  SRO (per §42(i)(3)(B))	
Maximum # Floors:	3	# Res. Buildings:	4	# Non-Res. Buildings:	1	=	
Elevator Served:	No	Total Site Acreage:	9.24	# Units per Acre:	8.2	]	
Total Units:	76	Total Market Rate Units:	0	Total LI Units:	76	_	
Tenant Supportive Ser	rvices:						_
; <u> </u>	center, as evidenced by ment w/local school district	GED preparation classes		organized team sports or you	th programs	X annual income tax preparation services	
weekday after s	school program	English as a second language cl	asses	scholastic tutoring		monthly transport to community/social events	;
daily transporta	ntion .	X quarterly financial planning cou	ırses X	notary public during regular	business hours	X monthly on-site social events	
counseling serv	rices (supportive housing only)	X annual health fair	X	weekly exercise classes		caseworker services for seniors & disabled (must be specific & pre-approved- please specify which services will be provided below)	h
food pantry/con (supportive hou	nmon household items using only)	X quarterly health & nutrition cou	rses	monthly arts & crafts		home chore services for seniors & disabled	
needy families						omes or the homes of relatives; ends the dependence llock pregnancies; and encourages the formation a	
Other	caseworker services	lescribe OR specify which for seniors & disabled will provided:					
Complete all rent info	rmation as applicable to this A	Application:					
Average Rent for a 1	bedroom LI Unit:	\$ 476.00 Average	Rent for a 1 bed	room MR ur \$			
Average Rent for a 2	bedroom LI Unit:	\$ 563.00 Average	Rent for a 2 bed	room MR ur \$			
Average Rent for a 3	bedroom LI Unit:	\$ 613.00 Average	Rent for a 3 bed	room MR ur \$	-		
Average Rent for a 4	bedroom LI Unit:	\$ Average	Rent for a 4 bed	room MR ur \$			

### Volume 1, Tab-2, ACTIVITY OVERVIEW

## Part F. Building/Unit Type Configuration (Required for All Rental Developments)

Unit types should be entered from smallest to largest based on "# of Bedrooms" and "Sq. Ft. Per Unit." "Unit Label" should correspond to the unit label or name used on the unit floor plan. "Building Label" should conform to the building label or name on the building floor plan. The total number of units per unit type and totals for "Total # of Units" and "Total Sq Ft. for Unit Type" should match the rent schedule and site plan. If additional building types are needed, they are available by unhiding the columns between O and Z in Excel.

			Sweetwater						Galveston							
								Building C	onfiguration					Total		
				Building Label	Type 1	Tpye 2	Type 3							Build	ings	ł
				Number of Buildings	1	1	2					<u> </u>			4	l
	Uni	Туре						N	umber of Units	Per Build	ing			Total		Total Sq Ft
	of Bedrooms	# of Baths	Sq. Ft. Per Unit		<u> </u>						<del></del>			Un		Unit Type
1 BR	11	1	839		11			-							11	9,:
BR UFAS	1	1	839		1 1									<u> </u>	1	
2 BR-1	2 ·	2	1060		12	12	7								38	40,
BR UFAS	2	2	1060				1								2	2,
3 BR	3	2	1167			7	8								23	26,
BR UFAS	3	2	1167			1									1	1,
					<u> </u>										-	
					2										- 1	
					3										-	
			·			1									-	
															+	
															-	·
	•														-	
					d .								1		-	
					X.										-	
															-	
					3		1								-	
	·····	i			age.											
									·						-	
						1									-	
					<b>3</b>			- "							-	
			<u> </u>		8										- 1	
		1		Totals	24	20	32				_	_	1 .		76	80,
				L	<u></u>				<b>,</b>			Net Ren	table Square	e Footage from Rent Sc.		80,
				high-rise buildings) ee QAP §49.9(a)(8)])	3,872										2009	3

# EXHIBIT "B"

## EXHIBIT "B"



## **Geocoding System**

MSA Code: <u>26420</u>	State Code: 48	County Code: <u>167</u>	Tract Code: 7260.00

### Census Income Information

Tract Income Level	Upper	filconie 76	<sup>2</sup> 151.22
2004 MSA/MD/statewide non-MSA/MD Median Family income	\$51,431	2000 Tract Median Family Income	\$77,773
2010 HUD Estimated MSA/MD/non- MSA/MD Median Family Income	\$65,100	2010 Estimated Tract Median Family Income	\$98,444
% below Poverty Line	3.97	2000 Tract Median Household Income	\$67,386

CENSUS DATA | INCOME DATA | POPULATION DATA | HOUSING DATA

Last update: 08/04/2010 07:30 AM

Maintained by the FFIEC. For suggestions regarding this site, Contact Us.

## REIEC REDERALE IN AN CIA LA INSTITUTUOUS EXAMINATION COUNCIL.

**GET STREET MAP** 

Help on Data

Back to Geocode

Search Co

Contact Us Privacy Policy

Disclaimer

FFIEC Main

Geocoding System

MSA Code: 26420

State Code: 48

County Code: <u>167</u>

Tract Code: 7260.00

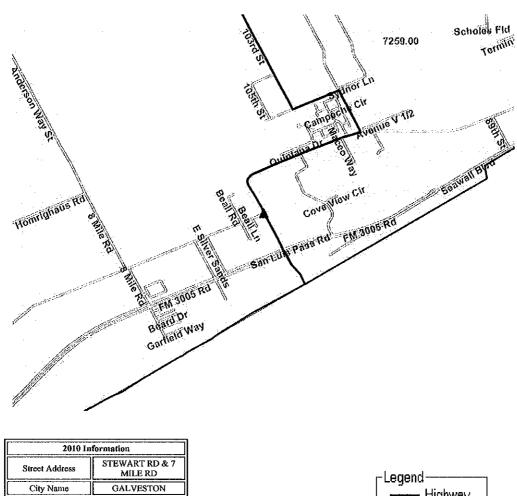
**Summary Census Demographic Information** 

Tract income Level	Upper	Tract Population	1690
Underserved or Distressed Tract	No	Tract Minority %	15.98
2010 HUD Estimated MSA/MD/non-MSA/MD Median Family Income	\$65,100	Minority Population	270
2010 Est. Tract Median Family Income	\$98,444	Owner-Occupied Units	554
2000 Tract Median Family Income	\$77,773	1- to 4-Family Units	905
Tract Median Family Income %	151.22		

CENSUS DATA | INCOME DATA | POPULATION DATA | HOUSING DATA

Last update: 08/04/2010 07:30 AM

Maintained by the FFIEC. For suggestions regarding this site, Contect Us.



2010 In	formation			
Street Address	STEWART RD & 7 MILE RD			
City Name	GALVESTON			
State Abbr	TX			
Zip Code	77554			
MSA/MD Code	26420			
State Code	48			
County Code	167			
Tract Code	7260.00			

## CITY OF GALVESTON, TEXAS



## 3 Year Strategic Plan

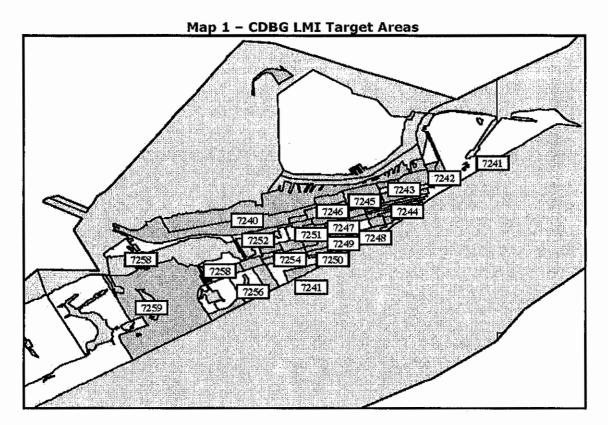
This document includes Narrative Responses to specific questions that grantees of the Community Development Block Grant, HOME Investment Partnership, Housing Opportunities for People with AIDS and Emergency Shelter Grants Programs must respond to in order to be compliant with the Consolidated Planning Regulations.

## **GENERAL**

## **Executive Summary**

The Executive Summary is required. Include the objectives and outcomes identified in the plan and an evaluation of past performance.

The City of Galveston, Texas receives funding from the U. S. Department of Housing and Urban Development (HUD) for improving the City's housing, services and community development, particularly for the low- to moderate-income residents. HUD requires the City to complete a multi-year plan outlining the needs and how the City plans to address the needs with HUD funds. The City has developed a 3-Year Plan to begin June 1, 2010 and continue through May 31, 2013. The mission of the City during the next three years is to take the city, especially the CDBG Target Areas and low- to moderate-income residents, beyond pre-Ike conditions. It is to complete the recovery from Hurricane Ike but to then move the city forward to be a more livable environment than it was before the devastation of Ike. Low- to moderateincome households are defined as those with a household income of 80% or less of the area's median income. For HUD-funded services to individuals or households, the beneficiary (ies) must live in Galveston and be of low- or moderate-income. For HUD-funded neighborhood or area-wide improvements, the area served must be a CDBG Target Area, having 51% or more low- to moderate-income households. The following map below shows the location of the CDBG Low-Moderate Income (LMI) Target Areas.



### **Priorities and Objectives**

To accomplish this mission, the City's Grants and Housing Department has prioritized the needs and developed a number of objectives to address the needs and implement rehabilitation, reconstruction and improvements to reclaim the Island and prevent the level of destruction caused by Ike from occurring again. Eligible HUD Projects and Assigned Priorities for Funding table (on the following pages) show the HUD-eligible projects and the City's rating of High (H), Medium (M) or Low (L) for funding improvements. The priority ratings are based on a number of factors, including:

- Availability of funding
- Quantitative, documented measures of need
- Concurrence with the existing Comprehensive Plan, Galveston Housing Authority's plans and the Long Term Recovery Plan
- Input from other public and nonprofit agencies
- Results of public comments at public hearings and other public forums
- Results of the resident survey

The City of Galveston's major housing and community development objectives to meet the High and Medium priorities include the following:

- Conserving and improving the housing stock;
- · Expanding housing development and housing opportunities;
- Providing mechanisms to assist low- and moderate-income renters in buying their first home;
- Providing economic development and anti-poverty assistance;
- Providing essential infrastructure improvements;
- Providing public facility improvements;
- Enhancing the neighborhoods through code enforcement efforts;

regulatory compliance in accordance with HUD Regulations. Staff has the responsibility to ensure that each subrecipient or City department is adhering to their approved scope of service, budget and schedule of service. Each subrecipient or City department must also abide by the regulatory guidelines set forth by HUD in providing benefits to low-moderate income persons and/or eliminating a slum or blighted condition and/or addressing an urgent need that meets HUD's definition and approval. The monitoring process is an on-going process of planning, funding, implementation, communication and follow-up.

#### **Lead-Based Paint**

No post-Ike data are available by housing type and age of housing, therefore 2000 Census data are used for the table below.

Table 2 – Estimated Number of Galveston Houses with LBP and LBP Hazards (Prior to Hurricane Ike)

Flouring	Built /7			0)-1777	Built /4	6-159	Built 45	& earlier
V 2	1	LBB Nazard	LER	LEP Hazare	Liste.	Hazard	LBP	LGP Hazard
Single Family	56	56	562	315	1,591	314	4,910	688
Multi- Family	217	110	558	558	460	132	1,840	1,034

\*Note: Pre-1940 units with LBP and LBP hazards were estimated based on assuming 100% contain LBP and applying the same Hazard/Paint ratio to pre-1940 from the Westat's report and sample data entitled National Survey of Lead and Allergens in Housing.

Based on the table above, prior to Hurricane Ike there are approximately 10,194 occupied units with lead-based paint and 3,208 with lead-based paint hazards, defined as deteriorated paint. It is estimated that of these units, 1,727 units were substantially or totally destroyed by Hurricane Ike. Virtually all were built before 1978, with at least half having lead-based paint and 10% having lead-based paint hazards. This brings the estimate housing post-Ike with lead-based paint to 9,330 and those with lead-based paint hazards to 3,035.

The Grants & Housing Department addresses LBP hazards on rehabilitation jobs that they undertake. A risk assessment is conducted on each project, and all LBP hazards are addressed in accordance with HUD's LBP Guidelines. After the rehabilitation work is completed, a clearance exam is performed to ensure the unit has been cleaned properly.

### **Housing Needs**

The condition and availability of housing are important to the livability and quality of life for community residents. The need for affordable sound housing is most critical for the extremely/very low- (<= 30% of area median), low- (31-50% of area median) and moderate-income (51-80% of area median) residents. Galveston has a much lower rate of homeownership than the rest of Texas, coupled with a higher rate of housing with one or more problems. In addition, Hurricane Ike left a large number of housing units uninhabitable or seriously damaged, with the older housing in poorer condition and in lower-income neighborhoods being the hardest hit.

# EXHIBIT "C"

## EXHIBIT "C"

## Volume 1, Tab 4. Funding Request

#### PART A. Summary of Sources and Uses of Funds

Describe all sources of funds and total uses of funds. Information must be consistent with the information provided throughout the Application (i.e. Financing Narrative, Commitment Letters and Development Cost Schedule). Where funds such as tax credits, loan guarantees, bonds are used, only the proceeds going into the development should be identified so that "sources" match "uses."

Development Name: Sweetwater Bend Development City: Galveston

Funding Description	Construction P	eriod	Permanent Period					Financing Participants		
		Interest Rate (%)	Lozn/Equity Amount	Interest Rate (%)	Amort	Term	Syndication Rate (S)			
<b>DEBT</b>		1800	Francisco de				AND THE PERSON			
Conventional Loan	\$6,640,345	5.00%	\$1,986,000	7.000%	30	15		Sterling Bank		
rivate Loan	\$250,000	AFR	\$250,000	AFR	30	18		Strategic Site Partners, LLC		
rivate Loan *	\$627,905	AFR	\$627,905			1		SHFC *		
Other (Please Describe)										
Other (Please Describe)	1						<del>    -  </del>			
Third Party Equity		V 100 100 100 100 100 100 100 100 100 10	e de la company		+825					
ITC Syndication Proceeds	\$9,061,318	225/ee- 0255/ee	\$9,061,318	er 145000000000000000000000000000000000000	4	COLUMN TO AND THE	\$0.76	First Sterling Financial, Inc.		
	-									
	<del> </del>			-						
Other (Please Describe)										
Grant	的 在被令的物的。				W. Carlot					
Other (Please Describe)							-			
Deferred Developer Fee		Harry II								
Deferred Developer Fee **	\$108,847		\$108,847					MBL DerbyCity Development, LLC **		
	<del>    </del>									
				1						
Other				7/107/X-						
Other lease Describe				2000 XX						
Other lease Describe lease Describe										
Other  Please Describe  Please Describe  Please Describe	762.2									
Other (Please Describe)  Please Describe Please Describe Please Describe Please Describe Please Describe TOTAL SOURCES OF FUNDS			\$ 12,034,070							

<sup>\*</sup> This is short-term financing and payment of such will result in developer fee being increased by said \$627,905.

<sup>\*\*</sup> Deferred Developer Fee needs to be modified to \$736,752.

## Exhibit "C1"

## Sweetwater Bend Revised Deferred Developer Fee Calculation

Total Development Costs	\$12,034,070
Less Equity	-\$9,061,318
Less Permanent Loan	-\$1,986,000
Less Private Second Mortgage	-\$250,000
Less Short term private loan	<u>-\$627,905</u>
Deferred developer fee per Applicant	\$108,847
Additional deferred developer fees needed to repay short term loan as no other development sources available	<u>\$627,905</u>
Recalculated Deferred Developer Fee	\$736,752
Total developer fees	\$1,270,000
Percentage recalculated deferred developer fee	58.01%

# EXHIBIT "D"

## Volume 1, Tab 2. ACTIVITY OVERVIEW

## Part E. 30 Year Rental Housing Operating Proforma

The pro forma should be based on the operating income and expense information for the base year (first year of stabilized occupancy using today's best estimates of rental income and expenses), and principal and interest debt service. The Department currently considers an annual growth rate of 2% for income and 3% for expenses to be reasonably conservative estimates. Written explanation for any deviations from these growth rates or for assumptions other than straight-line growth made during the proforma period should be attached to this exhibit. While the 30-year proforma projects 30 years of data, the Department's standard for financial feasibility is 15 years.

Development Name	: Sweetwater	Bend					City:	Galveston			
									i	}	
INCOME	LEASE-UP	YEAR 1	YEAR 2	YEAR 3	YEAR 4	YEAR 5	YEAR 10	YEAR 15	YEAR 20	YEAR 25	YEAR 30
POTENTIAL GROSS ANNUAL RENTAL INCOME	\$300,168	\$600,336	\$612,343	\$624,590	\$637,081	\$649,823	\$717,457	\$792,131	\$874,576	\$965,603	\$1,066,103
Secondary Income	3,180	6,360	6,487	6,617	6,749	6,884	7,601	8,392	9,265	10,230	11,294
POTENTIAL GROSS ANNUAL INCOME	\$303,348	\$606,696	\$618,830	\$631,207	\$643,831	\$656,707	\$725,058	\$800,522	\$883,842	\$975,832	\$1,077,398
Provision for Vacancy & Conection Loss	22,751	45,502	46,412	47,340	48,287	49,253	54,379	60,039	66,288	73,187	80,805
Rental Conessions		0									
EFFECTIVE GROSS ANNUAL INCOME	\$326,099	\$561,194	\$572,418	\$583,866	\$595,543	\$607,454	\$670,679	\$740,483	\$817,553	\$902,645	\$996,593
EXPENSES											
General & Administrative Expenses	\$12,008	\$ 24,016.00	\$24,736	\$25,479	\$26,243	\$27,030	\$31,335	\$36,326	\$42,112	\$48,820	\$56,595
Management Fee	11,19}	22,381	23,052	23,744	24,456	25,190	29,202	33,853	39,245	45,496	52,742
Payroll, Payroll Tax & Employee Benefits	38,000	76,000	78,280	80,628	83,047	85,539	99,163	114,957	133,266	154,492	179,099
Repairs & Maintenance	26,030	52,060	53,622	55,230	56,887	58,594	67,926	78,745	91,288	105,827	122,683
Electric & Gas Utilities	10,700	21,400	22,042	22,703	23,384	24,086	27,922	32,369	37,525	43,502	50,431
Water, Sewer & Trash Utilities	12,832	25,664	26,434	27,227	28,044	28,885	33,486	38,819	45,002	52,170	60,479
Annual Property Insurance Premiums	30,400	60,800	62,624	64,503	66,438	68,431	79,330	91,965	106,613	123,594	143,279
Property Tax	24,700	49,400	50,882	52,408	53,981	55,600	64,456	74,722	86,623	100,420	116,414
Reserve for Replacements	9,500	19,000	19,570	20,157	20,762	21,385	24,791	28,739	33,317	38,623	44,775
Other Expenses:	5.320	10,640	10,959	11,288	11,627	11,975	13,883	16,094	18,657	21,629	25,074
TOTAL ANNUAL EXPENSES	\$180,681	\$361,361	\$372,202	\$383,368	\$394,869	\$406,715	\$471,494	\$546,591	\$633,649	\$734,573	\$851,571
NET OPERATING INCOME	\$145,419	\$199,833	\$200,216	\$200,498	\$200,674	\$200,739	\$199,184	\$193,892	\$183,905	\$168,073	\$145,022
DEBT SERVICE											
	\$79,896	\$159,792	\$159,792	\$159,792	\$159,792	\$159,792	\$159,792	\$159,792	\$159,792	\$159,792	6160
Second Deed of Trust Annual Loan Payment											
Third Deed of Trust Annual Loan Payment			-			-					
Other Annual Required Payment:								***			
Other Annual Required Payment:											
NET CASH FLOW	\$65,523	\$40,041	\$40,424	\$40,706	\$40,882	\$40,947	\$39,392	\$34,100	\$24.113	\$8,281	(\$14,770)
Debt Courses	1.82	1.25	1.25	1.25	1.26	1.26	1.25	1.21	1.15	1.05	0.91
										r	1
	\$79,896	\$159,792	\$159,792	\$159,792	\$159,792	\$159,792	\$159,792	·	\$159,792	\$159,792	\$159,792
Second Deed of Trust Annual Loan Payment		14,219	14,219	14,219	14,219	14,219	14,219	14,219	14,219	14,219	14,219
Third Deed of Trust Annual Loan Payment	L										

\$26,487

1.152

\$26,663

1.153

\$26,728

1.154

\$25,173

1.145

\$19,881

1.114

\$9,894

(\$5,938)

0.966

(\$28,989)

0.833

\$65,523

\$25,822

1.148

\$26,205

1.151

Other Annual Required Payment:

NET CASH FLOW

Debt Coverage Ratio

<sup>\*</sup> Added 2nd Lien Debt Service per loan terms provided in the application

<sup>\*\*</sup> Revised Net Cash Flow based on addition of 2nd Lien Debt Service

<sup>\*\*\*</sup> Revised DSCR based on addition of 2nd lien Debt Service



## Strategic Site Partners, LLC

February 22, 2011

Audrey Martin TDHCA PO BOX 13941 Austin, TX 78701

RE: Private Funding Commitment, TDHCA APPLICATION (Sweetwater Bend Apartments)

Dear Ms. Martin:

Per the 2011 QAP please consider this to be a formal commitment of private funds to the above referenced application to be located in Galveston, TX. The commitment amount is \$250,000 or approximately 2 percent of the total development cost of the project contingent upon final allocation of tax credits.

Terms and Conditions:

<u>Financing will be an AFR interest rate at 18 year term and a 30 year amortization.</u> Anticipated closing will occur at closing of transaction with TDHCA.

Please note that I am not the Applicant, the Developer, Consultant, Related Party, or any individual acting on behalf of the proposed Application and that none of funds that I have committed were first provided to me by the applicant, the Developer, Consultant, Related party, or any individual or entity acting on behalf of the proposed Application.

Sincergly,

Michael Haas

Managing Department

## First Sterling Financial, Inc.



February 24, 2011

Mr. Mark Lechner 1900 Rolling Hills Trail Fisherville, KY 40023

Re:

Sweetwater Bend Apartments Galveston, Texas

Dear Mr. Lechner:

We at First Sterling Financial, Inc. ("First Sterling") are pleased to propose the following business terms set forth in this letter of intent (the "LOI") pursuant to which First Sterling will provide equity capital for the purchase of a limited partner interest in Stewart Crossing, L.P., a Texas limited partnership (the "Partnership"). First Sterling or an assignee (the "Investor Partner") will acquire a 99.98% limited partner interest, and Sterling Corporate Services, Inc. (the "Special Investor Partner"), will retain a 0.01% special limited partner interest in the Partnership. The basic business terms outlined herein will be incorporated into an amended and restated limited partnership agreement (the "Partnership Agreement").

## 1. Apartment Development Information and Parties Involved.

- (a) Sweetwater Bend Apartments (the "Apartment Development") will consist of the new construction of a 76 unit affordable multi-family housing development for family occupancy. The property will include four residential buildings and one clubhouse located at the northwest corner of the intersection of Stewart Road and 7 Mile Road in Galveston, Galveston County, Texas. All of the units will be occupied in compliance with the federal low-income housing tax credit requirements of Section 42 of the Internal Revenue Code.
- (b) The parties involved with the Apartment Development are as follows:
  - Partnership: Stewart Crossing, L.P., a Texas limited partnership.
  - (ii) General Partner: Stewart Crossing GP, LLC, a Texas limited liability company.
  - (iii) Developer: MBL Derby City Development, LLC
  - (iv) Guarantor: Mark Lechner, subject to First Sterling's review and approval of financial statements.

2. <u>Debt and Other Sources</u>. As a condition to First Sterling funding its equity capital contributions, the General Partner will deliver the loan commitments and/or financing sources described in (a)-(d) below. The terms of these loans are subject to First Sterling's consent and all loans will be made from the lender(s) to the Partnership.

(a) Construction Loan:

Loan Type:

Conventional

Lender:

To Be Determined

Amount:

\$6,640,345 (proposed)

Term:

24 months

Interest Rate:

Variable rate 5.0% (estimated)

Collateral:

First mortgage lien

Type:

Non-recourse

(b) Permanent First Mortgage Loan:

Loan Type:

Conventional

Lender:

To Be Determined

Proposed Amount: Term: \$1,986,000 30 years

Interest Rate:

7.0%, fixed (estimated)

Amortization:

30 years

Collateral:

First mortgage lien

Type:

Non-recourse

(c) Second Mortgage Loan:

Loan Type:

Conventional

Lender:

To Be Determined

Proposed Amount:

\$250,000 30 years

Term: Interest Rate:

3.940% fixed, deferred interest

Amortization:

None; principal due at maturity

Collateral:

Second mortgage lien

Type:

Non-recourse

(d) Third Mortgage Loan:

Loan Type:

5% political subdivision loan

Lender:

To Be Determined

Proposed Amount: Term: \$627,905

Y . . . Y

1 year

Interest Rate:

3.940% fixed, deferred interest None; principal due at maturity

Amortization: Collateral:

Third mortgage lien

Type:

Non-recourse

June 20, 2011

Ms. Raquel Morales
Texas Department of Housing and Community Affairs
221 East 11<sup>th</sup> Street
Austin, TX 7870-2410

RE: Sweetwater Bend #11051 Challenge

Dear Raquel,

I represent Stewart Crossing, LP, the Applicant for Sweetwater Bend, TDHCA application #11051. This letter is in response to a challenge submitted by Mr. Barry Kahn's with respect to our Application located in Galveston, Texas. Below are our responses to the items he has challenged:

1. The first item relates to cost per square foot. Mr. Kahn asserts that the Application is not eligible for points under Section 49.9(a)(8) "The Cost of the Development by Square Foot." This particular item is currently under review with TDHCA through the formal appeal process and is outlined in a letter dated June 8, 2011.(See exhibit "A"). In summary, we believe the plans submitted to the agency clearly show that there are two 4- story buildings in the development and that the cost per square foot for the development is within the cost containment guidelines of the QAP. Additionally the applicant submitted Volume 3 Tab 1 Part B indicating maximum number of floors is four and units are elevator served. (See exhibit "B1")

We concede that the nuances of the architectural details of the buildings were difficult to discern in the elevations submitted with the Application. We have worked with the Department to confirm the details and believe we have proven that the interior hallways are indeed enclosed and air conditioned, and thus are eligible to be considered in the NRA calculation.

2. The second items relates to the 3 points awarded to the application if the Development is New Construction and is proposed to be located in an area that is part of a Community Revitalization Plan.

Mr. Kahn claims that the Sweetwater Bend is not located within the City of Galveston's targeted revitalization area. This is correct. However, points for this scoring item do not state that the development must be located within the targeted revitalization area—the scoring item states that the development is "proposed to be located in an area that is part of a Community Revitalization Plan." This is not the same thing.

First, we believe that the City of Galveston Consolidated Plan meets the definition of "Community Revitalization Plan" because (a) the plan was approved by the governing body and (b) the plan targets specific geographic areas for revitalization and the development of

#### MF RCV'D Wed 6/22/2011 9:08 AM

residential developments. Documentation regarding both of these points was provided to TDHCA in the application.

Second, the scoring item states that the development is "proposed to be located in an area that is part of a Community Revitalization Plan." The City of Galveston Consolidated Plan meets the definition of a Community Revitalization Plan. The Plan covers the revitalization target areas as well as all areas within the city limits. Because the plan covers all of the city limits and the Sweetwater Bend is located within the city limits, we believe that it complies with the language of the QAP that says "located in an area that is part of a Community Revitalization Plan." The QAP language does not say that the site needs to be within a "target area," only that the site is within "an area that is part of" the plan. Because the development is located within the city limits of Galveston and that area is part of the Plan, we believe that this application is eligible for points under this scoring item.

It is important to note that language regarding specific target areas was found in the 2010 QAP and was removed in the 2011 QAP; therefore, we believe that our interpretation of the QAP is consistent with the Department's intent regarding this matter. The 2011 QAP specifically changed with regard to Community Revitalization Plans and removed previous requirements that the development be in a target area. See language from the 2010 QAP below.

### 2010 QAP Language

Evidence of the Community Revitalization Plan (such evidence must include an ordinance, resolution, or otherwise recorded documentation of a vote taken by the local elected Governing Body specifically adopting the Community Revitalization Plan) and a letter from the chief executive officer or other local official with appropriate jurisdiction of the local Governing Body stating that the Development Site is located within the targeted development areas outlined in the Community Revitalization Plan must be submitted

In summary, based on the language of the QAP, we believe that this application is eligible for points under this scoring item.

3. The third item relates to Mr. Kahn's assertion that more than 50% of the developer fee will have to be deferred, thus making the Application ineligible. This assertion is incorrect. Per prior discussion with TDHCA staff, Strategic Housing Finance Corporation is no longer able to provide the local political subdivision loan. As such, the Applicant will utilize Capital Area Housing Finance Corporation as the lender for the local political subdivision loan and the loan will be used as an interim source of funds not a permanent source. Per the QAP under 49.9(a)(5)(iii), "an applicant may substitute any source in response to an Administrative Deficiency Notice or after the application has been submitted to the department." The interim loan will have a minimum term of the later of one year or the placed in service date, and the interest rate will be at the AFR rate or below at the time of loan closing.

#### MF RCV'D Wed 6/22/2011 9:08 AM

Applicant has notified TDHCA of the change of financing structure caused by the change in subordinate lender. The current financing structure meets the 50% deferred developer fee test, however, Applicant will be happy to answer any additional questions during the underwriting process.

Please see as Exhibit "C1" our new commitment from Capital Area Housing Finance Corporation.

4. The fourth item is the inadvertent omission of the financing narrative and the overall DCR for the project. It should be noted that The applicant submitted Volume 1.Tab 4.Part B Financing Plan during the deficiency process to the TDHCA and the agency accepted such volume on March 21, 2011.(See Exhibit "D") Secondly, through the deficiency process the Applicant submitted a revised Volume 1 Tab 2 Part E and Volume 1 Tab 4 Part A indicating the Strategic Site Partners loan calls for an 18 year term interest only payment with a balloon payment and the debt service of the loan was projected in the 30 year proforma. (See exhibit "D1 and D2")

We appreciate Mr. Kahn's comments and concerns regarding our Application, but believe that they have already been appropriately addressed with the Department at this time. Please do not hesitate to contact me at 502-639-8032 or email at mlechner1@bellsouth.net.

Sincerely

Mark Lechner Manager



## MULTIFAMILY FINANCE PRODUCTION DIVISION Housing Tax Credit Program - 2011 Application Round Scoring Notice - Competitive Housing Tax Credit Application

## Appeal Election Form: 11051, Sweetwater Bend

I am in receipt of my 2011 scoring notice and am filing a formal appeal to the Executive Director on or before Wednesday, June 8, 2011.

wednesday, June 8, 2011.
If my appeal is denied by the Executive Director,:
I do wish to appeal to the Board of Directors and request that my application be added to the Department Board of Directors meeting agenda. My appeal documentation, which identifies my specific grounds for appeal, is attached. If no additional documentation is submitted, the appeal documention to the Executive Director will be utilized.
I do not wish to appeal to the Board of Directors.
Note: If you do not wish to appeal this notice, you do not need to submit this form.
Signed
Title MANAGER
Date 57.5//1  Please fax or email to the attention of Raquel Morales:
Fax: (512) 475-0764 or (512) 475-1895

Texas Depart of Housing and Community Affairs 221 East 11<sup>th</sup> Street Austin, TX 7870-2410 June 8, 2011

RE: Sweetwater Bend #11051 Appeal of Final Scoring Notice

Dear TDHCA Executive Director and Staff,

This letter serves as an appeal of the final scoring notice issued for Sweetwater Bend, TDHCA #11051. TDHCA came to a difference between points requested by the applicant and points awarded by the department. The following scoring items are being appealed:

- 49.9(a)(7)-Cost per Square Foot(10pts): Applicant incorrectly included common area in calculation. Only developments that are SRO can include common area in this calculation. Applicant selected costs to not exceed \$87 per sq.ft. Total Direct Cost of \$7, 304, 360/Total NRA=\$90.76
- 49.9(a)(14)-Pre-App Points (6pts): Due to the 10 points loss for Cost per square foot described previously the final adjusted score
  (165) is more than 5% lower than their final pre-application score. [175 x 0.95=166.25] Therefore Applicant is not eligible for the pre-app points.

The Sweetwater Bend plans identify two four story building types containing 3,872 sq.ft. of elevator served interior corridors. The interior corridor square footage area should be included in the NRA calculation since the buildings are four stories, served by elevators, and interior corridors are heated/cooled finished areas. Please refer to 49.9(a)(8) indicating the NRA of 3,872 sq.ft. should be included in the total NRA calculation. Cost per Square Foot calculation should reflect as follows: TDC of 7,304,360 / Total NRA of 84,348=\$86.5979.

See attached architectural sheets A-104 and A-108 of the original application indicating four story buildings.

Because the Sweetwater Bend Cost per Square Foot is lower than the \$87 per sq.ft. threshold, the application should receive a restoration of the 16 points deducted per the TDHCA scoring notice.

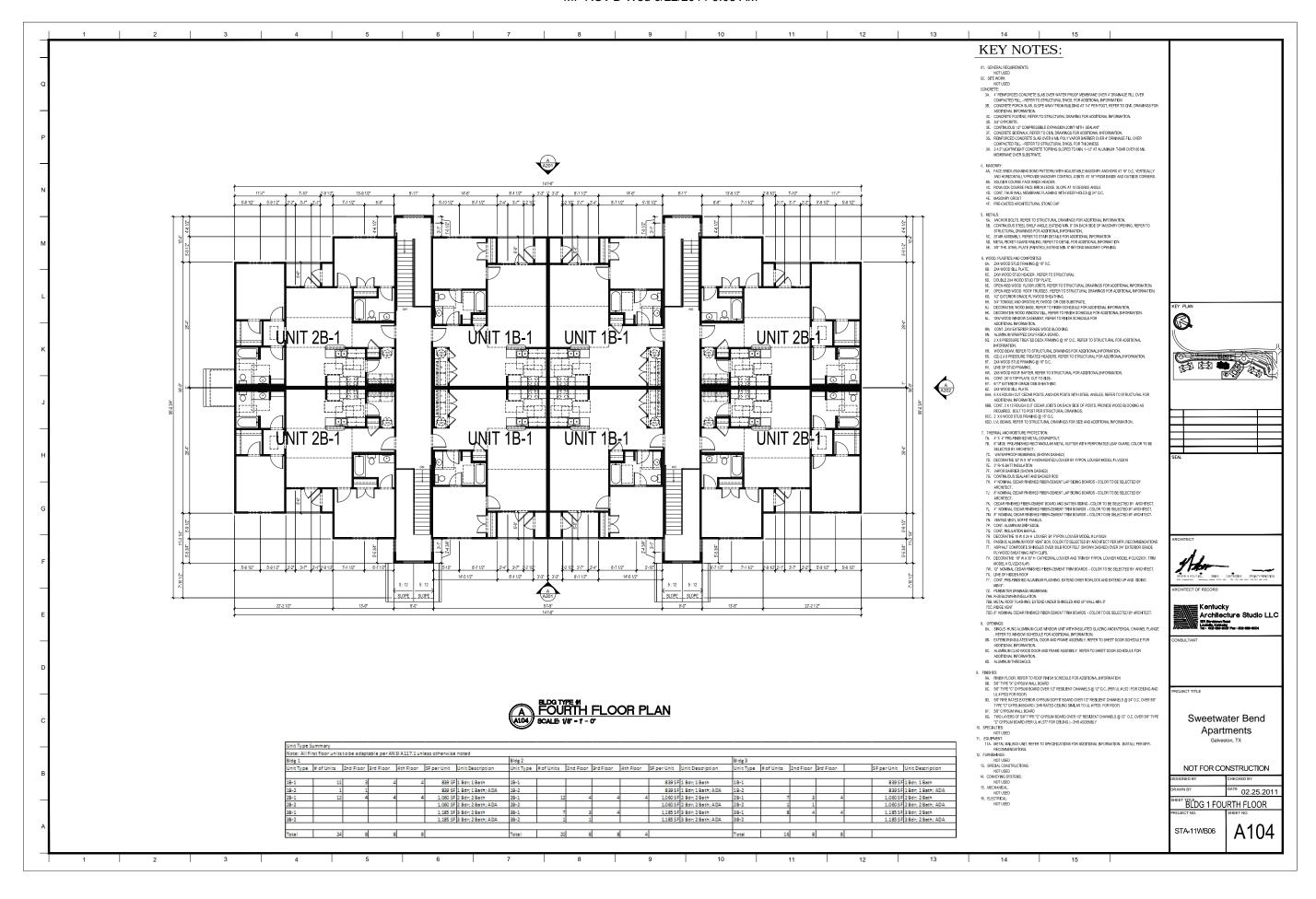
Please do not hesitate to contact me at 502-639-8032 or email at mlechner1@bellsouth.net.

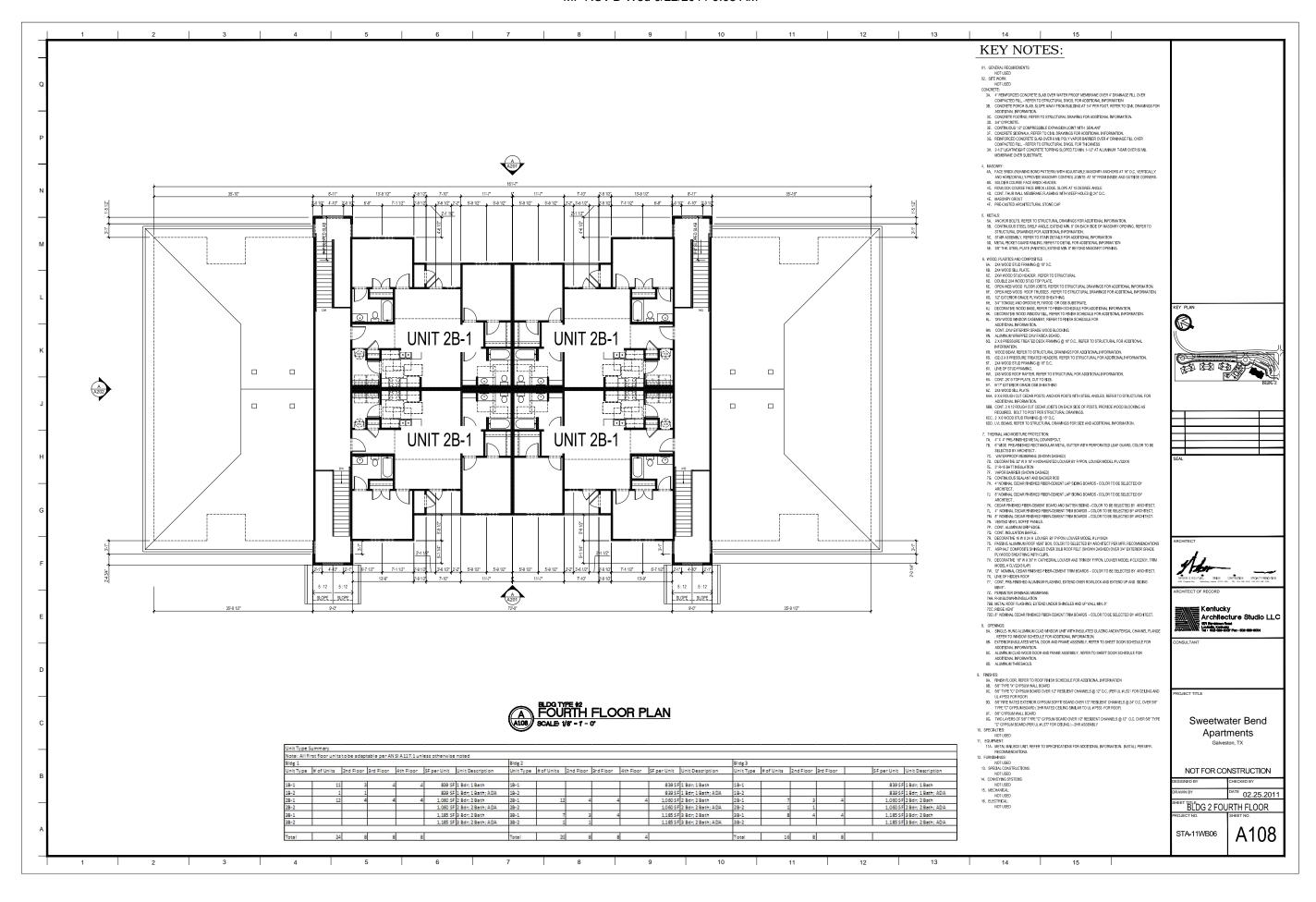
Sincerely,

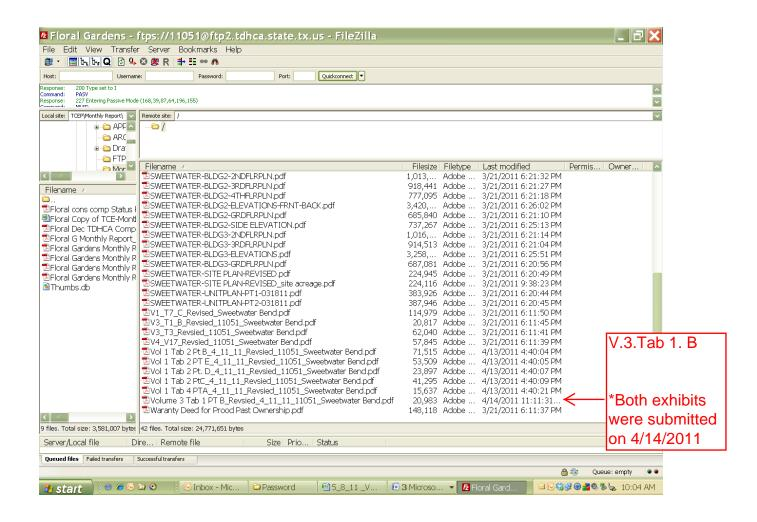
Mark Lechner

Like

Manager







#### Volume 3, Tab 1 PART B. SPECIFICATIONS AND AMENITIES SITE ATTRIBUTES (mark with a "x") Total Acquisition Acreage: Development Site Acreage: 9.24 # Units per Acre: X Single Site Contiguous Multiple Sites (# Scattered Sites (# Sites \* Note: If Scattered Site, submit evidence of scattered site pursuant to ASPM behind this tab. **DEVELOPMENT ATTRIBUTES** Selections must be consistent with submitted architectural plans # of Residential Buildings: Maximum # of Floors: # of Non-Residential Buildings: **Configuration:** Duplex Fourplex Townhome Transitional (per §42(i)(3)(B)) >4 units per building Scattered Site Single family construction SRO (per §42(i)(3)(B)) 3,500 X Fire Sprinkler in all residential areas # of Passenger Elevators: 8 Wt. Capacity: **EXTERIOR** Selections must be consistent with submitted architectural plans Subfloor Walls Wood % Plywood/Hardboard % Vinyl or Aluminum Siding Concrete Slab Other 5 % Masonry Veneer 95 % Fiber Cement Siding % Stucco % Other (Describe) **Parking** Roofs Built-Up Tar and Gravel #Shed or Flat Roof Carport Spaces 15 #Detached Garage Spaces Comp. Shingle #Attached Garage Spaces Comp. Roll 167 #Uncovered Spaces Elastomeric #Parking Garage Spaces Wood Shake Other (Describe) **INTERIOR** Selections must be consistent with submitted architectural plans **Flooring** Air System 60 % Carpet Forced Air 40 % Resilient Covering Furnace % Ceramic Tile Hot Water % Light Concrete Warm and Cooled Air % Other Heat Pump, packaged (Describe) Wall Units Other (Describe) Walls Other Drywall Washer and Dryers onsite (# Fireplace included in all Units Plaster Foot Ceilings Fireplace onsite Other (Describe)



June 13, 2011

Mr. Mark Lechner Stewart Crossing LP 1900 Rolling Hills Trail Fisherville, KY 40023

Re: Sweetwater Bend, Galveston County, TX

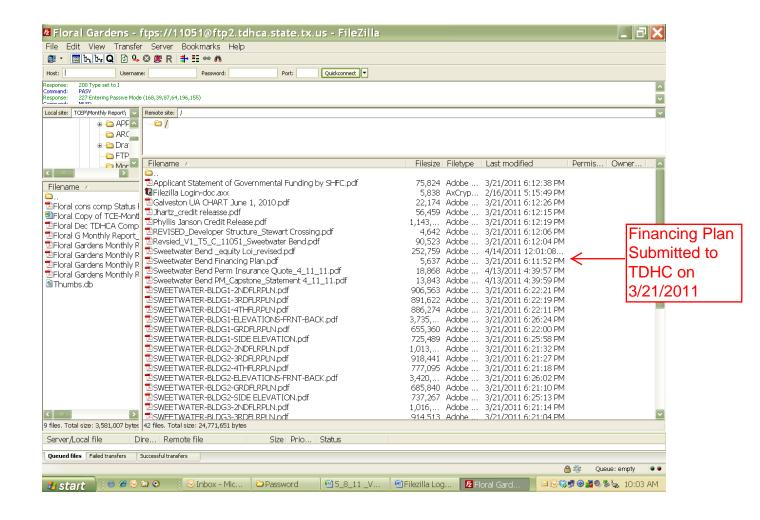
Dear Mr. Lechner,

We have received your loan request dated June 13, 2011 for \$627,905.00 for a term of one (1) year or the placed in service date, whichever is longer, at an interest rate of AFR or less. All decisions regarding funding awards will be made by August 1, 2011. We are in the process of evaluating your request, and we will contact you should we have questions concerning your application.

Kind regards,

Tim Shaw

**Executive Director** 





## **Financing Plan for Sweetwater Bend**

Once Stewart Crossing, LP (The Applicant) has received the tax credits from the Texas Department of Housing and Community Affairs (TDHCA), Sterling Bank has agreed to provide the development a construction/permanent loan in the amount of \$6,640,345 for 30 month term during construction and converting to a \$1,986,000 permanent loan at 7.0% rate for 15 years upon conversion. Once the Applicant has closed on the tax credits, a construction lender will provide a letter of credit to guarantee construction. First Sterling Financial agreed to provide approximately \$9,061,318 in tax credit equity or \$.76 per each dollar of Tax Credit. In addition, the applicant will be acquiring a second mortgage from a 3<sup>rd</sup> party lending institute (Strategic Site Partners, LLC) for \$250,000 as well. Lastly, the applicant has applied for \$630,000 SHFC loan to help finance the cost of the development. After approximately six months of construction, lease up will begin to create revenue for the development. The development is anticipated to go through an intensive six month lease up phase at this time. Once approximately 90% leased for 90 days the property will convert to the permanent loan.

## Volume 1, Tab 2. ACTIVITY OVERVIEW

## Part E. 30 Year Rental Housing Operating Proforma

The pro forma should be based on the operating income and expense information for the base year (first year of stabilized occupancy using today's best estimates of rental income and expenses), and principal and interest debt service. The Department currently considers an annual growth rate of 2% for income and 3% for expenses to be reasonably conservative estimates. Written explanation for any deviations from these growth rates or for assumptions other than straight-line growth made during the proforma period should be attached to this exhibit. While the 30-year proforma projects 30 years of data, the Department's standard for financial feasibility is 15 years.

	G 4 4	<b>D</b> 1					~*	<b>G.1</b>			
Development Name:	Development Name: Sweetwater Bend						City: Galveston				
INCOME	LEASE-UP	YEAR 1	YEAR 2	YEAR 3	YEAR 4	YEAR 5	YEAR 10	YEAR 15	YEAR 20	YEAR 25	YEAR 30
POTENTIAL GROSS ANNUAL RENTAL INCOME	\$295,608	\$591,216	\$603,040	\$615,101	\$627,403	\$639,951	\$706,558	\$780,097	\$861,290	\$950,934	\$1,049,908
Secondary Income	3,636	7,272	7,417	7,566	7,717	7,871	8,691	9,595	10,594	11,697	12,914
POTENTIAL GROSS ANNUAL INCOME	\$299,244	\$598,488	\$610,458	\$622,667	\$635,120	\$647,823	\$715,249	\$789,692	\$871,884	\$962,630	\$1,062,822
Provision for Vacancy & Collection Loss	22,443	44,887	45,784	46,700	47,634	48,587	53,644	59,227	65,391	72,197	79,712
Rental Conessions		0									
EFFECTIVE GROSS ANNUAL INCOME	\$321,687	\$553,601	\$564,673	\$575,967	\$587,486	\$599,236	\$661,605	\$730,465	\$806,493	\$890,433	\$983,110
EXPENSES											
General & Administrative Expenses	\$12,008	\$ 24,016.00	\$24,736	\$25,479	\$26,243	\$27,030	\$31,335	\$36,326	\$42,112	\$48,820	\$56,595
Management Fee	11,072	22,144	22,808	23,493	24,197	24,923	28,893	33,495	38,830	45,014	52,184
Payroll, Payroll Tax & Employee Benefits	38,000	76,000	78,280	80,628	83,047	85,539	99,163	114,957	133,266	154,492	179,099
Repairs & Maintenance	25,080	50,160	51,665	53,215	54,811	56,456	65,447	75,872	87,956	101,965	118,205
Electric & Gas Utilities	10,700	21,400	22,042	22,703	23,384	24,086	27,922	32,369	37,525	43,502	50,431
Water, Sewer & Trash Utilities	12,832	25,664	26,434	27,227	28,044	28,885	33,486	38,819	45,002	52,170	60,479
Annual Property Insurance Premiums	30,400	60,800	62,624	64,503	66,438	68,431	79,330	91,965	106,613	123,594	143,279
Property Tax	24,700	49,400	50,882	52,408	53,981	55,600	64,456	74,722	86,623	100,420	116,414
Reserve for Replacements	9,500	19,000	19,570	20,157	20,762	21,385	24,791	28,739	33,317	38,623	44,775
Other Expenses:	5,320	10,640	10,959	11,288	11,627	11,975	13,883	16,094	18,657	21,629	25,074
TOTAL ANNUAL EXPENSES	\$179,612	\$359,224	\$370,001	\$381,101	\$392,534	\$404,310	\$468,706	\$543,359	\$629,901	\$730,228	\$846,535
NET OPERATING INCOME	\$142,075	\$194,377	\$194,673	\$194,866	\$194,952	\$194,926	\$192,899	\$187,107	\$176,591	\$160,205	\$136,575
DEBT SERVICE											
	\$79,274	\$158,546	\$158,548	\$158,548	\$158,548	\$158,548	\$158,548	\$158,548	\$158,548	\$158,548	\$158,548
Second Deed of Trust Annual Loan Payment	\$1,727	3,453									
Third Deed of Trust Annual Loan Payment	\$688	1,375	1,375	1,375	1,375	1,375	1,375	1,375	1,375	1,375	1,375
Other Annual Required Payment:											
Other Annual Required Payment:											
NET CASH FLOW	\$60,387	\$31,003	\$34,750	\$34,943	\$35,029	\$35,003	\$32,976	\$27,184	\$16,668	\$282	(\$23,348)
Debt Coverage Ratio	1.74	1.19	1.22	1.22	1.22	1.22	1.21	1.17	1.10	1.00	0.85

## Volume 1, Tab 4. Funding Request

## PART A. Summary of Sources and Uses of Funds

Describe all sources of funds and total uses of funds. Information must be consistent with the information provided throughout the Application (i.e. Financing Narrative, Commitment Letters and Development Cost Schedule). Where funds such as tax credits, loan guarantees, bonds are used, only the proceeds going into the development should be identified so that "sources" match "uses."

Development Name: Sweetwater Bend Development City: Galveston

Beveropment Name. Sweetwater Bene	•	Development City. Ourveston							
Funding Description	Construction Period		Permanent Period					Financing Participants	
	Loan/Equity Amount	Interest Rate (%)	Loan/Equity Amount	Interest Rate (%)	Amort	Term	Syndication Rate (\$)	r mancing r ai ucipants	
DEBT									
Conventional Loan	\$6,343,100	5.00%	\$1,986,000	7.000%	30	15		Sterling Bank	
Private Loan	\$250,000	AFR	\$250,000	AFR		18		Strategic Site Partners, LLC	
Private Loan	\$627,905	AFR						Capital Area Housing Finance Corp.	
Other (Please Describe)									
Other (Please Describe)									
Third Party Equity							<u> </u>		
HTC Syndication Proceeds	\$9,657,457		\$9,657,457				\$0.81	First Sterling Financial, Inc.	
	,,,,,,,,,,,,,,,,,,,,,,,,,,,,,,,,,,,,,,,		1. 7						
Other (Please Describe)									
Grant									
Other (Please Describe)									
Deferred Developer Fee									
Deferred Developer Fee	\$140,613		\$140,613					MBL DerbyCity Development, LLC	
Other (Please Describe)									
Other									
Please Describe									
Please Describe									
Please Describe Please Describe									
	¢ 17.010.075		¢ 12.024.070						
TOTAL SOURCES OF FUNDS TOTAL USES OF FUNDS	\$ 17,019,075		\$ 12,034,070						
TOTAL USES OF FUNDS			\$ 12,034,070	]					



100 Congress, Suite 300 Austin, TX 78701 Telephone: 512-305-4700 Fax: 512-305-4800

www.lockelord.com

Cvnthia L. Bast

Direct Telephone: 512-305-4707 Direct Fax: 512-391-4707 cbast@lockelord.com

June 14, 2011

#### VIA EMAIL

Attorneys & Counselors

Ms. Raquel Morales Texas Department of Housing and Community Affairs 221 East 11th Street Austin, Texas 78701-2410

> Re: The Mercer, TDHCA No. 11057 (the "Application")

Dear Raquel:

We represent the housing tax credit applicant for Merritt Bryan Station Senior Village, TDHCA No. 11169 in Urban Region 8 (the "Client"). Contact information for the Client is as follows:

Colby Denison 3701 North Lamar Suite 206 Austin, TX 78705 (512) 732-1276 (fax) colby@denisondevelopment.com

On behalf of the Client, and in accordance with Section 49.10(e) of the Qualified Allocation Plan, we present the following questions or concerns about the scoring for Quantifiable Community Participation in the Application referenced above. Capitalized terms used but not defined in this letter will have the meanings given them in the Qualified Allocation Plan.

Maximum points were awarded for a letter of support from the Booneville Town Center Neighborhood Association (the "Association"). Our Client questions that award, given the following:

Not a Neighborhood Organization. The Association was formed by a commercial 1. property owner, as evidenced by its Bylaws. When asked about residents living within the boundaries of the Association, the Association's representative identified three residential properties - one owned by Barbara Coker, one owned by Donald Coker, and one owned by Thomas Vetters. However, per a letter from Mr. Vetters, attached as Exhibit A, none of those

individuals actually reside within the boundaries of the Association. The QAP defines a Neighborhood Organization as:

an organization of persons living near one another within the organization's defined boundaries that contain the proposed Development Site and that has a primary purpose of working to maintain or improve the general welfare of the neighborhood.

and

"[P]ersons living near one another" means two (2) or more separate residential households.

With no evidence that anyone resides within the boundaries of the Association, it cannot be deemed a Neighborhood Organization.

2. <u>No Participation by Residential Owners</u>. In order to become a member of the Association, a property owner must actually file an instrument in the real property records of the county, electing to accept membership. That is an extraordinary burden for a single family homeowner and atypical of the way membership is usually structured for a homeowners association. None of the three homeowners identified within the boundaries of the Association have made such a filing in the real property records, and it is unlikely they would incur the trouble and expense to do so. Thus, none of the residential owners participated in the decision to support the Application.

We appreciate the opportunity to present this information and trust that TDHCA will consider it as appropriate in the allocation process.

Sincerely,

Cynthia L. Bast

Cynthia & Bast

cc: Robbye Meyer

Colby Denison

Exhibit A -- Letter from Property Owner

## MF RCV'D Tuesday, June 14, 2011 10:11 AM Exhibit A

June 9, 2011

Robbye G. Meyer Director of Multifamily Finance Texas Department of Housing and Community Affairs 221 E. 11th Street Austin, TX 78701

RE: The Mercer Project in Bryan, Texas

Dear Ms. Meyer,

I have recently become aware of a newly formed neighborhood association named the Boonville Town Center Neighborhood Association and this Association's support letter for the Mercer project in Bryan, Texas. I have also become aware that a property I own located at 2430 Boonville Road is included in the Association's boundaries. Apparently, this Association has submitted a support letter on behalf of the property owners located inside the boundaries of this Association.

I would like to make clear a number of facts that seem to be omitted from this Associations' letter.

- I do not live at the property (2430 Boonville Rd.) located within the boundaries of this Association.
- 2. Ms. Barbara Coker does not live at her property (2416 Boonville Rd.) located within the boundaries this Association.
- 3. Dr. Donald Coker is deceased, and his 2.7 acres (2422 Boonville Rd.) is now owned by his wife Ms. Barbara Coker.
- 4. I am not aware of any residents that actually live within this Association boundary.
- 5. Ms. Coker and I **strongly** oppose the Mercer project because we feel it will have negative impact on our property values and increase the crime rate in our neighborhood.

Thank you for your attention to this matter and please let me know if I can provide any additional information to prevent this misleading support letter from being considered. Please let me know that you received this e-mail/letter.

Sincerely, Theomas 4. Netters

Thomas F. Vetters, Realtor, Broker, Owner

Aggieland Realty 4600 S. Texas Avenue

Bryan, TX 77802 979-846-8857 Office

979-820-3858 Cell

979-846-2946 Residence

tomvetters1@hotmail.com

## BOONVILLE TOWN CENTER NEIGHBORHOOD ASSOCIATION

2800 South Texas Avenue, Suite 401 BRYAN, TX 77802

June 24, 2011

Ms. Liz Cline
Multifamily Finance Housing Specialist
Texas Department of Housing and Community Affairs
221 E. 11<sup>th</sup> Street
Austin, TX 78701

VIA ELECTRONIC MAIL LIZ.CLINE@TDHCA.STATE.TX.US

Re: Boonville Town Center Neighborhood Association

Dear Ms. Cline:

In response to a letter from your office regarding several questions with respect to our Neighborhood organization, please be advised of the following:

- 1) Not a Neighborhood Organization. Boonville Town Center Neighborhood Association was formed primarily for the purpose of enhancing the livability of the neighborhood and to provide an open process by which all members may involve themselves in the affairs of the neighborhood. Membership into the organization is voluntary and is open to any property owner within the boundary of the organization, including the residential area. We have no knowledge of the actual residents who may reside in the residential area contained within the boundaries but we have provided information to the best of our knowledge of the property owners of such residential parcels. We disagree with any statement that would suggest we are "not a neighborhood organization".
- 2) No Participation by Residential Owners. The association met back in February of this year to discuss several items related to the neighborhood including an item to support a proposed apartment community called the Mercer. All property owners within the association were sent invitations to attend the meeting, including all residential property owners. Public meeting signs were also posted for the meeting. Neither Mr. Vetters nor Ms. Coker attended the meeting however the others in attendance chose to support the proposed Mercer development.

Sincerely,

Casey Oldham

Boonville Town Center Neighborhood Association

# 11057

June 9, 2011

Robbye G. Meyer
Director of Multifamily Finance
Texas Department of Housing and Community Affairs
221 E. 11th Street
Austin, TX 78701

RE: The Mercer Project in Bryan, Texas

Dear Ms. Meyer,

I have recently become aware of a newly formed neighborhood association named the Boonville Town Center Neighborhood Association and this Association's support letter for the Mercer project in Bryan, Texas. I have also become aware that a property I own located at 2430 Boonville Road is included in the Association's boundaries. Apparently, this Association has submitted a support letter on behalf of the property owners located inside the boundaries of this Association.

I would like to make clear a number of facts that seem to be omitted from this Associations' letter.

- 1. I do not live at the property (2430 Boonville Rd.) located within the boundaries of this Association.
- 2. Ms. Barbara Coker does not live at her property (2416 Boonville Rd.) located within the boundaries this Association.
- 3. Dr. Donald Coker is deceased, and his 2.7 acres (2422 Boonville Rd.) is now owned by his wife Ms. Barbara Coker.
- 4. I am not aware of any residents that actually live within this Association boundary.
- 5. Ms. Coker and I **strongly** oppose the Mercer project because we feel it will have negative impact on our property values and increase the crime rate in our neighborhood.

Thank you for your attention to this matter and please let me know if I can provide any additional information to prevent this misleading support letter from being considered. Please let me know that you received this e-mail/letter.

Sincerely, Tileomas 4. Netters

Thomas F. Vetters, Realtor, Broker, Owner

Aggieland Realty 4600 S. Texas Avenue

4000 3. Texas Avellue

Bryan, TX 77802

979-846-8857 Office

979-820-3858 Cell

979-846-2946 Residence

tomvetters1@hotmail.com

100 Congress, Suite 300 Austin, TX 78701 Telephone: 512-305-4700 Fax: 512-305-4800 www.lockelord.com

Cynthia L. Bast Direct Telephone: 512-305-4707

Direct Fax: 512-391-4707 cbast@lockelord.com

June 14, 2011

## VIA EMAIL

Ms. Raquel Morales Texas Department of Housing and Community Affairs 221 East 11th Street Austin, Texas 78701-2410

Re.

Cypress Run, TDHCA No. 11073 (the "Application")

## Dear Raquel:

We represent the housing tax credit applicant for Walnut Springs, TDHCA No. 11026 in Rural Region 9. Contact information for the applicant is as follows:

G. Granger MacDonald 2951 Fall Creek Road Kerrville, Texas 78028 830-257-3168 (fax) gmacdonald@macdonald-companies.com

On behalf of our client, and in accordance with Section 49.10(e) of the Qualified Allocation Plan, we present the following questions or concerns about the Application referenced above. Capitalized terms used but not defined in this letter will have the meanings given them in the Qualified Allocation Plan.

<u>Site Control</u>. There are discrepancies throughout the Application with regard to the amount of acreage for the Development and the purchase price for the land. Specifically:

Volume 1, Tab 1, Part D

Volume 1, Tab 8

Volume 2, Tab 1, Part C

Volume 3, Tab 3

Refers to 6.95 acres

Volume 3, Tab 3 Refers to 6 acres (purchase and sale agreement)

This is critical because the purchase and sale agreement refers to approximately 6 acres. The Applicant should have the contractual right to purchase all the land needed for the Development.

Ms. Raquel Morales June 14, 2011 Page 2

Volume 1, Tab 3, Part A Refers to acquisition cost of \$750,000

Volume 3, Tab 3 Refers to acquisition cost of \$110,000 per acre

(purchase and sale agreement)

Volume 3, Tab 3 Refers to acquisition cost of \$660,000

(title commitment)

Volume 4, Tab 5 Refers to acquisition cost of \$764,500

The contractual purchase price is \$110,000 per acre. If the Applicant is buying 6 acres, as set forth in the purchase and sale agreement, the purchase price would be \$660,000. If the Applicant is buying 6.95 acres, the purchase price would be \$764,500. It is critical for TDHCA to have the correct amount for underwriting purposes.

<u>Volume 3, Tab 3</u>. This Tab requires the Applicant to submit information about all of the sellers of the proposed property for the 36 months prior to the first day of the Application Acceptance Period. The Applicant responded that "Frank Barron and/or his estate have been in control of the site for the last 36 months." This statement contradicts the information provided from the Bexar Appraisal District, also contained in Volume 3, Tab 3. Specifically, the deed history shows that the property transferred from Austex Inc. to Frank Barron on May 23, 2008. That date is within three years prior to December 20, 2010, which is the first day of the Application Acceptance Period. If Austex Inc. did own the property on May 23, 2008, it seems information with regard to Austex Inc. as a prior owner should have been included by the applicant, as a threshold requirement.

<u>Volume 4, Tab 1</u>. The construction and permanent lender for this Application is related to the Developer and Development Owner. While related party loans are permitted by TDHCA, we believe awarding the eight (8) additional points for having the lender review the Applicant's financial position and credit worthiness is inconsistent with the intent of those points. There is an inherent conflict of interest when a lender is underwriting a borrower that is a related party. The intent of these eight (8) points is to show that an independent financial institution has undertaken additional effort to analyze the financial feasibility of a Development and assure the proposed project is "bankable." When the bank is actually an affiliate of the borrower, it provides TDHCA no additional comfort to know that a related party deems the project feasible. TDHCA regularly monitors identity of interest transactions in other contexts. Similar identity of interest standards should be employed here to ensure that the points are awarded for a meaningful feasibility review.

Additionally, this conflict of interest concern has been expressed by the federal regulators who oversee the various Pedcor financial institutions. Pedcor Bancorp, which has provided the loan commitment letter for this Application, is the parent of International City Bank ("ICB"). ICB is under a Consent Order from the Office of the Comptroller of the Currency (the "OCC"), a tool that is used when the OCC finds a bank has violated banking regulations or engaged in unsound practices. In the Consent Order, attached as <a href="Exhibit A">Exhibit A</a>, the OCC orders the bank to reduce its direct and indirect investments in Community Development projects. It also restricts the bank's ability to pay money or extend credit to its affiliates.

Similarly, Pedcor Financial, LLC, of which Messrs. Cordingley and Pedigo are Principals, is under a Supervisory Agreement with the Office of Thrift Supervision (the "OTS"), attached as <a href="Exhibit B">Exhibit B</a>. A Supervisory Agreement is similar to a Consent Order in that it is used when there

Ms. Raquel Morales June 14, 2011 Page 3

are concerns about compliance with banking regulations or financial soundness. In the Supervisory Agreement, the OTS finds that this institution has engaged in unsafe or unsound practices and specifically mandates that it implement a conflicts of interest policy. United Fidelity Bank, F.S.B., which is in the family tree of Pedcor Financial, LLC, is also under a Supervisory Agreement with the OTS, attached as <a href="Exhibit C">Exhibit C</a>. This Supervisory Agreement also restricts the bank's actions with regard to affiliate transactions.

The consistent theme for these institutions is a concern by the regulators with regard to affiliate situations and the overall financial health of the banks. Federal banking regulations are strict and complex, and we are not claiming that Pedcor Bancorp is committing to make an improper loan. We are simply using these materials to point out that related party loans are fraught with issues that are not present in an arms-length transaction. This begs the question of whether TDHCA should award eight (8) points for a lender's feasibility analysis when that lender has an inherent conflict of interest and publicly recognized concerns about its financial status and financial soundness.

Moreover, we recognize that, after the financial collapse a few years ago, many major financial institutions are subject to supervision by the federal regulators. Other Applicants may have loan commitments from lenders who are subject to regulatory supervision. However, the difference here is that those other financial institutions are not related to the Applicant.

Volume 4, Tab 13. The Applicant requested three (3) points for new construction located in an area that is part of a Community Revitalization Plan. This request is supported by a letter from the City's Development Services Director, indicating that the site is located within a revitalization area. However, the letter never refers to a Community Revitalization Plan or anything similar. Rather, it simply says that the City uses targeted zoning to promote development in areas that need revitalization. The Qualified Allocation Plan defines a Community Revitalization Plan as:

A published **document** under any name, approved and adopted by the local Governing Body . . . by ordinance, resolution, or vote that **targets specific geographic areas for revitalization** and development of residential developments. (emphasis added)

The letter from the City does not attach or refer to a document. It simply indicates that the zoning ordinance is the City's official plan for land use and redevelopment. If a zoning ordinance were the equivalent of a Community Revitalization Plan, every application in every city in the State of Texas that has zoning would be able to qualify for these points. By providing points for a development that fulfills a Community Revitalization Plan, we believe TDHCA was seeking something more — a concerted effort by a city to target and assist impoverished or deteriorated areas in its jurisdiction. Numerous cities across Texas have expended the time and effort to establish a Community Revitalization Plan, utilizing their time and resources to do so. A city that has undertaken this additional effort, and an applicant that strives to locate a development consistently with that effort, is deserving of points in the housing tax credit application process.

Ms. Raquel Morales June 14, 2011 Page 4

<u>Volume 4, Tab 23</u>. The online copy of the Application does not contain a HUB certificate. Also, there is no evidence in the Application that the HUB will materially participate in the Development Owner.

<u>Volume 4, Tab 27</u>. The instructions for this Tab indicate that "[t]he funding source can not be a commercial lender." It should be noted that Mr. Petrie is a Certified Mortgage Banker and a co-founder of P/R Investment & Mortgage Corporation in Carmel, Indiana.

We appreciate the opportunity to present this information and trust that TDHCA will consider it as appropriate in the allocation process.

Sincerely,

Cynthia J. Bast Cynthia L. Bast

cc: Robbye Meyer Granger MacDonald

Exhibit A – Consent Order, International City Bank
Exhibit B – Supervisory Agreement, Pedcor Financial
Exhibit C – Supervisory Agreement, United Fidelity Bank

## **EXHIBIT A**

#2009-011

## UNITED STATES OF AMERICA DEPARTMENT OF THE TREASURY COMPTROLLER OF THE CURRENCY

In the Matter of:	
International City Bank	AA-WE-08-74
Long Beach, California	

#### **CONSENT ORDER**

The Comptroller of the Currency of the United States of America ("Comptroller"), through his National Bank Examiner, has supervisory authority over International City Bank, Long Beach, California ("Bank").

The Bank, by and through its duly elected and acting Board of Directors ("Board"), has executed a "Stipulation and Consent to the Issuance of a Consent Order," dated January 26, 2009, that is accepted by the Comptroller. By this Stipulation and Consent, which is incorporated by reference, the Bank has consented to the issuance of this Consent Order ("Order") by the Comptroller.

Pursuant to the authority vested in it by the Federal Deposit Insurance Act, as amended, 12 U.S.C. § 1818, the Comptroller hereby orders that:

#### Article I

#### COMPLIANCE COMMITTEE

(1) Within ten (10) days of this Order, the Board shall appoint a Compliance Committee of at least three (3) directors of which at least two (2) must not be an employee of the Bank or any of its affiliates (as the term "affiliate" is defined in 12 U.S.C. § 371c(b)(1)), or a family member of any such person. Upon appointment, the names of the members of the

Compliance Committee and, in the event of a change of the membership, the name of any new member shall be submitted in writing to the Assistant Deputy Comptroller.

- (2) The Compliance Committee shall be responsible for monitoring and coordinating the Bank's adherence to the provisions of this Order and shall meet at least monthly.
- (3) By no later than February 27, 2009, and by the end of every calendar month thereafter, the Compliance Committee shall submit a written progress report to the Board setting forth in detail:
  - (a) a description of the action needed to achieve full compliance with each

    Article of this Order;
  - (b) actions taken to comply with each Article of this Order; and
  - (c) the results and status of those actions.
- (4) The Board shall provide a summary report of the progress reached in attaining compliance with each Article of this Order to the Assistant Deputy Comptroller within ten (10) days of the end of each calendar quarter.
- (5) All reports or plans which the Bank or Board has agreed to submit to the Assistant Deputy Comptroller pursuant to this Order shall be forwarded to the:

Assistant Deputy Comptroller Southern California – South Field Office 1925 Palomar Oaks Way, Suite 202 Carlsbad, California 92008

#### Article II

## CAPITAL AND STRATEGIC PLAN

(1) Effective as of the date of this Order, the Bank shall at all times maintain the following minimum capital ratios:

- (a) Tier 1 capital at least equal to nine percent (9%) of adjusted total assets; and
- (b) total risk-based capital at least equal to twelve percent (12%) of risk-weighted assets.
- (2) For purposes of this Article, "Tier 1 capital," "total risk-based capital," "adjusted total assets," and "risk-weighted assets" are as defined in 12 C.F.R. Part 3.
- (3) The requirement in this Order to meet and maintain a specific capital level means that the Bank is not to be deemed to be "well capitalized" for purposes of 12 U.S.C. § 18310 and 12 C.F.R. Part 6 pursuant to 12 C.F.R. § 6.4(b)(1)(iv).
  - (4) Effective as of the date of this Order, the Bank shall only declare dividends:
    - (a) when the Bank is in compliance with the Bank's Three-Year Plan as described below;
    - (b) when the Bank is in compliance with 12 U.S.C. §§ 56 and 60; and
    - (c) with the prior written approval from the Assistant Deputy Comptroller, which shall be granted or denied within thirty (30) days of the receipt of a dividend request from the Bank.
- (5) Effective as of the date of this Order, the Bank shall not increase its total loans above the amount shown in its amended June 30, 2008 Consolidated Report of Condition ("Call Report"), schedule RC4b, until the Bank corrects the deficiencies in Asset Quality described in the Report of Examination conducted as of June 30, 2008 (the "ROE"), returns the Bank to a satisfactory condition, and the Bank receives a prior written determination of no supervisory objection from the Assistant Deputy Comptroller. For purposes of this paragraph, the compliance determination shall be made as of each Call Report filing.

- (6) Within ninety (90) days of this Order, the Board shall develop a written strategic plan for the Bank covering at least the next three years (hereafter the "Bank's Three-Year Plan"), complete with specific time frames that incorporate the strategic and other requirements of this Article. A copy of the Bank's Three-Year Plan shall be forwarded to the Assistant Deputy Comptroller for a prior written determination of no supervisory objection.
- The Bank's Three-Year Plan shall establish objectives and projections for the Bank's overall risk profile, earnings performance, growth expectations, balance sheet mix, off-balance sheet activities, liability structure, capital and liquidity adequacy, product line development and market segments that the Bank intends to promote or develop, together with specific strategies to achieve those objectives, that are specific, measurable, verifiable, and, at a minimum, address or include:
  - (a) an assessment of the Bank's present and future operating environment;
  - (b) the development of strategic goals and quantifiable measures with specific implementation dates to ensure the Bank attains sustained earnings to support capital and liquidity;
  - (c) an evaluation of the Bank's internal operations, staffing requirements,

    Board and management information systems and policies and procedures
    for their adequacy and contribution to the accomplishment of the goals
    and objectives developed pursuant to this Article;
  - (d) specific plans to establish responsibilities and accountability for the strategic planning process, new products, proposed changes in the Bank's operating environment, reduction of problem assets, and maintenance of adequate liquidity;

- (e) control systems to identify and reduce risk to earnings, capital, and liquidity, and risks associated with any proposed changes in the Bank's operating environment;
- (f) growth limitations designed to comply with Paragraph (5) of this Article and actions to monitor, control and reduce, where appropriate, significant concentrations of credit;
- (g) specific plans for the maintenance of adequate capital that may in no event be less than the requirements specified in Paragraph (1) of this Article;
- (h) specific plans for the maintenance of adequate liquidity in accordance with the requirements of Article III;
- (i) a dividend policy that only permits the declaration of a dividend in accordance with Paragraph (4) of this Article;
- (j) projections for capital and liquidity requirements based upon a detailed analysis of the Bank's assets, liabilities, earnings, fixed assets, and offbalance sheet activities;
- (k) a financial forecast to include projections for major balance sheet and income statement accounts and desired financial ratios over the next three years that shall address or include consideration of the requirements of this Article; and
- (l) systems to monitor the Bank's progress in meeting the plan's goals and objectives.

(8) Upon receiving a written determination of no supervisory objection from the Assistant Deputy Comptroller, the Board shall immediately implement and thereafter ensure adherence to the Bank's Three-Year Plan.

#### Article III

## LIQUIDITY MANAGEMENT

- (1) Within sixty (60) days of this Order, the Board shall develop and submit for a prior written determination of no supervisory objection, a written liquidity program to ensure the Bank maintains liquidity at a level that is sufficient to sustain the Bank's current operations and to withstand any anticipated or extraordinary demand against its funding base, to include at a minimum:
  - (a) measures to increase and maintain sufficient on-balance sheet liquidity;
  - (b) a significant reduction in reliance upon non-core funding sources, including brokered deposits, credit-sensitive wholesale borrowings and uninsured deposits;
  - (c) the establishment of additional back-up funding sources;
  - (d) policies and procedures to ensure the implementation of adequate liquidity planning tools, to include:
    - (i) a review of administrative policies and procedures to ensure they are consistent with the Board's guidance and risk tolerances;
    - (ii) specific balance sheet liquidity targets that are consistent with the tools used to measure performance;
    - (iii) reasonable risk limits to control the level of liquidity risk that incorporate forward-looking risk measurements and liability

concentration limits such as limits on the amount of funds that may be sourced from any individual customer or groups of customers, or liability concentration limits by instrument; and

- (e) a contingency funding plan that ensures the Bank can remain liquidity solvent through stressed environments and that includes, at a minimum:
  - (i) management's best estimate of balance sheet changes that may result from a liquidity or credit event;
  - (ii) specific terms or events that trigger enactment of the plan;
  - (iii) necessary management information systems and reporting criteria for use in crises situations;
  - (iv) management responsibilities for enacting the plan and for taking specific actions once enacted; and
  - (v) prioritization of all sources of funding for the various scenarios including asset side funding, liability side funding, and off-balance sheet funding.
- (2) After the OCC has advised the Bank that it does not take supervisory objection to the liquidity program required by this Article, the Board shall immediately implement, and shall thereafter ensure adherence to its terms.

#### Article IV

#### **COMMUNITY DEVELOPMENT INVESTMENTS**

(1) Within sixty (60) days of this Order, the Board shall prepare and submit for a prior written determination, a plan to reduce and maintain the Bank's direct and indirect investments in Community Development projects (as recorded using Generally Accepted

Accounting Principles "GAAP") to no more than fifteen percent (15%) of the Bank's capital and surplus as defined in 12 C.F.R. § 24.2(b). The plan shall require definitive annual reductions that correlate to the Bank's capital and surplus and shall not extend beyond five years from the date of this Order.

(2) Upon receiving a written determination of no supervisory objection from the Assistant Deputy Comptroller, the Board shall immediately implement and thereafter ensure adherence to the plan required by Paragraph (1) of this Article.

#### Article V

## COMMERCIAL REAL ESTATE RISK MANAGEMENT

- (1) Within sixty (60) days of this Order, the Board shall prepare and submit to the Assistant Deputy Comptroller for a prior written determination of no supervisory objection, a written program (including appropriate revisions to policies and procedures) designed to manage the risk in the Bank's commercial real estate ("CRE") loan portfolio in accordance with the guidelines in OCC Bulletin 2006-46, Concentration in Commercial Real Estate Lending, Sound Risk Management Practices (dated December 6, 2006) and the Commercial Real Estate and Construction Lending, A-CRE, of the *Comptroller's Handbook*. The written CRE program shall, at a minimum, include:
  - (a) the establishment of an overall CRE reduction strategy that includes CRE concentration limits stratified by type, locality and other meaningful measures supported by written analysis;
  - (b) monthly monitoring of concentration reports that stratify the CRE portfolio by product type, locality and other meaningful measures;

- strategies and procedures to manage and reduce CRE concentrations to conform with established limits set in Subparagraph (a) of this Article;
- (d) portfolio-level multi-factor stress testing and/or sensitivity analysis to quantify the impact of changing economic conditions on asset quality, earnings, and capital;
- significant individual loan stress testing and/or sensitivity analysis to quantify the impact of changing economic conditions on asset quality, earnings, and capital;
- (f) the establishment of Loan Policy CRE underwriting standards by CREtype that include specific requirements relating to:
  - (i) maximum loan amount and maturity by type of property;
  - (ii) approval authorizations;
  - (iii) minimum file documentation and analysis;
  - (iv) minimum requirements for initial investment and maintenance of hard equity;
  - (v) minimum standards for borrower net worth, property cash flow/debt service, collateral coverage, and guarantor support;
  - (vi) the performance of global cash flow analysis to evaluate the repayment ability of borrowers with multiple projects;
  - (vii) standards for ensuring a complete and accurate assessment of guarantor support;
  - (viii) standards for ensuring that CRE loans have appropriate minimum loan covenants:

- (ix) minimum standards for the acceptability for using, and defined limits for soft cost and/or interest reserve financing;
- (x) maximum amortization periods and minimum principal curtailment for CRE and construction projects that are not meeting original projections; and
- (xi) procedures for loan closing and disbursement processes, including the supervised disbursement of construction loan proceeds;
- (g) requirements to ensure participations purchased are consistent with sound banking practices, guidelines set forth in Banking Circular 181 (Revised), dated August 2, 1984, and the requirements of 12 C.F.R. Part 34;
- (h) maintenance of proper collateral margins in loans made for the purpose of constructing or developing real estate, including but not limited to, procedures for ensuring that:
  - (i) periodic, meaningful, well-documented, inspections are performed on all construction projects;
  - (ii) draw requests are advanced in accordance with construction progress and budget;
  - (iii) documentation is maintained of project completion versus amount advanced;
  - (iv) lien waivers are obtained from contractors and sub-contractors; and
  - (v) borrower's hard equity is tracked by project;

- requirements for periodic reviews of borrowers and loans not to exceed
  one year that include credit reviews and analysis of operating statements,
   rent rolls, and guarantor financial condition as applicable;
- (j) standards for when CRE loan policy exceptions are appropriate, what factors should exist to mitigate exceptions, and how the level and trend of exceptions should be documented, tracked and reported to the Board;
- (k) standards for appraisal ordering and review processes in accordance with Article VI; and
- (l) standards to ensure CRE loans are appropriately risk rated in accordance with Article VII.
- (2) Upon receiving a written determination of no supervisory objection from the Assistant Deputy Comptroller, the Board shall immediately implement and thereafter ensure adherence to the program, policies and procedures required by this Article.

## Article VI

#### APPRAISAL AND EVALUATION PROCESS

- (1) Within sixty (60) days of this Order, the Board shall revise, adopt, implement and thereafter ensure Bank adherence to a written policy designed to ensure the Bank obtains real estate appraisals and evaluations in compliance with USPAP, 12 C.F.R. Part 34, Advisory Letter 2003-9, and OCC Bulletin 2005-6, to include at a minimum:
  - (a) the required use of a standard appraisal form for ordering all appraisals;
  - (b) the ordering of appraisals, independent of the lending function;
  - (c) the use of Board approved appraisers only;

- (d) the establishment and implementation of a policy requiring a meaningful review, independent of the lender, of all appraisals to include analysis commensurate with the type, size and complexity of the property being appraised; and
- (e) the establishment of a tickler system for tracking appraisals ordered, received, returned, and reviewed.
- (2) A copy of the policy developed pursuant to this Article shall be forwarded to the Assistant Deputy Comptroller within five (5) days of its adoption by the Board.

#### Article VII

## CREDIT RISK RATINGS AND NONACCRUAL RECOGNITION

- (1) Within sixty (60) days of this Order, the Board shall develop, implement, and thereafter ensure adherence to a program designed to identify and record the Bank's loan portfolio risk, to include, at a minimum, provisions requiring that:
  - (a) the Bank's loans and other assets are appropriately and timely risk rated and charged off by the lending officers using a loan grading system that is based upon current facts, existing repayment terms and that is consistent with the guidelines set forth in Rating Credit Risk, A-RCR, of the *Comptroller's Handbook*;
  - (b) the Bank's loans and other assets are timely placed on nonaccrual by the lending officers in accordance with the guidelines set forth in the Call Report;
  - (c) loan officers appropriately and timely risk rate and/or place loans on nonaccrual; and

- (d) loan officer failure to properly risk rate and/or place loans on nonaccrual is considered in periodic performance reviews and compensation.
- (2) A copy of the program developed pursuant to this Article shall be forwarded to the Assistant Deputy Comptroller within five (5) days of its adoption by the Board.

#### Article VIII

## **EXTERNAL LOAN REVIEW**

- (1) The Board shall employ a qualified consultant to perform independent reviews of the Bank's loan portfolio at least semi-annually to assure the timely identification and categorization of problem credits.
- (2) The scope of the engagement with the loan review consultant shall provide for a written report to be filed with the Board after each review and shall use a loan and lease grading system consistent with the guidelines set forth in Rating Credit Risk, A-RCR, of the Comptroller's Handbook.

#### Article IX

#### PROBLEM LOAN MANAGEMENT

- (1) Effective as of the date of this Order, the Board shall take immediate and continuing action to protect its interest in those assets criticized in the ROE, in any subsequent Report of Examination, by internal or external loan review, or in any list provided to management by the National Bank Examiners during any examination.
- (2) Within sixty (60) days of this Order, the Board shall prepare and submit to the Assistant Deputy Comptroller for a prior written determination of no supervisory objection, a written program (including appropriate revisions to policies and procedures) designed to eliminate the basis for criticism of the Bank's criticized assets, to include at a minimum:

- (a) the designation or retention of appropriate staff to assume loan workout responsibilities;
- (b) standards to distinguish assets that should be managed by loan workout staff from assets that should be managed by the originating loan officer;
- (c) measures to ensure assets assigned to lending officers are managed to the standards expected of loan workout personnel;
- (d) the monthly submission and review of problem asset reports for all criticized credit relationships totaling \$250,000 or above, that require, at a minimum, analysis and documentation of the following:
  - (i) an identification of the expected sources of repayment and an analysis of their adequacy;
  - (ii) the appraised value of supporting collateral and the position of the Bank's lien on such collateral where applicable as well as other necessary documentation to support the collateral valuation;
  - (iii) an analysis of current and satisfactory credit information, including cash flow analysis where loans are to be repaid from operations;
  - (iv) the proposed action to eliminate the basis of criticism and the time frame for its accomplishment;
  - (v) trigger dates for positive borrower actions or for loan officers to reassess the strategy and enact collection plans;
  - (vi) a determination of whether the loan is impaired and the amount of the impairment, consistent with FASB Statement of Financial

- Accounting Standards No. 114, Accounting by Creditors for Impairment of a Loan; and
- (vii) for criticized relationships of \$250,000 or above that were made for the purpose of constructing or developing CRE, the reports shall also include:
  - (A) the initial scheduled maturity date of the loan, number of extensions and/or renewals, and current maturity date;
  - (B) project development status;
  - (C) a comparison of development costs to the budgeted amount;
  - (D) a comparison of sales activity to the original sales projections;
  - (E) amount of initial interest reserve and the amount of any subsequent additions to the reserve;
  - (F) an assessment of the borrower's global cash flow;
  - (G) an assessment of any guarantor's global cash flow; and
  - (H) any other significant information relating to the project.
- (3) Effective as of the date of this Order, the Bank may not extend credit, directly or indirectly, including renewals, extensions or capitalization of accrued interest, to a borrower whose loans or other extensions of credit are criticized in the ROE, in any subsequent Report of Examination, in any internal or external loan review, or in any list provided to management by the National Bank Examiners during any examination and whose aggregate loans or other extensions exceed \$250,000, unless each of the following conditions is met:

- (a) the Board or a designated committee thereof finds that the extension of additional credit is necessary to promote the best interests of the Bank and that prior to renewing, extending or capitalizing any additional credit, a majority of the Board or a designated committee thereof approves the credit extension and documents in writing, the reasons that such extension is necessary to promote the best interests of the Bank; and
- (b) the Board's formal plan to collect or strengthen the criticized asset will not be compromised by the extension of credit.
- (4) Upon receiving a written determination of no supervisory objection from the Assistant Deputy Comptroller, the Board shall immediately implement and thereafter ensure adherence to the program, policies and procedures required by this Article.

#### Article X

#### ALLOWANCE FOR LOAN AND LEASE LOSSES

(1) Within sixty (60) days of this Order, the Board shall adopt, implement, and thereafter ensure adherence to written policies and procedures for maintaining an adequate Allowance for Loan and Lease Losses ("Allowance") in accordance with Generally Accepted Accounting Principles ("GAAP"). The Allowance policies and procedures shall be consistent with the guidance set forth in the Federal Financial Institutions Examination Council's "Interagency Policy Statement on the Allowance for Loan and Lease Losses" dated December 13, 2006 (OCC Bulletin 2006-47), and July 20, 2001 (OCC Bulletin 2001-37), and shall at a minimum include:

- (a) procedures for determining whether a loan is impaired and measuring the amount of impairment, consistent with Statement of Financial Accounting Standards No. 114, Accounting by Creditors for Impairment of a Loan;
- (b) procedures for segmenting the loan portfolio and estimating loss on groups
   of loans, consistent with Statement of Financial Accounting Standards No.
   5, Accounting for Contingencies;
- (c) procedures for validating the Allowance methodology;
- (d) procedures to ensure that the estimation of credit losses considers the relevant qualitative and environmental factors, with particular focus on the following:
  - (i) trends in the Bank's internal risk ratings, delinquent and nonaccrual loans;
  - (ii) results of the Bank's external loan review;
  - (iii) concentrations of credit in the Bank;
  - (iv) present and prospective economic conditions; and
  - (v) experience, performance and sufficiency of the Bank's lending staff.
- (2) The program shall provide for a process for summarizing and documenting, for the Board's review and approval, the amount to be reported in the Call Reports for the Allowance. Any deficiency in the Allowance shall be remedied in the quarter it is discovered, prior to the filing of the Call Report, by additional provisions from earnings. Written documentation shall be maintained indicating the factors considered and conclusions reached by the Board in determining the adequacy of the Allowance.

(3) A copy of the program developed pursuant to this Article shall be forwarded to the Assistant Deputy Comptroller within five (5) days of its adoption by the Board.

#### Article XI

## **BOOKS AND RECORDS**

- (1) Within sixty (60) days of this Order, the Board shall take the necessary steps to ensure that the Bank's books and records are restored to a complete and accurate condition and comply with GAAP. Thereafter, the Board shall ensure that the Bank's books, records and Management Information Systems are maintained in a complete and accurate condition and comply with GAAP.
- (2) Within thirty (30) days of this Order, the Board shall review the following areas and make any necessary accounting or reporting corrections:
  - (a) derivative agreements with the parent, Pedcor Bancorp;
  - (b) Small Business Administration ("SBA") servicing asset, gain on sale income, and associated regulatory capital calculations;
  - (c) Other Real Estate Owned;
  - (d) loan participations with Bank affiliates;
  - (e) charge-offs related to the loan participations;
  - (f) put agreements with the parent; and
  - (g) securities that are being held to maturity.
- (3) Within sixty (60) days of this Order, the Board shall take the necessary steps to file amended Call Reports that reflect all of the accounting and reporting corrections described in the ROE as well as any other identified corrections, including but not limited to, those identified by the review required by Paragraph (2) of this Article.

- (4) Within sixty (60) days of this Order, the Board shall develop, implement, and thereafter ensure Bank adherence to a written program of comprehensive accounting policies and procedures, to include at a minimum:
  - (a) detailed guidance and/or the development of templates for ensuring compliance with complex accounting pronouncements that include, but are not limited to, Statements of Financial Accounting Standards
     ("SFAS") 91, SFAS 114, SFAS 133, SFAS 140, SFAS 156, and SFAS 157;
  - (b) guidelines to ensure that the Bank's books and records are kept in accordance with GAAP and that compliance is maintained with all regulatory reporting requirements, with particular emphasis on the following areas:
    - (i) derivative agreements with the parent, Pedcor Bancorp;
    - (ii) SBA servicing asset, gain on sale income, and associated regulatory capital calculations;
    - (iii) Other Real Estate Owned;
    - (iv) loan participations with Bank affiliates;
    - (v) charge-offs related to the loan participations;
    - (vi) put agreements with the parent; and
    - (vii) securities that are being held to maturity; and
  - (c) the performance of monthly analytical review of all significant accounts.
- (5) Within sixty (60) days of this Order, the Board shall take the necessary steps to ensure that the Bank has sufficient accounting management and staff with adequate bank

regulatory experience to ensure compliance with GAAP and the program developed pursuant to this Article.

(6) A copy of the program developed pursuant to this Article shall be forwarded to the Assistant Deputy Comptroller within five (5) days of its adoption by the Board.

#### Article XII

## **AFFILIATE TRANSACTIONS**

- (1) Effective as of the date of this Order, the Bank shall not, directly or indirectly, pay money or its equivalent to or for the benefit of, or extend credit in any form to or for the benefit of, its affiliates, or transfer assets between the Bank and its affiliates, or enter into or engage in any transaction that obligates the Bank to do the same, unless:
  - (a) the Board has conducted an independent review of the action, that is documented in writing; and
  - (b) the Board has determined in writing that it is advantageous for the Bank to engage in such action, that the action complies with all applicable Bank policies, laws, rules, regulations, and Comptroller's issuances, including, but not limited to 12 C.F.R. Part 223, and is accounted for in accordance with GAAP.
- (2) For purposes of this Order, "affiliate" shall have the meaning set forth in 12 C.F.R. § 223.2(a) as if the Bank were a member bank, provided that any subsidiary of the Bank shall be considered an affiliate of the Bank.
- (3) The following transfers shall be excluded from the requirement contained in Paragraph (1) of this Article:

- (a) the deposit or withdrawal of any funds in the normal course of business from any demand deposit account held by the Bank for the benefit of any affiliate; and
- (b) the payment or receipt of funds related to any Interest Rate Protection

  Agreement that existed on or before September 30, 2008.
- (4) Within thirty (30) days of this Order, the Board shall perform a comprehensive review of all of its derivative contracts and their associated documentation, reporting and accounting to determine whether the Bank has complied with its Derivative Policy, 12 C.F.R. Part 223, and GAAP. Upon completion of the review, the Board shall take the necessary steps to ensure that the Bank corrects any deficiencies in reporting or documentation, including those deficiencies identified in the ROE, and files amended Call Reports as necessary.

#### Article XIII

#### **BOARD OVERSIGHT**

- (1) Within thirty (30) days of this Order, the Board shall develop, adopt, and thereafter adhere to a written policy designed to ensure that management effectively addresses adverse findings contained in compliance reviews, audits, and examinations. The policy shall include, at a minimum:
  - (a) a requirement that management responds to audit, compliance, and regulatory criticisms with a written action plan that contains:
    - (i) corrective actions to be taken;
    - (ii) deadlines for taking the corrective action; and
    - (iii) the individual responsible for making the corrective action;

- (b) formal review and approval by the Board of management's proposed response;
- (c) a tracking system that will ensure that applicable criticisms are reported to the Board and corrected in timely manner; and
- (d) retention in the Bank's books and records of:
  - (i) all written responses to audit, compliance, and regulatory criticisms; and
  - (ii) documentation of Board approval of the written responses.
- (2) A copy of the policy developed pursuant to this Article shall be forwarded to the Assistant Deputy Comptroller within five (5) days of its adoption by the Board.

### Article XIV

#### **CLOSING**

- (1) Although the Bank is required to submit certain proposed actions and programs for the review or prior written determination of no supervisory objection of the Deputy Comptroller, the Board has the ultimate responsibility for proper and sound management of the Bank and the completeness and accuracy of the Bank's books and records.
- (2) If, at any time, the Comptroller deems it appropriate in fulfilling the responsibilities placed upon him by the several laws of the United States to undertake any action affecting the Bank, nothing in this Order shall in any way inhibit, estop, bar or otherwise prevent the Comptroller from so doing.
- (3) The provisions of this Order shall remain effective and enforceable, except to the extent that, and until such time as, any provisions of this Order shall have been amended, suspended, waived, or terminated in writing by the Comptroller.

- (4) In each instance in this Order in which the Bank or the Board is required to ensure implementation of or adherence to, or to undertake to perform, an obligation of the Bank, the Board shall:
  - (a) Authorize and adopt such actions on behalf of the Bank as may be necessary or appropriate for the Bank to perform its obligations under this Order;
  - (b) Require the timely reporting by Bank management of such actions directed by the Board to be taken under the terms of this Order;
  - (c) Follow up on any non-compliance with such actions in a timely and appropriate manner; and
  - (d) Require corrective action be taken in a timely manner for any noncompliance with such actions.
- (5) This Order is intended to be, and shall be construed to be, a final order issued pursuant to 12 U.S.C. § 1818(b), and expressly does not form, and may not be construed to form, a contract binding the Comptroller or the United States.
- (6) The terms of this Order, including this paragraph, are not subject to amendment or modification by any extraneous expression, prior agreements or prior arrangements between the parties, whether oral or written.

**IN TESTIMONY WHEREOF**, the undersigned, authorized by the Comptroller, has hereunto set his hand on behalf of the Comptroller.

/s/	2/12/09
Steven J. Vander Wal	Date
Assistant Deputy Comptroller	

Southern California – South Field Office

## UNITED STATES OF AMERICA DEPARTMENT OF THE TREASURY COMPTROLLER OF THE CURRENCY

In the Matter of:		
International City Bank	AA-WE-08-74	
Long Beach, California		

# STIPULATION AND CONSENT TO THE ISSUANCE OF A CONSENT ORDER

The Comptroller of the Currency of the United States of America ("Comptroller") intends to initiate cease and desist proceedings against the International City Bank, Long Beach, California ("Bank"), pursuant to 12 U.S.C. § 1818(b) through the issuance of a Notice of Charges for an Order to Cease and Desist for: unsafe and unsound banking practices relating to the supervision of the affairs of the Bank.

The Bank, in the interest of compliance and cooperation, consents to the issuance of a Consent Order, dated February 12, 2009 (the "Order");

In consideration of the above premises, the Comptroller, through his authorized representative, and the Bank, through its duly elected and acting Board of Directors, hereby stipulate and agree to the following:

#### ARTICLE I

#### Jurisdiction

- (1) The Bank is a national banking association chartered and examined by the Comptroller pursuant to the National Bank Act of 1864, as amended, 12 U.S.C. § 1 et seq.
- (2) The Comptroller is "the appropriate Federal banking agency" regarding the Bank pursuant to 12 U.S.C. §§ 1813(q) and 1818(b).

(3) The Bank is an "insured depository institution" within the meaning of 12 U.S.C. § 1818(b)(1).

#### ARTICLE II

#### Agreement

- (1) The Bank, without admitting or denying any wrongdoing, hereby consents and agrees to the issuance of the Order by the Comptroller.
- (2) The Bank further agrees that said Order shall be deemed an "order issued with the consent of the depository institution" as defined in 12 U.S.C. § 1818(h)(2), and consents and agrees that said Order shall become effective upon its issuance and shall be fully enforceable by the Comptroller under the provisions of 12 U.S.C. § 1818(i). Notwithstanding the absence of mutuality of obligation, or of consideration, or of a contract, the Comptroller may enforce any of the commitments or obligations herein undertaken by the Bank under his supervisory powers, including 12 U.S.C. § 1818(i), and not as a matter of contract law. The Bank expressly acknowledges that neither the Bank nor the Comptroller has any intention to enter into a contract.
- (3) The Bank also expressly acknowledges that no officer or employee of the Comptroller has statutory or other authority to bind the United States, the U.S. Treasury Department, the Comptroller, or any other federal bank regulatory agency or entity, or any officer or employee of any of those entities to a contract affecting the Comptroller's exercise of his supervisory responsibilities.

# ARTICLE III

# Waivers

- (1) The Bank, by signing this Stipulation and Consent, hereby waives:
  - (a) the issuance of a Notice of Charges pursuant to 12 U.S.C. § 1818(b);
  - (b) any and all procedural rights available in connection with the issuance of the Order;
  - (c) all rights to a hearing and a final agency decision pursuant to 12 U.S.C. § 1818(i), 12 C.F.R. Part 19
  - (d) all rights to seek any type of administrative or judicial review of the Order; and
  - (e) any and all rights to challenge or contest the validity of the Order.

# ARTICLE IV

# Other Action

(1) The Bank agrees that the provisions of this Stipulation and Consent shall not inhibit, estop, bar, or otherwise prevent the Comptroller from taking any other action affecting the Bank if, at any time, it deems it appropriate to do so to fulfill the responsibilities placed upon him by the several laws of the United States of America.

IN TESTIMONY WHEREOF, the undersigned, authorized by the Comptroller as his representative, has hereunto set his hand on behalf of the Comptroller.

/s/	2/12/09			
Steven J. Vander Wal Assistant Deputy Comptroller Southern California – South Field Office	Date			
IN TESTIMONY WHEREOF, the unde	rsigned, as the duly elected and acting Board of			
Directors of the Bank, have hereunto set their han	ds on behalf of the Bank.			
/s/	2/12/09			
F. King Alexander	Date			
/s/	2/12/09			
Bruce A. Cordingley	Date			
/s/	2/12/09			
N. Jack Dilday	Date			
/s/	2/12/09			
Jane J. Netherton	Date			
/s/	2/12/09			
Beverly O'Neill	Date			
·				
<u>/s/</u>	2/12/09			
Stephen R. Oettinger	Date			
/s/	2/12/09			
Gerald K. Pedigo	Date			
/s/	2/12/09			
Jean Bixby Smith	Date			
/s/	2/12/09			

Date

James J. Sullos, Jr.

# **EXHIBIT B**

#### SUPERVISORY AGREEMENT

This Supervisory Agreement (Agreement) is made this 13th day of August, 2010, by and through the Board of Managers (Board) of Pedcor Financial, LLC, Carmel, Indiana, OTS Docket No. H3598 (Holding Company) and the Office of Thrift Supervision (OTS), acting by and through its Regional Director for the Central Region (Regional Director).

WHEREAS, the OTS, pursuant to 12 U.S.C. § 1818, has the statutory authority to enter into and enforce supervisory agreements to ensure the establishment and maintenance of appropriate safeguards in the operation of the entities it regulates; and

WHEREAS, the Holding Company is subject to examination, regulation and supervision by the OTS;

WHEREAS, based on its November 9, 2009 examination of the enterprise consisting of the Holding Company and the Holding Company's direct and indirect subsidiaries, Pedcor Financial Bancorp, Carmel, Indiana, OTS Docket No. H4257 (Mid-Tier Holding Company), and Fidelity Federal Bancorp, Evansville, Indiana, OTS Docket No. H2204 (First-Tier Holding Company), the OTS finds that the Holding Company has engaged in unsafe or unsound practices in conducting its consolidated operations; and

WHEREAS, in furtherance of their common goal to ensure that the Holding Company addresses the unsafe or unsound practices identified by the OTS in the November 9, 2009 Report of Examination, the Holding Company and the OTS have mutually agreed to enter into this Agreement.

**NOW THEREFORE**, in consideration of the above premises, it is agreed as follows:

Pedcor Financial, LLC Supervisory Agreement Page 1 of 9

#### Capital Plan.

- 1. By October 31, 2010, the Holding Company shall submit to the Regional Director a written plan for enhancing the consolidated capital of the Holding Company (Capital Plan). The Capital Plan shall cover the period beginning with the quarter starting January 1, 2011 through the quarter ending December 31, 2012. At a minimum, the Capital Plan shall include:
  - (a) establishment of a minimum tangible capital ratio of tangible equity capital to total tangible assets commensurate with the Holding Company's consolidated risk profile;
  - (b) capital preservation and enhancement strategies with specific time frames to achieve and maintain the Board-established minimum tangible equity capital ratios;
  - (c) operating strategies to achieve net income levels that will result in adequate debt service throughout the term of the Capital Plan;
  - (d) contingency plans to provide capital support to the Mid-Tier Holding Company and First-Tier Holding Company based on an assessment of the risk profile of the activities of the consolidated Holding Company under various stress scenarios;
  - (e) quarterly cash flow projections for the Holding Company on a stand alone basis for the period covered by the Capital Plan that identify both the sources of funds and the expected uses of funds;
  - (f) detailed scenarios to stress-test the consolidated minimum capital targets and debt service coverage based on continuing operating results, economic conditions and risk profile of consolidated assets; and

- (g) identification of all relevant assumptions made in formulating the Capital Plan and a requirement that documentation supporting such assumptions be retained by the Holding Company.
- 2. Upon receipt of written notification from the Regional Director that the Capital Plan is acceptable, the Holding Company shall implement and adhere to the Capital Plan. A copy of the Capital Plan shall be provided to the Regional Director within five (5) days after Board approval.
- 3. Any material modifications<sup>1</sup> to the Capital Plan shall receive the prior written non-objection of the Regional Director. The Holding Company shall submit proposed material modifications to the Regional Director at least forty-five (45) days prior to implementation.

# Capital Plan Variance Reports.

- 4. Within forty-five (45) days after the end of each quarter, after implementation of the Capital Plan, the Board shall review quarterly variance reports on the Holding Company's compliance with the Capital Plan (Variance Reports). The Variance Report shall:
  - (a) identify variances in the Holding Company's actual performance during the preceding quarter as compared to the projections set forth in the Capital Plan;
  - (b) contain an analysis and explanation of identified variances; and
  - (c) discuss the specific measures taken or to be taken by the Holding Company to address identified variances.
- 5. A copy of each Variance Report shall be provided to the Regional Director within five(5) days after Board review.

<sup>&</sup>lt;sup>1</sup> A modification shall be considered material under this Paragraph if the Holding Company: (a) plans to engage in any activity that is inconsistent with the Capital Plan; (b) plans to exceed the level of any activity contemplated in the Capital Plan by more than ten percent (10%); or (c) fails to meet target amounts established in the Capital Plan by more than ten percent (10%).

# **Dividends and Capital Distributions.**

6. Effective immediately, the Holding Company shall not declare or pay any cash dividends or other capital distributions or purchase, repurchase or redeem or commit to purchase, repurchase, or redeem any Holding Company equity stock without the prior written non-objection of the Regional Director. The Holding Company shall submit its written request for non-objection to the Regional Director at least forty-five (45) days prior to the anticipated date of the proposed dividend, capital distribution, or stock transaction. The written request for such notice of non-objection shall: (a) contain current and pro forma projections regarding the Holding Company's capital, asset quality, and earnings; and (b) address compliance with the Capital Plan required by Paragraph 1 of this Agreement.

#### Debt Limitations.

7. Effective immediately, the Holding Company shall not: incur, issue, renew, redeem, or rollover any debt, increase any current lines of credit, or otherwise incur any additional debt without receiving the prior written non-objection of the Regional Director. All written requests to the Regional Director shall include, at a minimum: a statement regarding the purpose of the debt; a copy of the debt agreement; the planned source(s) for debt repayment; and an analysis of the cash flow resources available to meet such debt repayment. The Holding Company's written request for non-objection shall be submitted to the Regional Director at least forty-five (45) days prior to the anticipated date of the proposed debt issuance, renewal, redemption, or rollover; the proposed increase in any current lines of credit; or any other incurrence of additional debt.

<sup>&</sup>lt;sup>2</sup> For purposes of this Paragraph, the term "debt" includes, but is not limited to: loans, bonds, cumulative preferred stock, hybrid capital instruments such as subordinated debt or trust preferred securities, and guarantees of debt; and does not include: liabilities that are incurred in the ordinary course of business to acquire goods and services and that are normally recorded as accounts payable or accruals under generally accepted accounting principles.

# **Conflict of Interest Policy.**

- 8. Within ninety (90) days, the Holding Company shall adopt, implement, and thereafter adhere to a written, comprehensive conflict of interest policy (Conflict of Interest Policy) applicable to the Holding Company's directors, principal shareholders, and executive officers (Insiders) and related interests (Related Interests) of such Insiders as defined by 12 C.F.R. Part 215. The Conflict of Interest Policy, in addition to defining a conflict of interest, shall address:
  - (a) avoidance of conflicts of interest and breaches of fiduciary duty, and the appearance of conflicts of interest by Insiders and Related Interests;
  - (b) involvement in the Holding Company's transaction approval process by Insiders and Related Interests that may benefit directly or indirectly from a Holding Company's decision to enter into a transaction;
  - (c) disclosure of actual and potential conflicts of interest to the Board and periodic disclosure of Related Interests as required by 12 C.F.R. Part 215;
  - (d) requirements for arms-length dealing by the Holding Company, Mid-Tier Holding Company, and First-Tier Holding Company in any transactions involving Insiders and/or Related Interests;
  - (e) a requirement that all transactions among the Holding Company and its direct or indirect subsidiaries are conducted in accordance with the applicable written agreement and are recorded accurately on the books and records of each entity;
  - (f) disclosure of any Insider's or Related Interest's interest in the business of a borrower, vendor, independent contractor, supplier, or customer of the Holding Company; and
  - (g) restrictions on and disclosure of receipt of anything of value received by Insiders

or Related Interests, directly or indirectly, from borrowers, vendors, independent contractors, suppliers, or customers of the Holding Company.

- Upon adoption by the Board, a copy of the Conflict of Interest Policy shall be forwarded to the Regional Director.
- 10. The Board shall ensure that the Holding Company has processes, personnel, and control systems to ensure implementation of and adherence to its Conflict of Interest Policy.

# Golden Parachute Payments.

11. Effective immediately, the Holding Company shall not make any golden parachute payment<sup>3</sup> unless, with respect to such payment, the Association has complied with the requirements of 12 C.F.R. Part 359.

# Directorate and Management Changes,

12. Effective immediately, the Holding Company shall comply with the prior notification requirements for changes in directors and Senior Executive Officers<sup>4</sup> set forth in 12 C.F.R. Part 563, Subpart H.

#### Effective Date.

13. This Agreement is effective on the Effective Date as shown on the first page.

#### Duration.

14. This Agreement shall remain in effect until terminated, modified or suspended, by written notice of such action by the OTS, acting by and through its authorized representatives.

# Time Calculations.

15. Calculation of time limitations for compliance with the terms of this Agreement run from the Effective Date and shall be based on calendar days, unless otherwise noted.

<sup>&</sup>lt;sup>3</sup> The term "golden parachute payment" is defined at 12 C.F.R. § 359.1(f).

<sup>&</sup>lt;sup>4</sup> The term "Senior Executive Officer" is defined at 12 C.F.R. § 563.555.

#### Submissions and Notices.

- 16. All submissions to the OTS that are required by or contemplated by the Agreement shall be submitted within the specified timeframes.
- 17. Except as otherwise provided herein, all submissions, requests, communications, consents or other documents relating to this Agreement shall be in writing and sent by first class U.S. mail (or by reputable overnight carrier, electronic facsimile transmission or hand delivery by messenger) addressed as follows:

# (a) To the OTS:

Regional Director
Office of Thrift Supervision
One South Wacker Drive, Suite 2000
Chicago, Illinois 60606
Facsimile: (312) 917-5001

# (b) To the Holding Company:

Chairman of the Board Pedcor Financial, LLC 770 3<sup>rd</sup> Avenue, SW Carmel, Indiana 46032 Facsimile: (317) 218-2665

# No Violations Authorized.

18. Nothing in this Agreement shall be construed as allowing the Holding Company, its Board, officers or employees to violate any law, rule, or regulation.

# OTS Authority Not Affected.

19. Nothing in this Agreement shall inhibit, estop, bar or otherwise prevent the OTS from taking any other action affecting the Holding Company if at any time the OTS deems it appropriate to do so to fulfill the responsibilities placed upon the OTS by law.

MF RCV'D Tuesday, June 14, 2011 4:18 PM

# Other Governmental Actions Not Affected.

20. The Holding Company acknowledges and agrees that its execution of the Agreement is solely for the purpose of resolving the matters addressed herein, consistent with Paragraph 19 above, and does not otherwise release, discharge, compromise, settle, dismiss, resolve, or in any way affect any actions, charges against, or liability of the Holding Company that arise pursuant to this action or otherwise, and that may be or have been brought by any governmental entity other than the OTS.

# Miscellaneous.

- 21. The laws of the United States of America shall govern the construction and validity of this Agreement.
- 22. If any provision of this Agreement is ruled to be invalid, illegal, or unenforceable by the decision of any Court of competent jurisdiction, the validity, legality, and enforceability of the remaining provisions hereof shall not in any way be affected or impaired thereby, unless the Regional Director in his or her sole discretion determines otherwise.
- 23. All references to the OTS in this Agreement shall also mean any of the OTS's predecessors, successors, and assigns.
- 24. The section and paragraph headings in this Agreement are for convenience only and shall not affect the interpretation of this Agreement.
- 25. The terms of this Agreement represent the final agreement of the parties with respect to the subject matters thereof, and constitute the sole agreement of the parties with respect to such subject matters.

Pedcor Financial, LLC Supervisory Agreement Page 8 of 9

# **Enforceability of Agreement.**

26. This Agreement is a "written agreement" entered into with an agency within the meaning and for the purposes of 12 U.S.C. § 1818.

# Signature of Managers/Board Resolution.

27. Each Manager signing this Agreement attests that he or she voted in favor of a Board Resolution authorizing the consent of the Holding Company to the issuance and execution of the Agreement. This Agreement may be executed in counterparts by the managers after approval of execution of the Agreement at a duly called board meeting. A copy of the Board Resolution authorizing execution of this Agreement shall be delivered to the Regional Director along with the executed original(s) of this Agreement.

WHEREFORE, the OTS, acting by and through its Regional Director, and the Board of the Holding Company, hereby execute this Agreement.

PEDCOR FINANCIAL, LLC Carmel, Indiana	Accepted by: Office of Thrift Supervision			
/s/ Bruce A. Cordingley, Manager	By: /s/ Daniel T. McKee Regional Director, Central Region			
/s/				
Gerald K. Pedigo, Manager				

# **EXHIBIT C**

#### SUPERVISORY AGREEMENT

This Supervisory Agreement (Agreement) is made this 13th day of August, 2010 by and through the Board of Directors (Board) of United Fidelity Bank, F.S.B., Evansville, Indiana, OTS Docket No. 03676 (Association) and the Office of Thrift Supervision (OTS), acting by and through its Regional Director for the Central Region (Regional Director);

WHEREAS, the OTS, pursuant to 12 U.S.C. § 1818, has the statutory authority to enter into and enforce supervisory agreements to ensure the establishment and maintenance of appropriate safeguards in the operation of the entities it regulates; and

WHEREAS, the Association is subject to examination, regulation and supervision by the OTS; and

WHEREAS, based on its examination of the Association, the OTS finds that the Association has engaged in unsafe or unsound practices and/or violations of law or regulation; and

WHEREAS, in furtherance of their common goal to ensure that the Association addresses the unsafe or unsound practices and/or violations of law or regulation identified by the OTS in the October 19, 2009 Report of Examination (2009 ROE), the Association and the OTS have mutually agreed to enter into this Agreement.

WHEREAS, on August 13th, 2010, the Association's Board, at a duly constituted meeting, adopted a resolution (Board Resolution) that authorizes the Association to enter into this Agreement and directs compliance by the Association and its directors, officers, employees, and other institution-affiliated parties with each and every provision of this Agreement.

**NOW THEREFORE**, in consideration of the above premises, it is agreed as follows:

#### Transactions with Affiliates.

- 1. Effective immediately, the Association shall not engage in any new or amended transaction with an affiliate unless, with respect to each such transaction, the Association has complied with the notice requirements set forth in 12 C.F.R. § 563.41(c)(4), which shall include the information set forth in 12 C.F.R. § 563.41(c)(3). The Board shall ensure that any transaction with an affiliate for which notice is submitted pursuant to this Paragraph, complies with the requirements of 12 C.F.R. § 563.41 and Regulation W, 12 C.F.R. Part 223.
- 2. Within sixty (60) days, the Association shall take specific steps to resolve the affiliate transaction violations identified in the 2009 ROE and to comply with the express terms and conditions of each written agreement covering a derivative transaction with an affiliate.
- 3. Within sixty (60) days, the Association shall adopt a written policy to comply with the requirements of 12 C.F.R. § 563.41 (Affiliate Transactions Policy). The Affiliate Transactions Policy shall include, at a minimum:
  - (a) a provision for training appropriate Association personnel and members of the Board at least annually regarding all aspects of Section 563.41 and Regulation W, 12 C.F.R. Part 223;
  - (b) a process to identify the Association's affiliates and continually update such information;
  - (c) a process to identify all of the Association's affiliate transactions as defined in 12 C.F.R. § 563.41 and non-affiliate transactions that benefit an affiliate as defined in 12 C.F.R. § 223.16(a);
  - (d) procedures for independent annual review of the Association's compliance with the contractual terms of each affiliate transaction and confirmation that each affiliate

transaction is accurately recorded on the books of the Association; and

(e) a requirement for adequate, centralized records of all transactions covered by the Affiliate Transactions Policy in a form and manner that will enable easy, independent review.

# Asset Quality.

- 4. By September 30, 2010, the Association shall develop a written specific workout plan (Asset Workout Plan) for each adversely classified asset or group of such classified assets to any one borrower or loan relationship in the amount of five hundred thousand dollars (\$500,000) or greater.
- 5. Within forty-five (45) days after the end of each quarter, beginning with the quarter ending September 30, 2010, the Association shall submit a quarterly written asset status report (Quarterly Asset Report) to the Board. The Board's review of the Quarterly Asset Report shall be documented in the Board meeting minutes. The Quarterly Asset Report shall include, at a minimum:
  - (a) the current status of all Asset Workout Plans;
  - (b) the ratio of classified assets to Tier 1 (Core) capital plus allowance for loan and lease losses (ALLL);
  - (c) a comparison of classified assets at the current quarter end with the preceding quarter; and
  - (d) a discussion of the actions taken during the preceding quarter to reduce the Association's level of classified assets.

6. Within forty-five (45) days after the end of each quarter, beginning with the quarter ending September 30, 2010, a copy of the Quarterly Asset Report shall be provided to the Regional Director.

#### Restriction on Lending to Classified Borrowers.

- 7. Effective immediately, the Association shall not extend, directly or indirectly, without prior written Regional Director non-objection any additional credit to, or for the benefit of, any borrower who has a loan or other extension of credit from the Association that has been charged off or classified, in whole or in part, as a "Loss" and is uncollected. The Association's expenses incurred in connection with its real estate owned (REO), including in-substance foreclosures, are not covered by this Paragraph.
- 8. Effective immediately, the Association shall not make any additional extensions of credit, directly or indirectly, to any borrower whose loans are adversely classified as "Substandard" unless prior to extending additional credit pursuant to this Paragraph, whether in the form of a renewal, extension, or further advance of funds, such additional credit shall be approved by the Board, or a designated committee thereof, who shall certify in writing:
  - (a) why the extension of such credit is in the best interests of the Association;
  - (b) that an appropriate workout plan has been developed and will be implemented in conjunction with the additional credit to be extended; and
  - (c) that the signed certification shall be made a part of the minutes of the meeting of the Board or designated committee with a copy retained in the borrower's credit file.

#### Concentrations of Assets.

9. Within sixty (60) days, the Association shall revise its written program for identifying,

monitoring, and controlling risks associated with concentrations of assets (Asset Concentration Policy) to ensure that it addresses all corrective actions set forth in the 2009 ROE relating to concentrations of assets. The Asset Concentration Policy shall comply with all applicable laws, regulations and regulatory guidance and shall:

- (a) establish comprehensive credit concentration limits expressed as a percentage of Tier 1 (Core) Capital plus ALLL and document the appropriateness of such limits based on the Association's risk profile;
- (b) establish comprehensive non-credit asset concentration limits expressed as a percentage of Tier 1 (Core) Capital and document the appropriateness of such limits based on the Association's risk profile;
- establish stratification categories of the Association's concentrations of assets, such as real estate investments, multifamily Government National Mortgage Association (GNMA) securities, counterparty risk, and transactions with affiliates, and establish enhanced risk analysis, monitoring, and management for each stratification category;
- (d) contain specific review procedures and reporting requirements, including written reports to the Board, designed to identify, monitor, and control the risks associated with concentrations of assets and periodic market analysis for the various property types and geographic markets represented in its portfolio; and
- (e) contain a written action plan, including specific time frames, for bringing the Association into compliance with its concentration of assets limits.
- 10. A copy of the Asset Concentration Policy shall be provided to the Regional Director within five (5) days of adoption by the Board.

# Interest Rate Risk Management.

11. Within ninety (90) days, the Association shall address all corrective actions in the 2009 ROE related to the Association's interest rate risk (IRR) management, including measures to be taken to bring the Net Portfolio Value (NPV) ratios and sensitivity limits to within Board-approved policy limits without consideration of the affiliate derivative agreements.

#### Real Estate Investments.

- 12. Within sixty (60) days, the Association shall develop a real estate investment policy (REI Policy) to ensure that it addresses all corrective actions contained in the 2009 ROE concerning the Association's investment, directly or indirectly, in real estate. The REI Policy shall conform to all applicable laws, regulations and regulatory guidance and include procedures and guidelines covering:
  - (a) pre-purchase analysis of REI;
  - (b) return objectives;
  - (c) contractual requirements and considerations;
  - (d) valuation methodologies;
  - (e) appraisal standards;
  - (f) type and frequency of monitoring reports;
  - (g) REI portfolio concentration limits;
  - (h) permissible REI limits and types; and
  - (i) REI performance measurement criteria.
- 13. A copy of the REI Policy shall be provided to the Regional Director within five (5) days of adoption by the Board.

#### Business Plan.

- 14. By October 31, 2010, the Association shall submit to the Regional Director an updated business plan for the period beginning January 1, 2011 through December 31, 2012 (Business Plan) that is acceptable to the Regional Director and addresses all corrective actions set forth in the 2009 ROE. At a minimum, the Business Plan shall conform to applicable laws, regulations, and regulatory guidance and include:
  - (a) establishment of a minimum Tier 1 (Core) Capital Ratio and Total Risk-Based Capital Ratio commensurate with the Association's risk profile;
  - (b) detailed capital preservation and enhancement strategies with date specific narrative goals;
  - (c) plans to improve the Association's core earnings and increase core deposits throughout the term of the Business Plan;
  - (d) quarterly pro forma' financial projections (balance sheet, income statement, and statement of cash flows), including Tier 1 (Core) and Total Risk-Based Capital Ratios, for the period covered by the Business Plan; and
  - (e) identification of all relevant assumptions made in formulating the Business Plan and a requirement that documentation supporting such assumptions be retained by the Association.
- 15. Upon receipt of written notification from the Regional Director that the Business Plan is acceptable, the Association shall implement and adhere to the Business Plan. A copy of the Business Plan shall be provided to the Regional Director within five (5) days after Board approval.

- 16. Any material modifications<sup>1</sup> to the Business Plan shall receive the prior, written non-objection of the Regional Director. The Association shall submit proposed material modifications to the Regional Director at least forty-five (45) days prior to implementation.
- 17. By December 31, 2011, and each December 31st thereafter, while this Agreement is effective, the Business Plan shall be updated and submitted to the Regional Director pursuant to Paragraphs 14 through 16 above incorporating the Association's budget plan and profit projections for the next two (2) fiscal years taking into account any revisions to the Association's loan, investment and operating policies.

# **Business Plan Variance Reports.**

- 18. Within forty-five (45) days after the close of each quarter, after implementation of the Business Plan, the Board shall review written quarterly variance reports on the Association's compliance with the Business Plan (Variance Reports). The Variance Reports shall:
  - (a) identify variances in the Association's actual performance during the preceding quarter as compared to the projections set forth in the Business Plan;
  - (b) contain an analysis and explanation of identified variances; and
  - (c) discuss the specific measures taken or to be taken by the Association to address identified variances.
- 19. A copy of each Variance Report shall be provided to the Regional Director within five(5) days after review by the Board.

A modification shall be considered material under this Paragraph if the Association: (a) plans to engage in any activity that is inconsistent with the Business Plan; (b) plans to exceed the level of any activity contemplated in the Business Plan by more than ten percent (10%); or (c) fails to meet target amounts established in the Business Plan by more than ten percent (10%).

# **Dividends and Other Capital Distributions.**

20. Effective immediately, the Association shall not declare or pay dividends or make any other capital distributions, as that term is defined in 12 C.F.R. § 563.141, without receiving the prior written approval of the Regional Director in accordance with applicable regulations and regulatory guidance. The Association's written request for approval shall be submitted to the Regional Director at least thirty (30) days prior to the anticipated date of the proposed declaration, dividend payment or distribution of capital.

# Growth.

21. Effective immediately, the Association shall not increase its total assets during any quarter in excess of an amount equal to net interest credited on deposit liabilities during the prior quarter without the prior written non-objection of the Regional Director. The growth restriction imposed by this Paragraph shall remain in effect until the Regional Director reviews and approves the Association's Business Plan as required under Paragraph 15 of this Agreement.

# Directorate and Management Changes.

22. Effective immediately, the Association shall comply with the prior notification requirements for changes in directors and Senior Executive Officers<sup>2</sup> set forth in 12 C.F.R. Part 563, Subpart H.

# **Employment Contracts and Compensation Arrangements.**

23. Effective immediately, the Association shall not enter into any new contractual arrangement or renew, extend, or revise any contractual arrangement relating to compensation or benefits for any Senior Executive Officer or director of the Association, unless it first provides the Regional Director with not less than thirty (30) days prior written notice of the proposed

<sup>&</sup>lt;sup>2</sup> The term "Senior Executive Officer" is defined at 12 C.F.R. § 563.555.

transaction. The notice to the Regional Director shall include a copy of the proposed employment contract or compensation arrangement or a detailed, written description of the compensation arrangement to be offered to such Senior Executive Officer or director, including all benefits and perquisites. The Board shall ensure that any contract, agreement, or arrangement submitted to the Regional Director fully complies with the requirements of 12 C.F.R. Part 359, 12 C.F.R. §§ 563.39 and 563.161(b), and 12 C.F.R. Part 570 – Appendix A.

# Third Party Contracts.

24. Effective immediately, the Association shall not enter into any arrangement or contract with a third party service provider that is significant to the overall operation or financial condition of the Association<sup>3</sup> or outside the Association's normal course of business unless, with respect to each such contract, the Association has: (a) provided the Regional Director with a minimum of thirty (30) days prior written notice of such arrangement or contract and a written determination that the arrangement or contract complies with the standards and guidelines set forth in OTS Thrift Bulletin 82a; and (b) received written notice of non-objection from the Regional Director.

# Golden Parachute Payments.

25. Effective immediately, the Association shall not make any golden parachute payment<sup>4</sup> unless, with respect to such payment, the Association has complied with the requirements of 12 C.F.R. Part 359.

<sup>&</sup>lt;sup>3</sup> A contract will be considered significant to the overall operation or financial condition of the Association where the annual contract amount equals or exceeds two percent (2%) of the Association's total capital, where there is a foreign service provider, or where it involves information technology that is critical to the Association's daily operations without regard to the contract amount.

<sup>&</sup>lt;sup>4</sup> The term "golden parachute payment" is defined at 12 C.F.R. § 359.1(f).

#### Effective Date.

26. This Agreement is effective on the Effective Date as shown on the first page.

#### Duration.

27. This Agreement shall remain in effect until terminated, modified or suspended, by written notice of such action by the OTS, acting by and through its authorized representative.

#### Time Calculations.

28. Calculation of time limitations for compliance with the terms of this Agreement run from the Effective Date and shall be based on calendar days, unless otherwise noted.

# Submissions and Notices.

- 29. All submissions to the OTS that are required by or contemplated by the Agreement shall be submitted within the specified timeframes.
- 30. Except as otherwise provided herein, all submissions, requests, communications, consents or other documents relating to this Agreement shall be in writing and sent by first class U.S. mail (or by reputable overnight carrier, electronic facsimile transmission or hand delivery by messenger) addressed as follows:
  - (a) To: the OTS

Regional Director
Office of Thrift Supervision
One South Wacker Drive, Suite 2000
Chicago, Illinois 60606
Facsimile: (312) 917-5001

(b) To: the Association

Chairman of the Board United Fidelity Bank, F.S.B. 18 NW 4th Street Evansville, Indiana 47708 Facsimile: (812) 429-0542 MF RCV'D Tuesday, June 14, 2011 4:18 PM

#### No Violations Authorized.

31. Nothing in this Agreement shall be construed as allowing the Association, its Board, officers or employees to violate any law, rule, or regulation.

# OTS Authority Not Affected.

32. Nothing in this Agreement shall inhibit, estop, bar or otherwise prevent the OTS from taking any other action affecting the Association if at any time the OTS deems it appropriate to do so to fulfill the responsibilities placed upon the OTS by law.

# Other Governmental Actions Not Affected.

33. The Association acknowledges and agrees that its execution of the Agreement is solely for the purpose of resolving the matters addressed herein, consistent with Paragraph 32 above, and does not otherwise release, discharge, compromise, settle, dismiss, resolve, or in any way affect any actions, charges against, or liability of the Association that arise pursuant to this action or otherwise, and that may be or have been brought by any governmental entity other than the OTS.

# Miscellaneous.

- 34. The laws of the United States of America shall govern the construction and validity of this Agreement.
- 35. If any provision of this Agreement is ruled to be invalid, illegal, or unenforceable by the decision of any Court of competent jurisdiction, the validity, legality, and enforceability of the remaining provisions hereof shall not in any way be affected or impaired thereby, unless the Regional Director in his or her sole discretion determines otherwise.
- 36. All references to the OTS in this Agreement shall also mean any of the OTS's predecessors, successors, and assigns.

United Fidelity Bank, F.S.B. Supervisory Agreement Page 12 of 14 MF RCV'D Tuesday, June 14, 2011 4:18 PM

37. The section and paragraph headings in this Agreement are for convenience only and shall

not affect the interpretation of this Agreement.

38. The terms of this Agreement represent the final agreement of the parties with respect to

the subject matters thereof, and constitute the sole agreement of the parties with respect to such

subject matters.

Enforceability of Agreement.

39. This Agreement is a "written agreement" entered into with an agency within the meaning

and for the purposes of 12 U.S.C. § 1818.

Signature of Directors/Board Resolution.

40. Each Director signing this Agreement attests that he or she voted in favor of a Board

Resolution authorizing the consent of the Association to the issuance and execution of the

Agreement. This Agreement may be executed in counterparts by the directors after approval of

execution of the Agreement at a duly called board meeting. A copy of the Board Resolution

authorizing execution of this Agreement shall be delivered to the OTS, along with the executed

original(s) of this Agreement.

[Remainder of Page Intentionally Left Blank]

United Fidelity Bank, F.S.B. Supervisory Agreement Page 13 of 14 WHEREFORE, the OTS, acting by and through its Regional Director, and the Board of the Association, hereby execute this Agreement.

UNITED FIDELITYBANK, F.S.B. Evansville, Indiana	OFFICE OF THRIFT SUPERVISION				
/s/	By:/s/				
John R. Cunningham, Chairman	Daniel T. McKee Regional Director, Central Region				
/s/					
Paul E. Becker, Director					
/s/					
Bruce A. Cordingley, Director					
/s/					
Donald R. Neel, Director					
/s/					
Barry A. Schnakenburg, Director					



June 20, 2011

Ms. Robbye Meyer Director, Multifamily Finance Production Division Texas Department of Housing and Community Affairs PO Box 13941 Austin, TX 78711

RE: Response to Challenge of 11073 Cypress Run

Dear Ms. Meyer:

This letter is in response to the challenge presented by Mr. Granger McDonald regarding various items on application 11073 Cypress Run. Please find our responses below in the order as presented by Mr. MacDonald.

#### **Site Control**

Mr. MacDonald identifies discrepancies with regard to the site acreage and purchase price in the application and notes that it is "critical for TDHCA to have the correct amount for underwriting purposes."

TDHCA already carefully reviewed the application and issues related to the minor discrepancies were addressed through the Administrative Deficiency process and the REA underwriting review.

#### Volume 3 Tab 3

Mr. MacDonald contends that the statement provided in the application, "Frank Barron and/or his estate have been in control of the site for the last 36 months," is inaccurate because Austex Inc. owned the property until May 23, 2008, at which time it was transferred to Frank Barron. The Austex Inc. transfer is listed on the tax assessment, which was provided in the application.

Austex Inc. is a now inactive Texas corporation that was controlled by Frank Barron, Adrian Barron, and Stan Barron. Please find evidence of the business structure of this organization as provided by the Texas Secretary of State. Because Frank Barron and family members were the controlling principals of Austex Inc., the statement "Frank Barron and/or his estate have been in control of the site for the last 36 months" is, indeed, an accurate statement. Frank Barron owned the site through his company, Austex Inc. We provided accurate information for this tab.

# Volume 4 Tab 1

Mr. MacDonald believes that the award of 8 points under the Volume 4 Tab 1 scoring item is "inconsistent with the intent of those points" because the construction and permanent lender is related to the Developer and Development Owner. Specifically, Mr. MacDonald states, "While related party loans

are permitted by TDHCA, we believe awarding the (8) additional points for having the lender review the Applicant's financial position and credit worthiness is inconsistent with the **intent** of those points" [emphasis added].

MacDonald's assertion that related party loans are inconsistent with the intent of the QAP seems untimely and unproductive in this circumstance: untimely because it's commentary better provided during open forums prior to QAP approval and unproductive in that Mr. MacDonald acknowledges that related party loans are in fact permitted. Furthermore, we believe the "intent" of these 8 points is to ensure that the Development Owner has the creditworthiness and financial wherewithal to close on the transaction. We must emphasize that Pedcor Companies has never given back an award of tax credits for failure to close on either debt or equity financing. In addition, it may be helpful for Mr. MacDonald to know that:

- Prior to filing its application, Pedcor's consultant, S2A Development Consulting, specifically
  contacted TDHCA in January 2011 as to whether related party loans would be respected for
  application scoring purposes. TDHCA indicated affirmatively.
- After analysis and inquiry of Pedcor, the Real Estate Analysis Division of TDHCA summarized correctly in their Underwriting Report that Pedcor Funding Corp. and Pedcor Bancorp have "significant financial capacity and have financed many of the Pedcor transactions developed in other states"
- TDHCA is one of several state housing agencies that respect related party loans.

It should also be noted that the letters of intent included in the application are provided by Pedcor Bancorp and Pedcor Funding Corp, both of which have no limitations from regulatory authorities. In furtherance of Pedcor's ability to attract third party commitments (both debt and equity) we would be happy to provide recently executed letters of intent from Wells Fargo, Huntington National Bank, and US Bank on similar transactions if requested by TDHCA. As confirmed by Mr. MacDonald, a related party funding commitment is permitted by TDHCA. Points were awarded for this scoring item by TDHCA Multifamily staff and the Real Estate Analysis Division found this application to be financially feasible. Points should be awarded for this item.

#### Volume 4 Tab 13

Mr. MacDonald does not believe that the documentation submitted for the Community Revitalization scoring item qualifies for points. Specifically, he does not believe a zoning ordinance should qualify and he states, "we believe TDHCA was seeking something more—a concerted effort by a city to target and assist impoverished or deteriorated areas in its jurisdiction."

While Mr. MacDonald may have his belief of what TDHCA was seeking and his opinion that a zoning ordinance does not qualify, the QAP provides a specific definition of Community Revitalization Plan:

Community Revitalization Plan--A published document under any name, approved and adopted by the local Governing Body or, if the Governing Body has lawfully assigned responsibility for oversight of communication or activities to a body created or sponsored by that Governing Body, the vote of the Governing Body so designated, by ordinance, resolution, or vote that targets specific geographic areas for revitalization and development of residential developments.

Nowhere does this definition suggest that a Zoning Ordinance will not meet the definition. The definition clearly states that a Community Revitalization Plan is a "published document under any name, approved and adopted by the local Governing Body" and "that targets specific geographic areas for revitalization and development of residential developments." A Zoning Ordinance is a published document under any name and as an ordinance, it was approved by the local governing body. Furthermore, the zoning ordinance created special targeted zoning overlay districts for the purposes of redevelopment and

revitalization, as confirmed by the City of Universal City in the letter submitted with the application. These targeted areas are the Campus Overlay District, the Redevelopment Overlay District, and the Aviation District Overlay. These areas also address the development of residential developments. Therefore, if we may use Mr. MacDonald's own words, the City made "a concerted effort" to "target and assist impoverished and deteriorated areas in its jurisdiction" through their official plan for land use and redevelopment known as the Zoning Ordinance.

In the final scoring notice issued by TDHCA, TDHCA did not award points for this item because staff did not find that the City of Universal City "re-zoned any portion of the city for the expressed purpose of revitalization." We have appealed the scoring notice and provided additional documentation regarding the specific overlay districts for revitalization. We maintain that points should be awarded for this scoring item.

#### Volume 4 Tab 23

Mr. MacDonald points out that the online copy of the Application did not contain a HUB certificate. He also states that there is no evidence that the HUB will materially participate in the Development Owner.

The lack of a HUB certificate was addressed through the Administrative Deficiency process. The certificate was accepted by TDHCA and points were awarded for this scoring item. In addition, while the application does not currently request evidence outlining how the HUB will materially participate in the Developer Owner, we can assure that we will comply with the requirements of the QAP and are happy to submit any documentation that TDHCA requests.

#### Volume 4 Tab 27

Mr. MacDonald contends that "the funding source cannot be a commercial lender" for this scoring item and has pointed out that the provider of the Third-Party Funding Commitment, Michael F. Petrie, is a mortgage banker and co-founder of P/R Investment & Mortgage Corporation.

Mr. Petrie is not providing this loan in a professional capacity as a broker or commercial lender. Mr. Petrie is providing this loan as an individual. Points should be awarded for this scoring item.

Thank you for the opportunity to respond to the concerns presented by Mr. MacDonald. Please contact me with any questions.

Sincerely,

Craig H. Lintner, PE VP Development

Pedcor Investments - 2011 - CXXX, L.P.

MF RCV'D Monday, June 20, 2011

# **TEXAS SECRETARY of STATE**

UCC | Business Organizations | Trademarks | Notary | Account | Help/Fees | Briefcase | Logout **BUSINESS ORGANIZATIONS INQUIRY - VIEW ENTITY** 

Filing Number:

34439300

**Entity Type:** 

**Domestic For-Profit Corporation** 

Original Date of Filing:

June 17, 1974

**Entity Status:** 

Forfeited existence

**Formation Date:** 

N/A

17417958216

FEIN:

Tax ID: **Duration:** 

Perpetual

Name: Address: AUSTEX, INC. PO BOX 200412

AUSTIN, TX 787200412 USA

REGISTERED AGENT	FILING HISTORY	NAMES	MANAGE <b>MENT</b>	ASSUMED NAMES	ASSOCIATED ENTITIES	
Last Update	Name	Title	Addı	Address		
October 6, 2007	STAN BARRON	Director		N MOPAC TIN, TX 78759 USA		
October 6, 2007	ADRIAN BARRON	Director		3OX 200412 TIN, TX 78720 USA		
October 6, 2007	ADRIAN BARRON	SECRETARY		3OX 200412 TIN, TX 78720 USA		
October 6, 2007	FRANK BARRON	Director		3OX 200412 TIN, TX 78720 USA		
October 6, 2007	FRANK BARRON	CHAIRMAN		3OX 200412 TIN, TX 78720 USA		
October 6, 2007	ADRIAN BARRON	Director		3OX 200412 TIN, TX 78720 USA		
October 6, 2007	ADRIAN BARRON	TREASURE		3OX 200412 TIN, TX 78720 USA		
October 6, 2007	STAN BARRON	Director		N MOPAC TIN, TX 78759 USA		
October 6, 2007	STAN BARRON	PRESIDENT		N MOPAC TIN, TX 78759 USA		

Order

Return to Search

# Instructions:

To place an order for additional information about a filing press the 'Order' button.

# TEXAS FRANCHISE TAX PUBLIC INFORMATION REPORT

| Compression | O5-102 | O5-1

(To be filed by Corporations and Limited Liability Companies (LLCS))
This report MUST be filed to satisfy franchise tax requirements

■ Taxpayer number  1	■ Report year   2   0   0   8	to revie	ew, request, and co	prrect information w	and 559, Government Code, e have on file about you. 181, toll free nationwide.	
AUSTEX INC Mailing address PO BOX 200412					State file number or	
City AUSTIN	State  TX	ZIP Code   <b>78720</b>	Plus 4 0412	Comptroller 003443930		
Blacken circle if there are currently no changes or ad Entity's principal office	dditions to the information	displayed in Section /	A of this report. T	hen complete Secti	ons B and C.	
  Principal place of business						
Please sign below!  Officer, director and member in Report is completed. The information report. There is no requirement officers, directors, or members.	mation is updated annually it or procedure for supplem	as part of the franchi	ise tax	17	41795821608	
<b>SECTION A</b> Name, title and mailing address of each on Name	fficer, director or member Title	: 	Director	m	m d d y y	
ADRIAN BARRON	SECRETARY		○ YES	Term     expiration		
Mailing address PO BOX 200412	City AUSTIN			State TX	ZIP <b>code</b> <b>78720</b>	
Name FRANK BARRON	Title  DIRECTOR		Director  O YES	Term   m	m d d y y	
Mailing address PO BOX 200412 Name	City <b>AUSTIN</b> Title			expiration     State TX		
ADRIAN BARRON	DIRECTOR		Director  YES	Term	<i>m a a y y</i>	
Mailing address PO BOX 200412 Name	City <b>AUSTIN</b> Title	'		State TX	ZIP code  78720	
STAN BARRON	DIRECTOR		YES	Term expiration	m d d y y	
Mailing address <b>8500 N MOPAC</b>	City <b>AUSTIN</b>	1		State TX	ZIP code   <b>78759</b>	
<b>SECTION B</b> Enter the information required for each content ten percent (10%) or more.	orporation or LLC, if any, in	n which this reportin	ng entity owns ar	interest of	•	
Name of owned (subsidiary) corporation or limited liability	company Sta	te of formation	Texas SOS 1	ile number, if any	Percentage of Ownership	
Name of owned (subsidiary) corporation or limited liability	, ,	te of formation	l	1	Percentage of Ownership	
<b>SECTION C</b> Enter the information required for each content of entity or limited liability company.	orporation or LLC, if any, the	hat owns an interest	t of ten percent (	10%) or more in th	is reporting	
Name of owned (parent) corporation or limited liability co	mpany Sta	te of formation	Texas SOS f	ile number, if any	Percentage of Ownership	
Registered agent and registered office currently on file. (S Agent: STAN BARRON	ee instructions if you need to	make changes)	Blacken of the regist	rircle if you need for tered agent or regis	ms to change tered office information.	
Office: 8500 N. MOPAC, STE. 808		City <b>AUSTIN</b>		State	ZIP Code 78759	
The above information is required by Section 171.203 of the Tax Co for Sections A, B, and C, if necessary. The information will be availal	ode for each corporation or limit tole for public inspection.	ted liability company the	at files a Texas Franci	hise Tax Report. Use ac	lditional sheets	
I declare that the information in this document and any attachmer mailed to each person named in this report who is an officer, direc	nts is true and correct to the bestor or member and who is not c	t of my knowledge and surrently employed by th	belief, as of the date his, or a related, corp	below, and that a cop oration or limited liabi	y of this report has been lity company.	
sign here	Mitle		Date <b>06/16/2008</b>	Area co	de and phone number ) 343 - 1417	
	texess@omotrole		'	1000		
				VE/DE (	D   PIR IND   O	
The first of the second of the					am (a) 11 0110 19 011 112 0 1	l.

3333 Lee Parkway, Tenth Floor Dallas, Texas 75219 Telephone 214.780.1400 Facsimile 214.780.1401 www.shacklaw.net

John C. Shackelford Also Admitted in Florida and Georgia Direct 214.780.1414 jshack@shacklaw.net

June 15, 2011

Ms. Robbye Meyer
Director of Multifamily Programs
Texas Department of Housing
& Community Affairs
221 E. 11<sup>th</sup> Street
Austin, Texas 78701

Re: Application Challenge –The Villas at Tuscany; TDHCA #11074 (the "Development")

Dear Ms. Meyer:

This law firm has been retained to provide this Application Challenge, in accordance with Section 49.10(e) of the 2011 Qualified Action Plan (the "QAP"), for points awarded with respect to The Villas at Tuscany 2011 low income housing tax credit application (the "Application").

Volume 4, Tab 13 of the Application, a copy of which is attached hereto as Exhibit A, claims 3 points under Section 49.9(a)(13)(D) of the QAP as a new construction development proposed to be located in an area that is part of a Community Revitalization Plan. (See Exhibit B). In support of this position, the Application includes a letter from Tom Martin, Mayor of City of Lubbock, which states that the City of Lubbock's Consolidated Plan serves as a Community Revitalization Plan, and that the Development is within the area covered by the Community Revitalization Plan. Per our review of the 2009-2013 Consolidated Plan of the City of Lubbock (the "Lubbock Consolidated Plan"), as currently implemented by the City of Lubbock's 2010-2011 Annual Action Plan (the "Lubbock Action Plan"), the Development is not located within an area covered by a Community Revitalization Plan and does not meet the definitional requirements to claim 3 points under Section 49.9(a)(13)(D) of the QAP for the following reasons:

# I. The Lubbock Consolidated Plan Does Not Qualify as a Community Revitalization Plan

The Lubbock Consolidated Plan, on its own, does not implement its objectives nor does it specifically target areas for revitalization and, therefore, does not meet the definition of a Community Revitalization Plan.

Ms. Robbye Meyer June 15, 2011 Page 2

The QAP defines a Community Revitalization Plan as "A published document under any name, approved and adopted by the local Governing Body or, if the Governing Body has lawfully assigned responsibility for oversight of communication or activities to a body created or sponsored by that Governing Body, the vote of the Governing Body so designated, by ordinance, resolution, or vote that targets specific geographic areas for revitalization and development of residential developments."

The Lubbock Consolidated Plan, prepared in accordance with the U.S. Department of Housing and Urban Development ("HUD") regulations, identifies the housing and community development needs and priorities of the City of Lubbock (the "City") and sets out long-term goals and develops a strategic blueprint for the City to best meet such needs. As part of its strategy, the Lubbock Consolidated Plan sets forth parameters by which areas are to be targeted for revitalization by providing (a) that the City will direct assistance to low to moderate income Block Groups in the City, (b) proposed CDBG Target Areas (See Exhibit C), and (c) that to the extent specific geographic areas have greater needs than other areas in the City, such areas will receive a larger proportionate share of funding. Still, the Lubbock Consolidated Plan only provides proposed target areas and parameters to select the areas to be revitalized. It does not specify geographic areas to be revitalized and developed for residential developments and, accordingly, does not meet the definition of a Community Revitalization Plan under the QAP.

Furthermore, the mere fact that the Development is located in the City and the Lubbock Consolidated Plan's objectives are the objectives of the entire City does not qualify the Development for the points under Section 49.9(a)(13)(D) of the QAP. Such rationale would undermine the purpose of the points awarded under Section 49.9(a)(13)(D) of the QAP. HUD requires every city to prepare a consolidated plan if it chooses to participate in the Community Development Block Grant, HOME Investment Partnerships or Emergency Shelter Grant and Housing Opportunities for Persons with AIDS programs. If a city's broadly written HUD mandated consolidated plan constituted a Community Revitalization Plan under the QAP, then every development located in a city with a consolidated plan would automatically qualify for these points when the clear intent is to reward only those developments located in the areas specifically targeted to be revitalized.

# II. Development Not Located in a Revitalization Area Under the Lubbock Consolidated Plan

Assuming, in arguendo, the Lubbock Consolidated Plan constitutes a Community Revitalization Plan under the QAP, the Application still does not qualify for the points under Section 49.9(a)(13)(D) of the QAP because the location of the Development

Ms. Robbye Meyer June 15, 2011 Page 3

identified in the Application is not located in the proposed CDBG Target Areas identified in the Lubbock Consolidated Plan.

To claim the points under Section 49.9(a)(13)(D) of the QAP, the Development for new construction must be located in an area that is part of a plan that targets specific geographic areas for revitalization and development of residential developments. The location of the Development identified in the Application is at the southwest corner of the intersection of Lola Ave. and 66<sup>th</sup> Street (See Exhibit D), which is not located within the specific geographic areas designated for revitalization and development of residential developments under the Lubbock Consolidated Plan. Moreover, the Development is not even located in the areas proposed as CDBG Target Areas under the Lubbock Consolidated Plan (See Exhibit C).

With the Development <u>not</u> located in an area under the Lubbock Consolidated Plan that targets specific geographic areas for revitalization and development of residential developments, then assuming, *in arguendo*, that the Lubbock Consolidated Plan constitutes a Community Revitalization Plan, the Development still does not qualify for the points under Section 49.9(a)(13)(D) of the QAP.

# III. Development Not Located in Revitalization Area Under the Lubbock Action Plan

As required annually by HUD, a consolidated plan is implemented only by an action plan adopted by the local governing body which identifies the resources that will be used in the upcoming year to address the consolidated plan's priority objectives and includes the geographic areas assistance will be directed during the ensuing program year.

The Lubbock Consolidated Plan, together with the Lubbock Action Plan, constitute a Community Revitalization Plan under the QAP. The Lubbock Action Plan is the document that implements the broad policies set forth in the Lubbock Consolidated Plan. The Lubbock Action Plan specifies both where the funds go and the areas targeted for revitalization. The current target areas and eligible areas set forth in the Lubbock Action Plan are identified in Exhibit E attached hereto.

The Development is not only outside the broader area designated in the Lubbock Consolidated Plan as above stated in Section II., but it is clearly and unquestionably outside the current target areas and eligible areas set forth in the Lubbock Action Plan. The Villas of Tuscany is located at the southwest corner of the intersection of Lola Ave. and 66<sup>th</sup> Street (See Exhibit D). This entire area, located in the southwestern portion of the City, is neither located in a CDBG Eligible Area or CDBG Target Area set forth in the Lubbock Action Plan.

Ms. Robbye Meyer June 15, 2011 Page 4

To summarize this argument, the Lubbock Action Plan, together with the Lubbock Consolidated Plan, does constitute a Community Revitalization Plan, but the Development is not located within the boundaries of the area targeted in the Lubbock Action Plan.

# IV. No Evidence of Ordinance, Resolution or Specific Vote Included in the Application

Pursuant to the instructions in the 2011 low income housing tax credit application, to claim the points under Section 49.9(a)(13)(D) of the QAP the applicant could submit, "A letter from the Appropriate Local Official stating there is a Community Revitalization Plan in effect and the Development is within the area covered by the plan." (See Exhibit A). In addition, Page 72 of the 2011 HTC Procedure Manual requires "evidence that the Community Revitalization Plan has been adopted by the local Governing Body by ordinance, resolution or specific vote." (See Exhibit F). No such ordinance, resolution or specific vote was included in the Application.

Although the letter from the Appropriate Local Official was included in the Application, evidence that the Community Revitalization Plan has been adopted by the local Governing Body by ordinance, resolution or specific vote has not be included in the Application (See Exhibit A). Failure to include evidence that the Community Revitalization Plan has been adopted by the local Governing Body by ordinance, resolution or specific vote in the application is not an administrative deficiency that can be cured. Pursuant to Section 49.7(a)(2) of the QAP, "For exhibits and other information required under §49.9 of this chapter (relating to Selection Criteria) not originally submitted in the Application (i.e. Community Revitalization Plan or letter from Appropriate Local Official missing entirely from the Application) staff will not award points for that item, even if points were requested in the Applicant's Self Scoring Form." (See Exhibit G).

Since no evidence that an ordinance, resolution or specific vote approving the Community Revitalization Plan was included in the Application, we further request that the 3 points awarded under the Application in relation to Section 49.9(a)(13)(D) of the OAP be deducted.

For the foregoing reasons, we respectfully request the 3 points awarded under the Application with regard to Section 49.9(a)(13)(D) of the QAP be deducted.

Ms. Robbye Meyer June 15, 2011 Page 5

Should you have any questions, please do not hesitate to contact me at (214) 780-1414 or jshack@shacklaw.net.

Sincerely,

John C. Shackelford, Esq.

cc: Raquel Morales

## Exhibit A

# Volume 4

**Tab 13** 

#### Volume 4, Tab 13

## COMMUNITY REVITALIZATION or HISTORIC PRESERVATION (§49.9(a)(13))

The Application proposes:		
Community Revitalization - the Development includes the use of an Existing Residential Development and proposes any Rehabilitation or any Reconstruction that is part of a Community Revitalization Plan. (§42(m)(1)(C)(iii))		
Evidence to be provided to satisfy this requirement:		
Volume 2, Tab 1, Part B- 2011 Existing Residential Development Certification Form is present in Volume 2, and is fully executed.		
AND		
A letter from the Appropriate Local Official stating there is a Community Revitalization Plan in effect and the Development is within the area covered by the plan.		
If the Applicant is unable to obtain a letter from an Appropriate Local Official, then the following must be provided:		
If the Community Revitalization Plan has specific boundaries, a copy of the Plan adopted by the jurisdiction or its designee and a map showing that the Development is within the area covered by the Community Revitalization Plan.		
Historic Preservation - The Development includes the use of an existing building that is designated as historic by a federal or state Entity and proposes Rehabilitation (including Reconstruction) or Adaptive Reuse.		
Evidence to be provided includes:		
The Development includes* the use of an existing building that is designated as historic by a federal or state entity and proposes Rehabilitation (including reconstruction) or Adaptive Reuse.		
Proof of the historic designation from the appropriate Governmental Body is included.		
Letter from the Texas Historical Commission indicating the effect of the proposed rehabilitation on historical structure is included.		
*The Development itself must have the designation; points in this subparagraph are not available for Developments simply located within historic districts or areas that do not have a designation on the building. The Development must include the historic building.		
Rehabilitation - Application proposes to build solely Rehabilitation.		
Reconstruction - Application proposes to build solely Reconstruction.		
Adaptive Reuse - Application proposes to build solely Adaptive Reuse.		
X New Construction - the Development is New Construction and is proposed to be located in an area that is part of a Community Revitalization Plan.		
Evidence to be provided includes one of the following:		
Evidence to be provided to satisfy this requirement:		
X A letter from the Appropriate Local Official stating there is a Community Revitalization Plan in effect and the Development is within the area covered by the plan.		
If the Applicant is unable to obtain a letter from an Appropriate Local Official, then the following must be provided:		
If the Community Revitalization Plan has specific boundaries, a copy of the Plan adopted by the jurisdiction or its designee and a map showing that the Development is within the area covered by the Community Revitalization Plan.		



REMEMBER TO PLACE YOUR EVIDENCE BEHIND THIS FORM



## Tom Martin ★ Mayor

## Certification of Consistency with City of Lubbock Community Revitalization Plan

#### To Whom It May Concern:

I, Tom Martin, Mayor of the City of Lubbock and authorized to act on behalf of the City, certify that the housing development activities proposed by **The Grove** at Elm Park, Ltd., are consistent with and located within the boundaries covered by the city's concerted Community Revitalization Plan currently in effect, namely the Consolidated Plan.

The Grove at Elm Park is located at the intersection of 34th St and Milwaukee Ave (.18 miles west) in the City of Lubbock, Lubbock County, Texas. The proposed 2011 LIHTC Application for The Grove at Elm Park, Ltd., contributes to the revitalization objectives of the Consolidated Plan.

Signed on this the 30th day of December 20 10

Tom Martin, Mayor

Exhibit B

- schools, charter schools and depending on how characterized could include day care centers; a PTA or PTO would qualify. Should an Applicant elect this option and the Application receives letters in opposition, then 2 points will be subtracted from the score for each letter in opposition, provided that the letter is from an organization serving the community.
- (B) An Application may receive 6 points for a letter of support, from a property owners association created for a master planned community whose boundaries include the Development Site that does not meet the requirements of a Neighborhood Organization for points under paragraph (2) of this subsection.
- (C) An Application may receive 6 points for a letter of support from a Special Management District, whose boundaries, as of the Full Application Delivery Date as identified in \$49.3 of this chapter, include the Development Site and for which there is not a Neighborhood Organization on record with the county or state.
- (12) Housing Needs Characteristics. (\$42(m)(1)(C)(ii)) Applications may qualify to receive up to 6 points (if the Development Site is located in a Place with a certain Affordable Housing Need Score). Each Application may receive a score if correctly requested in the Self Score form based on objective measures of housing need in the Place where the Development is located. This Affordable Housing Need Score for each Place will be published in the 2011 Site Demographic Characteristics Report. For purposes of this item a Place is defined as the geographic area contained within the boundaries of:
  - (A) An incorporated place; or
  - (B) Census Designated Place (CDP) as established by the U.S. Census Bureau for the most recent Decennial Census. For Developments located outside the boundaries of an incorporated place or CDP, the Development shall take up the Place characteristics of the incorporated place or CDP whose boundary is nearest to the Development Site.
- (13) Community Revitalization, (\$42(m)(1)(C)(iii)) Historic Preservation or Rehabilitation. Applications may qualify to receive 6 points under subparagraphs (A) (C) of this paragraph or 3 points under subparagraph (D) of this paragraph.
  - (A) The Development includes the use of an Existing Residential Development and proposes any Rehabilitation or any Reconstruction that is part of a Community Revitalization Plan. Evidence of the Community Revitalization Plan must be in the form of a letter from the Appropriate Local Official stating there is a Community Revitalization Plan in effect and the Development is within the area covered by the plan or only if the Community Revitalization Plan has specific boundaries, a copy of the plan, adopted by the jurisdiction or its designee and a map showing that the Development is within the area covered by the Community Revitalization Plan; or
  - (B) The Development includes the use of an existing building that is designated as historic by a federal or state Entity and proposes Rehabilitation (including Reconstruction) or Adaptive Reuse. The Development itself must have the designation; points in this subparagraph are not available for Developments simply located within historic districts or areas that do not have a designation on the building. The Development must include the historic building. Evidence will include proof of the historic designation from the appropriate Governmental Entity.
  - (C) Rehabilitation (includes Reconstruction). Applications proposing to build solely Rehabilitation (excluding New Construction of non-residential buildings), solely Reconstruction (excluding New Construction of non-residential buildings), or solely Adaptive Reuse;
  - (D) The Development is New Construction and is proposed to be located in an area that is part of a Community Revitalization Plan (3 points).
  - (14) Pre-application Participation Incentive Points. (§2306.6704) Applicants that submitted a pre-application during the Pre-Application Acceptance Period and meet the requirements

## Exhibit C

#### City of Lubbock

Exhibit VI-3. CDBG Target Areas, City of Lubbock, 2009-2013

Proposed CDBG Target Areas 2009-2013 Ave. Q





Source: City of Lubbock.

2. Geographic allocation. The City's primary method of allocating CDBG dollars is to assist low- to moderate-income and special needs populations.

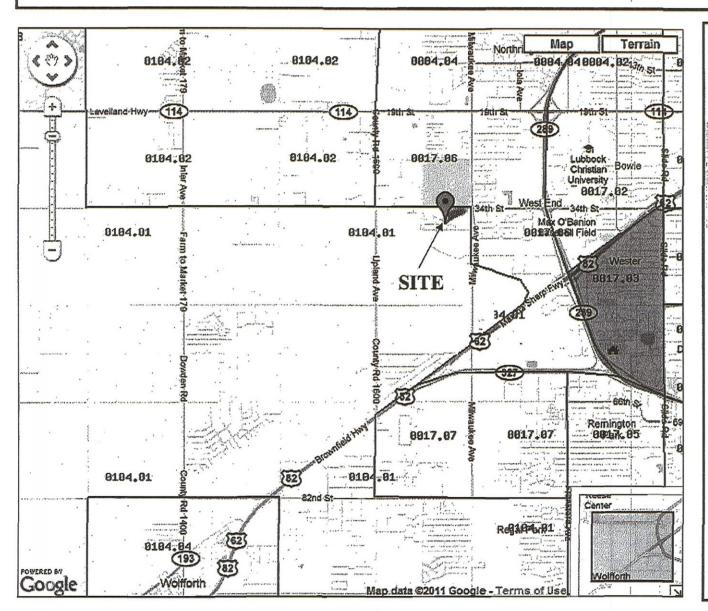
To the extent that specific geographic areas have greater needs than other areas in the City and/or if service and housing organizations are located in certain areas, they will receive a larger proportionate share of the funding. For street and sidewalk improvements, the City will focus on the geographic areas where street, sidewalks, curb cuts and related ADA accommodations are lacking. Finally, to provide affordable single-family housing, the City's dollars will be allocated in areas of new development where affordable housing is lacking and/or infill areas that can accommodate affordable housing.

3. Obstacles to meeting underserved needs. The primary obstacle to meeting underserved needs is insufficient financial resources and operating funds. The City will pursue all potential funding resources and funding applications for other resources from other agencies will be supported. Funding resources will continue to be leveraged when possible by the City. When appropriate, funds provided to projects and programs will be in the form of loans and repayments will revolve to serve the greatest possible number of households over time.

## Exhibit D



### U.S. Department of Housing and Urban Development Office of Policy Development and Research



# Site is in Census Tract 0104.01 (48303010401)

Full Tract Number 48909010401
Status (2010) Not Qualified Past Qualifications None County Lubbock
State Texas
Poverty Rate 13.60%
Households below Income Limit 24.50%

#### SELECT LAVERS TO DE DRAM

- 14 Current Zoom Level
- Show Tracts Outline (Zoom 11+)
- Show LIHTC Projects (Zoom 11+)
- Color Qualified Tracts

#### CENSUS TRACT QUALIFICATIONS

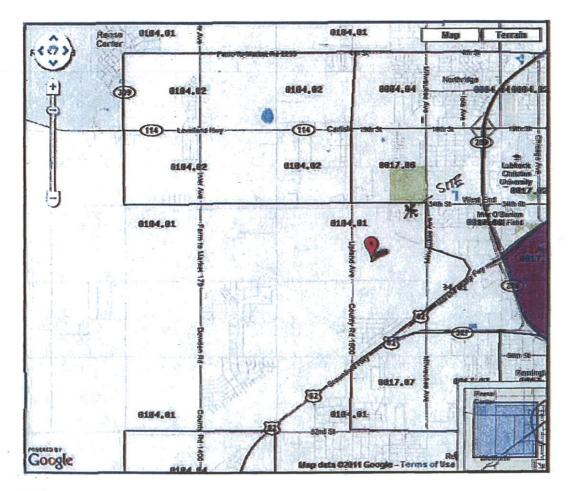
- Tract Outline
- Qualified Census Tracts (2010)

MF RCV'D Wednesday, June 15, 2011

## Relationship to City & Street Level Depiction of Census Tract

#### The Grove at Elm Park

Census Tract: 48303010401

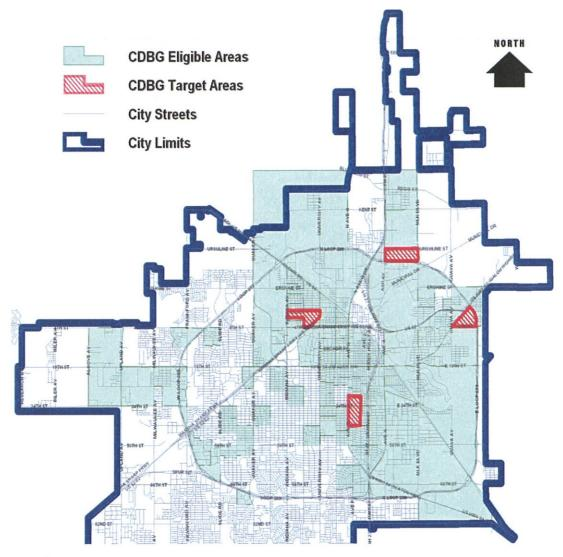


\* Site

Exhibit E

Clearance, Demolition	20 Units	4 Units
Senior and Handicapped Services	125 Persons	25 Persons
Youth Services	250 Persons	50 Persons
Transportation Services	1000 Disabled Persons	200 Disabled Persons
Child Care Services	375 Persons	75 Persons
Health and Dental Care Services	250 Persons	50 Persons
Interim Assistance	25 Persons	5 Persons
Code Enforcement	2500 Persons	500 Persons
Section 108 Loan Payments	N/A	N/A

In keeping with the Consolidated Plan goals the majority of activities will be conducted in areas of higher low-mod household concentration as specified in the Consolidated Plan. The target areas are within the CDBG eligible areas as indicated on the map below.



**Funding Summary** 

Exhibit F

## 2011 HTC Procedures Manual

#### Volume 4. Tab 13. (V4 T13) Community Revitalization, Historic Preservation or Rehabilitation (Maximum 6 points)

- Volume 2, Tab 1, Part B- 2011 Existing Residential Development Certification Form must be present in Volume 2, and must be fully executed.
  - Community Revitalization
    - Submit a letter from the Appropriate Local Official stating that the Development Site is located within the area covered by the Community Revitalization Plan; or
    - Only if the Community Revitalization Plan has specific boundaries, a copy of the plan, adopted by the jurisdiction or its designee and a map showing that the Development is within the area covered by the Community Revitalization Plan.
    - Submit evidence that the Community Revitalization Plan has been adopted by the local Governing Body by ordinance, resolution or specific vote.

#### Historic Preservation

Developments proposing Rehabilitation (including Reconstruction) or Adaptive Reuse, which include the use of an existing building that is designated as historic by a federal or state Entity.

- The historic building itself must be part of the Development; points in this subparagraph are not available for Developments simply located within historic districts or areas that do not have a designation on the building. The Development must include the historic building.
- Submit proof of the historic designation from the appropriate Governmental Entity. As a resource, information regarding state and federal historic designations can be printed from the following site: <a href="http://atlas.thc.state.tx.us/index.asp">http://atlas.thc.state.tx.us/index.asp</a>.
- Developments proposing solely Rehabilitation (includes Reconstruction), solely Reconstruction or solely Adaptive Reuse.
- New Construction Development proposed to be located in an area that is part of a Community Revitalization Plan (this item worth 3 points).

## Volume 4, Tab 14, (V4 T14) Pre-Application Incentive Points (Maximum 6 points)

- To be eligible for Pre-Application Incentive Points the Applicant must be able to affirm the following:
  - The site under control is identical to or is a reduced portion of the site as proposed in the Pre-Application; and
  - The Application has met the Pre-Application Threshold Criteria as determined by the Department; and
  - A certification must be included as part of the exhibit, signed by the Principals who signed the site control at Pre-Application, confirming that they are the same Principals at Application; and
  - The Development must serve the same target population (general or elderly) as indicated in the Pre-Application; and



## Exhibit G

- (i) an Applicant or Related Party; and
- (ii) any Person who is:
  - (I) active in the construction, rehabilitation, ownership, or Control of the proposed Development, including:
    - (-a-) a General Contractor; and
    - (-b-) a Developer; and
    - (-c-) a General Partner, Principal or Affiliate of a General Partner or General Contractor; or
  - (II) employed as a consultant, lobbyist, or attorney by an Applicant or a Related Party.
- (B) During the period beginning on the first date of the Application Acceptance Period and ending on the date the Board makes a final decision with respect to the approval of any Application in that Application Round, an employee of the Department may communicate about any Application with the following Persons:
  - (i) the Applicant or a Related Party; and
  - (ii) any Person who is:
    - (I) active in the construction, rehabilitation, ownership, or Control of the proposed Development, including:
      - (-a-) a General Partner or General Contractor; and
      - (-b-) a Developer; and
      - (-c-) a Principal or Affiliate of a General Partner or General Contractor; or
    - (II) employed as a consultant, lobbyist or attorney by the Applicant or a Related Party.
- (C) A communication under paragraph (2) of this subsection may be oral or in any written form, including electronic communication through the Internet, and must satisfy the following conditions:
  - (i) the communication must be restricted to technical or administrative matters directly affecting the Application;
  - (ii) the communication must occur or be received on the premises of the Department during established business hours; and
  - (iii) a record of the communication must be maintained and included with the Application for purposes of Board review and must contain the following information:
    - (I) the date, time, and means of communication;
    - (II) the names and position titles of the Persons involved in the communication and, if applicable, the Person's relationship to the Applicant;
    - (III) the subject matter of the communication; and
    - (IV) a summary of any action taken as a result of the communication.
- (D) Notwithstanding subparagraph (A) or (B) of this paragraph, a Board member or Department employee may communicate without restriction with a Person listed in subparagraph (A) or (B) of this paragraph during any Board meeting or public hearing held with respect to the Application, but not during a recess or other non-record portion of the meeting or hearing.
- (E) Subparagraph (A) of this paragraph does not prohibit the Board from participating in social events at which a Person with whom communications are prohibited may, or will be present, provided that all matters related to Applications to be considered by the Board will not be discussed.
- (2) Administrative Deficiency Process. The purpose of the Administrative Deficiency process is to allow the Applicant an opportunity to provide clarification or correction to information originally submitted in the Application. For example, if exhibits and other information required under \$49.8 of this chapter (relating to Threshold Criteria) are not originally submitted in the Application (i.e. financing commitment missing entirely from

the Application) staff will recommend termination of the Application. However, for information missing in part from the Application (i.e. financing commitment is submitted but it is not executed by the lender) staff will request the missing or corrected information via an Administrative Deficiency. For exhibits and other information required under \$49.9 of this chapter (relating to Selection Criteria) not originally submitted in the Application (i.e. Community Revitalization Plan or letter from Appropriate Local Official missing entirely from the Application) staff will not award points for that item, even if points were requested in the Applicant's Self Scoring Form. For information missing in part from the Application (i.e. the letter from the Appropriate Local Official does not include all required information) staff will request the missing information via an Administrative Deficiency and award points provided the information submitted in response to the Administrative Deficiency is satisfactory to the Department.

- Administrative Deficiencies for Applications submitted under the State Housing (A) Credit Ceiling and Rural Rescue Applications. If an Application contains Administrative Deficiencies which, in the determination of the Department staff, require clarification or correction of information submitted at the time of the Application, the Department staff may request clarification or correction of such Administrative Deficiencies. Because the review for Eligibility, Selection, Threshold Criteria, Quantifiable Community Participation (QCP) and review for financial feasibility by the Department's Real Estate Analysis Division may occur separately. Administrative Deficiency requests may be made during any of these reviews. The Department staff will request clarification or correction in a deficiency notice in the form of an e-mail, or if an e-mail address is not provided in the Application, by facsimile, and a telephone call (only if there has not been confirmation of the receipt of the e-mail within twenty-four (24) hours) to the Applicant and one other party identified by the Applicant in the Application advising that such a request has been transmitted. If Administrative Deficiencies are not clarified or corrected to the satisfaction of the Department by 5:00 p.m. on the fifth business day following the date of the deficiency notice, then five (5) points shall be deducted from the Selection Criteria score for each additional day the deficiency remains unresolved. If Administrative Deficiencies are not clarified or corrected by 5:00 p.m. on the seventh business day following the date of the deficiency notice, then the Application shall be terminated. The time period for responding to a deficiency notice begins at the start of the business day following the deficiency notice date. Deficiency notices may be sent to an Applicant prior to or after the end of the Application Acceptance Period. An Applicant may not change or supplement any part of an Application in any manner after the filing deadline, and may not add any Set-Asides, increase the requested credit amount, revise the Unit mix (both income levels and bedroom mixes), or adjust their self-score except in response to a direct request from the Department as a result of an Administrative Deficiency or by approved amendment of an Application after a commitment or allocation of tax credits as further described in \$49.13(b) of this chapter (relating to Board Reevaluation) (\$2306.6708). This Administrative Deficiency process applies to requests for information made by the Real Estate Analysis Division during their review. To the extent that the review of Administrative Deficiency documentation during the review alters the score assigned to the Application, Applicants will be re-notified of their final score.
- (B) Administrative Deficiencies for Tax Exempt Bond Applications. If an Application contains deficiencies which, in the determination of the Department staff, require clarification or correction of information submitted at the time of the Application, the Department staff may request clarification or correction of such Administrative Deficiencies. Because the review for Eligibility, Threshold Criteria, and review for financial feasibility by the Department's Real Estate Analysis Division may occur separately, Administrative Deficiency requests may be made during any of these

June 24, 2011

Ms. Robbye Meyer Director, Multifamily Finance Production Division Texas Department of Housing and Community Affairs PO Box 13941 Austin, TX 78711

RE: Response to Challenge to 11074 The Villas at Tuscany

Dear Ms. Meyer:

This letter is in response to the challenge presented by Mr. John C. Shackelford regarding the 3 points awarded to application 11074 The Villas at Tuscany for "The Development is New Construction and is proposed to be located in an area that is part of a Community Revitalization Plan."

In the original application, we submitted a letter from the Mayor of Lubbock, Tom Martin, certifying that The Villas at Tuscany is located within the boundaries covered by the Consolidated Plan, which Mayor Martin specifically labels, "the city's concerted Community Revitalization Plan currently in effect." Points were awarded by the Department for this scoring item in the final scoring notice. Though the Department conducted their own review of this documentation and determined that the application was eligible for the points, Mr. Shackelford does not believe that this application should receive the points and makes several claims in his letter. We will address each claim in the order presented in his letter.

## I. The Lubbock Consolidated Plan Does Not Qualify as a Community Revitalization Plan

Mr. Shackelford does not believe that that the City of Lubbock Consolidated Plan qualifies as a "Community Revitalization Plan" because it "does not implement its objectives nor does it specifically target areas for revitalization."

While Mr. Shackelford may have his opinion of what should qualify as a "Community Revitalization Plan," the QAP clearly defines this for us. The 2011 QAP defines a Community Revitalization Plan as follows:

A published document under any name, approved and adopted by the local Governing Body or, if the Governing Body has lawfully assigned responsibility for oversight of communication or activities to a body created or sponsored by that Governing Body, the vote of the Governing Body so designated, by ordinance, resolution, or vote that targets specific geographic areas for revitalization and development of residential developments.

As a "published document <u>under any name</u>," a "Consolidated Plan" is not prohibited from meeting this definition, regardless of whether the Plan is required for federal funding sources. Second, the Consolidated Plan was approved by the local governing body and such evidence is attached (additional discussion regarding this evidence may be found under item IV). Third, the Consolidated Plan targets specific areas for revitalization and development of residential developments. The Consolidated Plan makes numerous references to revitalization, the revitalization of the target neighborhoods, and affordable housing development. Though Mr. Shackelford argues that the Consolidated Plan does not target specific areas for revitalization, he actually confirmed in his letter that the Plan has CDBG target areas that will receive a larger proportion of the funding and attached the map of these areas with his letter.

Based on the specific definition of "Community Revitalization Plan" in the QAP, the Lubbock Consolidated Plan meets this definition. Mayor Martin, in his letter, confirms that the Consolidated Plan is their Community Revitalization Plan and confirms that the development contributes to the revitalization objectives of the Consolidated Plan.

## II. Development Not Located in a Revitalization Area Under the Lubbock Consolidated Plan

Mr. Shackelford argues that this application is not eligible for points because the development site is not located in one of the CDBG target areas in the Consolidated Plan.

Mr. Shackelford is correct in that The Villas at Tuscany is not within a CDBG target area. However, points for this scoring item do not state or require that the development must be located within the <u>targeted</u> revitalization area—the scoring item states that the development is "proposed to be located <u>in an area that is part of a Community Revitalization Plan." This is not the same thing.</u>

The scoring item states that the development is "proposed to be located in an area that is part of a Community Revitalization Plan." The City of Lubbock Consolidated Plan meets the definition of Community Revitalization Plan. The Plan covers the revitalization target areas as well as all areas within the city limits. Because the plan covers all of the city limits and The Villas at Tuscany development is located within the city limits, we believe that it complies with the language of the QAP that says "located in an area that is part of a Community Revitalization Plan." The QAP language does not say that the site needs to be within a "target area," only that the site is within "an area that is part of" the plan. Because the development is located within the city limits of Lubbock and that area is part of the Plan, we believe that this application is eligible for points under this scoring item.

It is important to note that language regarding specific target areas was found in the 2010 QAP and was removed in the 2011 QAP; therefore, we believe that our interpretation of the QAP is consistent with the Department's intent regarding this matter. The 2011 QAP specifically changed with regard to Community Revitalization Plans and removed previous requirements that the development be in a target area. See language from the 2010 QAP below.

#### 2010 QAP Language

Evidence of the Community Revitalization Plan (such evidence must include an ordinance, resolution, or otherwise recorded documentation of a vote taken by the local elected Governing Body specifically adopting the Community Revitalization Plan) and a letter from the chief executive officer or other local official with appropriate jurisdiction of the local Governing Body stating that the Development Site is located within the targeted development areas outlined in the Community Revitalization Plan must be submitted

In summary, based on the language of the QAP, we believe that this application is eligible for points under this scoring item.

## III. Development Not Located in a Revitalization Area Under the Lubbock Action Plan

Mr. Shackelford argues that this application is not eligible for points because the development site is not located in one of the CDBG target areas in the Action Plan.

Mr. Shackelford seems to imply that somehow the Consolidated Plan isn't valid without an Action Plan; however, the Consolidated Plan is comprised of various sections, including a Strategic Plan, Needs Assessment, and Market Analysis. The Strategic Plan within the Consolidated Plan lists the CDBG target areas as well as the five-year goals and objectives, which would also be found in an Action Plan. The information relevant to this discussion is found in the Consolidated Plan, so it is not "invalid" without an Action Plan.

As discussed in item II, the QAP does not state that the development site must be located in a "targeted area," rather the QAP states that the development site must be "located in an area that is part of a Community Revitalization Plan." The letter from Mayor Martin confirms that The Villas at Tuscany is located within the

boundaries of the Consolidated Plan and that the development contributes to the revitalization objectives of the Consolidated Plan. Based on the language of the QAP, we believe that this application is eligible for points under this scoring item.

## IV. No Evidence of Ordinance, Resolution, or Specific Vote Included in the Application

Mr. Shackelford believes that points should not be awarded because evidence of ordinance, resolution, or vote was not included in the application.

The Volume 4 Tab 13 application form states what evidence is to be provided for this scoring item. It reads as follows:

#### Evidence to be provided includes one of the following:

### Evidence to be provided to satisfy this requirement:

A letter from the Appropriate Local Official stating there is a Community Revitalization plan in effect and the Development is within the area covered by the plan.

## If the Applicant is unable to obtain a letter from an Appropriate Local Official, then the following must be provided:

If the Community Revitalization Plan has specific boundaries, a copy of the Plan adopted by the jurisdiction or its designee and a map showing that the Development is within the area covered by the Community Revitalization Plan.

We provided a letter under option 1. Option 1 does not state that a letter as well as proof that the Plan was adopted by the jurisdiction should be submitted—only that a letter should be submitted.

We disagree with Mr. Shackelford's opinion that the ASPM requires that the letter be accompanied by proof that the Plan was adopted. The first bullet point in the ASPM states "Submit a letter from the Appropriate Local Official stating that the Development Site is located within the area covered by the Community Revitalization Plan; or" (emphasis added). Note that there is an "or" after this statement, which then continues to the second bullet point and then the third bullet point regarding evidence the plan was adopted. As an "or" statement, there is no indication or requirement that any of the subsequent bullet points would be required with the first bullet point, especially because all three bullet points are on equal margins. However, the more notable issue is that these three bullet points offer guidance if the applicant is submitting documentation for community revitalization that includes the use of an existing residential development and not if the applicant is submitting documentation for new construction located in an area that is part of a community revitalization plan. The ASPM only states the following for the new construction option and make no reference to what should be submitted: "New Construction Development proposed to be located in an area that is part of a Community Revitalization Plan (this item worth 3 points)."

For your convenience, we have attached the resolution approving the Consolidated Plan here; however, neither the QAP nor the ASPM require this documentation to be submitted with the application. Furthermore, staff awarded points for this item based on the documentation submitted with the application.

In conclusion, we believe that the points for this scoring item should not be reconsidered based on Mr. Shackelford's challenge. We submitted the required documentation with the application and have established that the Consolidated Plan meets the definition of "Community Revitalization Plan" and that the development site is located within an area that is part of the Community Revitalization Plan.

Thank you for your attention to this matter. Please contact me with any questions.

Sincerely,

Brett Johnson OPG Tuscany Villa Partners, LLC



Dallas | Houston | Austin

3800 Lincoln Plaza 500 N. Akard Street Dallas, Texas 75201-6659 Main 214.855.7500 Fax 214.855.7584 munsch.com

Direct Dial 214.855.7594 Direct Fax 214.978.4379 rvoelker@munsch.com

May 13, 2011

Robbye Meyer (via overnight & email <a href="mailto:robbye.meyer@tdhca.state.tx.us">robbye.meyer@tdhca.state.tx.us</a>)
Texas Department of Housing & Community Affairs
221 East 11th Street
Austin, Texas 78701-2410

Re: Application Challenge – Main Street Commons; TDHCA #11077

#### Dear Robbye:

This law firm has been retained by a client to present the enclosed Application Challenge to the Texas Department of Housing & Community Affairs with respect to the 2011 low income housing tax credit allocations. This Challenge is pursuant to Section 49.10(e) of the 2011 Qualified Allocation Plan.

As you will see from the enclosed detailed materials, several challenges are being presented:

- 1. <u>Community Revitalization Plan</u>: The applicant submitted only a city comprehensive plan, and not a community revitalization plan, and as such points should not be awarded for this item.
- Leveraging of Private, State and Federal Resources: The only evidence presented of these resources was a brief letter addressed to TDHCA, and not the required legally binding written contract between the applicant and the provider of the funds. Furthermore, the letter lacked the required terms and conditions. As such, points should not be awarded for this item.
- 3. <u>Third Party Funding Commitment Outside of Qualified Census Tracts</u>: The letter submitted does not amount to a commitment of funds, and is not addressed to the applicant/owner, such that points should not be awarded for this item.
- 4. <u>HOME Match Requirement</u>: The party offering the matching funds is a consultant to the project, will financially benefit from the project, <u>and</u> is listed as a member of the development team. The HOME rules specifically state that the match must originate from a source other than the project owner, developer, consultant or building contractor. As such, this proposed match violates the HOME rules, and the project should not be eligible for HOME funds. Without the HOME funds the project is not financially feasible.
- 5. <u>Bond Fees</u>: The Development Cost Schedule indicates that project fund uses include "Credit Enhancement Fees" and "Bond Premium"; however, this is not a bond transaction and there are no bond proceeds shown in the project sources.

As this will not be a bond financed project, these items are not properly included in basis, which results in a reduction in eligible costs and a loss in tax credits. Without these <u>credits</u>, the project is not financially feasible.

- 6. <u>Threshold Criteria-Financing Requirements</u>: The application does not contain a required term sheet or letter of commitment from the proposed tax credit investor, Red Stone Equity Partnerships, LLC, such that the application failed to meet a threshold requirement.
- 7. Quantifiable Community Participation/Neighborhood Organization Support: Although the Main Street Neighborhood Organization submitted a letter of support, (i) the City of Taylor has stated that this organization was formed on February 9, 2011, at a meeting at which the developer presented the project, and the only function of the organization was to show TDHCA that the neighbors had no problem with this application, and (ii) the organization attempted to register with TDHCA at the time of providing its support letter, but failed to supply any evidence of the existence of the organization other than minutes of the February 9 meeting. As such, the neighborhood organization was formed by the applicant for purposes of this scoring item, and points should not be awarded for this item.

Please consider these materials in connection with finalizing the scoring of the applications in this Region, and place these materials in the applicant's file for review by the TDHCA Board as allocations are finalized and approved.

Please feel free to call me if you have any questions.

Very truly yours,

Robert **H**. Voelker

c: Raquel Morales (via email Raquel morales@tdhca.state.tx.us)

**Enclosures** 

## **Application Challenges**

## Main Street Commons – Taylor, TX

## **TDHCA # 11077**

#### **Community Revitalization Plan (3 points)**

05-16-11A10:30 thin

The Main Street Commons application claims 3 points in Volume 4 Tab 13 for a development located within an area covered by a Community Revitalization Plan. According to Exhibit page 4 of the 2011 QAP as well as page 94 of the Procedures Manual, a Community Revitalization Plan "targets specific geographic areas for revitalization and development of residential developments". Per application instructions in order to claim points under this category the applicant must provide "a letter from the Appropriate Local Official stating there is a Community Revitalization Plan in effect and the Development is within the area covered by the plan"; however, the plan that was submitted by Main Street Commons and referenced by the community development director merely references the city Comprehensive Plan which is completely different from a Revitalization Plan. Furthermore, according to page 72 of the Procedures Manual, evidence must be submitted that shows "the Community Revitalization Plan has been adopted by the local Governing Body by ordinance, resolution or specific vote" and the only evidence provided references the Comprehensive Plan, not a Community Revitalization Plan. A comprehensive plan and a revitalization plan are two separate aspects of community planning. Comprehensive Plans are very general in nature and are adopted in almost all municipalities to express a municipality's strategy to govern growth and achieve its economic development goals. A comprehensive plan serves as a guide for a wide range of issues, including making land use changes, preparation of capital improvement programs, and the rate, timing, and location of future growth, and is based upon establishing long-term goals and objectives to guide the future growth of a city. In contrast to the broad scope of a comprehensive plan, a Revitalization Plan is a distinct plan that is adopted by a municipality that specifically describes in detail a community's intention for revitalization and redevelopment of land within the project area in order to eliminate blight and remedy the conditions that caused it. In accordance with page 16 and 17 of the QAP regarding the Administrative Deficiency Process "For exhibits and other information required under §49.9 of this chapter (relating to Selection Criteria) not originally submitted in the Application (i.e. Community Revitalization Plan or letter from Appropriate Local Official missing entirely from the Application) staff will not award points for that item, even if points were requested in the Applicant's Self Scoring Form".

PLEASE SEE EXHIBIT A FOR DOCUMENTATION RELATING TO COMMUNITY REVITALIZATION

#### Leveraging of Private, State and Federal Resources (1point)

Under Volume 4 Tab 26 Main Street Commons claimed 1 point for the leveraging of private resources by way of a \$210,700 loan from a private individual, Jon Jessup. In order to claim these points the applicant must submit evidence of the funds which is defined on page 77 of the HTC Procedures manual as a "Commitment of funds or an Application for funding and letter from the funding entity indicating that the application was received" and "should include the amount and terms of the proposed funding". As evidence of these funds Main Street Commons presented a letter from the private individual that was proposing to provide the loan.

This letter merely states that the "term of the loan will be for at least one year or until the placed in service date, whichever is longer, and the terms will be AFR at the time of closing should the application receive an award from TDHCA". However, per Page 2 in the Rules Manuel, a commitment is defined as "A legally binding written contract, setting forth the terms and conditions under which housing tax credits, loans, grants or other sources of funds or financial assistance will be made available". Since the applicant merely provided a statement from the individual to TDHCA and the letter is not directed to the applicant, this statement that a loan for private funds is available to the project is clearly not a legally binding written contract, and therefore does not fit the requirements of the evidence requested for this point category. Without a \$210,700 loan the applicant cannot claim the 1 point in this category, and furthermore, this application becomes financially infeasible.

PLEASE SEE EXHIBIT B FOR DOCUMENTATION RELATING TO LEVERAGING of PRIVATE, STATE and FEDERAL RESOURCES

## 3<sup>rd</sup> PARTY FUNDING COMMITMENT OUTSIDE OF QUALIFIED CENSUS TRACTS (1 point)

In Volume 4 Tab 27 Main Street Commons has claimed 1 point for 3<sup>rd</sup> party funding, by using the private loan of \$210,700 that was used to score in a separate point category in Tab 4 Volume 26. According to page 77 of the Procedures Manual in order to claim this point the applicant must "Provide evidence that the Development has received a commitment (an application alone will not suffice) for Third-Party funding and the Development is not inside a Qualified Census Tract. Again, the evidence provided does is not a *commitment of funds* as defined by TDHCA and is ineligible for this point.

PLEASE SEE EXHIBIT C FOR DOCUMENTATION RELATING TO THIRD-PARTY FUNDING COMMITMENTS OUTSIDE OF QUALIFIED CENSUS TRACTS

#### <u>HOME Match Requirement (Required for HOME Funds – 18 points)</u>

Included in the Main Street Commons application is an application for a HOME Loan of \$1,000,000 at 2% interest. Per the HOME rules, the applicant must show matching funds in the amount of 2% of the HOME loan amount provided by a 3<sup>rd</sup> party, and according to page 53 of 58 in the HOME Rule Manual, "No person that would benefit from the award of HOME funds has provided a source of Match...". In Volume 7 Tab 8 Main Street Commons states that these Match Funds will be provided by S2A Development Consulting, LLC through the donation of \$20,000 worth of services including "assembling and filing the HOME application, site monitoring and other development consulting services typically provided by our company". S2A Development Consulting, LLC is listed as part of the development team in Volume 1 Tab 1 Part A and Volume 1 Tab 6 and will receive a fee of \$150,000 for their services (as shown in the development cost schedule in Volume 1 Tab 3). As the development consultant, S2A Development Consulting, LLC would be ineligible to provide the required Match as not only are they considered to be a member of the development team that is applying for the HOME Loan, but they also have an obvious interest and would benefit substantially from the award of HOME funds through the \$150,000 fee that they are budgeted to receive. Absent an award of HOME funds, the Main Street Commons application would become financially infeasible and S2A Consulting, LLC would not receive the \$150,000 fee. In addition, TDHCA has historically considered donations from consultants as ineligible for HOME Match purposes. According to page 30 of the 2005 MATCH Guide (the latest available), the "Match

must originate from a source other than the project owner, developer, consultant or building contractor", and although "the value of donated volunteer labor, including professional services,...may be counted... This excludes building contractors or consultants who are under contract or seeking a contract to donate skilled or unskilled labor to a HOME-funded Contract Administrator". Therefore S2A, in its position as a consultant for this project would be ineligible to provide the required Match. Furthermore, the attached Questions & Answers from TDHCA states that "Administration fees are not considered eligible match" and explains further that "Consultant fees are considered Administration fees and cannot be considered eligible match in assisting an applicant with a HOME award".

PLEASE SEE EXHIBIT D FOR DOCUMENTATION RELATING TO THE HOME MATCH REQUIREMENT

#### **Bond Fees**

Under Volume 1 Tab 3 Part A Development Cost Schedule the Main Street commons application lists a fee of \$255,367 for "Credit Enhancement Fees" as well as \$61,803 for "Bond Premium". These fees indicate that revenue from a bond issuance will be included as a source for this development, however, there is no mention of bond financing in the sources in the funding request under Volume 1 Tab 1, nor are bond financing proceeds mentioned in the summary of sources and financing narrative in Volume 1 Tab 4. If financing from a bond issuance will be included as a source of funds (as the \$317,000 in fees related to bond activity indicate), the corresponding financing commitments have not been included with the original application, and therefore according to page 16 of the QAP the Application will be recommended for termination. Furthermore, the \$255,367 as shown for Credit Enhancement Fees is included in eligible basis which generates \$29,877 in credits. Removing this Credit Enhancement Fee, and the resulting eligible basis amount and tax credits attributable to it, results in an unbalanced sources and uses, and therefore makes this project financially infeasible.

PLEASE SEE EXHIBIT F FOR DOCUMENTATION RELATING TO THE BOND FFES SHOWN

#### <u>Threshold Criteria – Financing Requirements</u>

Under Section 49.8 of the QAP (relating to Threshold Criteria), there are a number of items that are considered "mandatory requirements that must be submitted at the time of application submission". According to the Threshold Criteria, page 34 of the QAP states the applicant must "provide a term sheet or letter of commitment from a syndicator that, at a minimum provides an estimate of the amount of equity dollars expected to be raised for the Development in conjunction with the amount of Housing Tax Credits requested for allocation to the Development Owner, including any pay-in schedules, anticipated developer fees paid during construction and anticipated deferred developer fees...". In the "Sources and Uses" and "Financing Narrative" sections of Volume 1 Tab 4, as well as Volume 1 Tab 6 "Development Team" portion of the Main Street Commons application, Red Stone Equity Partnerships, LLC is listed as the Tax Credit Syndicator. However, through a review of the Main Street Commons Application we could not locate the required letter of intent or commitment from Red Stone Equity Partnerships, LLC or any other syndicator. In accordance with the Administrative Deficiency Process outlined on pages 16 and 17 of the QAP "if exhibits and other information required under Section 49.8 of this chapter (relating to Threshold Criteria) are not originally submitted in the

Application (i.e. financing commitment missing entirely from the Application) staff will recommend termination of the Application".

PLEASE SEE EXHIBIT G FOR DOCUMENTATION RELATING TO THRESHOLD CRITERIA & FINANCING REQUIREMENTS

#### Quantifiable Community Participation/Neighborhood Organization Support

Section 49.8(5)(K) of the Qualified Allocation Plan requires that the applicant submit "a certification that the Applicant, Developer, or an employee or agent of the Applicant has not formed a Neighborhood Organization for purposes of §49.9(a)(2) of this chapter ... " The applicant submitted this certificate in its application under Volume 1, Tab 5. Additionally, under §49.9(a)(2)(A)(v), the applicant is required to submit with the application "documentation showing that the organization is on record with the state or county in which the development is proposed to be located." Although the submission of the QCP form that meets the requirements of this subsection constitutes being on record with the State, the QCP form requires "evidence of the organization's existence (ex. bylaws, newsletter, minutes, etc.).

The applicant claimed 24 Neighborhood Organization support points for the support of the Main Street Neighborhood Organization pursuant to the "Form For Qualified Neighborhood Organizations to Submit to TDHCA for Quantifiable Community Participation". However:

- 1. As of the date of the pre-application this organization did not exist (see Tab 9 of the pre-application, enclosed).
- 2. Per Deby Lannen, Main Street Manager for the City of Taylor, she is not aware of the "Main Street Neighborhood Organization" and "anything of that sort I hope I would have been involved in." Furthermore, per Jim Dunaway, City Manager of the City of Taylor, the organization was formed at a meeting on February 9, 2011, conducted by Jason Seale (the current landowner) and a representative of Herman Kittle, who explained the project and went over the development plans. Mr. Dunaway said "the only function was to show TDHCA that the neighbors had no problem with the application" and the organization was formed after the presentation.
- 3. The only "evidence of the organization's existence" provided to TDHCA was minutes of the February 9, 2011 meeting.

It is readily apparent that (i) the Main Street Neighborhood Organization was formed solely for purposes of §49.9(a)(2) of the Qualified Allocation Plan, (ii) the City of Taylor only became aware of the organization after the pre-application and the organization serves no purpose other than facilitating the attempt to score points for Neighborhood Organization support, which is particularly evident when the City has a Main Street Manager that is not even aware that the Main Street Neighborhood Organization exits, and (iii) mere minutes of a meeting of a group of people does not constitute evidence of the existence of an organization, such that the organization is not "on record" with TDHCA. Furthermore, the certifications by applicant, to the effect that the applicant has not formed the neighborhood organization for purposes of §49.9(a)(2) is erroneous. For the foregoing reasons, the application should not score the 24 points for Neighborhood Organization support.

PLEASE SEE EXHIBIT H FOR DOCUMENTATION RELATING TO QUANTIFIABLE COMMUNITY PARTICIPATION/NEIGHBORHOOD ORGANIZATION SUPPORT

# **EXHIBIT A**

**Community Revitalization Plan** 

Volume (4, Tab) 13)
COMMUNITY REVITALIZATION or HISTORIC PRESERVATION (§49.9(a)(13))
Application proposes:
Community Revitalization - the Development includes the use of an Existing Residential Development and proposes any Rehabilitation or any Reconstruction that is part of a Community Revitalization Plan. (§42(m)(1)(C)(iii))  Evidence to be provided to satisfy this requirement:
Volume 2, Tab 1, Part B- 2011 Existing Residential Development Certification Form is present in Volume 2, and is fully executed.
AND
A latter from the Appropriate Local Official stating there is a Community Revitalization Plan in effect and the Development is within the area covered by the plan.
If the Applicant is unable to obtain a letter from an Appropriate Local Official, then the following must be provided:
If the Community Revitalization Plan has specific boundaries, a copy of the Plan adopted by the jurisdiction or its designee and a map showing that the Development is within the area covered by the Community Revitalization Plan.
Historic Preservation - The Development includes the use of an existing building that is designated as historic by a federal or state Entity and proposes Rehabilitation (including Reconstruction) or Adaptive Reuse.
Evidence to be provided includes:
The Development Includes* the use of an existing building that is designated as historic by a federal or state entity and proposes Rehabilitation (including reconstruction) or Adaptive Reuse.
Proof of the historic designation from the appropriate Governmental Body is included.
Lotter from the Texas Historical Commission indicating the effect of the proposed rehabilitation on historical structure is included.
*The Development itself must have the designation; points in this subparagraph are not available for Developments simply located within historic districts or areas that do not have a designation on the building. The Development must include the historic building.
Rehabilitation - Application proposes to build solely Rehabilitation.
Reconstruction - Application proposes to build solely Reconstruction.
Adaptive Reuse - Application proposes to build solely Adaptive Reuse.
New Construction - the Development is New Construction and is proposed to be located in an area that is part of a Community Revitalization Plan.
Evidence to be provided includes one of the following:
Evidence to be provided to satisfy this requirement:
x A lotter from the Appropriate Local Official stating there is a Community Revitalization Plan in effect and the Development is within the area covered by the plan.
If the Applicant is unable to obtain a letter from an Appropriate Local Official, then the following must be provided:
If the Community Revitalization Plan has specific boundaries, a copy of the Plan adopted by the jurisdiction or its designee and a may showing that the Development is within the area covered by the Community Revitalization Plan.



REMEMBER TO PLACE YOUR EVIDENCE BEHIND THIS FORM



February 2, 2011

Michael A. Roderer Senior Development Associate Herman & Kittle Properties, Inc. 500 E. 96<sup>th</sup> Street, Suite 300 Indianapolis, IN 46240

RE: Main Street Commons

Dear Mike:

The City of Taylor understands you are proposing to develop approximately 2.8 acres of land located on the east side of N. Main Street approximately 450 feet south of its intersection with Carlos G Parker Blvd NW, located within the limits of the City of Taylor, as a multifamily residential apartment community for retirees and the elderly consisting of 75 units generally referred to as Main Street Commons.

As you are aware, the City of Taylor adopted a Comprehensive Plan in 2004, which encompasses the limits of the City of Taylor and its extraterritorial jurisdiction. Ordinance 2004-27, which evidences the adoption of this plan is included herewith for your reference. Chapter 5 of the 2004 Comprehensive Plan addresses the City's housing needs. Main Street Commons will meet two objectives of the City's Comprehensive Plan relative to housing. First, it will result in the demolition of two dilapidated residential structures currently located on the subject property, which will contribute positively to the overall revitalization and development trends of the surrounding area. Secondly, it will provide high-quality housing opportunities for retirees and the elderly.

Please don't hesitate to contact me if I can be of further assistance or provide additional information regarding the City of Taylor 2004 Comprehensive Plan.

Regards.

Bob van Til, AICP, CEcD

**Community Development Director** 

City of Taylor

512-352-5990 x 16

#### ORDINANCE No. 2004-27

AN ORDINANCE ADOPTING THE 2004 COMPREHENSIVE PLAN FOR THE CITY OF TAYLOR, PROVIDING A SAVINGS CLAUSE; REPEALING ALL ORDINANCES OR PARTS OF ORDINANCES IN CONFLICT HEREWITH.

WHEREAS, the city of Taylor intends to ensure efficient delivery of public services; and

WHEREAS, the city of Taylor intends to coordinate public and private investments and minimize conflict between land uses; and

WHEREAS, the city of Taylor intends to manage growth in and orderly manner; and

WHEREAS, the city of Taylor intends to provide a rational and reasonable basis for making decisions about the community; and

WHEREAS, funding for the 2004 Comprehensive Plan was made possible by a grant from the Office of Rural and Community Affairs with matching funds provided by the City and the Taylor Economic Development Corporation.

NOW, THEREFORE, BE IT ORDAINED BY THE CITY COUNCIL OF THE CITY OF TAYLOR, TEXAS;

SECTION I Under the authority vested in the City Council of the city of Taylor by Chapter 213 of the Local Government Code, the city of Taylor hereby adopts the 2004 Comprehensive Plan for the city of Taylor, a copy of which was presented to and considered during a public hearing on December 9, 2004.

SECTION II All ordinances, parts of ordinances, or resolutions, or parts of resolutions in conflict herewith, are expressly repealed.

SECTION III. The validity of any section or provision of this ordinance shall not invalidate other sections or provisions thereof.

SECTION IV In accordance with article 8 of the City Charter, this ordinance was introduced before the City Council on the 9th day of December, 2004.

PASSED AND APPROVED THIS 13 DAY OF JOYNGA , 2005

Donald R. Hill, Mayor

ATTEST

Susan Brook, City Clerk

- (i) an Applicant or Related Party; and
- (ii) any Person who is:
  - (i) active in the construction, rehabilitation, ownership, or Control of the proposed Development, including:
    - (-a-) a General Contractor; and
    - (-b-) a Developer; and
    - (-c-) a General Partner, Principal or Affiliate of a General Partner or General Contractor; or
  - employed as a consultant, lobbyist, or attorney by an Applicant or a Related Party.
- (B) During the period beginning on the first date of the Application Acceptance Period and ending on the date the Board makes a final decision with respect to the approval of any Application in that Application Round, an employee of the Department may communicate about any Application with the following Persons:
  - (i) the Applicant or a Related Party; and
  - (ii) any Person who is:
    - active in the construction, rehabilitation, ownership, or Control of the proposed Development, including:
      - (-a-) a General Partner or General Contractor; and
      - (-b-) a Developer: and
      - (-c-) a Principal or Affiliate of a General Partner or General Contractor; or
    - (ii) employed as a consultant, lobbyist or attorney by the Applicant or a Related Party.
- (C) A communication under paragraph (2) of this subsection may be oral or in any written form, including electronic communication through the internet, and must satisfy the following conditions:
  - the communication must be restricted to technical or administrative matters directly affecting the Application;
  - (ii) the communication must occur or be received on the premises of the Department during established business hours; and
  - (iii) a record of the communication must be maintained and included with the Application for purposes of Board review and must contain the following information:
    - (i) the date, time, and means of communication;
    - (ii) the names and position titles of the Persons involved in the communication and, if applicable, the Person's relationship to the Applicant;
    - (iii) the subject matter of the communication; and
    - (IV) a summary of any action taken as a result of the communication.
- (D) Notwithstanding subparagraph (A) or (B) of this paragraph, a Board member or Department employee may communicate without restriction with a Person listed in subparagraph (A) or (B) of this paragraph during any Board meeting or public hearing held with respect to the Application, but not during a recess or other non-record portion of the meeting or hearing.
- (E) Subparagraph (A) of this paragraph does not prohibit the Board from participating in social events at which a Person with whom communications are prohibited may, or will be present, provided that all matters related to Applications to be considered by the Board will not be discussed.
- (2) Administrative Deficiency Process. The purpose of the Administrative Deficiency process is to allow the Applicant an opportunity to provide clarification or correction to information originally submitted in the Application. For example, if exhibits and other information required under \$49.8 of this chapter (relating to Threshold Criteria) are not originally submitted in the Application (i.e. financing commitment missing entirely from

the Application) staff will recommend termination of the Application. However, for information missing in part from the Application (i.e. financing commitment is submitted but it is not executed by the lender) staff will request the missing or corrected information via an Administrative Deficiency. For exhibits and other information required under \$49.9 of this chapter (relating to Selection Criteria) not originally submitted in the Application (i.e. Community Revitalization Plan or letter from Appropriate Local Official missing entirely from the Application) staff will not award points for that item, even if points were requested in the Applicant's Self Scoring Form. For information missing in part from the Application (i.e. the letter from the Appropriate Local Official does not include all required information) staff will request the missing information via an Administrative Deficiency and award points provided the information submitted in response to the Administrative Deficiency is satisfactory to the Department.

- Administrative Deficiencies for Applications submitted under the State Housing Credit Ceiling and Rural Rescue Applications. If an Application contains Administrative Deficiencies which, in the determination of the Department staff, require clarification or correction of information submitted at the time of the Application, the Department staff may request clarification or correction of such Administrative Deficiencies. Because the review for Eligibility, Selection, Threshold Criteria, Quantifiable Community Participation (QCP) and review for financial feasibility by the Department's Real Estate Analysis Division may occur separately, Administrative Deficiency requests may be made during any of these reviews. The Department staff will request clarification or correction in a deficiency notice in the form of an e-mail, or if an e-mail address is not provided in the Application, by facsimile, and a telephone call (only if there has not been confirmation of the receipt of the e-mail within twenty-four (24) hours) to the Applicant and one other party identified by the Applicant in the Application advising that such a request has been transmitted. If Administrative Deficiencies are not clarified or corrected to the satisfaction of the Department by 5:00 p.m. on the fifth business day following the date of the deficiency notice, then five (5) points shall be deducted from the Selection Criteria score for each additional day the deficiency remains unresolved. If Administrative Deficiencies are not clarified or corrected by 5:00 p.m. on the seventh business day following the date of the deficiency notice, then the Application shall be terminated. The time period for responding to a deficiency notice begins at the start of the business day following the deficiency notice date. Deficiency notices may be sent to an Applicant prior to or after the end of the Application Acceptance Period. An Applicant may not change or supplement any part of an Application in any manner after the filing deadline, and may not add any Set-Asides, increase the requested credit amount, revise the Unit mix (both income levels and bedroom mixes), or adjust their self-score except in response to a direct request from the Department as a result of an Administrative Deficiency or by approved amendment of an Application after a commitment or allocation of tax credits as further described in \$49.13(b) of this chapter (relating to Board Reevaluation) (\$2306.6708). This Administrative Deficiency process applies to requests for information made by the Real Estate Analysis Division during their review. To the extent that the review of Administrative Deficiency documentation during the review alters the score assigned to the Application, Applicants will be re-notified of their final score.
- (B) Administrative Deficiencies for Tax Exempt Bond Applications, If an Application contains deficiencies which, in the determination of the Department staff, require clarification or correction of information submitted at the time of the Application, the Department staff may request clarification or correction of such Administrative Deficiencies. Because the review for Eligibility, Threshold Criteria, and review for financial feasibility by the Department's Real Estate Analysis Division may occur separately. Administrative Deficiency requests may be made during any of these

- official pronouncements issued thereunder by the U.S. Department of the Treasury or the Internal Revenue Service (IRS).
- (7) Certificate of Reservation—The notice given by the Texas Bond Review Board (TBRB) to an issuer reserving a specific amount of the state ceiling for a specific issue of bonds.
- (8) Community Revitalization Plan--A published document under any name, approved and adopted by the local Governing Body or, if the Governing Body has lawfully assigned responsibility for oversight of communication or activities to a body created or sponsored by that Governing Body, the vote of the Governing Body so designated, by ordinance, resolution, or vote that targets specific geographic areas for revitalization and development of residential developments.
- (9) Competitive Housing Tax Credits--Tax credits available from the State Housing Credit Celling.
- (10) Determination Notice--A notice issued by the Department to the Development Owner of a Tax-Exempt Bond Development which specifies the Department's determination as to the amount of tax credits that the Development may be eligible to claim pursuant to \$42(m)(1)(D) of the Code.
- (11) Development Site--The area, or if scattered site, areas, on which the Development is proposed to be located.
- (12) Economically Distressed Area--A county that contains an area that meets the criteria for an economically distressed area under \$17.92(1), Texas Water Code, and has adopted and enforces the model rules under \$16.343, Texas Water Code.
- (13) Eligible Basis--With respect to a building within a Development, the building's Eligible Basis pursuant to \$42(d) of the Code.
- (14) Existing Residential Development--Any Development Site which contains existing residential Units at the time the Application is submitted to the Department.
- (15) Housing Credit Allocation-An allocation by the Department to a Development Owner for a specific Application of Housing Tax Credits in accordance with the provisions of this chapter.
- (16) Housing Credit Allocation Amount—With respect to a Development or a building within a Development, the amount the Department determines to be necessary for the financial feasibility of the Development and its viability as a Development throughout the affordability period which the Board allocates to the Development.
- (17) Qualified Nonprofit Organization--An organization that meets the requirements of Texas Government Code \$2306.6706 and \$2306.6729.
- (18) Qualified Nonprofit Development--A Development in which a Qualified Nonprofit Organization is to own an interest in the Development directly or through a partnership and materially participates (within the meaning of \$469(h) of the Code) in the development and operation of the development throughout the Compliance Period.
- (19) State Housing Credit Ceiling--The aggregate amount of Housing Credit Allocations that may be made by the Department during any calendar year, as determined from time to time by the Department in accordance with applicable federal law, including \$42(h)(3)(C) of the Code.
- (20) Supportive Housing--Residential rental developments intended for occupancy by individuals or households in need of specialized and specific non-medical services in order to maintain independent living.

- (24) Colonia--A geographic Area that is located in a county some part of which is within 150 miles of the international border of this state, that consists of 11 or more dwellings that are located in close proximity to each other in an area that may be described as a community or neighborhood, and that:
  - (A) Has a majority population composed of individuals and families of low-income and very low-income, based on the federal Office of Management and Budget poverty index, and meets the qualifications of an economically distressed Area under §17.921, Texas Water Code; or
  - (B) Has the physical and economic characteristics of a colonia, as determined by the Department.
- (25) Commitment--A legally binding written contract, setting forth the terms and conditions under which housing tax credits, loans, grants or other sources of funds or financial assistance will be made available.
- (26) Community Revitalization Plan-A published document under any name, approved and adopted by the local Governing Body or, if the Governing Body has lawfully assigned responsibility for oversight of communication or activities to a body created or sponsored by that Governing Body, the vote of the Governing Body so designated, by ordinance, resolution, or vote that targets specific geographic areas for revitalization and development of residential developments.
- (27) Comparable Unit--A Unit, when compared to the subject Unit, similar in overall condition, location, unit amenities, utility structure, and common amenities, and:
  - (A) for purposes of calculating the inclusive capture rate targets the same population and is likely to draw from the same demand pool;
  - (B) for purposes of estimating the Restricted Market Rent targets the same population and is similar in net rentable square footage and number of bedrooms; or
  - (C) for purposes of estimating the subject Unit market rent does not have any income or rent restrictions and is similar in net rentable square footage and number of bedrooms.
- (28) Competitive Housing Tax Credits--Tax credits available from the State Housing Credit Ceiling.
- (29) Compliance Period--Means with respect to any building, the period of 15 taxable years beginning with the 1st taxable year of the credit period.
- (30) Contract Rent--Maximum rent limits based upon current and executed rental assistance contract(s), typically with a federal, state or local governmental agency.
- (31) Control (including the terms "Controlling," "Controlled by," and/or "under common Control with")--The power or authority to manage, direct, superintend, restrict, regulate, govern, administer, or oversee. Controlling entities of a partnership include the general partners, special limited partners when applicable, but not investor limited partners. Controlling entities of a limited liability company include the managing members, and any members with 10% or more ownership of the limited liability company, and any members with authority similar to that of a general partner in a limited partnership. Multiple Persons may be deemed to simultaneously have control.

#### Volume 4. Tab 13. (V4 T13) Community Revitalization. Historic Preservation or Rehabilitation (Maximum 6 points)

- Volume 2, Tab 1, Part B- 2011 Existing Residential Development Certification Form must be present in Volume 2, and must be fully executed.
  - o Community Revitalization
    - Submit a letter from the Appropriate Local Official stating that the Development Site is located within the area covered by the Community Revitalization Plan; or
    - Only if the Community Revitalization Plan has specific boundaries, a copy of the plan, adopted by the jurisdiction or its designee and a map showing that the Development is within the area covered by the Community Revitalization Plan.
    - Submit evidence that the Community Revitalization Plan has been adopted by the local Governing Body by ordinance, resolution or specific vote.

#### Historic Preservation

Developments proposing Rehabilitation (including Reconstruction) or Adaptive Reuse, which include the use of an existing building that is designated as historic by a federal or state Entity.

- o The historic building itself must be part of the Development; points in this subparagraph are not available for Developments simply iocated within historic districts or areas that do not have a designation on the building. The Development must include the historic building.
- Submit proof of the historic designation from the appropriate Governmental Entity. As a resource, information regarding state and federal historic designations can be printed from the following site: http://atlas.thc.state.tx.us/index.asp.
- Developments proposing solely Rehabilitation (includes Reconstruction), solely Reconstruction or solely Adaptive Reuse.
- New Construction Development proposed to be located in an area that is part of a Community Revitalization Plan (this item worth 3 points).

#### Volume 4. Tab 14. (V4 T14) Pre-Application Incentive Points (Maximum 6 points)

- To be eligible for Pre-Application Incentive Points the Applicant must be able to affirm the following:
  - The site under control is identical to or is a reduced portion of the site as proposed in the Pre-Application; and
  - o The Application has met the Pre-Application Threshold Criteria as determined by the Department: and
  - A certification must be included as part of the exhibit, signed by the Principals who signed the site control at Pre-Application, confirming that they are the same Principals at Application; and
  - The Development must serve the same target population (general or elderly) as indicated in the Pre-Application; and



## **EXHIBIT B**

## Leveraging of Private, State and Federal Resources

#### Volume/4, Tab/26 LEVERAGING OF PRIVATE, STATE AND FEDERAL RESOURCES (§49.9(a)(26))

Complete the following information for 1 point under §49.9(a)(26) of the 2011 QAP. Applicants may submit enough sources to substantiate the point request. For example, two sources may be submitted if each is for an amount equal to 1% of the Total Housing Development Cost.

The funding must be equal to or greater than 2% of the Total Housing Development Costs, without rounding, reflected in the Volume 1, Tab 3, Part A. Development Cost Schedule. In addition, the Volume 1, Tab 2, Part B. Rent Schedule must show that at least 3% of all low-income Units are designated to serve individuals or families with incomes at or below 30% AMGI.

IMPORTANT: Funding sources used for points under §49.9(a)(5) may be used for this point item but funding may not earn points twice. Funds committed must be enough so that both requests can be covered by the committed funds without counting any of the funds more than once.

Complete one for	m for each sco	re. Use additional pages if necessary,		
1. Name of Pr	ivate, State or I	Federal Funding Entity: Jon Jessup		
2. Funding So  X Loan	urce. Refer to I	HTC Procedures Manual and 2011 QAP for specific requirements of e	ach funding source. Check one box.	
	Source:	Jon Jessup, private individual	\$210,700	
	Source:		A Charles	
	Source:		Control of the Control	
	Total Loan Am	ount attributed to the Total Housing Development Costs:	\$210,70D	
Grant				
	Source:	<u> 1888 - British Grand, Administration (1888)</u>		
	Source:			
	Source:			
	Total Grant An	rount attributed to the Total Housing Development Costs:	50	
		will only qualify if there is a Notice of Funding Availability (NOFA) out i	or available funds and the Applicant is clig	ible under
	Total Amount	stiributed to the Total Housing Development Costs:		
For in-	Contribution kind contribution contribution.	ns, avidence must be submitted from a private, state or federal resource w	bich substantiates the value of the	
	Source:	Landra Carlos Ca	<u></u>	
	Source:		The Control	
	Source:			
	Total Amount of	stiributed to the Total Housing Development Costs (from August 1, 2011 in Service date):	\$0	
	Type of in-king	d contribution:		

# LEVERAGING OF PRIVATE, STATE AND FEDERAL RESOURCES (§49.9(a)(26)) (cont.) Development Based Rental Subsidies from private, state or federal resource may qualify under this section if evidence of the romaining value of the contract is submitted rom the source. In this case, the value of the contract does not include past subsidies Total Amount of Remaining Subsidy (August 1, 2011 through expiration of contract): 3. Evidence of Funding. One of the following must be submitted. Yearly or any individual or entity acting on behalf of the proposed Application and that none of the funds committed were first provided to the entity by the Applicant, the Developer, Consultant, Related Party or any individual or entity acting on behalf of the proposed Application, unless the Applicant itself is a Unit of General Local Government or Governmental instrumentality. Copy of the application to the funding entity and a letter from the funding entity indicating that the application was received. The Application should include the amount and terms of the proposed funding. For in-kind contributions and development based rental subsidies, a letter from the funding entity substantiating the anticipated value must be provided.

REMEMBER TO SUBMIT YOUR EVIDENCE BEHIND THIS FORM

- Volume 4. Tab 25. (V4 T24) Developments Intended for Eventual Tenant Ownership - Right of First Refusal (Maximum 1 point
- Volume 4. Tab 26. (V4 T26) Leveraging of Private. State. and Federal Resources (Maximum 1 point)
  - Applicants may submit enough sources to substantiate the point request. For example, two sources may be submitted if each is for an amount equal to 2% of the Total Housing Development Cost (do not round).
    - o Funding sources used for points under §49.9(a)(5) may be used for this point item but funding may not earn points twice. Funds committed must be enough so that both requests can be covered by the committed funds without counting any of the funds more than once.
    - o The funding must be a loan, grant, in-kind contribution, or development based rental subsidy from a federal, state or private source in additional to the primary funding (construction and permanent loans) that is proposed to be utilized and cannot be from the same source or an affiliated source. Qualifying funds awarded through local entities may qualify points if the original source of the funds is from a private, state, or federal source and a statement from the local entity is provided that attests that the original source of funds is from a private, state, or federal source and identifies the original source of funds.
    - o Funding must be equal to or greater than 2% (do not round) of the Total Housing Development Costs reflected in Volume 1, Tab 3 Part A. Development Cost Schedule.
    - o Volume 1, Tab 2 Part B. Rent Schedule must show that at least 3% (do not round) of all low-income Units are designated to serve individuals or families with incomes at or below 30% of AMGI.
    - o All funding, including in-kind contributions (except Development Based Rental Subsidies), must be reflected in the *Volume 1, Tab 4, Part A. Summary Sources and Uses* form, the and Volume 1, Tab 4, Financing Narrative.
    - Only enough sources to substantiate the points requested may be submitted, and all submitted sources must be shown on the Volume 1, Tab 4, Part A. Summary Sources and Uses of Funds. Do not submit more sources than are needed for points.
  - Eligible Funding Sources include:
    - o Loans and Grants (including Capital Grant Funds and HOPE VI funds)
      - Must be reflected on Volume 1, Tab 4, Part A. Summary Saurces and Uses of Funds form, and Volume 1, Tab 4, Financing Narrative.
      - Must be in addition to the primary funding and cannot be issued from the same primary funding source, or an affiliated source, as the primary funding.
    - o TDHCA HOME or Housing Trust Fund
      - Only eligible if a NOFA is released and HOME or HTF funds are available.
      - Must be reflected on Volume 1, Tab 4, Part A. Summary Sources and Uses of Funds form, and Volume 1, Tab 4, Financing Narrative.
    - o In-kind Contributions
      - Evidence from the funding entity that substantiates the value of the contribution must be provided.
      - Must be reflected on Volume 1, Tab 4, Part A. Summary Sources and Uses of Funds form, and Volume 1, Tab 4, Financing Narrative.
    - o Development Based Rental Subsidies

- Bvidence of the remaining value of the contract, from the funding source, must be submitted. If a signed contract is submitted, the remaining value of the subsidies must be evident. It must also be evident that the contract does not include past subsidies.
- One of the following must be submitted:
  - o Commitment of funds. The commitment must include a statement that the provider of funds is not the Applicant, the Developer, Consultant, Related Party or any individual or entity acting on behalf of the proposed Application and that none of the funds committed were first provided to the entity by the Applicant, the Developer, Consultant, Related Party or any individual or entity acting on behalf of the proposed Application, unless the Applicant itself is a Unit of General Local Government; or
  - o Application for funding and letter from the funding entity indicating that the application was received. The application should include the amount and terms of the proposed funding.
  - o Funding must have already been applied for using the funding institution's application and normal process.

#### Volume 4. Tab 27. (V4 T27) Third Party Funding Outside of Qualified Census Tracts (Maximum 1 point)

Provide evidence that the Development has received a commitment (an application alone will not suffice) for Third-Party funding and the Development is not inside a Qualified Census Tract. The provider of the funds must attest to the fact that they are not the Applicant, Developer, Consultant, Related Party or any individual or entity acting on behalf of the Application and attest that none of the funds committed were first provided to the entity by the Applicant, Developer, Consultant, Related Party or any individual or entity acting on behalf of the proposed Application. The Development also must have 10% of its Units restricted at 30% AMGI or less for rent and income and the commitment of funds must be equal to or greater than 2% (do not round) of the Total Development Costs. TDHCA HOME and Housing Trust Fund sources will not qualify for points and funding sources and amounts used for points under §49.9(a)(5) may not be used for this point item.

#### **♦ Volume 4. Tab 28. (V4 T28) Scoring Criteria Imposing Penalties**

- §49.9(a)(28)(A) Applicants that request extensions for submitting the Carryover Allocation Agreement and/or 10% Test packages will have five points deducted from their Application scores for each extension request made.
  - o A five-point deduction will be made for each Carryover Allocation extension and a five-point deduction will be made for each 10% Test extension requested. The penalty will be calculated and assessed based on the 2011 Application Round. Penalties will NOT be imposed for extensions that were requested on Developments that involved Rehabilitation when the Department is the primary lender, or for Developments that involve TRDO-USDA as a lender if TRDO-USDA or the Department is the cause for the Applicant not meeting the deadline.
  - o No documentation is required behind the tab for this penalty item.
- §49.9(a)(30)(C) Penalties will be imposed on an Application if a Developer or Principal of the Applicant violates §49.12(a) relating to Adherence to Obligations.

- (24) Colonia--A geographic Area that is located in a county some part of which is within 150 miles of the international border of this state, that consists of 11 or more dwellings that are located in close proximity to each other in an area that may be described as a community or neighborhood, and that:
  - (A) Has a majority population composed of individuals and families of low-income and very low-income, based on the federal Office of Management and Budget poverty index, and meets the qualifications of an economically distressed Area under §17.921, Texas Water Code; or
  - (B) Has the physical and economic characteristics of a colonia, as determined by the Department.
- (25) Commitment--A legally binding written contract, setting forth the terms and conditions under which housing tax credits, loans, grants or other sources of funds or financial assistance will be made available.
- (26) Community Revitalization Plan-A published document under any name, approved and adopted by the local Governing Body or, if the Governing Body has lawfully assigned responsibility for oversight of communication or activities to a body created or sponsored by that Governing Body, the vote of the Governing Body so designated, by ordinance, resolution, or vote that targets specific geographic areas for revitalization and development of residential developments.
- (27) Comparable Unit--A Unit, when compared to the subject Unit, similar in overall condition, location, unit amenities, utility structure, and common amenities, and:
  - (A) for purposes of calculating the inclusive capture rate targets the same population and is likely to draw from the same demand pool;
  - (B) for purposes of estimating the Restricted Market Rent targets the same population and is similar in net rentable square footage and number of bedrooms; or
  - (C) for purposes of estimating the subject Unit market rent does not have any income or rent restrictions and is similar in net rentable square footage and number of bedrooms.
- (28) Competitive Housing Tax Credits-Tax credits available from the State Housing Credit Ceiling.
- (29) Compliance Period.-Means with respect to any building, the period of 15 taxable years beginning with the 1st taxable year of the credit period.
- (30) Contract Rent--Maximum rent limits based upon current and executed rental assistance contract(s), typically with a federal, state or local governmental agency.
- (31) Control (including the terms "Controlling," "Controlled by," and/or "under common Control with")--The power or authority to manage, direct, superintend, restrict, regulate, govern, administer, or oversee. Controlling entities of a partnership include the general partners, special limited partners when applicable, but not investor limited partners. Controlling entities of a limited liability company include the managing members, and any members with 10% or more ownership of the limited liability company, and any members with authority similar to that of a general partner in a limited partnership. Multiple Persons may be deemed to simultaneously have control.

## **EXHIBIT C**

3<sup>rd</sup> PARTY FUNDING COMMITMENT OUTSIDE OF QUALIFIED CENSUS TRACTS

	THIRD	_PARTV	FUNDIN	C COMM	ITMEN	TOTITOT	DE OF	DILATIF	TED CE	NSUS TI	ACTS (	840 0/s	1(27))
研查	(4)(3)前次	Straight in	e structure to win		Production of the	Volume	4, Tab 2	<b>7</b> (1)				3677° (2)	e service de la company de La company de la company d
40.00	THE RESERVE	A CONTRACT CONTRACT	2017年前,李连,上海美典的代展。	\$P\$、快点中"\$P\$更加大的这样"爱丽了	-0.13 (4.17) 3.143 (4.17)	· · · · · · · · · · · · · · · · · · ·	Programme of the Control of the Cont	医多种的 化氯化烷酸	V 2007 1 4 4 1 1 1 1 1 1	· · · · · · · · · · · · · · · · · · ·	A San Francisco	1,000	しゃりがいかいん

Complete the following information for 1 point under §49.9(a)(27) of the 2011 QAP. Use additional pages if necessary. For all sources, submit the funding commitment behind this tab. All sources must be included in the Volume 1, Tab 4, Part A. Summary of Sources and Uses form and Volume 1, Tab 4, Part B. Financing Narrative. Funding must equal at least 2% of the Total Housing Development Costs, without rounding, reflected in the Volume 1. Tab 3, Part A. Development Cost Schedule. The Development must be located outside a qualified census tract and have at least 10% of the units in the Development serving households at 36% AMGI or below. The funding source can not be a commercial lender. Funds from the Department's HOME and Housing Trust Fund sources are not eligible for these points.

Funding Source:	Jun Jessun	
Total Amount:	\$210,700	
Percentage of Development Cos	st: 2%	

X Copy of commitment of funds is attached. The commitment must include a statement that the provider of funds is not the Applicant, the Developer, Consultant, Related Party or any individual or entity acting on behalf of the proposed Application and that none of the funds committed were first provided to the entity by the Applicant, the Developer, Consultant, Related Party or any individual or entity acting on behalf of the proposed Application.



REMEMBER TO SUBMIT EVIDENCE BEHIND THIS FORM

#### Jon Jessup 111 Monument Circle Chase Tower, Suite 4750 Indianapolis, Indiana 46204

Phone: (317) 713-2100; Fax: (317) 713-2103

Raquel Morales TDHCA PO Box 13941 Austin, TX 78701

RE: Private Funding Commitment, TDHCA Application # 11077 Main Street Commons

Dear Ms. Morales:

Per the 2011 QAP (Section 49.9(a)(26)) please consider this to be a formal commitment of private funds to the above referenced application to be located in Taylor, TX. The commitment amount is \$210,700 or approximately 2 percent of the total development cost of the project. The repayment term of the loan is expected to last one year or until placed in service which ever is longer, the terms of which will be AFR at time of closing should the application receive an award from TDHCA.

Please note that I am not the Applicant, the Developer, Consultant, Related Party, or any individual acting on behalf of the proposed Application and that none of the funds that I have committed were first provided to me by the Applicant, the Developer, Consultant, Related party or any individual or entity acting on behalf of the proposed Application.

Sincerely,

Jon Jessup

- (24) Colonia--A geographic Area that is located in a county some part of which is within 150 miles of the international border of this state, that consists of 11 or more dwellings that are located in close proximity to each other in an area that may be described as a community or neighborhood, and that:
  - (A) Has a majority population composed of individuals and families of low-income and very low-income, based on the federal Office of Management and Budget poverty index, and meets the qualifications of an economically distressed Area under §17.921, Texas Water Code; or
  - (B) Has the physical and economic characteristics of a colonia, as determined by the Department.
- (25) Commitment-A legally binding written contract, setting forth the terms and conditions under which housing tax credits, loans, grants or other sources of funds or financial assistance will be made available.
- (26) Community Revitalization Plan-A published document under any name, approved and adopted by the local Governing Body or, if the Governing Body has lawfully assigned responsibility for oversight of communication or activities to a body created or sponsored by that Governing Body, the vote of the Governing Body so designated, by ordinance, resolution, or vote that targets specific geographic areas for revitalization and development of residential developments.
- (27) Comparable Unit--A Unit, when compared to the subject Unit, similar in overall condition, location, unit amenities, utility structure, and common amenities, and:
  - (A) for purposes of calculating the inclusive capture rate targets the same population and is likely to draw from the same demand pool;
  - (B) for purposes of estimating the Restricted Market Rent targets the same population and is similar in net rentable square footage and number of bedrooms; or
  - (C) for purposes of estimating the subject Unit market rent does not have any income or rent restrictions and is similar in net rentable square footage and number of bedrooms.
- (28) Competitive Housing Tax Credits--Tax credits available from the State Housing Credit Ceiling.
- (29) Compliance Period--Means with respect to any building, the period of 15 taxable years beginning with the 1st taxable year of the credit period.
- (30) Contract Rent-Maximum rent limits based upon current and executed rental assistance contract(s), typically with a federal, state or local governmental agency.
- (31) Control (including the terms "Controlling," "Controlled by," and/or "under common Control with")--The power or authority to manage, direct, superintend, restrict, regulate, govern, administer, or oversee. Controlling entities of a partnership include the general partners, special limited partners when applicable, but not investor limited partners. Controlling entities of a limited liability company include the managing members, and any members with 10% or more ownership of the limited liability company, and any members with authority similar to that of a general partner in a limited partnership. Multiple Persons may be deemed to simultaneously have control.

- Evidence of the remaining value of the contract, from the funding source, must be submitted. If a signed contract is submitted, the remaining value of the subsidies must be evident. It must also be evident that the contract does not include past subsidies.
- · One of the following must be submitted:
  - Commitment of funds. The commitment must include a statement that the provider of funds is not the Applicant, the Developer, Consultant, Related Party or any individual or entity acting on behalf of the proposed Application and that none of the funds committed were first provided to the entity by the Applicant, the Developer, Consultant, Related Party or any individual or entity acting on behalf of the proposed Application, unless the Applicant itself is a Unit of General Local Government; or
  - Application for funding and letter from the funding entity indicating that the application was received. The application should include the amount and terms of the proposed funding.
  - Funding must have already been applied for using the funding institution's application and normal process.

#### ❖ Volume 4. Tab 27. (V4 T27) Third Party Funding Outside of Qualified Census Tracts (Maximum 1 point)

• Provide evidence that the Development has received a commitment (an application alone will not suffice) for Third-Party funding and the Development is not inside a Qualified Census Tract. The provider of the funds must attest to the fact that they are not the Applicant, Developer, Consultant, Related Party or any individual or entity acting on behalf of the Application and attest that none of the funds committed were first provided to the entity by the Applicant, Developer, Consultant, Related Party or any individual or entity acting on behalf of the proposed Application. The Development also must have 10% of its Units restricted at 30% AMGI or less for rent and income and the commitment of funds must be equal to or greater than 2% (do not round) of the Total Development Costs. TDHCA HOME and Housing Trust Fund sources will not qualify for points and funding sources and amounts used for points under §49.9(a)(5) may not be used for this point item.

#### Volume 4. Tab 28. (V4 T28) Scoring Criteria Imposing Penalties

- §49.9(a)(28)(A) Applicants that request extensions for submitting the Carryover Allocation Agreement and/or 10% Test packages will have five points deducted from their Application scores for each extension request made.
  - o A five-point deduction will be made for each Carryover Allocation extension and a five-point deduction will be made for each 10% Test extension requested. The penalty will be calculated and assessed based on the 2011 Application Round. Penalties will NOT be imposed for extensions that were requested on Developments that involved Rehabilitation when the Department is the primary lender, or for Developments that involve TRDO-USDA as a lender if TRDO-USDA or the Department is the cause for the Applicant not meeting the deadline.
  - No documentation is required behind the tab for this penalty item.
- §49.9(a)(30)(C) Penalties will be imposed on an Application if a Developer or Principal of the Applicant violates §49.12(a) relating to Adherence to Obligations.

## **EXHIBIT D**

**HOME Match Requirement** 

Per the HOME Program Rule at 10 TAC §53.80, Match equal to 2% of the HOME award must be provided (except applications awarded under Persons with Disabilities Set-Aside or applications financed with USDA 515 funds). To the extent that Match in the amount of 5% of the HOME award is provided, the interest rate may be adjusted to as low as 0%; otherwise, the interest rate will be as low as 2%.

PERSON FRANCISM OF THE COSTS

Indicate the amount of Match funds provided and the source in the appropriate spaces in the table below. Provide supporting documentation in the form of firm commitments from the source of the matching funds. If a property tax abatement is pledged as Match, include a letter from the appropriate appraisal district documenting a specific cash value and duration for the abatement.

TYPE OF MATCH PLEDGED	Pledged Amount	Source of Funds
Non-Federal Grants	\$	
Waived, foregone or deferred fees and charges (ex: debris removal and container fees, tap fees, building permits, other mandatory fees charged by the local municipality) CANNOT INCLUDE DEVELOPER FEES	\$	
Below-Market Financing**	\$	
Property Tax Abatement**	\$	
Donated Non-Professional Labor	\$	
Donated Professional Labor	\$ 20,000	S2A Development Consulting, LLC
Non-Federally Funded Infrastructure	\$	
Rental Value of Donated Use of Site Preparation or Construction Equipment	\$	
Donated Construction Materials	\$	
Donated Site Preparation	\$	
Donated Demolition Services	\$	
Donated Real Property	\$	
Total Value of Match Pledged:	\$ 20,000	
Percentage of Project Funds to be Matched (Total Value of Match /Project Funds Requested)		

<sup>\*</sup>Generally, a related party contribution to the development is not considered eligible Match. Please contact the Department for specific examples that are not provided in the following guidance.

<sup>\*\*</sup>See following page for additional guldance and examples.



June 18, 2010

Mr. Chris Law, Administrator
Multifamily HOME Program
Texas Department of Housing and Community Affairs
221 East 11<sup>th</sup> Street
Austin, Texas 78701

Re: Donated Consulting Services for Main Street Commons

Dear Mr. Law:

In accordance with the HOME program rules regarding the value of donated services counted as match for a TDHCA HOME award, S2A Development Consulting agrees to donate services valued at \$20,000 to the Main Street Commons project. These services may include assembling and filing the HOME application, site monitoring, and other development consulting services typically provided by our company. If awarded HOME funds, we will develop a formal service agreement that outlines in detail the scope of work to be performed by our company and the value of these services.

If you have any questions or require clarification, please let me know.

Sincerely,

Sarah H. Andre

whichever is later. For release of retainage the down date endorsement must be dated at least thirty (30) days after the date of construction completion;

- (2) For hard construction costs, documentation of the total construction costs incurred and costs incurred since the last disbursement of funds. Such documentation must be signed by the General Contractor and certified by the Development architect and is generally in the form of an AIA Form G702 or G703;
- (3) If applicable, up to 50% of Project funds for an Activity may be drawn before providing evidence of Match. Thereafter, each CA or RSP must provide evidence of Match, including the date of provision, in accordance with the percentage of Project funds disbursed;
- (4) Certification that its fiscal control and fund accounting procedures are adequate to assure the proper disbursal of, and accounting for, funds provided, no Person that would benefit from the award of HOME funds has provided a source of Match or has satisfied the Development Owner's cash reserve obligation or made promises in connection therewith; that each request for disbursement of HOME funds is for the actual cost of providing a service and that the service does not violate any conflict of interest provisions;
- (5) Original, executed, legally enforceable loan documents for each assisted Household containing remedies adequate to enforce any applicable affordability requirements. Original documents must evidence that such agreements have been recorded in the real property records of the county in which the housing unit is located and the original documents must be returned, duly certified as to recordation by the appropriate county official;
- (6) Developer fee schedule, Disbursement of Developer fees will be conditioned as follows:
  - (A) For Developments in which the Loan is secured by a first lien deed of trust against the property, 75% shall be disbursed in accordance with percent of construction completed (i.e. 75% of the total allowable fee will be multiplied by the percent completion) as documented by the construction contract and as may be verified by an inspection by the Department and 25% shall be disbursed at the time that the property reaches an occupancy of 50% or at release of retainage, whichever is later; or
  - (B) For Developments in which the Loan is not secured by a first llen deed of trust or the Development is also utilizing Housing Tax Credits to finance development, Developer fees will not be reimbursed by the Department unless the other lenders and syndicator confirm in writing that they do not have an existing or planned agreement to govern the disbursement of Developer fees and expect that Department funds shall be used to fund Developer fees. Provided this requirement is met, developer fees shall be reimbursed in the same manner as described in subparagraph (A) of this paragraph; and
  - (C) The Department may reasonably withhold any disbursement of developer fees if it is determined that is not progressing as necessary to meet Contract benchmarks or that cost overruns may put the Department's funds or completion within budget at risk. Once a reasonable alternative that is deemed acceptable by the Department has been provided, disbursement of the remaining fee may occur;

Page 53 of 58

		Yolum	ii, Tabii								
			ITY OVERVIEW								
1. Multifamily Rental Deve	elopment Name and	Location									
Development Name:	Main Street Commons Region: 7										
Addross:	East side of Main Street, South of Carlos Parker										
City;	Taylor	County:	Williamson	ZIP: 76574-0000							
If a Pre-Application was a	submitted, enter TDHO	A assigned Development	number: 11077								
•											
2. Target Population (Scien	rt by Placing a "x");		3. Construction Type (Sel	ect Only One by Placing a "x"):							
General	🔲 Sup	portive Housing	X New Construction	Adaptive Reuse							
X Elderly			Rehabilitation	Single Room Occupancy							
			Reconstruction								
		DADTE APPLICA	NT INFORMATION								
Duralde the sentent informati	ion on the Annileanth			t administration. This primary contact will not							
be the consultant of the end s		ndi) berson who is respon	swie jor application and contrac	i bumbhan buon. This premury compact with not							
1. Applicant Contact Infor		-									
Applicant Legal Namo:	Main St Commons	Senior, L.P.	<u> </u>								
Applicant Contact Name:	Michael Roderer										
Mailing Address:	500 East 96th Stro	ct, Suite 300									
City:	Indianapolis	dag.	State: IN	Zip: 46240							
Phone:	317-663-6818	Fax: 317-663-6	819 Email: mrode	arent hermankittle.com							
16/	Applicant's "Physical A	ddress" is different from	the " <i>Mailing Address</i> ," provide p	hysical address below:							
Physical Address:	NA			LEADING TO A STATE OF THE STATE OF							
City:		2.2	State:	Zip:							
2nd Contact Name:	Alyssa Carpenter	<u> </u>									
Phone:	(512) 789-1295	Fax: (512) 233-	2269 Email: alcan	en@omail.com							
2. Applicant Legal Descrip											
is Applicant Legally form		No									
Logal form of Applicant			artnership								
Other Designation (select	t all that apply):	N/A									
		<u></u>	THE RESERVE OF THE PROPERTY OF								
Applicant is in good stan	ding with the Secretar	y of State? Yo	State Filing #: to be	filed							
3. Application Technical A	eristance and Canac	by Building									
Has the Applicant or its I	Principals received tec	ny Bunding hnical assistance or capac	ty building training for their orga	anization in completing this Application							
or for the activity for wh				Yes							
If "Yes" it was sponsored	lby: <u>TĎ</u>	HCA									
1f "Other Sponsor" provi	de name here: NA										
The activity was:	Wo	rkshop									
If "Other" describe activi	ity here: NA										
Was a Consultant or Adn	ninistering Agent used	to complete the Applican	17 Yes								
If "Yes" provide Consult											
Phono:	(512) 698-3369	Fax: (512) 233	-2269 Email: anra	h@s2adevelopmant.com							

	DEV	ELOPMENT	olume 1, Tab 6 TEAM MEM		(continue	(d)		
Development Name: Mai	in Street Commons		Developmen					
Supportive Sorvices Provider;	TBD	The state of the s		~				
Address:		<u> </u>	City:			State;	<u> </u>	Zip:
Phone:	er a see a see a se	Fax:			<u> </u>	Email;		
Proposed Fee: \$	<u> </u>	Entity is a Certifi	ed Texas HUB?		· ·			
This is a direct or indirect, fina	ncial, or other interest w	ith Applicant or oth	er team membors*				<u> </u>	
Supportive Services Provider:	TBD							
Address:	<u> </u>	yan Kabupatèn	City:		. :-	State:		Zip:
Phone:		Fax:			1 1	Email:		
Proposed Fee: \$		Entity is a Certifi	ed Texas HUB?		<u> </u>			
This is a direct or indirect, fina	ncial, or other interest w	ith Applicant or oth	or team members*					
Supportive Services Provider:	TBD	ي يف أر∀أ ديم إدر	To the					
Address:			City:	<u> </u>		State:	<u> </u>	Zip:
Phone:		Fax:				Email:		W 12 12 12 14 14 14 14 14 14 14 14 14 14 14 14 14
Proposed Fee: \$		Entity is a Certifi	ied Texas HUB?					
This is a direct or indirect, fina	noial, or other interest w	ith Applicant or oth	er team members*	,				
Phone: (512) 698-3369 Proposed Fee: S (50) This is a direct or indirect, find	000	Fax: Entity is a Certificith Applicant or other			Yes	Email:	sareh@s2ede	Zip: <u>78702</u> svelapment.com
Other (Describe): NA		<u> </u>						
Address:		<u> </u>	City:		<u> </u>	State:	4	Zip:
Phone:		Fax:		. 1		'Email:		Let Je Je Je Je Je Je Je
Proposed Fee: \$		Entity is a Certif	led Texas HUB?					
This is a direct or indirect, fine	ncial, or other interest w	ith Applicant or oth	er team members	<u> </u>	·		· · · · · · · · · · · · · · · · · · ·	
Other (Describe): NA							···	
Address:			City:	<u> </u>		State:		Zip:
Phone:		Fex:	<u> </u>			Emall:		
Proposed Fee: \$		Entity is a Certif	led Texas HUB?					
This is a direct or indirect, fine	upojal, or other interest w	vith Applicant or ot	or team members	<u> </u>				
Other (Describe): NA							· · · · · · · · · · · · · · · · · · ·	
Address:			City:	. 1		State:		Zip:
Phone:		Fex:		:	<u> </u>	Email:	10000	<u> </u>
Proposed Fee: S	<u> </u>	Entity is a Certif	Fied Texas HUB?					
This is a direct or indirect, fina	uncial, or other interest w	vith Applicant or ot	her team members'	•				

<sup>&</sup>quot; If there is a direct or indirect, financial, or other interest with Applicant or other team members, provide an attachment behind Volume 3, Tab 2 of the Application that explains the relationship(s).

	г	TOTAL DEV	/FI OPMENT S	IMMARY	Expected Payee Taxpayer	
	<u> </u> -	TOTAL DEVELOPMENT SUMMARY  Total Eligible Basis (If Applicable)			Identification Number (TIN) <sup>1</sup>	
	i	Cost	Acquisition	New/Rehab.	(and % of cost if item involves multiple payees	
DEVELOPMENT NAME:	_	Main Street Con		City:	Taylor	
DIRECT CONSTRUCTION COSTS (Continued):	-1	HELD GIVEL CON				
Furnishings	Г	161,370		161,370	26-0002273	
Special Construction	T.	229,870		229,870	26-0002273	
Conveying Systems (Elevators)	7	65,743	Virginia de la composição		26-0002273	
Mechanical (HVAC; Plumbing)		1,013,491			26-0002273	
Electrical		395,804		395,804	26-0002273	
individually itemize costs below:	_					
Detached Community Facilities/Building						
Carports and/or Garages	L.	28,668			26-0002273	
ead-Based Paint Abatement				نيوسون بيستندون		
Asbestos Abatement	1				<del>(                                    </del>	
Other (specify) - see footnote 2	- 1					
Other (specify) - see footnote 2	-	07 970 000	en.	64 704 070		
Subtotat Direct Const. Costs	L	\$4,753,660	\$0	\$4,724,972		
TOTAL DIRECT CONST. & SITE WORK	1	\$5,428,660	\$0	<b>\$</b> 5,383,053		
OTHER CONSTRUCTION COSTS	[	200 000		000.000	00 0000010	
General requirements (<6%)	6.00%	322,983		322,983	26-0002273	
Field supervision (within GR limit)	2,00%	107,861		107,661	26-0002273	
Contractor overhead (<2%) G & A Field (within overhead limit)		101,001		101,001	20-5002273	
Contractor profit (<6%)	6.00%	322,983		322,983	26-0002273	
Contingency (<5%)	6.00%	269,153	***	269,153		
Subtotal Ancillary Hard Costs	·····	\$1,022,780	\$0			
TOTAL DIRECT HARD COSTS	ľ	\$6,451,440	\$0			
INDIRECT CONSTRUCTION COSTS <sup>4</sup>	•					
Architectural - Design fees	r	370,822		370,822	26-0002273	
Architectural - Supervision fees		11,700	<del></del>	11,700		
Engineering fees	ı	92,303		92,303		
Real estate attorney/other legal fees	Ī	45,000			26-0002273	
Accounting fees	[	6,200		6,200		
Impact Fees		138,635		138,635		
Building permits & related costs	Į.	70,421		70,421	TBD	
Appraisal		10,000		10,000		
Market analysis	[	7,500			20-3964998	
Environmental assessment	l.	7,500			37-0962090	
Solls report	, l	10,000		10,000	TED	
Survey		7,000	oli Os Tarial eliza	7,000	TBD	
Merketing	- 1		1	1994		
Partnership Hazard & liability insurance	ł	49,676		49,676		
Real property taxes	- 1	19,438	<del>,                                    </del>	19,438	TBD	
Personal property taxes		<del></del>	<del></del>			
Tenant relocation expenses Other (specify) - see footnote 2			<del>\</del>			
Other (specify) - see footnote 2	1	*******				
Subtotal Indirect Const. Cost		\$846,195	\$(	\$830,695		
DEVELOPER FFES						
Housing consultant fees (*)		(150,000)	}		26-1099310	
General & administrative						
Profit or fee		1,167,300		1,167,30		
Subtotal Developer's Fees	14.76%	\$1,317,300	\$	\$1,167,30	2	

### MATCH SOURCE: DONATED LABOR AND PROFESSIONAL SERVICES

#### **BASICS**

The value of donated or volunteer labor, including professional services, in connection with a HOME-assisted or HOME-eligible project may be counted as match. This excludes building contractors or consultants who are under contract or seeking a contract to donate skilled or unskilled labor to a HOME-funded Contract Administrator

- > This does not prohibit contractors who do not own any HOME project from contributing professional services.
- > HUD will make the hourly labor rate for donated unskilled labor available annually. As of the Match Guide publication date, the rate was \$10 per hour.
- > Skilled labor and professional services, such as those donated by a lawyer or accountant, will be valued at the rate normally charged by the entity providing the service.

#### SOURCES OF DONATED LABOR AND PROFESSIONAL SERVICES MATCH BY ACTIVITY

A cross reference chart combining all sources by program activity is provided in the Appendices.

Note: In all cases, proper documentation is required for eligibility. Match must originate from a source other than the project owner, developer, consultant, or building contractor.

Activity	Eligible	Not Eligible
CHDO – SF, CHDO – MF, HBA/ADDI, HBAR, RHD, OCC	Skilled and unskilled labor, properly valued     Sweat equity valued as unskilled labor     Professional services from an architect, engineer or lawyer	<ul> <li>Program administration services</li> <li>Labor that is considered part of a competitive bid</li> <li>Donation from any entity, including building contractors and consultants, who are under contract, or seeking a contract with, the Contract Administrator</li> </ul>
TBRA	None	Any source

#### DOCUMENTATION AND TIMING OF DONATED LABOR AND PROFESSIONAL SERVICES

#### When Match May Be Counted

Donations of labor and professional services may be counted as match at the time that they are used for/contributed to the HOME-assisted project.

#### 2003 HOME Application Questions & Answers

#### What if my 501(c) 3 status is still pending?

An organization's 501 (c) 3 status must be current at the time of application.

#### Can a for-profit organization apply for Rental Housing Development funds?

A for-profit entity may apply for Rental Housing Development funds, but only under the Housing Preservation Program. This program funds the rehabilitation of existing housing developments.

#### Can a consultant be procured to help an organization with the HOME Application?

Yes, a consultant can be procured to help an organization apply for HOME funds. The costs an organization accrues before funds are awarded are not reimbursable, however. All costs to be reimbursed must have taken place within the contract period.

#### Can labor from State prisons be used as match?

Volunteer labor can be considered eligible match under the HOME Program.

#### Can consultant fees be considered eligible match in assisting an applicant complete the HOME application?

Administration fees are not considered eligible match. Consultant fees are considered administration fees and cannot be considered eligible match in assisting an applicant with a HOME award.

#### When will the scores sheets and answers to questions be posted on the website?

Look for score sheets to be posted on the website sometime next week. Incoming questions regarding all HOME applications will be posted on the TDHCA website at the Agency's earliest convenience, as well. You are more than welcome to email us at <a href="mailto:pmcqilio@tdhca.state.tx.us">pmcqilio@tdhca.state.tx.us</a> with your question at any time.

Regarding the HBA activity, Section 13 of the HBA application guidelines states this the form of assistance will be a deferred 0% interest loan with a term equal to that of the first lien. Will 10 year notes be allowed? Currently, 10 year notes are allowed and they can be forgiven over the term on a prorated basis. Can 2003 HBA assistance be forgiven on a prorated basis?

The HBA Guidelines are in error. The HBA awards are zero percent interest, 2nd or 3rd lien, 10-year deferred forgivable loans. The loan is payable to the Department if, within the 10-years, a) the house is sold, b) refinanced (to cash-out), or c) the house no longer is the homeowner's primary residence.

#### Are "for-profit entities" eligible to receive HOME funds through this cycle for new rental housing developments in conjunction with low income housing tax credit developments.

A for-profit entity can apply for funds under the Housing Preservation Program Set-aside, which is a component of the Rental Housing Development. However, please note that these funds can only be used towards the preservation of existing affordable housing or subsidized rental housing, not the development.

Only non-profits applying for CHDO certification are eligible for the development funds. This does not mean that a for-profit organization cannot do both; form its own non-profit organization to apply for the HOME funds and apply for Tax Credits.

#### Does a unit of local government need to provide a Certificate of Good Standing?

No, units of local government or nonprofit organizations do not need to get a Certificate of Good Stending from the State Comptroller. Only corporations subject to the franchise tax need to provide this certification.

Page 16 of the HBA, OCC, TBRA application, "Qualifying Threshold Requirements", states "HOME Program expenditure performance requirements for any open contract are not met as follows: For a previous Homebuyer Assistance and Owner Occupied Housing Assistance Contracts, 50% expended by April 2, 2003." Does this threshold requirement apply to entities funded under Disaster Relief? No, the expenditure rates are not applicable to contracts funded under the Disaster Relief Program.

#### How does an entity apply for funding under the persons with disabilities set-aside?

If you plan on applying for funds coming out of the Persons with Disabilities set-aside, it is important that you check the Special Needs box under Section 4. Funding Request, Part A of the Uniform Application.

## Eligible Match:

To be considered eligible match, a contribution must be properly documented and meet the following requirements:

- A non-federal source
- A permanent contribution to a HOME project
- Meet the requirements of 24 CFR Part 92.218 through 92.222

## Eligible Sources of Match

- Cash contributions from nonfederal sources. Must be an eligible cost under 92.206 or 92.209
- Forbearance of fees, state and local taxes, charges or fees (HOME-assisted units)
- Donated real property
- Non-federally paid on-site and off-site infrastructure. (Directly required for HOME-assisted units and must have been completed 12 months before HOME funds are committed to the project.)
- Donated site preparation and construction materials
- Reasonable rental value of the donated use of site preparation of construction equipment
- Value of donated or voluntary labor or professional services
- Direct cost of homebuyer counseling services (HOME-assisted units)

## Non-Eligible Sources of Match

- arnothing Contributions made with or derived from federal resources or funds
- Prunds raised through federal tax credit
- 🛭 Interest rate subsidy attributable to federal tax-exemption of financing (ex. bonds issued by States or local governments) or the value attributed to federal tax credits (e.g., Low Income Housing Tax Credits).
- $\varnothing$  Owner equity or investment in a project
- O Costs for Administration
- arnothing Program Income from open federal grant
- $\varnothing$  Cash or other forms of contributions from applicants for or recipients of HOME assistance contracts, or investors who own, are working on, or are proposing to apply for, assistance for a HOME-assisted project.
- O Contributions counted as match toward any other federally-funded program may not be counted as matching contribution for the HOME

## **EXHIBIT E**

**BOND FEES** 

	Total Eligible Basis		(if Applicable)	Identification Number (TIN)	
	Cost	Acquisition	New/Rehab.	(and % of cost if item involves multiple payees)	
DEVELOPMENT NAME:	Main Street Co	mmons	City:	Taylor	
FINANCING:					
CONSTRUCTION LOAN(S)					
Interest	478,875		332,667	TBD	
Loan origination fees	53,841		53,841	TED	
Title & recording fees	10,215			TBD	
Closing costs & legal fees	25,000		25,000	TBD	
Inspection fees	1,500			TBD	
Credit Report		v gradeni,	3 7 3 3 3 6		
Discount Points		The state of the state of			
Other (specify) - see footnote 2		in decident	127 11 177		
Other (specify) - see footnote 2					
PERMANENT LOAN(S)				<u> </u>	
Loan origination fees	27,320	395 - 475 F 1978	5-87 W. (F10.00)	TBD.	
	21,020			100	
Title & recording fees	15,000			TBD	
Closing costs & legal				TBD	
Bond premium	61,803	<b>Y</b>	X SWITTER	1PK	
Credit report					
Discount points					
Credit enhancement fees		<b>第5世纪</b> 三岁			
Prepaid MIP	4 2 2 2 2 2 2 2 2 2 2 2 2 2 2 2 2 2 2 2	34.54(1) 数3			
Other (specify) - see footnote 2					
Other (specify) - see footnote 2	12 (W.C.)	MANAGE WILL			
BRIDGE LOAN(S)				_	
Interest				r Albustian in the comparison of the comparison	
Loan origination fees					
Title & recording fees		Land of the second			
Closing costs & legal fees			1 - 1 Was 1		
Other (specify) - see footnote 2					
Other (specify) - see footnote 2					
OTHER FINANCING COSTS	المراجعة ا	100 100 100 100 100 100 100 100 100 100	<u> </u>	<u>ىغىمى دەخىرى ئىدىنى ئىدىن ئىدىن بىدىن بىدىن</u>	
	56,093	Consideration of the Allegan	e www.wes.com	TDHCA	
Tax credit fees	00,033	100 Section 100 Se	48 88 153 1 133 1 1 1 1 1 1 1 1 1 1 1 1 1 1 1	TONOA	
Tax and/or bond counsel		31 1 1 1 1 1 1 1 1 1 1 1 1 1 1 1 1 1 1	rail e de la Colonia de la Col		
Payment bonds		E. F. S. C. S. S. C. S.			
Performance bonds		<b></b>	055.00	700	
Credit enhancement fees	265,367	ν	255,387	TBD	
Morlgage insurance premiums		<b>.</b>			
Cost of underwriting & Issuence					
Syndication organizational cost	16,000			TBD	
Tex opinion			A Mary and Mary Shirt		
Contractor Guarantee Fee					
Developer Guarantee Fee	1. J. 1. 1. 1. 1. 1. 1. 1. 1. 1. 1. 1. 1. 1.		1.17		
Soft Cost Contingency	5,000		5,00	O TBD	
Reimbursement of Pre Development Expenses	5,000	1		37-0962090	
Subtotal Financing Cost	\$1,011,014		\$671,87	The state of the s	
~	41,011,011	· · · · · · ·	4011/01	4	
RESERVES	204,105			TBD	
Rent-up				TBD	
Operating	170,33			199	
Replacement				1	
Escrows	The section of				
Subtotal Reserves	\$374,438	\$	0 \$	បា	
TOTAL HOUSING DEVELOPMENT COSTS	\$10,490,38	7] 8	0 \$9,075,70	3	
- Commercial Space Costs'				7	
	845 455 55				
TOTAL RESIDENTIAL DEVELOPMENT COSTS	\$10,490,38	4			

TOTAL DEVELOPMENT SUMMARY

Expected Payee Taxpayer

## **EXHIBIT E**

#### **BOND FEES**

Proceeds from a bond issuance are not included in the following documents from the Main Street Commons Application

- Summary of Sources and Uses of Funds (Volume 1 Tab 4 Part A)
- Financing Narrative

#### Volume 1, Tab 4. Funding Request PART A. Summary of Sources and Uses of Funds

Describe all sources of funds and total uses of funds. Information must be consistent with the information provided throughout the Application (i.e. Funnaing Narrative, Commitment Letters and Development Cost Schedule). Where finish such as tax credits, loan guarantees, bonds are used, only the proceeds going into the development should be identified so that "sources" match "uses."

Development Name: Main Street Commons

Development City: Taylor

Funding Description	Construction	Period		Permu	ent Per	iod		Financing Participents
,	Loan/Equity Amount	Interest Rate (%)	Lean Equity Amount	Interest Rate (%)	Amort	Term	Syndication Rate (S)	
DENT		de of the					40.00	
Conventional Lean	\$6,385,000	7.50%		7.500%	30	15	ger en	Capital One
TORCA HOME	a him yaw e i j		\$1,000,000	2:00%	30	30	a santa	TDHCA
Private Loan	\$210,700		a (A), (1 + 6 ), (8 )	11 A			two in a section	John Jessup
					y 1		100 m	
	A THE THE				12 A			
	the law of the said	100	40 1 1 2 3 3 1 1	Mir Desert				
Other (Please Describe)								
Other (Please Describe)				N. 1. (8) 1. (4)	100	ffly the		And the second of the second of the engine of the second o
ITTC Syndication Proceeds	\$3,655,974		SX.124.387			3 4 5.	\$0.77	Red Stone Equity Partnership, LLC
		50 - A 5111	74. 1 1 1 1 1 1			5,000		RATE IS .7652
	* *** ** ** * * * * * * * * * * * * *				1." ·			
					alle de		1.0 Table 1	
Other (Please Describe)	Walayan at si	3 8 2 8 3	e Paul de la Pile					Sakaran Mala California a Propinsi Sakaran Sakaran Sakaran Sakaran Sakaran Sakaran Sakaran Sakaran Sakaran Sak
		Contraction	and a Color Section of the Section	0.000000000				
		-		L SECOLOGIA SER	Service College			
		4 4 4			S7 ( 100 de 1	-		
		7 7 7		3 3 3 5				
Other (Please Describe)							7	
	The same of the sa	THE STATE OF THE S	Cardinary arrangement and the second		TOWN TWO DE			
A STATE OF THE STA								
					2.25.24			
					4			
		2.3					1.00	<u>ann ann an air agus an t-airte an San an San an Airte San an San San San San San San San San </u>
		4,418	Make green, walker	. Y. 45			1 1 1 1 1 1 1 1 1 1 1 1 1 1 1 1 1 1 1	
Other (Please Describe)		50.00			4.	100		
Other State of the								
Pleuse Describe					813,74			
Pleuse Describe			sata Tajang Pagi	<u> </u>				
Please Describe		71-15-1			1			
Please Describe	No Aller			3 - 1 1 5		177 843		
TOTAL SOURCES OF FUNDS			S 10,490,387					
TOTAL USES OF FUNDS			\$ 10,490,387					

#### Volume 1 Tab 4 Part B FINANCING PLAN Main Street Commons

#### **Construction Loan**

The partnership will obtain a loan in an amount of \$6,385,000 through Capital One for the construction of the improvements. The interest rate on the construction loan is a fixed "spot rate" of 7.5% for underwriting purposes. The construction lender will have first lien on the land and the improvements. The letter confirming this is combined with the permanent lending letter and is included in the application.

#### **Equity**

Equity will be advanced from Red Stone Equity Partnership, LLC in the estimated amount of \$8,124,387 with 45% of this amount projected to be disbursed during the construction phase. The exact amount may be adjusted based on adjusters to be defined in the partnership agreement. The syndication proceeds are to be based on \$0.7652 per dollar of tax credits and a projected tax credit allocation of \$1,061,857. This letter of intent has been received and is enclosed in the application.

#### Permanent Loan

A permanent mortgage loan will be obtained through Capital One. The amount of the loan will be \$1,366,000. The interest rate is a fixed "spot rate" of 7.5%. Payments are based on a 30-year amortization and a term of 15 years. The developer has received conditional approval for this loan and the letter is enclosed in the application.

#### Other

The developer has applied for TDHCA HOME funds in the amount of \$1,000,000. The proposed interest rate is 2% over a 30 year amortization and 30 year term.

John Jessup will provide an interim loan in the amount of \$210,700 or 2% of the development costs. These funds will be used for pre development expenses and are intended to qualify as 2% of the total development cost. Terms are to be determined if an award of Tax Credits is received but they will confirm to all TDHCA guidelines per the QAP.

## **EXHIBIT G**

## Threshold Criteria – Financing Requirements

#### Notume:1, Tab:4: Funding: Request PART A. Summary of Sources and Uses of Funds

Describe all sources of funds and total uses of funds. Information must be consistent with the information provided throughout the Application (i.e. Financing Narrative, Commitment Letters and Development Cost Schedule). Where funds such as tax credits, loan guarantees, bonds are used, only the proceeds going into the development should be identified so that "sources" match "uses."

Development Name: Main Street Commons Development City: Taylor

Funding Description	Construction 1	Period		Perma	ent Peri	iođ	,	Financing Participants
	Loan/Equity Amount	Interest Rate (%)	Lean-Equity Amount	interest Rate (%)	Amort -	Term	Syndication Rate (S)	
Conventional Loan	\$6,385,000	7.50%		7.500%		15	11 m may 110	Capital One
TDHCA HOME	a sala ka ka ka sa		\$1,000,000	2.00%	30	30		TDHCA
Private Loan	\$210,700	. 10. 3		4.71		1. 1. 1.		John Jessup
	1.1			i mest	2 2 2 2	25		
	er from the					7 1 77 1	12.00	
					:	· .		<ul> <li>A sum of the sum of</li></ul>
Other (Please Describe)								
Other (Please Describe)				200	A 4 1			
					2			
HTC Syndication Proceeds	\$3,655,974	13 4 4	\$8,124,387		1-1		\$0.77	Red Stone Equity Partnership, LLC
TITO BY ITALIAN I TOUR TOUR TOUR TOUR TOUR TOUR TOUR TOUR				J. 19 1. 1. 1. 1.				RATE IS .7652
	1. P. 1. 1. 1. 1. 1. 1. 1. 1. 1. 1. 1. 1. 1.	10 a 11 a			100		75 (1.7)	
	A STATE OF THE STATE OF		***	1.1.	a 1940	-	er a vin da	
Other (Please Describe)	and the state of					10 Ta 10	THE SYSTEM	
	Constitution of the second				- mark 1964	302.30		
	المراسية المخطب المناسبة والمراسية المناسبة		A STATE SHOULD SEE WHEEL BEAUTY STATE OF THE STATE STA	SAMPLE AND PROPERTY.	HOLDHANDALES	The Party of the P	Carried Management (1992)	
	17,77						100000000000000000000000000000000000000	
							7.7	
Other (Please Describe)					-		S 1 1 1 1 1 1 1 1 1 1 1	
						-		
STATE TO THE POST OF THE SECOND							STATE OF STREET STATE OF STREET	
Other (Please Describe)								
	to the second							
Please Describe								
Please Describe								
Please Describe								
Please Describe			The second of th				1 1 2 2 2 2 2	
TOTAL SOURCES OF FUNDS	COLOR OF THE PARTY		\$ 10,490,387					
TOTAL USES OF FUNDS	أشتنا تنشن محاسبات		\$ 10,490,387					

#### Volume 1 Tab 4 Part B FINANCING PLAN Main Street Commons

#### Construction Loan

The partnership will obtain a loan in an amount of \$6,385,000 through Capital One for the construction of the improvements. The interest rate on the construction loan is a fixed "spot rate" of 7.5% for underwriting purposes. The construction lender will have first lien on the land and the improvements. The letter confirming this is combined with the permanent lending letter and is included in the application.

#### Equity

Equity will be advanced from Red Stone Equity Partnership, LLC in the estimated amount of \$8,124,387 with 45% of this amount projected to be disbursed during the construction phase. The exact amount may be adjusted based on adjusters to be defined in the partnership agreement. The syndication proceeds are to be based on \$0.7652 per dollar of tax credits and a projected tax credit allocation of \$1,061,857. This letter of intent has been received and is enclosed in the application.

#### Permanent Loan

A permanent mortgage loan will be obtained through Capital One. The amount of the loan will be \$1,366,000. The interest rate is a fixed "spot rate" of 7.5%. Payments are based on a 30-year amortization and a term of 15 years. The developer has received conditional approval for this loan and the letter is enclosed in the application.

#### Other

The developer has applied for TDHCA HOME funds in the amount of \$1,000,000. The proposed interest rate is 2% over a 30 year amortization and 30 year term.

John Jessup will provide an interim loan in the amount of \$210,700 or 2% of the development costs. These funds will be used for pre development expenses and are intended to qualify as 2% of the total development cost. Terms are to be determined if an award of Tax Credits is received but they will confirm to all TDHCA guidelines per the QAP.

- (i) an Applicant or Related Party; and
- (ii) any Person who is:
  - (i) active in the construction, rehabilitation, ownership, or Control of the proposed Development, including:
    - (-a-) a General Contractor; and
    - (-b-) a Developer; and
    - (-c-) a General Partner, Principal or Affiliate of a General Partner or General Contractor; or
  - (II) employed as a consultant, lobbyist, or attorney by an Applicant or a Related Party.
- (B) During the period beginning on the first date of the Application Acceptance Period and ending on the date the Board makes a final decision with respect to the approval of any Application in that Application Round, an employee of the Department may communicate about any Application with the following Persons:
  - (i) the Applicant or a Related Party; and
  - (ii) any Person who is:
    - (i) active in the construction, rehabilitation, ownership, or Control of the proposed Development, including:
      - (-a-) a General Partner or General Contractor; and
      - (-b-) a Developer; and
      - (-c-) a Principal or Affiliate of a General Partner or General Contractor; or
    - (II) employed as a consultant, lobbyist or attorney by the Applicant or a Related Party.
- (C) A communication under paragraph (2) of this subsection may be oral or in any written form, including electronic communication through the Internet, and must satisfy the following conditions:
  - (i) the communication must be restricted to technical or administrative matters directly affecting the Application;
  - (ii) the communication must occur or be received on the premises of the Department during established business hours; and
  - (iii) a record of the communication must be maintained and included with the Application for purposes of Board review and must contain the following information:
    - (I) the date, time, and means of communication;
    - the names and position titles of the Persons involved in the communication and, if applicable, the Person's relationship to the Applicant;
    - (III) the subject matter of the communication; and
    - (IV) a summary of any action taken as a result of the communication.
- (D) Notwithstanding subparagraph (A) or (B) of this paragraph, a Board member or Department employee may communicate without restriction with a Person listed in subparagraph (A) or (B) of this paragraph during any Board meeting or public hearing held with respect to the Application, but not during a recess or other non-record portion of the meeting or hearing.
- (E) Subparagraph (A) of this paragraph does not prohibit the Board from participating in social events at which a Person with whom communications are prohibited may, or will be present, provided that all matters related to Applications to be considered by the Board will not be discussed.
- (2) Administrative Deficiency Process. The purpose of the Administrative Deficiency process is to allow the Applicant an opportunity to provide clarification or correction to information originally submitted in the Application. For example, if exhibits and other information required under \$49.8 of this chapter (relating to Threshold Criteria) are not originally submitted in the Application (i.e. financing commitment missing entirely from

the Application) staff will recommend termination of the Application. However, for information missing in part from the Application (i.e. financing commitment is submitted but it is not executed by the lender) staff will request the missing or corrected information via an Administrative Deficiency. For exhibits and other information required under \$49.9 of this chapter (relating to Selection Criteria) not originally submitted in the Application (i.e. Community Revitalization Plan or letter from Appropriate Local Official missing entirely from the Application) staff will not award points for that item, even if points were requested in the Applicant's Self Scoring Form. For information missing in part from the Application (i.e. the letter from the Appropriate Local Official does not include all required information) staff will request the missing information via an Administrative Deficiency and award points provided the information submitted in response to the Administrative Deficiency is satisfactory to the Department.

- Administrative Deficiencies for Applications submitted under the State Housing Credit Ceiling and Rural Rescue Applications. If an Application contains Administrative Deficiencies which, in the determination of the Department staff, require clarification or correction of information submitted at the time of the Application, the Department staff may request clarification or correction of such Administrative Deficiencies. Because the review for Eligibility, Selection, Threshold Criteria, Quantifiable Community Participation (QCP) and review for financial feasibility by the Department's Real Estate Analysis Division may occur separately, Administrative Deficiency requests may be made during any of these reviews. The Department staff will request clarification or correction in a deficiency notice in the form of an e-mail, or if an e-mail address is not provided in the Application, by facsimile, and a telephone call (only if there has not been confirmation of the receipt of the e-mail within twenty-four (24) hours) to the Applicant and one other party identified by the Applicant in the Application advising that such a request has been transmitted. If Administrative Deficiencies are not clarified or corrected to the satisfaction of the Department by 5:00 p.m. on the fifth business day following the date of the deficiency notice, then five (5) points shall be deducted from the Selection Criteria score for each additional day the deficiency remains unresolved. If Administrative Deficiencies are not clarified or corrected by 5:00 p.m. on the seventh business day following the date of the deficiency notice, then the Application shall be terminated. The time period for responding to a deficiency notice begins at the start of the business day following the deficiency notice date. Deficiency notices may be sent to an Applicant prior to or after the end of the Application Acceptance Period. An Applicant may not change or supplement any part of an Application in any manner after the filing deadline, and may not add any Set-Asides, increase the requested credit amount, revise the Unit mix (both income levels and bedroom mixes), or adjust their self-score except in response to a direct request from the Department as a result of an Administrative Deficiency or by approved amendment of an Application after a commitment or allocation of tax credits as further described in \$49.13(b) of this chapter (relating to Board Reevaluation) (\$2306.6708). This Administrative Deficiency process applies to requests for information made by the Real Estate Analysis Division during their review. To the extent that the review of Administrative Deficiency documentation during the review alters the score assigned to the Application, Applicants will be re-notified of their final score.
- (B) Administrative Deficiencies for Tax Exempt Bond Applications, if an Application contains deficiencies which, in the determination of the Department staff, require clarification or correction of information submitted at the time of the Application, the Department staff may request clarification or correction of such Administrative Deficiencies. Because the review for Eligibility, Threshold Criteria, and review for financial feasibility by the Department's Real Estate Analysis Division may occur separately, Administrative Deficiency requests may be made during any of these

(6) Limitation on Allocation. No more than \$350,000 in credits will be forward committed from the 2011 State Housing Credit Ceiling. To the extent Applications are received that exceed the maximum limitation; staff will prepare the award for Board consideration noting for the Board that the award would require a waiver of this limitation.

#### \$49.8. Threshold Criteria.

The Threshold Criteria listed in this section are mandatory requirements that must be submitted at the time of Application submission unless specifically indicated otherwise. If any of the Threshold Criteria indicated below are not resolved, clarified or corrected to the satisfaction of the Department, through the Administrative Deficiency process the Application will be terminated.

- (1) Submission of the Application. Includes the entire Uniform Application and any other supplemental forms which may be required by the Department and in the format prescribed by the Department. (\$2306.1111)
- (2) Governing Body Resolutions. The following resolutions, if applicable to the proposed Development, must be submitted by the Resolutions Delivery Date as indicated in \$49.3 of this chapter (relating to Program Calendar) and may not be more than one year old from the date the Volume 1 is submitted to the Department.
  - (A) Twice the State Average. If the Development is located in a municipality or in a valid Extra Territorial Jurisdiction (ETJ) of a municipality, or if located completely outside a municipality, a county, that has more than twice the state average of units per capita supported by Housing Tax Credits or private activity bonds at the time the Application Round begins (or for Tax-Exempt Bond Developments at the time the Certificate of Reservation is issued by the Texas Bond Review Board) the Applicant must obtain prior approval of the Development from the Governing Body of the appropriate municipality or county containing the Development. Such approval must reference this rule and authorize an allocation of Housing Tax Credits for the Development; (\$2306.6703(a)(4))
  - (B) One Mile Three Year Rule. If the Applicant proposes to construct a Development proposing New Construction or Adaptive Reuse (excluding New Construction of non-residential buildings) that is located one linear mile (measured by a straight line on a map) or less from a Development that: (\$2306.6703(a)(3))
    - (i) Serves the same type of household as the new Development, regardless of whether the Development serves families, elderly individuals, or another type of household;
    - (ii) has received an allocation of Housing Tax Credits or private activity bonds for any New Construction at any time during the three-year period preceding the date the Application Round begins (or for Tax-Exempt Bond Developments the three-year period preceding the date the Volume I is submitted); and
    - (iii) has not been withdrawn or terminated from the Housing Tax Credit Program;
    - (iv) an Application is not ineligible under this paragraph if:
      - (I) the Development is using federal HOPE VI funds received through the United States Department of Housing and Urban Development; locally approved funds received from a public improvement district or a tax increment financing district; funds provided to the state under the Cranston-Gonzalez National Affordable Housing Act (42 U.S.C. §\$12701 et seq.); or funds provided to the state and participating jurisdictions under the Housing and Community Development Act of 1974 (42 U.S.C. §\$5301 et seq.); or
      - (ii) the Development is located in a county with a population of less than one million; or
      - (III) the Development is located outside of a metropolitan statistical area; or

funds represented in the Application and shall be provided in one or more of the following forms described in subclauses (I) - (IV) of this clause:

- (I) Financing is in place as evidenced by:
  - (-a-) A valid and binding loan agreement; and
  - (-b-) Deed(s) of trust in the name of the Development Owner as grantor; or
  - (-c-) For TRDO-USDA \$515 Developments involving, an executed TRDO-USDA letter indicating TRDO-USDA has received a notification of the tax credit Application; or
- (II) Commitment or term sheet for the interim and permanent loans issued by a lending institution or mortgage company that is actively and regularly engaged in the business of lending money which is addressed to the Development Owner and includes the following as identified in items (-a-) (-d-) of this subclause:
  - (-a-) Has been executed by the lender; and
  - (-b-) A minimum loan term of fifteen (15) years with at least a thirty (30) year amortization; and
  - (-c-) An expiration date; and
  - (-d-) All the terms and conditions applicable to the financing including the mechanism for determining the interest rate, if applicable, and the anticipated interest rate, any required Guarantors, and anticipated developer fees paid during construction and anticipated deferred developer fees. Such a commitment may be conditional upon the completion of specified due diligence by the lender and upon the award of tax credits; or
- (III) Any federal, state or local gap financing, whether of soft or hard debt, must be identified at the time of Application as evidenced by:
  - (-a-) A term sheet or commitment from the lending agency which clearly describes the amount and terms of the funding must be submitted. If applying for points under \$49.9(a)(5) of this chapter then documentation must be submitted as required by the deadlines stated therein; and
  - (-b-) Evidence of application for funding from another Department program is not required except as indicated on the Uniform Application, as long as the Department funding is on a concurrent funding period with the Application submitted and the Applicant clearly indicates that such an Application has been filed as required by the application checklist in the Tax Credit (Procedures) Manual; and
- (IV) If the Development will be financed through more than 5% of Development Owner contributions, provide a letter from a Third Party CPA verifying the capacity of the Development Owner to provide the proposed financing with funds that are not otherwise committed together with a letter from the Development Owner's bank or banks confirming that sufficient funds are available to the Development Owner. Documentation must have been prepared and executed not more than six (6) months prior to the close of the Application Acceptance Period;
- (ii) A written narrative describing the financing plan for the Development, including any non-traditional financing arrangements; the use of funds with respect to the Development; the funding sources for the Development including construction, permanent and bridge loans, rents, operating subsidies, and replacement reserves; and the commitment status of the funding sources for the Development. This information must be consistent with the information provided throughout the Application; and (\$2306.6705(1))
- (iii) Provide a term sheet or letter of commitment from a syndicator that, at a minimum, provides an estimate of the amount of equity dollars expected to be raised for the Development in conjunction with the amount of Housing Tax Credits requested for allocation to the Development Owner, including pay-in schedules, anticipated developer fees paid during construction and anticipated deferred developer fees,

## **EXHIBIT H**

**Quantifiable Community Participation/ Neighborhood Organization Support** 



Initials of Signer

# FORM FOR QUALIFIED NEIGHBORHOOD ORGANIZATIONS TO SUBMIT

Bisking Homes, Strangthening Convincation.	TO TDHCA FOR QUANTIFIABLE C	COMMUNITY PARTICIPATION
	Texas Department of Housing	g and Community Affairs
Certify to each reau	irement by checking each box as required and	d accurately filling in all blanks. All
outing to enour requ	attachments must be included in QCP submi	
[ ]		
	is submitting this form and attachments regar	
Development Nam		
Development Loca		
Development City	: Taylor Develop	pment County: William son
	:	
▼ The persons signing	ng this form have the authority to sign on beha	alf of this organization.
Organization Nam		borhood organization
1st Contact Name	4.4.5	
1st Contact Mailin		PLAND RD
1st Contact City:		net Zip Code: 76574
1st Contact Day Pl		
1st Contact Evenin	1	not E-Mail: C13 9617 @ 49ho
2nd Contact Name 2nd Contact Maili		, <del>-</del>
2nd Contact City:		tact Zip Code: 76574
2nd Contact Day I		Contact Fax:
2nd Contact Eveni		Contact E-Mail: -0
ZIM COMMON EN ON	244	John Land Land Land Land Land Land Land Lan
neighborhood organiza boundary is First St an legible, clearly marked	n and Map: Provide a written description tion. (Example: North boundary is Main St, and West boundary is Jones Ave) Submit a bouwith the geographical boundaries of the neighboropment. The written description and boundary	t, East boundary is a railroad track, Sout bundary map. The boundary map should b orhood organization, and indicate the locatio
	dary is Main Street, East B dary is northernost property outh Boundary is southerno	

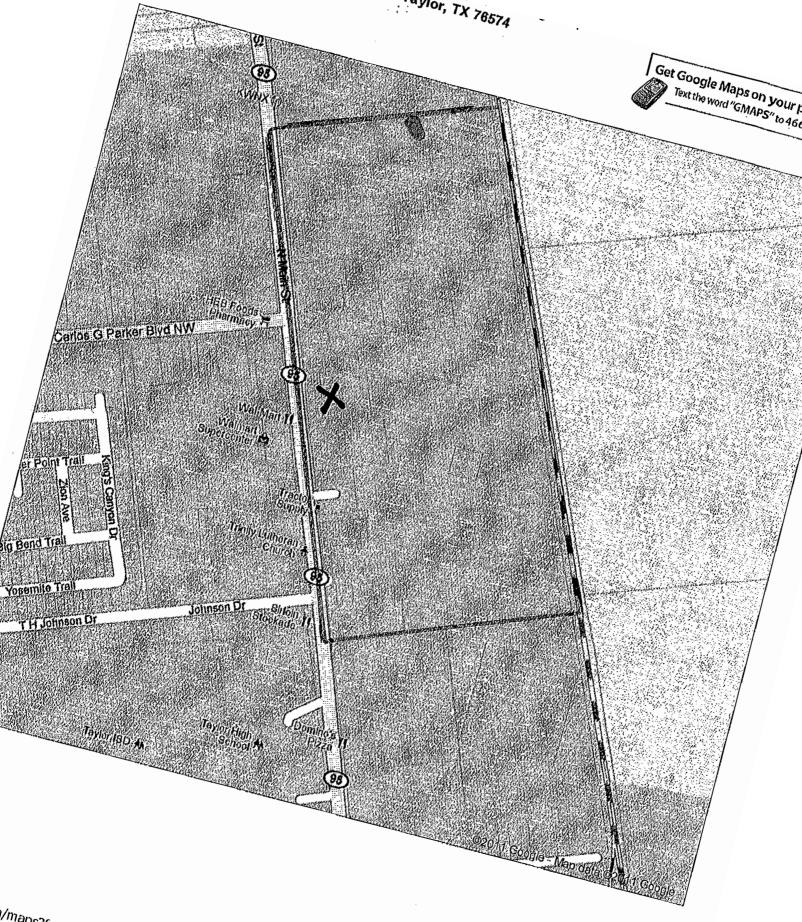
6

5:	This organization certifies that the boundaries of this organization include the proposed Development site in its entirety. This organization acknowledges that annexations after March 1, 2011 are not considered eligible boundaries and a site that is only partially within the boundaries will not satisfy the requirement that the boundaries contain the proposed Development site.
6.	This organization certifies that it meets the definition of "Neighborhood Organization"; defined as an organization of persons living near one another within the organization's defined boundaries that contain the proposed Development Site and that has a primary purpose of working to maintain or improve the general welfare of the neighborhood. This organization further certifies that it is a (must check on of the following boxes):
	[ Homeowners Association
	Property Owners Association
	Resident Council and our members occupy the existing development
	Other (Explain)
7.	Certification of Record: Choose one box. Registration with the county or with the Secretary of State both requires proof of registration. All 3 selections require evidence of the organization's existence (ex. bylaws, newsletter, minutes, etc.) and the process to provide notice to persons living within the boundaries to join or participate in the affairs of the organization (ex: letter, posting notice, etc.).
	This organization certifies that it was:
	On record, as of March 1, 2011, with the county in which the development is proposed to be located. (Attach documentation from the county of registration and required documentation)
	On record, as of March 1, 2011, with The Secretary of State as an incorporated entity in good standing.  (Attach documentation from the Secretary of State of registration and required documentation)
	Requesting to be on record, as of March 1, 2011, with The Texas Department of Housing and Community Affairs (the "Department"). (Attach required documentation)
8.	Statement of Support/Opposition: (Choose only one box and clearly and concisely state at least one or more reason(s) for the organization's support/opposition; use additional sheets, as needed.)
	This organization certifies that we:
•	Support the application for Competitive Housing Tax Credits referenced above for the following reasons:  We believe that this development will benefit the community as well as being added value to surrounding property.
	Oppose the application for Competitive Housing Tax Credits referenced above for the following reasons:
}	$(\partial_{\lambda} \hat{n}_{\lambda})$
Ini	tials of Signer

### 9. Certify the following:

- This organization acknowledges that this form and attachments must be submitted no later than March 1, 2011
- This organization certifies that it was not formed by any Applicant, Developer or any employee or agent of any Applicant in the 2011 Competitive Housing Tax Credit Application Round; the organization, and any members, did not accept money or a gift to cause the neighborhood organization to take its position of support or opposition; the Applicant, Developer or any employee or agent of any Applicant has not provided any assistance, other than education and information sharing, to the neighborhood organization for any application in the Application Round (i.e. hosting a public meeting, providing the "TDHCA Information Packet for Neighborhoods" to the neighborhood organization, or referring the neighborhood organization to TDHCA staff for guidance are acceptable forms of assistance); and that the Applicant, Developer or any employee or agent of any Applicant has not provided any "production" assistance for any application in the Application Round (i.e. use of fax machines owned by the Applicant, use of legal counsel related to the Applicant, delivery of form or assistance drafting a form).
- This organization acknowledges that this completed form and required attachments must be submitted to Texas Department of Housing and Community Affairs, Attention: Director of Multifamily Finance, Neighborhood Input, P.O. Box 13941 (MC 332-10), Austin TX 78711-3941. For overnight or courier delivery use the following physical address: 221 East 11<sup>th</sup> Street, Austin TX 78701-2410. Do not use P.O. Box address for overnight or courier delivery. Form and Attachments may also be faxed to (512) 475-1895 or toll free at (800) 733-5120.
- This organization certifies that all certifications contained herein are true and accurate. (First and Second Contacts must sign below):

(First Contact Signature)	2-9-11 (Date)
CAROL BACHMAYER (Printed Name)	Authorized Representative
(Second Contact Signature)	2-9-// (Date)



/maps?f≈q&source≈s...

Notice of Property Owner's Meeting

Date: Wednesday, February 9, 2011

Time: 6:00pm

Location: City Hall, 400 Porter Street

You are invited to attend a property owner's meeting to learn more about a proposed multifamily residential development called Main Street Commons, which will be located on the east side of Main Street in between AAA Self-Storage and the Tractor Supply Co. Please plan on attending this meeting to learn more about the development and ask questions.

Please contact Kevin Carter or Jason Seal at (979) 846-4384 for more information.

MAINSTREET COMMONS MITE 2-9-11 6 PM Roal LEPS James Martinka Here Randig Delty Randing Malin Weichen Coral Boekmarger Jan Sec Wike Koderer

## **Main Street Neighborhood Organization**

## **Special Meeting**

### **Meeting Minutes**

Date: 02/09/2010

Time: 6pm

Location: 400 Porter Street

Attendees: Ron Leps, James Martinka, Dan Dos, Gene Randig, Betty Randig, Nolin Werchen, Carol

Bachmayer, Carrol Bachmayer, Jason Seal, Mike Roderer

Minutes:

Special meeting of Main Street Neighborhood Organization was called to order at 6pm

Jason Seal opened meeting by stating reason for calling the special meeting was receipt of the quantifiable community participation packet and to learn about the proposed Main Street Commons development located in between AAA Self-Storage and Tractor Supply Co. on Main Street.

Mr. Seal introduced Mike Roderer as a representative of Herman & Kittle Properties, Inc., the developer of the property.

Mr. Roderer provided some background on Herman & Kittle and stated his company wanted to develop the property as an apartment complex for seniors. Mr. Roderer presented an artist concept of the building and a site plan. Mr. Roderer indicated the property would be 75 units and restricted to adults 55 years and older.

Ms. Bachmayer said she was in favor of any nice developments on the north side of Taylor near her residence on Main Street. She asked if the property would be restricted 100% to adults. Mr. Roderer said that it would be 100% restricted to adults and that it would be a quality development.

Mr. Werchan asked if the site plan was final because it didn't show any landscaping. Mr. Roderer said the site plan was still being worked on with the city, and that the landscaping details would be completed later and conform with the City's landscaping requirements. Mr. Werchan asked what would happen if the property didn't lease up after it was built. Mr. Roderer said that his company's market research indicated a high demand for senior housing in Taylor, but that if the property didn't lease up his company had to provide financial assurances that it would be well kept. Mr. Werchan asked if anyone would be let in at the property if it was having trouble filling up. Mr. Roderer responded that all residents would have to meet the income restrictions and pass background checks. He also said the 55 and older requirement was a deed restriction and couldn't be changed.

Ron Leps asked Mr. Roderer how the development would be financed. Mr. Roderer said his company was apply for tax credits and a low interest loan from the State. Mr. Leps asked if the rents for the property were income based and if there were different income levels. Mr. Roderer said that the rents

were income based depending on the household size and that there were different income levels based on a percentage of the area median income.

Betty Randig asked Mr. Roderer if his company had any other properties in Texas. Mr. Roderer said that this was his firms first development in Texas but that they had properties in Louisiana and the Midwest. Ms. Randig asked the location of the properties in Louisiana and how old they were. Mr. Roderer said the properties were only 3 years old. Ms. Randig wanted to know what the properties looked like after 10 years. Mr. Roderer said his firm had several properties that were older than 10 years and that he could mail pictures of them.

Mr. Roderer passed out information on his company and his contact information. He said any members of the organization could contact him with any more questions on the Main Street Commons.

Ms. Bachmayer said she would support any quality developments on the north side of Taylor on Main Street. Jason Seal asked if the organization wanted to support the Main Street Commons. Those in attendance agreed the organization should support it. Ms. Bachmayer and Mr. Werchan agreed to be contacts on the form from the TDHCA.

Meeting adjourned at 7:05pm

#### TAB 9

#### PUBLIC NOTIFICATIONS INFORMATION AND CERTIFICATION FORM

**NEIGHBORHOOD ORGANIZATION(S)** (Submit all neighborhood organizations in which the Applicant is/was required to notify per §49.7(c)(3)(B) and/or §49.8(9)(A)(ii) of the QAP.):

Developmen	t Name: Main Street Commons	City: Taylor
Name: Address:	NA	
City: Phone:	State:	Zip:
Name:		
Address:		<u> The part of the control of the con</u>
City: Phone:	State:	Zip:
Name:		
Address: City:	State:	Zip:
Phone:	Fax:	<u> </u>
Name: Address:		
City:	State:	Zip:
Phone:	Fax:	
Name: Address:		
City:	State:	Zip:
Phone:	Fax:	
Name:		
Address:	<u> </u>	
City: Phone:	State:	Zip:
Name:		
Address:	<u> </u>	<u> </u>
City: Phone:	State:	Zip:
Name:		
Address:		
City: Phone:	State:	Zip:
i none.	rax,	

#### VOLUME 1. TAB 5

#### PART E. CERTIFICATION OF PRINCIPAL or DEVELOPMENT OWNER (cont.)

			me:

Main Street Commons

Development City:

Taylor

#### 16) Basic Amenities

At least the minimum point threshold for amenities as further described in §49.8(5)(A) of the 2011 QAP (Common Amenities) will be satisfied.

#### 17) Unit Amenities

The Development will have all of the following Amenities as forther described in §49.4(c)(14) of the 2011 QAP at no cliarge to the tenents.

- All New Construction Units must be wired with RG-6 COAX or better and CAT3 phone cable or better, wired to each bedroom, dining room, and living room
- Laundry Connections
- · Blinds or window coverings for all windows
- Screens on all operable windows
- Disposal and Energy-Star rated dishwasher (not required for TRDO-USDA Developments; SRO Developments; Rehabilitation Developments exempt from dishwasher if one was not originally in the unit)
- Energy-Star rated Refrigerator (Not required for SRO Developments)
- Oven/Range
- Exhaust/vent fans (vented to the outside) in bathrooms
- Energy-Star rated ceiling fans in living areas and bedrooms
- Energy-Star rated lighting fixtures in all Units which may include compact florescent bulbs
- Plumbing fixtures (toilets and faucets) must meet design standards at 30 TAC \$290.252
- All Units must be nir-conditioned
- Fire sprinklers in all Units where required by local code

#### 18) Minimum Unit Size

The Development will satisfy the minimum threshold for size of Units as further described in §49.8(5)(B) of the 2011 QAP.

#### 19) Texas Property Code

The Development will adhere to the Texas Property Code as further described in §49.8(5)(C) of the 2011 QAP.

#### 20) Compliance with State and Federal Laws

The Applicant is in compliance with state and federal laws as further described in §49.8(5)(D) of the 2011 QAP:

#### 21) Attempting to Ensure Involvment of Minority Owned Businesses

The Applicant will attempt to ensure that at least 30% of the construction and management businesses with which the Applicant contracts in connection with the Development are Minority Owned Businesses as further described in §49.8(5)(E) of the 2011 QAP.

#### 22) Accessibility

The Development will comply with the accessibility standards as further described in §49.8(5)(F) and §49.8(5)(G) of the 2011 QAP.

#### 23) Minimum Standard Energy Saving Devices

The Development will be equipped with energy saving devices as further described in §49.8(5)(H) of the 2011 QAR

#### 24) General Contractor Requirement (Not Applicable to HOME)

I (We) certify that the Development will be built by a General Contractor as further described in §49.8(5)(1) of the 2011 QAP.

#### 25) Reserve Account

The Development Owner agrees to establish a reserve account as further described in \$49.8(5)(1) of the 2011 QAP.

#### 26) Neighborhood Organizations (Not Applicable to HOME)

The Applicant, Developer, or any employee or agent of the Applicant has not formed a Neighborhood Organization for purposes of §49.9(a)(2) of the 2011 QAP, as further described in §49.8(5)(K) of the 2011 QAP.

## PART E. CERTIFICATION OF PRINCIPAL or DEVELOPMENT OWNER (cont.) Development City: Taylor Development Name; Main Street Commons 27) Cooperation with Local Housing Authorities I (we) will operate in accordance with the requirements pertaining to rental assistance in \$60 of the Texas Administrative Code as further described in §49.8(5)(L) of the 2011 QAP. 28) Criminal Background Checks I (we) will contract with a Management Company through out the Compliance Period that will perform criminal background checks on all adult tenents, head and co-head of households as further described in \$49.8(5)(M) of the 2011 QAP. 29) Marketing to Veterans I (We) will affirmatively market to veterans as further described in §49.8(5)(N) of the 2011 OAP. The individual whose name is subscribed hereto, in his or her individual capacity, on behalf of Applicant, and in all other related capacities described above, as applicable, expressly represents, warrants, and certifies that all information contained in this certification and in the Application, including any and all supplements, additions, classifications, or other materials or information submitted to the Department in connection therewith as required or deemed necessary by the materials governing the Housing Tax Credit Program are true and correct and the Applicant has undergone sufficient investigation to affirm the validity of the statements made. Further, the Applicant hereby expressly represents, warrants, and certifies that the individual whose name is subscribed hereto has read and understands all the information contained in Part E. (this section) of the Application. By signing this document, the undersigned, in their individual capacity, on behalf of Applicant, and in all other related capacities described above, is affirming under penalty of Chapter 37 of the Texas Penal Code titled Perjury and Other Falsification and subject to criminal penalties as defined by the State of Texas. TEX, PENAL CODE ANN, \$\$37.01 et seq. (Vernon 2003 & Supp. 2007) and subject to any and all other state or federal laws regarding the making of false statements to governmental badies or the false. statements or the providing of false information in connection with the procurement of allocations or awards that the Application and all materials relating thereto constitute government documents and that the Application and all materials relating thereto are true, correct, and complete in all material respects. Check all capacities in which you are signing: Applicant/Development Owner: Main St Commons Senior, L.P. Principal of Development Owner 02/16/2011 Jeffrey L. Kittle Signature Printed Name STATE OF: COUNTY OF: I, the undersigned, a Notary Public in and for said County and State, do hereby certify that Jeffrey L. Kittle name is signed to the foregoing statement, and who is known to be one in the same, has acknowledged before me on this date, that being informed of the contents of this statement, executed the same voluntarily on the date same foregoing statement bears, GIVEN UNDER MY HAND AND SEAL OF OFFICE this LISA J. MONABB (Seal) Resident of Hamilton County, IN Commission Expires: November 4, 2015 Notary Public, State of County of

VOLUME 1, TAB 5

My commission expires:

- (G) For Developments involving New Construction (excluding New Construction of non-residential buildings) where some Units are two-stories or single family design and are normally exempt from Fair Housing accessibility requirements, a minimum of 20% of each Unit type (i.e. one bedroom, two bedroom, three bedroom) must provide an accessible entry level and all common-use facilities in compliance with the Fair Housing Guidelines, and include a minimum of one bedroom and one bathroom or powder room at the entry level. A similar certification will also be required after the Development is completed from an inspector, architect, or accessibility specialist.
- (H) A certification that the Development will be equipped with energy saving devices that meet the standard statewide energy code adopted by the state energy conservation office, unless historic preservation codes permit otherwise for a Development involving historic preservation. The measures must be certified by the Development architect as being included in the design of each tax credit Unit at the time the 10% Test Documentation is submitted and in actual construction upon Cost Certification. (§2306.6725(b)(1))
- (I) A certification that the Development will be built by a General Contractor hired by the Development Owner or the Applicant; if the Applicant serves as General Contractor, must demonstrate a history of constructing similar types of housing without the use of federal tax credits.
- (J) A certification that the Development Owner agrees to establish a reserve account consistent with \$2306.186 of the Texas Government Code and as further described in \$1.37 of this title (relating to Reserve for Replacement Rules and Guidelines).
- (K) A certification that the Applicant, Developer, or any employee or agent of the Applicant has not formed a Neighborhood Organization for purposes of \$49.9(a)(2) of this chapter, has not given money or a gift to cause the Neighborhood Organization to take its position of support or opposition, nor has provided any assistance to a Neighborhood Organization outside of the assistance allowed under \$49.9(a)(2)(A)(viii) to meet the requirements under \$49.9(a)(2) of this chapter as it relates to the Applicant's Application or any other Application under consideration in 2011.
- (L) Operate in accordance with the requirements pertaining to rental assistance in Chapter 60 of this title.
- (M) A certification that the Development Owner will contract with a Management Company throughout the Compliance Period that will perform criminal background checks on all adult tenants, head and co-head of households.
- (N) A certification that the Development Owner will affirmatively market to veterans through direct marketing or contracts with veteran's organizations. The Development Owner will be required to identify how they will affirmatively market to veterans and report to the Department in the annual housing report on the results of the marketing efforts to veterans. Exceptions to this requirement must be approved by the Department.
- (O) A certification that the Applicant, Development Owner, Developer or Guarantor involved with the Application has not been voluntarily or involuntarily removed from a rent or income restricted multifamily Development by a lender, equity provider, or other investors or owners as a Principal during the previous ten (10) years, however designated, or any combination thereof or if any litigation to effectuate such removal has been instituted and is continuing at the time of Application. If an Applicant or Developer signs the certification, and the Department learns at a later date that a removal did take place as described, then the Application will be terminated and any Allocation made will be rescinded.

- (B) A statement in the commitment letter, or other form deemed acceptable by the Department, indicating that the lender's assessment finds that the Development will be feasible for fifteen (15) years.
- (C) For Developments maintaining existing financing from TRDO-USDA, a current note balance must be provided or other form of documentation of the existing loan deemed acceptable by the Department to meet the requirements of this section.
- (D) To qualify for an additional 8 points, the commitment letter from the permanent or construction lender must indicate that they have reviewed the Applicant's financial position and credit worthiness and have determined that the Applicant meets the financial liquidity or net worth standards that such lender would require in connection with the proposed Development. Furthermore, the letter must describe those standards that such lender would require in connection with the proposed Development. If at any time the Application is under consideration by the Department and the lender changes, the Applicant must provide a subsequent letter from the new lender addressing net worth and liquidity under the new lender's standards in order to remain eligible for the additional 8 points.
- Quantifiable Community Participation; (\$2306.6710(b)(1)(B); \$2306.6725(a)(2)) Points will be awarded based on written statements of support or opposition from Neighborhood Organizations on record with the state or county in which the Development is to be located and whose boundaries contain the proposed Development Site. It is possible for points to be awarded or deducted based on written statements from organizations that were not identified by the process utilized for notification purposes under \$49.8(9) of this chapter if the organization provides the information and documentation required in subparagraphs. (A) and (B) of this paragraph. It is also possible that Neighborhood Organizations that were initially identified as appropriate organizations for purposes of the inotification requirements will subsequently be determined by the Department not to meet the requirements for scoring. If an organization is determined not to be qualified under this paragraph, the organization may qualify under paragraph (11)(B) of this subsection.
  - A) Submission Requirements. Each Neighborhood Organization may submit the form as included in the QCP Neighborhood Information Packet that represents the organization's input. In order to receive a point score, the form must be received, by the Department, or postmarked, if mailed by the U.S. Postal Service, no later than the Quantifiable Community Participation Delivery Date as identified in \$49.3 of this chapter (relating to Program Calendar). Forms received after the deadline will be summarized for the Board's information and consideration, but will not affect the

score for the Application. The form must:

(i) State the name and location of the proposed single Development;

- (ii) Certify that the letter is signed by two officials or board members of the Neighborhood Organization with the authority to sign on behalf of the Neighborhood Organization, and include:
  - (I) the street and/or mailing addresses for the signers of the letter:
  - (II) day and evening phone numbers for the signers of the letter;
  - (III) email addresses and/or facsimile numbers for the signers of the letter; and one additional contact for the organization; and
  - (IV)a written description and map of the organization's geographical boundaries;
- (iii) Certify that the organization has boundaries, and that the boundaries in effect on or before the Full Application Delivery Date identified in \$49.3 of this chapter contain the proposed Development Site;
- (iv) Certify that the organization meets the definition of "Neighborhood Organization"; defined as an organization of persons living near one another within the organization's defined boundaries that contain the proposed Development Site and that has a primary purpose of working to maintain or improve the general welfare of the neighborhood (\$2306.004(23-a)). For

purposes of this section, "persons living near one another" means two (2) or more separate residential households. "Neighborhood Organizations" include homeowners associations, property owners associations, and resident councils in which the council is commenting on the Rehabilitation or Reconstruction of the property occupied by the residents. "Neighborhood Organizations" do not include broader based "community" organizations;

**(y)** Include documentation showing that the organization is on record as of the Full Application Delivery Date with the state or county in which the Development is proposed to be located. The receipt of the QCP form that meets the requirements of this subsection and further outlined in the QCP Neighborhood Information Packet Will constitute being on record with the State. The Department is permitted to issue an Administrative Deficiency notice for this registration process and if satisfied, the organization will still be deemed to be timely placed on record with the state;

A Neighborhood Organization must take reasonable measures to provide notice (yi) to persons eligible to join or participate in the affairs of the organization of that right. Examples of reasonable measure would be giving notice in a newsletter distributed where residents will likely see them; posting notice (in compliance with local signage requirements); or distribution flyers. The Department may exclude from consideration Neighborhood Organizations that do not comply with their own bylaws or other constitutive or governing documents;

(vii) While not required, the organization is encouraged to hold a meeting to which all the members of the organization are invited to consider whether the organization should support, oppose, or be neutral on the proposed Development, and to have the membership vote on whether the organization should support, oppose, or be neutral on the proposed Development. The organization is also encouraged to invite the Developer or Applicant to this

meeting: and

(i)

- (viii) The form from the Neighborhood Organization for the purposes of this subsection must be submitted to the Department by the Neighborhood Organization and not the Applicant. This documentation must be submitted independent of the Application. Furthermore, while the Applicant may assist the Neighborhood Organization in the Administrative Deficiency process or any other request from the Department as it relates to this item, the Administrative Deficiency Notice from the Department will be issued to the Neighborhood Organization with a copy to the Applicant; however, the Deficiency response must be submitted to the Department directly by the Neighborhood Organization.
- Scoring. The input must clearly and concisely state each reason for the Neighborhood (B). Organization's support for or opposition to the proposed Development.

The score awarded for each letter for this exhibit will be based on the following:

- Support letters (must establish at least one reason for support) will receive 24 (I)points: or
- Letters that do not establish a reason for support or opposition or that are (II)unclear will be considered ineligible and scored as neutral (+12 points);
- (III)Applications for which no letters from Neighborhood Organizations are scored will receive a neutral score of +12 points;
- (IV) Opposition letters (must state at least one reason for opposition) will receive 0
- (V) If an Application receives multiple eligible letters, the average score of all eligible letters will be applied to the Application.
- (ii) The final score will be determined by the Executive Director. The Department may investigate a matter and contact the Applicant and Neighborhood Organizations for more information. The Department may consider any relevant information specified



May 25, 2011

Ms. Robbye Meyer
Director, Multifamily Finance Production Division
Texas Department of Housing and Community Affairs
PO Box 13941
Austin, TX 78711

RE: Response to Challenge of 11077 Main Street Commons

Dear Ms. Meyer:

This letter is in response to the challenge presented by Mr. Robert H. Voelker regarding various items on application 11077 Main Street Commons. Please find our responses below in numerical order as presented in Mr. Voelker's letter.

#### 1. Community Revitalization Plan

Mr. Voelker believes points should not be awarded for this item because the City of Taylor has referenced a Comprehensive Plan.

The 2011 QAP clearly defines a Community Revitalization Plan as follows:

A published document under any name, approved and adopted by the local Governing Body or, if the Governing Body has lowfully assigned responsibility for oversight of communication or activities to a bady created or sponsored by that Governing Body, the vote of the Governing Body so designated, by ordinance, resolution, or vote that targets specific geographic areas for revitalization and development of residential developments.

While Mr. Voelker has his opinion of what should qualify as a "Community Revitalization Plan," the QAP already defines this. As a "published document <u>under any name</u>," a "Comprehensive Plan" is not prohibited from meeting this definition. As documented in the letter from the City of Taylor, the City of Taylor Comprehensive Plan addresses the city's housing needs and revitalization in the area, and Main Street Commons meets the objectives of this plan. Based on the QAP definition of "Community Revitalization Plan" and the language of the scoring item, points should be awarded.

#### 2. Leveraging of Private, State, and Federal Resources.

Mr. Voelker believes the documentation found in the application for this scoring item is insufficient because the application manual defines the term "Commitment."

The documentation provided in the application is in the same format that has been accepted by the Department for many application cycles and meets the requirements for the scoring item as found in

Ms. Robbye Meyer May 25, 2011 Page 2 of 4

the QAP. The documentation clearly states that a formal commitment of funds is in place and outlines the terms of the loan. It should also be noted the QAP does not capitalize "commitment" in this scoring item except where there is a reference to the TDHCA Housing Tax Credit Commitment Notice, so we also question why Mr. Voelker has referenced the definition of "Commitment" in his challenge. Regardless, we are happy to provide this funding commitment in any format that the Department requests. Points should be awarded for this scoring item.

#### 3. Third Party Funding Commitment Outside of Qualified Census Tracts

Again, Mr. Voelker believes that the documentation found in the application for this scoring item is insufficient.

The documentation provided in the application is in the same format that has been accepted by the Department for many application cycles and meets the requirements for the scoring item as found in the QAP. The documentation clearly states that a formal commitment of funds is in place and outlines the terms of the loan. It should also be noted that the QAP does not capitalize "commitment" in this scoring item, so we also question why Mr. Voelker has referenced the definition of "Commitment" in his challenge. Regardless, we are happy to provide this funding commitment in any format that the Department requests. Points should be awarded for this scoring item.

#### 4. HOME Match Requirement

Mr. Voelker believes that this application should be ineligible for HOME funds because the HOME match requirement has not been satisfied.

The HOME Match Requirement is a new requirement this year for multifamily funding in conjunction with Housing Tax Credits. Based on the HOME guidelines, which Mr. Voelker provided in his challenge submission, professional services can be donated and counted as match if those services were not part of a contract. The match provided by S2A Development Consulting LLC was for services not provided under the current contract and were additional services above and beyond those offered on a HTC/HOME application. While TDHCA HOME staff has not yet reviewed this application, another HTC application with TDHCA HOME has been reviewed and this issue was resolved with an administrative deficiency where the applicant was able to use another source for the HOME match. For this application, the issue should be resolved through an administrative deficiency during the HOME review, and thus will still be eligible for HOME funds.

#### 5. Bond Fees

Mr. Voelker believes that the credit enhancement fees and bond premium fees included in the development cost schedule are for a MF Tax Exempt Bond transaction and the deletion of which will result in a loss of tax credits for the application, thus making it infeasible.

The Credit Enhancement Fee is a fee that Herman & Kittle (a member of the Applicant) collects from the LP/taxpayer for providing a payment, performance, completion, and repayment guaranty to the construction lender. It is a percentage of the construction loan amount. The Bond Premium Fee is the projected cost of having to bond the AIA construction contract. Neither of these items have anything to do with tax-exempt bond transactions. If necessary, these items can be discussed with the Multifamily and Real Estate Analysis divisions and will not affect the financial feasibility of the application.

#### 6. Threshold Criteria-Financing Requirements.

Mr. Voelker believes that the application should be terminated because the syndicator letter was left out of the application.

Mr. Voelker correctly points out that one component of the financing commitment was inadvertently left out of the Application, but we contend that the QAP language he cited with regard to the Administrative Deficiency Process does not pertain to the omission of a single document to result in termination, but rather that proof of the financing commitment in its entirety is missing. This interpretation is consistent with the definition of Administrative Deficiencies, which states the following:

Administrative Deficiencies--Information requested by the Department that is required to clarify or correct inconsistencies in an Application that in the Department's reasonable judgment, may be cured by supplemental information or explanation which will not necessitate a substantial reassessment or re-evaluation of the Application.

This particular development has six parts to its financing commitment: construction loan, permanent loan, syndication proceeds, local funding (TDHCA HOME funds), a private loan, and a third party loan. Of the six parts, the syndicator letter was accidently omitted, but reference to it and its terms are outlined throughout the application in the Summary of Sources and Uses, Financing Narrative, Development Team Members, and the lender construction/permanent financing letter. In fact, the lender letter from Capital One submitted with the application references that the equity for the development will come from Red Stone Equity Partners in an amount of \$8,124,387. Considering that reference to the equity is included in various areas of the application and was also analyzed by the construction/permanent lender for purposes of financial feasibility, the syndication is not a new addition to the application. Therefore, the inadvertent omission of the equity letter does not cause a substantial reassessment or reevaluation of the application.

We contend that the information related to the financing commitment as a whole was submitted. Additionally, enough information regarding the syndication was included in the Application that supplemental information would not necessitate a substantial reassessment or re-evaluation of the Application, and should be handled through the course of the Administrative Deficiency process.

Furthermore, we do not believe that this issue would make the application ineligible pursuant to Section 49.4(b) of the QAP. Specifically, 49.4(b)(9) addresses termination relating to the deficiency process:

The Application is submitted after the Application submission deadline (time ar date); includes an electronic submission that is unreadable by the Department's computer system; has an entire Volume of the Application missing; or has a Material Deficiency as defined under §1.1 of this title (relating to Definitions). If an Application is determined ineligible pursuant to this subsection, the Application will be terminated without further consideration and the Applicant will be notified of such termination. To the extent that a review was able to be performed, specific reasons for the Department's determination of ineligibility will be included in the termination letter to the Applicant

This paragraph notes that an application *may* be terminated due to a Material Deficiency. The definition of Material Deficiency is as follows:

Ms. Robbye Meyer May 25, 2011 Page 4 of 4

Material Deficiency--Any individual Application deficiency or group of Administrative Deficiencies which, if addressed, would require, in the Department's reasonable judgment, a substantial reassessment or re-evaluation of the Application or which, are so numerous and pervasive that they indicate a failure by the Applicant to submit a substantively complete and occurate Application.

Again, the omission of one syndicator letter is not a Material Deficiency because it does not require a substantial reassessment or re-evaluation of the application or indicate a failure to submit a substantively complete and accurate application because reference to this letter and the terms are made in numerous areas of the application. This issue would be a *clarification for information* missing only in part from the application, again, does not require a substantial reassessment or re-evaluation of the application, and thus should be handled through the Administrative Deficiency process.

#### 7. Quantifiable Community Participation/Neighborhood Organization Support

Mr. Voelker does not believe that the Neighborhood Organization of record should qualify for points under this scoring item. Mr. Voelker also believes that the Applicant's application certifications are erroneous by suggesting that the applicant formed the neighborhood group for purposes of this scoring item.

The Department does an extremely thorough job of reviewing the Neighborhood Organizations that provide support for HTC applications, and the Department awarded the full 24 points for this application based on the letter of support from the Main Street Neighborhood Organization. While Mr. Voelker has his own opinion of which date an organization should have had a meeting or which date the organization should be in existence in relation to the date a Pre-application is submitted to the Department, the QAP has clearly defined the requirements for a Neighborhood Organization that provides input under this scoring item. Furthermore, the Applicant did not form the Neighborhood Organization or have any involvement with the Neighborhood Organization that would be in violation of the QAP. The Main Street Neighborhood Organization meets the requirements of the QAP and points should be awarded for this scoring item.

Thank you for your attention to this matter. Please contact me with any questions.

Regards,

Michael A. Roderer Development Director

ACKERMAN SAVAGE LLP

# ACKERMAN & SAVAGE, L.L.C.

Attorneys-at-Law

8226 Douglas Avenue, Suite 330
Dellas, Texas 75225
(214) 346-4200
Fax: (214) 346-4201
Email: cyh@ackermansavage.com

# **FACSIMILE TRANSMISSION**

Date:

June 15, 2011

To:

Robbye Meyer Raquel Morales

Fax Phone:

512.475,0764

Pages:

60, including cover

From:

Cynthia Harris

Subject:

Challenge to Points Awarded for Application Number 11080 Hidden

Valley Estates and Challenge to Points
Awarded for Application Number 11087

Tidwell Lakes Ranch

Notes:

Please see attached. If you have any questions, please feel

free to call our office.

The information contained in this facsimile message is privileged and confidential information intended for the exclusive
and private use of the individual or entity named above. If the reader of this message is not the intended recipient,
employee or agent responsible to deliver this message, you are hereby notified that any dissemination, distribution or
copying of this communication is strictly prohibited. If you receive this communication in error, please immediately
notify our office at 214/346-4200. If you are out of town, please call collect.

<b>♠ ! !!</b>	A - 1 1	<b>—</b> 1 — 1
Original will not follow;	Original or copy will follow via U.S. Mall	Time Faxed
CHANNEL AND HOLIOMAN	Original of copy will follow via 0,0, Milli	THIS LAYER

fax.docx



2143464201

8226 Douglas Avenue Suite 330 Dallas, Texas 75225 Telephone 214-346-4200 Facsimile 214-346-4201 www.ackermansavage.com

June 15, 2011

Ms. Robbye Meyer
Texas Department of Housing
and Community Affairs
221 East 11th Street
Austin, Texas 78701

via email: robbye.meyer@tdhca.state.tx.us

and via fax no.: 512,475,0764

Re:

Challenge to Points Awarded for Application Number 11080, Hidden Valley Estates and Challenge to Points Awarded for Application Number 11087, Tidwell Lakes Ranch

Dear Ms. Meyer:

This law firm presents the enclosed Application Challenge to the Texas Department of Community Affairs with respect to the 2011 low income housing tax credit allocation. This Challenge is pursuant to Section 49.10(e) of the 2011 Qualified Allocation Plan.

The Challenges question the validity of the scoring for the items detailed on the attached exhibits.

Please consider the enclosed materials<sup>1</sup> in connection with finalizing the scoring of the application in this Region, and place these materials in the applicant's file for review by the TDHCA Board as allocations are finalized and approved.

<sup>&</sup>lt;sup>1</sup> Challenge to Points Awarded for Application Number 11080, Hidden Valley Estates and Challenge to Points Awarded for Application Number 11087, Tidwell Lakes Ranch

05/15/2011 15:40 21434642**0**1

ACKERMAN SAVAGE LLP PAGE 03

Ms. Robbye Meyer June 15, 2011

Page 2

Also, upon review of the TDHCA website it appears that application number 11149 ("Application") for Branch Village Apartments is not available for viewing. This firm requests you make the Application available for review by the public? Also, due to the fact the Application is currently unavailable to the public on-line, this firm requests additional time be afforded after the application deadline for us to review and challenge the Application. Accordingly, I look forward to your response.

Please feel free to contact me if you have any questions.

Sincerely,

W. Randall Ackerman

Cc: Raquel Morales

via email raquel.morales@tdhca.state.tx.us and fax no. 512,475.0764

Enclosure

ACKERMAN SAVAGE LLP FAGE 4

### Challenge to Points Awarded for Application Number 11080, Hidden Valley Estates

#### Item 1

Volume 4, Tab 13 - Applicant claims that the site is located in an area that is covered by a Community Revitalization Plan. The Applicant takes pages from the 2010 City of Houston approved consolidated plan in which the City of Houston appears to direct their housing efforts to Low to Moderate Income Areas (LMI). The Applicant provides a map, but the actual site location is obscured by the I45 symbol. Upon further review of similar maps in the Consolidated Plan it is clear that the Applicant's site is not located in the LMI area as claimed in the LIHTC Application. The Applicant should not receive the three points for being part of a Community Revitalization Area because the site is not located in the LMI Area represented in the LIHTC application. I copy of the LMI map taken from another section of the consolidated plan clearly shows the site for application number 11080 is not in the area represented in the application.

#### Attachments:

- 1) V4, T13 from LIHTC Application
- 2) City of Houston 2010 Consolidated plan showing area obscured by the I45 symbol in the map provided by the Applicant.

#### Item 2

Volume 4, Tab 23 - The Applicant claims two points for having a HUB own 51% of the General Partner. The HUB in the ownership structure has an expired certificate and, upon further review from the Comptroller, the HUB is inactive. The Applicant should not qualify for two points for this item since a valid HUB is not part of the ownership structure.

#### Attachment:

- 1) Expired HUB Certificate from LIHTC Application
- 2) Search results showing and "inactive" HUB for Songhai Ventures LLC

1) V4, T13 from LIHTC Application

2143464201

The state of the contraction of
Volume A, Tab. 19
COMMUNITY REVITALIZATION or HISTORIC PRESERVATION (§49.9(a)(13))
The Application proposes:
Community Revitalization—the Development includes the use of an Existing Residential Development and proposes any Rehabilitation or any Reconstruction that is part of a Community Revitalization Plan. (§42(m)(1)(C)(iii))  Evidence to be provided to satisfy this requirement:
Volume 2, Tab 1, Part B- 2011 Existing Residential Development Certification Form is present in Volume 2, and is full executed.
AND
A letter from the Appropriate Local Official stating there is a Community Revitalization Plan in effect and the Development is within the area covered by the plan.
If the Applicant is unable to obtain a letter from an Appropriate Local Official, then the following must be provided:
If the Community Revitalization Plan has specific boundaries, a copy of the Plan adopted by the jurisdiction or its designe and a map showing that the Development is within the area covered by the Community Revitalization Plan.
Historic Preservation - The Development includes the use of an existing building that is designated as historic by a federal or state Entity and proposes Rehabilitation (including Reconstruction) or Adaptive Reuse.
Evidence to be provided includes:
The Development includes* the use of an existing building that is designated as historic by a federal or state entity and proposes Rehabilitation (including reconstruction) or Adaptive Reuse.
Proof of the historic designation from the appropriate Covernmental Bady is included.
Letter from the Texas Historical Commission indicating the effect of the proposed rehabilitation on historical structure is included.
The Development itself must have the designation; points in this subparagraph are not available for Developments simply located within historic districts or areas that do not have a designation on the building. The Development must include the historic building.
Rehabilitation - Application proposes to build salely Rohabilitation.
Reconstruction - Application proposes to build solely Reconstruction.
Adaptive Reuse - Application proposes to build solely Adaptive Reuse.
New Construction - the Development is New Construction and is proposed to be located in an area that is part of a Community

Evidence to be provided includes one of the following:

Evidence to be provided to satisfy this requirement:

A letter from the Appropriate Local Official stating there is a Community Revitalization Plan in effect and the Development is within the area covered by the plan.

If the Applicant is unable to obtain a letter from an Appropriate Local Official, then the following must be provided:

[X] If the Community Revitalization Plan has specific boundaries, a copy of the Plan adopted by the jurisdiction or its designee and a map showing that the Development is within the area covered by the Community Revitalization Plan,



REMEMBER TO PLACE YOUR EVIDENCE BEHIND THIS FORM

#### Priority Housing Needs

Housing remains the centerpiece of all of HCDD's efforts to serve the low and moderate-income citizens of Houston. Using U.S. Census Data, analysis was performed that showed that the size of households most in need were Small Related or 2 - 4 persons in multifamily housing. The income levels were largely within the low-income range of 51%-80% Medium Family Income (MFI) subgroup. Assigning a high priority to requested funds to be used for new construction, rehabbed multifamily housing, homebuyer assistance, is based on the CHAS indicators for family size and income grouping. CHAS data also indicated that at least one-third of the prospective HCDD homebuyers are at least 30 percent or more cost burdened. HCDD programs to address these priority needs are described below.

Multi-Family / New Construction. Increasing access to affordable rental housing for disabled, low income, and senior residents are a top priority. HCDD's annual goal is to make approximately 250 units of multifamily housing available to low and moderate-income residents through grants Included in this Consolidated Plan. The Housing and Community Development Department will continue to require the Request for Proposals process as a tool to help finance acquisition, rehabilitation and/or construction of rental units.

Down payment Assistance. The Down payment Assistance Program (DAP) provides direct financial assistance to low to moderate-income homebuyers to purchase decent and safe affordable homes Primarily low- and moderate-income families, who must partake in an in the City of Houston. eight-hour homebuyer counseling education program comprised of program-eligible persons. The HCDD's DAP Division has developed two homebuyer programs: 1) the Homebuyer Assistance Program (HAP) and 2) the Houston Hope Program (HHP) both are provided to approximately 215 low to moderate-income homeowners per year.

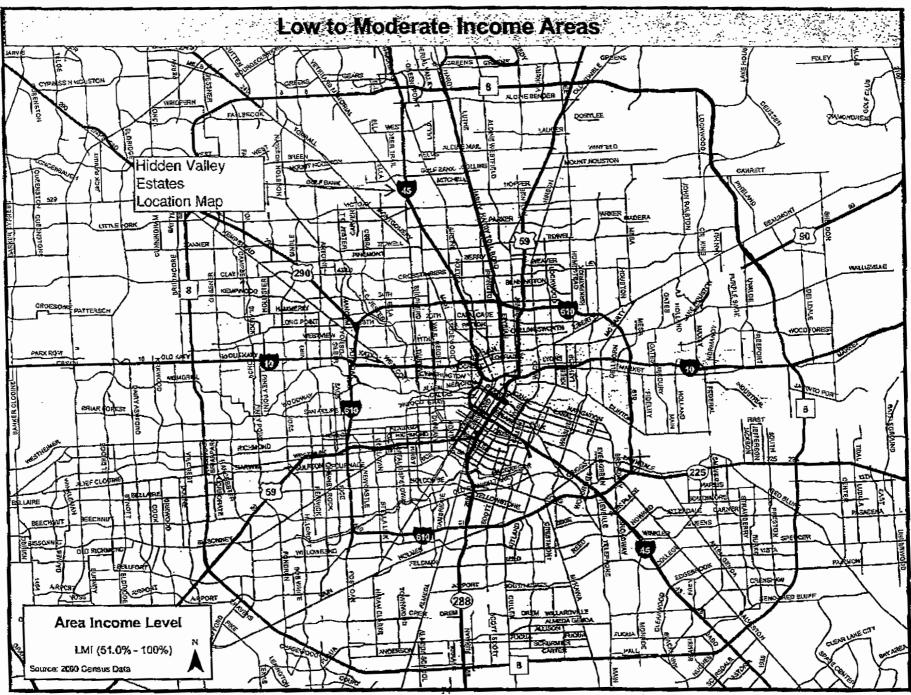
Single Family Home. In addition to accessing affordable housing, there is a growing demand for home repair as the housing stock ages. The following programs reflect the priorities set for this in this plan. The purpose of the Single Family Home Repair Program (SFHRP) is to:

- Address home repairs needed to alleviate specific life, health, and safety hazards resulting from substandard conditions in a home owned and occupied by a resident of the City of Hauston ("Homeowner")
- Assist as many disabled, elderly, and low income homeowners as possible
- Keep repair costs at a minimum
- improve curb appeal and uplift the general street appearance.

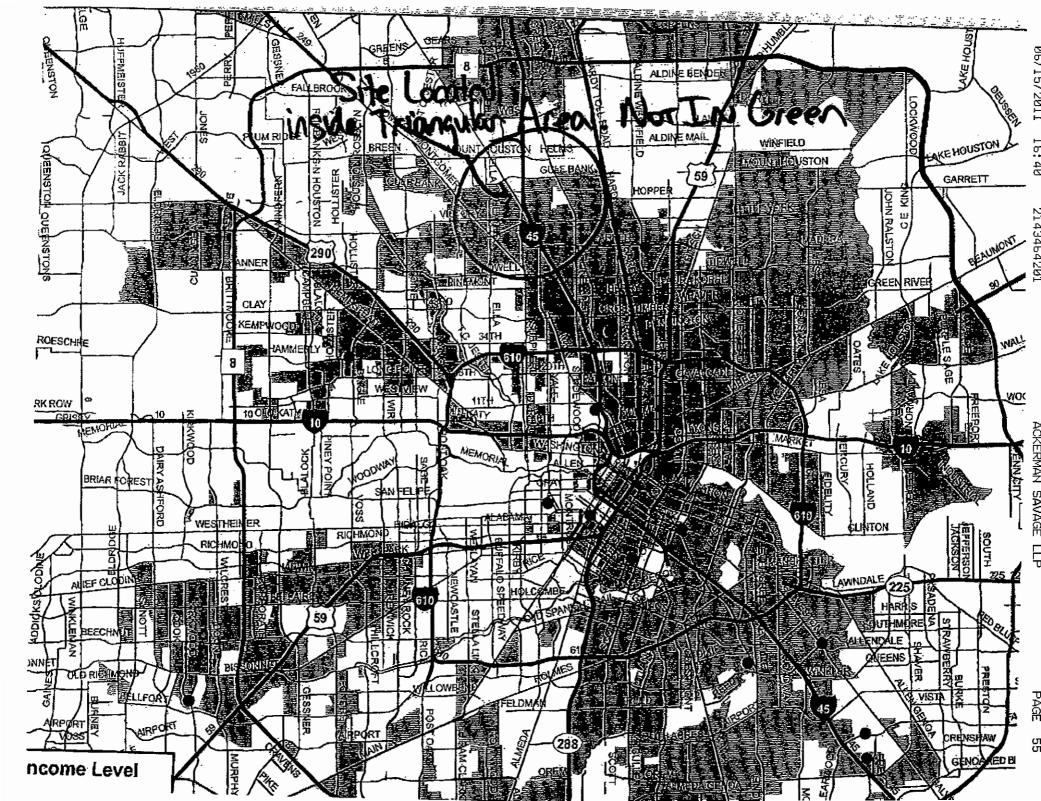
The SFHRP goal is to address and alleviate life, health, and safety threats to approximately 241 housing units per year

#### Priority Homeless Needs

For every five homeless families seeking housing, only two will have access to a permanent supportive housing unit, (See Homeless Needs/Continuum of Care table.) Only 25 percent of permanent housing facilities serve single women with children. To address the needs of homeless children, the Gulf Coast Workforce Board and the Continuum of Care partners train staff to quickly identify families at risk of becoming homeless. Increasing the availability and accessibility of permanent supportive housing units to serve the chronically homeless is the paramount objective for the Houston/Harris County Continuum of Care.



2) City of Houston 2010 Consolidated plan showing area obscured by the l45 symbol in the map provided by the Applicant.



1) Expired HUB Certificate from LIHTC Application

CKERMAN SAVAGE LLE

# SPONSOR CHARACTERISTICS (\$49.9(a)(23))

Applicants may qualify to receive a maximum of 2 points. Select appropriate box below for points requested.

Option A (1 point)

The Applicant has submitted a plan to use Historically Underutilized Businesses (HUB) in the development process consistent with the Historically Underutilized Business Guidelines for contracting with the State of Texas. The Applicant will be required to submit a report of the success of the plan as part of the cost certification documentation, in order to receive IRS Forms 8609.

X Option B (2 paints)

There is a HUB as certified by the Texas Comptroller of Public Accounts, has at least 51% ownership interest in the General Partner and materially participates in the Development and operation of the Development throughout the Compliance Period. To qualify for these points, the Applicant must submit a HUB certification from the Texas Comptroller of Public Accounts behind this tab.

#### HUB REQUIREMENTS

A historically underutilized business, in conformance with Chapter 2161 of the Texas Government Code, means an entity with its principal place of business in the state of Texas that is:

- a. A corporation formed for the purpose of making profit in which 51 percent or mate of all classes of the states of stock or other equitable accurates are owned by one or more economically disadvantaged persons who have a proportionate interest and actively participate in the corporation's control, operation, and management;
- A sole proprietorship created for the purpose of making a profit that is completely owned, operated, and controlled by an economically disadvantaged person;
- c. A partnership formed for the purpose of making a profit in which 51 percent or more of the assets and interest in the partnership ate owned by one or more economically disadvantaged persons who have a proportionate interest and actively participate in the partnership's control, operation and management;
- d. A joint venture in which each entity in the venture is a historically underutilized business, as determined under another paragraph of this definition; or
- c. A supplier contract between a historically underutilized business as determined under another paragraph of this subdivision and a prime contractor under which the historically underutilized business is directly involved in the manufacture or distribution of the goods or otherwise warehouses and ships the goods. Goods are defined as supplies, materials or equipment.

An economically disadvantaged person means a person who is economically disadvantaged because of the person's identification as a member of a certain group, including Black Americans, Hispanio Americans, women, Asian Pacific Americans, and Native Americans, and who has suffered the effects of discriminatory practices or other similar insidious circumstances over which the person has no control.

HUB is at	Minority Business Enterprise (MBE)



Historically Underutilized Business **Certification and Compliance Program** 



The Texas Building & Procurement Commission (TBPC), hereby certifies that

# SONGHAI VENTURES, INC.

has successfully met the established requirements of the State of Texas Historically Underutilized Business (HUB) Certification and Compliance Program to be recognized as a HUB.

This certificate, printed 25-MAR-2006, supersedes any registration and certificate previously issued by the TBPC's HUB Certification and Compliance Program. If there are any changes regarding the information (i.e., business structure, ownership, day-to-day management, operational control, addresses, phone and (ax numbers or authorized signatures) provided in the submission of the business' application for registration/certification as a HUB, you must immediately (within 30 days of such changes) notify the TBPC's HUB program in writing. The Commission reserves the right to conduct a compliance review at any time to confirm HUB eligibility. HUB certification may be suspended or revoked upon findings of inaligibility.

Certificate/VID Number: 1743019162100

Flle/Vendor Number: 25049

Approval Date: Expiration Date: 24-MAR-2006

24-MAR-2010

Paul A. Gibson

**HUB Certification & Compliance Manager** Texas Building & Procurement Commission

(512) 305-9071

Note: In order for State agencies and institutions of higher education (universities) to be gredited for utilizing this business as a HUB, they must award payment under the Certificate/VID Number identified above. Agencies and universities are encouraged to validate HUB certification prior to issuing a notice of award by accessing the Internet (http://www.tbpc.state.tx.us) or by contacting the TBPC's HUB Certification and Compliance Program at (888) 863-5881 or (512) 463-5872.

2) Search results showing and "inactive" HUB for Songhai Ventures LLC

# Results for HUBs only Search

Vendor Name

Songhai Ventures, Inc.

Stat HUB Phone
Business Description
I BL/F 512-458-5577
MULTIFAMILY HOUSING DEVELOPMENT

0 active and 1 inactive vendor found where vendor ID is '1743019162100'.

# Memorial Housing, L.P.

June 27, 2011

#### Via Email

Robbye G. Meyer Director of Multifamily Finance Texas Department of Housing and Community Affairs 221 E. 11<sup>th</sup> Street Austin, TX 78701

RE: Response to Application Challenge dated June 15, 2011; Hidden Valley Estates; TDHCA No. 11080

Dear Ms. Meyer:

This letter is a response to the challenge made by Randall Ackerman of Ackerman & Savage, L.L.C. on June 15, 2011 regarding Hidden Valley Estates ("Project").

Item 1 of Mr. Ackerman's Challenge claims that the proposed Hidden Valley Estates site location is not within the City of Houston's Low to Moderate Income Areas (LMI). The map submitted in the application was provided by the City of Houston in its Consolidated Plan and is the relevant document to utilize for projects in an area designated for revitalization and shows the project in such a designated area.

Item 2 of Mr. Ackerman's Challenge states that we should not qualify for the 2 points originally submitted for Volume 4, Tab 23 HUB owned Sponsor Characteristics. As evidenced in the submitted Deficiency Notice response dated March 29, 2011, the Applicant has defaulted to the 1 point category.

We appreciate the Challenge process that the QAP offers but feel that these specific Challenges being submitted do not support any action to be made and would appreciate Staffs concurrence.

Thank you for your consideration in this matter.

Yours truly,

Dru Childre

Authorized Representative Memorial Housing, L.P.

# ACKERMAN & SAVAGE, L.L.C.

Attorneys-at-Law

8226 Douglas Avenue, Suite 330 Dallas, Texas 75225 (214) 346-4200 Fax: (214) 346-4201 Email: cyh@ackermansavage.com

# **FACSIMILE TRANSMISSION**

Date:

June 15, 2011

To:

Robbye Meyer Raquel Morales

Fax Phone:

512.475.0764

Pages:

60, including cover

From:

Cynthia Harris

Subject:

Challenge to Points Awarded for Application Number 11080 Hidden Valley Estates and Challenge to Points Awarded for Application Number 11087

Tidwell Lakes Ranch

Notes:

Please see attached. If you have any questions, please feel

free to call our office.

The information contained in this facsimile message is privileged and confidential information intended for the exclusive
and private use of the individual or entity named above. If the reader of this message is not the intended recipient,
employee or agent responsible to deliver this message, you are hereby notified that any dissemination, distribution or
copying of this communication is strictly prohibited. If you receive this communication in error, please immediately
notify our office at 214/346-4200. If you are out of town, please call collect.

Original will not follow:	Original or copy will follow via U.S. Mall	 Time Faxed
fax.docx		



8226 Douglas Avenue Suite 330 Dallas, Texas 75225 Telephone 214-346-4200 Facsimile 214-346-4201 www.ackermansavage.com

June 15, 2011

Ms. Robbye Meyer
Texas Department of Housing
and Community Affairs
221 East 11th Street
Austin, Texas 78701

via email: robbye.meyer@tdhca.state.tx.us

and via fax no.: 512.475,0764

Re:

Challenge to Points Awarded for Application Number 11080, Hidden Valley Estates and Challenge to Points Awarded for Application Number 11087, Tidwell Lakes Ranch

Dear Ms. Meyer:

This law firm presents the enclosed Application Challenge to the Texas Department of Community Affairs with respect to the 2011 low income housing tax credit allocation. This Challenge is pursuant to Section 49.10(e) of the 2011 Qualified Allocation Plan.

The Challenges question the validity of the scoring for the items detailed on the attached exhibits.

Please consider the enclosed materials<sup>1</sup> in connection with finalizing the scoring of the application in this Region, and place these materials in the applicant's file for review by the TDHCA Board as allocations are finalized and approved.

<sup>&</sup>lt;sup>1</sup> Challenge to Points Awarded for Application Number 11080, Hidden Valley Estates and Challenge to Points Awarded for Application Number 11087, Tidwell Lakes Ranch

Ms. Robbye Meyer June 15, 2011

Page 2

Also, upon review of the TDHCA website it appears that application number 11149 ("Application") for Branch Village Apartments is not available for viewing. This firm requests you make the Application available for review by the public? Also, due to the fact the Application is currently unavailable to the public on-line, this firm requests additional time be afforded after the application deadline for us to review and challenge the Application. Accordingly, I look forward to your response.

Please feel free to contact me if you have any questions.

Sincerely,

W. Randall Ackerman

Cc: Raquel Morales

via email raquel.morales@tdhca.state.tx.us and fax no. 512.475.0764

Enclosure

## Challenge to Points Awarded for Application Number 11087, Tidwell Lakes Ranch

#### Item 1

06/15/2011 16:40

Volume 4, Tab 13 - The Applicant makes the claim that being consistent with the consolidated plan is the same as being in a Community Revitalization Zone. The Consolidated Plan is a service area wide document and the site is not located in one of Harris County's Target Areas (see attached map) and also references specific Revitalization Areas (copy attached) of which the Applicant's site is in neither. The Applicant also claims to be in a state enterprise zone, which may be a state zone there is not proof in the application that the Governing Body has lawfully assigned responsibility for oversight of communication or activities to a body created or sponsored by that Governing Body.

The items presented in the LIHTC application do show consistency with the consolidated plan, but fail to show that the Applicant's site is part of a Community Revitalization Area as defined in the 2011 QAP. The Applicant should not receive 3 points for this item.

#### Attachments:

- 1) V4, T13 from 11087 LIHTC Application
- 2) Harris County Target Area Map
- 3) Harris County Excerpt Defining Revitalization Areas

06/15/2011 16:40

1) V4, T13 from 11087 LIHTC Application

	A WEST	1867	
COMMUNITY REVITALIZATION or HISTORIC PRESERVAT			

The Application proposes:
Community Revitalization the Development includes the use of an Existing Residential Development and proposes any Rehabilitation or any Reconstruction that is part of a Community Revitalization Plan. (§42(m)(1)(C)(iii))
Evidence to be provided to satisfy this requirement:
Volume 2, Tab 1, Part B- 2011 Existing Residential Development Certification Form is present in Volume 2, and is ful executed.
AND
A letter from the Appropriate Local Official stating there is a Community Revitalization Plan in effect and the Developme is within the area covered by the plan.
If the Applicant is musble to obtain a letter from an Appropriate Local Official, then the following must be provided:
If the Community Revitalization Plan has specific boundaries, a copy of the Plan adopted by the jurisdiction or its designer and a map showing that the Development is within the area covered by the Community Revitalization Plan.
[11] <u>Historic Preservation</u> - The Development includes the use of an existing building that is designated as historic by a federal or state Entity and proposes Rehabilitation (including Reconstruction) or Adaptive Reuse.
Evidence to be provided includes:
The Development includes* the use of an existing building that is designated as historic by a federal or state entity and proposes Rehabilitation (including reconstruction) or Adaptive Reuse.
Proof of the historic designation from the appropriate Governmental Body is included.
Letter from the Texas Historical Commission indicating the effect of the proposed rehabilitation on historical structure is included.
*The Development itself must have the designation; points in this subparagraph are not available for Developments simply located within historic districts or areas that do not have a designation on the building. The Development must include the historic building.
Rehabilitation - Application proposes to build solely Rehabilitation.
Reconstruction - Application proposes to build solely Reconstruction.
Adaptive Reuse - Application proposes to build solely Adaptive Reuse.
X New Construction - the Development is New Construction and is proposed to be located in an area that is part of a Community Revitalization Plan.
Evidence to be provided includes one of the following:
Evidence to be provided to satisfy this requirement:
A letter from the Appropriate Local Official stating there is a Community Revitalization Plan in effect and the Developmen is within the area covered by the plan.
If the Applicant is unable to obtain a letter from an Appropriate Local Official, then the following must be provided:
If the Community Revitalization Plan has specific boundaries, a copy of the Plan adopted by the jurisdiction or its designed and a man showing that the Development is within the area covered by the Community Revitalization Plan.



REMEMBER TO PLACE YOUR EVIDENCE BEHIND THIS FORM

## VOLUME 4, TAB 13 TIDWELL LAKES RANCH

The Harris County Consolidated Plan addresses that the low/moderate income areas are part of its revitalization efforts in various sections. The Economic Development Goal of the plan is to encourage economic revitalization efforts, stimulate economic opportunities in low and moderate income communities throughout the Harris County service area. The median income for the census tract is less that 80% of MSA median income. Harris County target areas represent portions of communities in which 51 percent or more of the residents are low- to moderate-income, thus with more than 50% of the census tract being low income, it would by definition be a target area. Further, the enclosed Certification of Consistency for Harris County establishes the need for affordable housing and is consistent with the needs and strategics of the Consolidated Plan.

The plan shows that only 4% of multifamily housing is four or more bedrooms, thus leading to overcrowding and the need of additional units such as Tidwell Lakes Ranch with four or more bedrooms. Harris County has a goal of adding units to satisfy its needs by 2012.

Tidwell Lakes Ranch is located in a State Enterprise Zone, which by definition in Texas Government Code 2303, is a severely distressed area of the state in need of incentives by state and local government to induce private investment in those areas by removing unnecessary governmental regulatory barriers to economic growth and to provide tax incentives and economic development program benefits. A variety of benefits exist to encourage revitalization of the zone including refunds of sales taxes for development (.505), reduced utility rates and priority of municipal services (.511), and waiver of performance bonds for offsite work (.514).

The consolidated plan defines its area as the entire service area and a map of such is included showing the location of the property.

## Lead-Based Paint Hazard Reduction Strategy

Effective September 15, 2000, all housing activities supported by funding administered by HUD's Office of Community Planning and Development must comply with lead-based paint regulations (Title X of the Housing and Community Development Act of 1992). The changes will affect housing rehabilitation activities, tenant-based rental assistance, and acquisition, leasing, support services and operations. The new regulation changes the acceptable work practices and expands the requirements to protect occupants and workers from lead-based paint hazards. In addition, it requires testing for lead, stabilization, control or abatement in the event that lead is found on the property. Certain programs will have the additional responsibility of on-going maintenance and record keeping. The impact of the new regulations on existing programs will be in several areas such as budgeting, productivity, and staff training.

In response to the changes in regulations, Harris County will continue to implement HUD's Lead-Based Paint Hazard Reduction strategy. This strategy includes incorporating the approved Lead-Based Paint Hazard Reduction regulations into all housing programs operated by CEDD and those programs funded/operated by subrecipients. Subrecipient training will continue to include information regarding implementation, documentation and reporting on all housing activities that are affected by changes in regulations.

Other strategies for lead based paint hazard reduction include the continued support of the Harris County Public Health and Environmental Services Department's Childhood Blood/Lead Screening/Abatement program. Through these programs Harris County will actively pursue the reduction of the number of lead based paint hazards in the Harris County service area.

#### Goals and Measurable Objectives

HOUSING GOAL: To create the opportunity for adequate, affordable, accessible housing for extremely low-, very low-, and low-income persons through eventual elimination of lead based paint hazards, encouragement of homeownership, minor home repair, rehabilitation of single-family and multi-family housing, provision of rental assistance, new construction, and development of partnerships.

#### Owners

## Objective 1: Homeownership (13)

To provide 800 individuals and families with the opportunity for homeownership by February 28, 2012, thus improving quality of life and supplying decent housing. This objective will be accomplished through financial assistance to prospective homebuyers. Financial assistance includes, but is not limited to downpayment and closing cost assistance. Programs providing Downpayment and Closing Cost services should provide a minimum of \$10,000 in downpayment and closing costs per cligible program

#### Renters/Owners

Of all low-income households, renter households make up 42 percent (554,905 households) and owners comprise 58 percent. Based on these totals, both renters and owners are in need of some form of housing assistance, such as rental assistance, housing rehabilitation, and construction of affordable units. Renter and owner households in need of housing were determined based upon the estimated housing cost deficits and rehabilitation needs of those households. Households with housing needs are identified by high ("H"), medium ("M") and low ("L") need level in Table 5.1, Priority Housing Needs /Investment Plan Table.

	riority Housing Needs/Investance			
PRIORITY IIO (households)	DUSING NETDS	Pri	iarity	Unmet Seed
[Hall Kolkilon)		0-30%	H	32,360
	Small Related	31-50%	M	24,910
		51-80%	L	10,235
		0-30%	H	12,025
	Large Related	31-50%	H	6,370
	<u> </u>	51-80%	М	1,357
Renter		0-30%	М	10,474
	Biderly	31-50%	M	5,414
		51-80%	L	3,112
		0-30%	H	22,955
	All Other	31-50%	M	20,000
		51-80%	H	12,760
		0-30%	Н	10,485
	Small Related	31-50%	H	10,705
		51-80%	М	14,690
		0-30%	Н	5,085
	Large Related	31-50%	Н	5,805
Owner		51-80%	M	5,140
		0-30%	M	12,324
	Elderly	31-50%	M	7,299
		51-80%	L	5,114
		0-30%	Ĭł	5,325
	All Other	31-50%	Н	3,320
		51-80%	M	4,914
	Elderly	0-80%	H	7,016
	Frail Elderly	0-80%		
	Severe Mental Illness	0-80%		
Non-Homeless	Jomeless Physical Disability		_ Н	14,400
Special Needs	Developmental Disability	0-80%		
-	Alcohol/Drug Abuse	0-80%		· · · · · · · · · · · · · · · · · · ·
	HIV/AIDS	0-80%	Н	1,500
	Victims of Domestic	0-80%		

2143464201

Table 5.4 Priority Housing Needs/Investment Plan Goals (Table 2A)


Priority Need	5-14	¥1. 1	Yr. 2	Yr. 3 Goal	Yrl Goal	Vr. 5 Gual
	Cond Plan	trad Plin	tenal Plan	Plan	Plan	Plan
Renters						
0 - 30 of MFI	90	18	18	18	!8	18
31 - 50% of MFI	117	23	23	23	24	24
51 - 80% of MFI	173	35	35	35	34	34
Owners						
0 - 30 of MFI	128	25	25	26	26	26
31 - 50 of MFI	375	75	75	75	75	75
51 - 80% of MTI	512	104	102	102	102	102
Homeless*						
Individuals	1,000	200	200	200	200	200
Families						
Non-Homeloss Special Needs						
Biderly	500	100	100	100	100	100
Frail Elderly						
Severe Mental Illness						
Physical Disability	100	20	20	20	20	20
Developmental Disability						
Alcohol/Drug Abuse						
HIV/AIDS	50	10	10	10	10	10
Victims of Domestic Violence						
Total	3,045	610	608	609	609	609
Total Section 215						
212 Renter						
215 Owner						

<sup>·</sup> Homeloss individuals and families assisted with transitional and permanent housing

FFIEC Geocoding System

2143464201

Page I of 1



## Geocoding System

MSA Code: 26420	State Code: 48	County Code: 201	Tract Code: 2323.00
L	10.00		·

#### **Burnmaty Census Demographic Information**

Tract (ncome Level	Moderate	Tract Population	10105
Underserved or Distressed Tract	No	Yeast Minority %	68.64
2010 HUD Estimated MSA/MD/non-MBA/MD Maulan Family Income	\$85,100	Lahdiddon.	6936
2010 Est. Tract Median Family Income	848,868	Owner-Occupied Units	2178
2000 Tract Median Family Income	\$38,801	1. to 4.Family Units	3138
Tract Median Family Income %	75,05		

STATES CANAL INCOME DATA ( POPULATION DATA ( HOUSING DATA

Last update: 08/04/2010 07:30 AM

Maintoined by the EFIEC. For suggestions regarding this site,  $\underline{\mathsf{Contect Us}}$ 



## HARRIS COUNTY, TEXAS COMMUNITY SERVICES DEPARTMENT

Office of Housing & Community Development 8410 Lantern Point Drive Houston, Texas 77054

8410 Lantern Point Drive Houston, Texas 77054 Tel (713) 578-2000 Fax (713) 578-2190

David B. Turkel
Director
Daphne Lemelle
Community Development Director

February 8, 2011

W. Barry Kahn Tidwell Lakes Ranch, Ltd. 5325 Katy Freeway, Suite One Houston, Texas 77007

SUBJECT:

Tidwell Lakes Ranch Proposed Development Low Income Housing Tax Credit (LIHTC) Program Exhibit 202(A), Consolidated Plan, Exhibit 103(B)

Dear Mr. Kahn:

For the purposes of applying for tax credits, the Harris County Community Services Department (CSD) confirms receipt of your request for a letter to be used in connection with your organization's application for Low Income Housing Tax Credits (LIHTC) with the Texas Department of Housing and Community Affairs (TDHCA). Please accept this letter as this Department's response to your request. Note, this Certificate of Consistency does not denote support by the county for the individual project or developer, but confirms that the general scope of the project meets the county's 2008-2012 Consolidated Plan goal of promoting safe and affordable housing.

Increasing the supply of affordable rental housing was identified as a critical need, and is a high priority for Harris County in its Consolidated Plan. Your proposed project, with its set aside of 92 multi-family units is consistent with the needs and strategies in the Consolidated Plan. Harris County encourages your organization to consider, as potential tenants, those households on the Harris County Housing Authority's waiting list for assisted or affordable housing.

Attached please find Exhibit 202(A), Certification of Consistency with the Consolidated Plan for Harris County, which establishes the need for affordable rental housing in the county. Your project, Tidwell Lakes Ranch, located 1000 feet north of the 12900 block of Tidwell, Houston, Texas 77044, is located in the CSD service area. If awarded tax credits, the apartments proposed by your organization will contribute to the number of affordable housing units in Harris County.

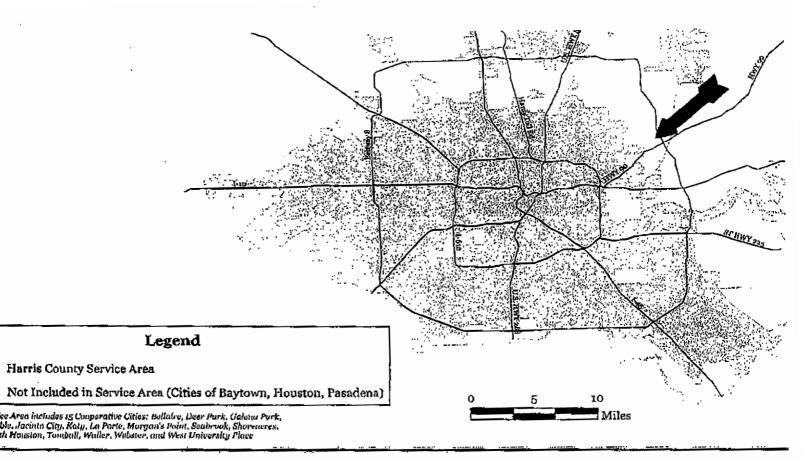
If you need additional information please contact Jared Briggs, Planner at (713) 578-2000.

Sincerely,


David B. Turkel

Director

DT/DL/cl/jb



# Service Area & HUD-Defined Target Areas



د	Ballett SER
4	Bordersvill _
3	Boogh
6	Bough   6/15/2011 Cedar Poin   11
7.	Champion: 2
8	Pali arriba Trail
9	Clear Creed
10	Cloverleaf 5
11	Crosby
12	El Dorado 214
13	El Dorado Falleresk Gaterra Parl
14	Galena Parl 2
15	Granada
16	Greenbranc
17	Greensbroo
18	Greenwood
19	Humble
20	Idlewilde
21	Jecinto City D
22	Katy C
23	Little York
.24	Lincoln Gre
25	Linus 2
26	Little York
27	Maple
28	Marwood-D
29	McNair
30	Meadow Vi
31	Northington
32	Oikhollow
33	Rinch Coun
34	River ov cod
35	Starwood Pl
36	Soulla House
37	roibali
38 7	Vede Fores
	•

2143464201

2) Harris County Target Area Map

3) Harris County Excerpt Defining Revitalization Areas

http://www.csd.hctx.net/PYConsolidatedPlan.aspx Taken from link above. Only area with revitalization according to Harris County.

## Airline Neighborhood Revitalization Strategy Area

#### Introduction

The Airline Community has developed a Neighborhood Revitalization Strategy Area (NRSA) in accordance with the 2008-2012 Consolidated Plan regulations, 24 CFR Part 91.215 (e)(2). The Airline Community NRSA was submitted with the 2008-2012 Harris County Consolidated Plan. The Department of Housing and Urban Development (HUD) established criteria for approving locally determined strategies for revitalizing an area that is among the community's most distressed. The criteria to be met are as follows:

- 1. The NRSA must be submitted with the 5-Year Consolidated Plan or it must be made an amendment to the existing Consolidated Plan.
- 2. Grantee must clearly identify the neighborhood's boundaries and the boundaries must be contiguous.
- The designated area must be primarily residential and contain at least 70
  percent low-to moderate-income persons as determined by the most
  recent census data.
- 4. The strategy must be developed in consultation with the area's stakeholder, residents, owners/operators of businesses and financial institutions, non-profit organizations, and community groups that are in or serve the neighborhood.
- 5. An economic assessment of the area must be completed.
- 6. The economic development assessment must examine opportunities for Improvement within the area.
- The economic development assessment must examine problems that are likely to be encountered.
- 8. The implementation plan must promote the area's economic progress with a focus on activities that will create meaningful jobs for the unemployed and low- and moderate-income residents of the area.
- 9. The plan must promote activities for the substantial revitalization of the neighborhood.
- 10. The strategy must identify the results (e.g., physical improvements, social initiatives and economic empowerment) expected to be achieved in terms that are readily measurable or "benchmarks."

In 1996, the Department of Housing and Urban Development issued a Community Planning and Development notice [CPD 96-01] encouraging Community Development Block Grant (CDBG) entitlement grantees to develop comprehensive revitalization strategies. HUD identified the development of NRSAs to be the best tool for creating measurable impacts at the neighborhood level. The HUD notice states, "Successful neighborhood revitalization strategies are those that bring together the neighborhoods' and the larger community's stakeholders to forge partnerships that:

- Obtain commitments to neighborhood building;
- Make neighborhoods attractive for investments, thereby creating a market for profit;
- Generate neighborhood participation to ensure that the benefits of economic activity are reinvested in the neighborhood for long-term community development;
- Support the use of neighborhood intermediary institutions to bridge the gaps between local government agencies, the business community, community groups, and residents; and
- Foster the growth of resident-based initiatives to identify and address their housing, economic, and human services needs."

## **Benefits of NRS**

The incentives for entitlement communities to submit and secure approval for a revitalization strategy are described below.

- Job Creation/Retention as Low/Moderate Income Area Benefit: Job creation/retention activities undertaken pursuant to the strategy may be qualified as meeting area benefit requirements, thus eliminating the need for a business to track the income of persons that take, or are considered for, such jobs. (24 CFR 570.208 (a)(1)(vii) and (d)(5)(i).
- Aggregation of Housing Units: Housing units assisted pursuant to the strategy may be considered to be part of a single structure for purposes of applying the low- and moderate-income national objective criteria, thus providing greater flexibility to carry out housing programs that revitalize a neighborhood. (24 CFR 570.208 (a)(3) and (d)(5)(ii).
- Aggregate Public Benefit Standard Exemption: Economic development activities carried out under the strategy may, at the grantee's option, be exempt from the aggregate public benefit standards, thus increasing a grantee's flexibility for program design as well as reducing its record-keeping requirements (24 CFR 570.209 (b)(2)(v)(L) and (M).

• Public Services Cap Exemption: Public services carried out pursuant to the strategy by a Community-Based Development Organization (CBDO) will be exempt from the public service cap (24 CFR 570.204 (b)(2)(ii).

The Airline Neighborhood Revitalization Strategy is an effort to make a significant and measurable impact in the Airline community.

The Airline community seeks the opportunity to utilize CDBG funds to leverage private resources and make a lasting impact on the community. This focused funding approach will result in the revitalization of the Airline neighborhood, including development of new housing, new jobs, increased transportation options, and improved access to jobs, services, and public amenities.

In 2007, the Airline Improvement District received \$408,000.00 in CDBG funds from Harris County to acquire land for a park which was one of their planned activities in their 5 year revitalization plan.

#### Airline NRSA Boundaries

The Airline target area is located in northern Harris County, just north of the City of Houston, south of Greenspoint Mall and situated within unincorporated Harris County - Precinct One. Airline is bound by West Road, Hambrick Road, Lillja Road, and Aldine Mail Road to the north; the Hardy Toll Road, Bauman Road and the City of Houston limits to the east; East Canino Road and Carby Road to the south; and Sweetwater Lane to the west. The Airline target area consists of approximately 2,809,60 acres.



Table 1.1 details the location of Airline by key map, census tracts and block groups, county precinct, zip code and school district.


Table 1.1: Location Analysis of Airline

Identifier	Location/Information
Key Map, 2003	412 and 413
(pages)	
Ceusus Tracts	Tract 2216 (Block Groups 1,2, and 4)
<u> </u>	Tract 2217 (Block Groups 1 and 3)
	Tract 2224 (Block Groups 3 and 4)

County Precinct	Precinct One - Commissioner El Franco Lee
Zip Code	77037
School District	Aldine ISD

Source: Harris County Community & Economic Development Department, 2005

Map 1.1: Airline Target Area



Source: Harris County Community & Economic Development Department, 2005

## **Demographic Criteria**

Understanding current conditions and trends of the target area establishes the foundation for recommendations about effective ways to transform the area from its current state to what the residents envision it can become. Key opportunities and challenges for the target area are revealed through the analysis of residents' characteristics, specifically, population density, race/ethnicity, income, educational attainment, and language proficiency.

A community's population size and location is dependent upon a number of factors, including, but not limited to:

- the effect of growth on a community's ability to provide acceptable levels
  of service for basic public services and facilities such as police, fire,
  emergency medical services, streets, parks, libraries, schools, and utilities
  at a cost that is politically acceptable to the community's taxpayers;
- the impact of growth on the natural environment;
- · the effect of growth on traffic flow and congestion in the community;
- the impact of growth on community quality of life issues such as the aesthetic quality of new development; and
- the effect of growth on the supply of housing for various age and income groups

## Demographics and Land Use

Understanding current conditions, trends and land use in the target area establishes the foundation for recommendations regarding effective ways to transform the area from its current state to what the residents' visions of the future.

## Demographics

- More than 16,500 residents inhabit the 4.39 square mile Airline community. The population has increased almost 30 percent since the 1990 Census.
- More than 60 percent of the Airline population is Hispanic or Latino. The community experienced a 187 percent increase in the Hispanic/Latino population between the 1990 and 2000 Censuses.
- Approximately 26 percent of the Airline population is 19 years of age or younger.
- Approximately 52 percent of Airline residents 25 years of age or older are not high school graduates. Only 3.95 percent of Airline residents 25 years of age or older have a bachelor's degree or higher.
- The median household income is \$35,701, approximately \$7,000 less than Harris County.
- Approximately 17 percent of Airline residents below poverty level. The
  greatest percentage of residents below the poverty level is children under
  the age of five.

 Approximately 74 percent of all children ages 5 to 17 in Airline speak English 'very well'. More than 67 percent of all adults ages 18 to 64 speak English 'very well' and adults ages 65 and older speak English 'very well'.

## Land Use

- Airline is predominantly an urban area with facets of a suburban and rural
  landscape. While urban communities similar to Airline are commonly
  typified by high density residential land use, it has suburban and rural
  development—specifically parcels/lots larger than .5 acres and mobile
  home communities—clustered along major thoroughfares and other
  arterials in the community.
- Airline has a number of abandoned properties and vacant lots prime for (re)development. Several vacant and abandoned properties are ideal for a community center, pocket parks, or conducive for an infill housing development program.

## Housing Primarily Residential

- While urban communities are typified by high density residential land use, Airline has suburban and rural development—specifically parcels/lots larger than .5 acres and mobile home communities— clustered along major thoroughfares and other arterials in the community.
- More than 75 percent (75.51 percent) of Airline residents reside in owner occupied housing; approximately 25 percent (24.49 percent) reside in renter occupied housing.

This indicates that the Airline community is stable as residents have made an economic investment in the community. More than 73 percent of the Airline population resides in owner occupied single family detached homes; 24 percent reside in owner occupied mobile homes.

As Map 2.2 illustrates, the predominant land uses in Airline are single and multifamily residential. Single family residential land use accounts for more than 75 percent of the total land use in the target area. Single family residential land use in Airline is primarily characterized by neighborhood/subdivision development in the south and southwestern parts of the target area. The Bellmar and Northline Terrace subdivisions either have water and sewer service provided by a private service, Nitsch & Sons Industries, or well and septic systems. The homes in these neighborhoods are typically constructed on concrete slab with brick masonry. This part of the target area is primarily void of sidewalks; shallow ditches and curbs and gutters are seen in this part of the target area.

Map 2.2: Land Use in Airline



Source: Harris County Appraisal District, 2003

The single family residential homes in the north and northwest parts of the Airline community either have water and sewer service provided by Sunbelt Freshwater Supply District (Sunbelt FWSD) or well and septic systems. The single family homes constructed in this part of the target area are typically constructed on concrete slab with brick masonry. These homes are also void of sidewalks; shallow and deep, unkempt ditches are representative of this part of the target area.

The east and southeastern parts of the target area have single family residential lots that are primarily larger than .5 acres. McClosky Road, Castledale Road, Hartwick Road, and Turner Place Rd. have large, multi-floor, suburban ranchstyle homes built of brick masonry and siding. Residents either have water and sewer services provided by well and septic tanks or privately maintain their own water tanks. Single family residences in this part of the community are more rural in nature. Several residences are home to livestock-typically horses, cattle, and poultry.

Multi-family residential land use accounts for less than 2 percent of land use in Airline. Nevertheless, it is a contributing factor to the increasing population density in the community. Many single family residential parcels are inhabited by multi-family apartment complexes and mobile home communities. There are approximately 17 mobile home communities and apartment complexes in Airline. Multi-family residences in Airline either have water and sewer service provided by a private water company or their own water system.

#### Consultation

2143464201

To assist communities, HCCEDD utilizes a community planning process that engages residents, business owners, civic leaders and potential investors to actively recognize community challenges, visions, goals and resources to seek viable solutions and develop a comprehensive community revitalization plan. This plan not only serves as a flexible roadmap to revitalization and reinvestment, but also reflects an innovative approach to rebuilding communities through civic participation at the local level with a comprehensive focus. Strategies and recommendations are devised to improve transportation and infrastructure, housing, community facilities and public services, public health and human services, economic development and urban design. Harris County Community and Economic Development Department, in partnership with State Representative Kevin Bailey and Harris County Precinct One Commissioner El Franco Lee worked with Airline residents, business owners, and civic leaders to develop a community revitalization plan for the Airline locale.

Developing a community revitalization plan is a community's primary approach to initiating a comprehensive, coordinated effort to enhance the social, economic, and environmental conditions of its residents. This plan will enable the community to organize their revitalization efforts and when necessary seek federal, state, local and private foundation funding for implementation, as the plan represents an organized and clear strategy for comprehensive (re)development. Residents, the business community, educators, and civic leaders were charged with the development of a community plan and its implementation. Essentially, planning is the process of thinking systematically through a situation to devise a better recommendation and/or solution. If residents are to be empowered, each individual must act and participate in a systematic fashion that characterizes planning. Planning is merely a conduit for the most efficient use of scarce resources through:

- Identifying the highest priorities to which resources will be directed
- Devising alternative to address community challenges
- Designing projects that meet several needs at once

Community-based planning and revitalization is imperative as it separates successful communities from declining communities in the new millennium. The following factors illustrate examples of a community's revitalization agenda:

 Renovating an aging or non-existent water and sewer infrastructure with increasingly scarce resources for its upgrading

- Providing a socially and economically healthy environment for investments by corporations and individuals for commercial and retail activities
- Providing recreational opportunities and social services for children and adolescents to prevent and/or halt criminal activity and promote future educational prospects

Acticulating a comprehensive community revitalization agenda relies on mobilizing human, social, physical and financial resources. The HCCEDD Planning staff was contacted in March 2005 by State Representative Kevin Bailey and Harris County Precinct One representatives to develop a comprehensive revitalization strategy for the Airline community. Thus, in May 2005 a diverse group of community leaders — residents, business owners, law enforcement personnel, and educators formed the Airline Vision Team and officially partnered with HCCEDD to begin the community development planning process.

In partnership with HCCEDD, Airline Vision Team members organized a community meeting in late June 2005. With more than 110 residents in attendance, citizens discussed concerns about housing, flooding; crime prevention and police patrol; traffic control, improving water and sewer service, youth and senior programs, and economic development. In late July 2005, the Airline Vision Team and HCCEDD organized an urban design meeting. Architects and urban designers from STOA/Golemon/Bolullo Architects assisted residents in envisioning a renewed future in Airline. Ideas and suggestions discussed the June 2005 community meeting were visually discussed at the urban design meeting. Pictures and design sketching of commercial developments, public facilities, streetscapes, sidewalks, park improvements, and traffic control improvements and other visual additions provided much conversation and commentary for area residents. In August 2005, HCCEDD and the Airline Vision Team organized a community business owners' meeting and an educators' meeting with Aldine Independent School District (AISD) and Houston Independent School District (HISD) teachers and administrators of Airline area schools. Issues and concerns discussed at all meeting were analyzed by HCCEDD staff and the Airline Vision Team and serve as the basis for goals, proposals and recommendations in this community plan.

A community plan is merely a blueprint for all revitalization efforts in a specific locality. Two scenarios can immediately doom any community plan:

- 1. A plan is prepared by a government entity or a consultant with minimal contact and input with residents; or
- 2. A plan is prepared by *some* residents -usually self-selected—that do not involve other residents, community organizations, business leaders, educators.

2143464201

Residents involved in community planning should be recruited from a range of community organizations to ensure that the plan represents the consensus of a community, not just a small faction of residents. Community plans are most effective when a collaborative effort among government entities and neighborhood residents (including commercial residents and educators), such is the case between HCCEDD, the Office of State Representative Kevin Bailey, and the Office of Harris County Precinct One Commissioner El Franco Lee with the Airline community.

The Airline Community Revitalization Plan recommends strategies, solutions, and initiatives to address challenges facing Airline residents, business owners, and educators. It is organized to examine the area's demographics and land use, transportation and infrastructure, housing, community facilities and public services, public health and human services, economic development and urban design challenges, goals, and recommendations. Proposed goals and recommendations were derived from citizen input at community meetings and prioritized by the Airline Vision Team and the HCCEDD Planning staff. An implementation timeline details project and program information to be completed over the next five years.

Based on the planning and strategies focused on the revitalization of Airline, a comprehensive targeted approach to revitalization through a Neighborhood Revitalization Strategy Area has been determined to be the best use of CDBG and HOME funds for the next five years. Presentations for this approach have been made to area elected officials, businesses, boards and commissions, non-profit organizations, and citizens. All groups have enthusiastically supported this new approach.

#### **Assessment**

#### Economic Development

Economic development refers to progress toward a community's economic goals, including increases in economic productivity and competitiveness; employment; and business activity and investment. Economic development reflects qualitative factors such as human health, environmental quality and social equity, community development. When describing economic development, it is common to think of a series of job creation, retention, and training programs; a series of public and private capital investments; and a process of capacity building that allows a community to influence its economic future. This chapter details the current economic conditions and business environment in Airline. A market analysis was conducted analyzing the profitability of the Airline community to sustain retail (re)development.

## Labor Force Characteristics

 According to the Bureau of Labor Statistics, Harris County's average weekly wage has been increasing at a modest rate. This indicates economic

- growth and an enhanced quality of life for residents in Airline and Harris County.
- More than 67 percent of all males in the Airline community 16 years and older are in the labor force. Approximately 58 percent of all females in the Airline community 16 years and older are in the labor force.
- Construction, manufacturing and retail trade are the primary employment industries in Airline. A growing number of residents are employed in the arts, entertainment, and recreation industry.
- While more than 65 percent of Airline workers have commute times between 15 and 45 minutes, the 2000 Census reveals the travel time to work and the number of residents that work at home have increased since the 1990 Census.
- Approximately 65 percent of Airline workers drive their own vehicle to work; 3 percent use public transportation to get to work.

#### Business Environment

- Airline is home to a multitude of automotive-related businesses, childcare establishments, flea markets, professional services; feed and supply stores; trailer and boat storage; tractor sales; taqueria stands; appliance stores; washaterias; convenience stores; bridal and quinceafiera shops; and hair and beauty establishments.
- There is no chain grocery store or fast food establishment located in the Airline target area.
- Since January 2000, more than 26 percent of all commercial permits issued in Airline have been for warehouse structures.
- As an integral economic engine in the community, the cluster of flea markets along Airline Drive attracts tens of thousand of shoppers every weekend.

## Market Analysis

- Income density (purchasing power) data and supply indicators illustrate that Airline residents have a lack of retail establishments and levels of purchasing power comparable to other suburban locations in Harris County well-served by retail and could potentially support new retail establishments.
- Retail centers within the boundaries of the Airline target area function as destinations for multi-purpose shopping trips and attract more customers than stand alone businesses.

## Goals

The Airline Improvement District is committed to improving the retail/commercial (re)investment and development in the Airline community. There are several overarching goals for strengthening and promoting retail development in Airline. These goals should inform the articulation of criteria for the selection of sites and choices of retail development.

- Increase local access to goods and services at reasonable prices for Airline residents
- 2. Attract and retain businesses
- 3. Provide destinations and nodes to attract visitors/new residents to Airline
- 4. Reuse the existing commercial fabric in Airline
- 5. Provide employment for area residents
- 6. Increase the tax base
- 7. Reinforce and stimulate other investment in Airline
- 8. Encourage local entrepreneurship

#### Recommendations

The purpose of the following recommendations and goals is to support the Airline Improvement District commitment to sustainable economic development through the implementation and enforcement of appropriate organizations, incentives and programs, and legislation.

To support the Airline Improvement District's and the community's commitment to sustainable economic development, recommendation strategies include:

- The creation of an economic development council
- Enforcement of HB 414 (junkyard legislation approved in May 2005)
- Enforcement of HB 2509 (curbstoning law)
- Small business education workshops
- Locating a chain or independent grocery store in Airline
- The creation of a flea market business development organization

#### Transportation and Infrastructure

Transportation and infrastructure investment is fundamental to meeting the challenges of growth, development and shifting priorities in the Airline community. Strategic transportation and infrastructure investments will enable Airline to achieve economic, housing, and quality of life goals concurrently. This chapter examines the current transportation and infrastructure options available to Airline residents, identifies inadequacies and delinquencies, and provides recommendations to ensure that the development of facilities and services to keep pace with current and future development.

#### Transportation

#### Main Thoroughfares

- Automobile and pedestrian traffic is particularly problematic along Airline Drive on weekends. Not only is Airline Drive the hub of commercial businesses in Airline, but it is inundated with vehicular traffic from the flea markets.
- There are several transportation plans and improvements to major streets in Airline currently proposed, under consideration or in the

development process by the Houston-Galveston Area Council (HGAC), Texas Department of Transportation (TXDOT), the Metropolitan Transit Authority of Harris County (METRO), and the Harris County Public Infrastructure Department – Engineering Division.

#### METRO Routes in Airline

- Airline is served by four METRO bus routes: (8) South Main/Yale, (9)
  North Main/Gulfton, (56) Airline Limited, and (59) Aldine Mail
  Crosstown.
- Airline residents state that the current METRO routes do not adequately serve the population.

## Light Rail Service in Airline

- In 2005, METRO officials submitted a revised transit system plan to the Federal Transit Administration (FTA) in response to the low rating the North Corridor (of which the Airline community is part of) light rail extension received.
- METRO has proposed installing bus rapid transit service along Airline Drive and maintains that once ridership in the corridor grows sufficiently to support light rail, the conversion will be made.

## Infrastructure

#### Water and Sewer Service

- Water and sewer service is the most seriously delinquent public
  infrastructure item in Airline. While 99 percent of Airline housing units
  have complete plumbing facilities, there are a number of homes
  without access to public water or sewage services. Many housing units
  use underground water wells and septic tanks.
- Public infrastructure does not create economic growth in a community, but it does influence the location of growth. Water and sewer lines will not necessarily magically create economic development, but it is necessary for community growth and improvement.

#### Drainage

- Airline's drainage system consists of ditches, driveway culverts, road crossing culverts and few gutters.
- The eastern portion of the Airline community (closest to the Hardy Toll Road) is either in a floodway or in the 100 or 500 year flood plain.

## Roads and Sidewalks

- The Airline community is virtually void of sidewalks. A lack of sidewalks is particularly difficult and daugerous for children as they are commonly forced to walk on street or deep ditches to avoid oncoming traffic.
- Many of the Airline roadways are paved, but some consist of rocks and concrete. Many streets are plagued with potholes and ruts.

#### Goals

Transportation & Infrastructure is the foundation of a community. Streets, water lines, sewer lines, sidewalks, and lighting are all part of the transportation and infrastructure framework. Basic services exist because of a solid infrastructure. An organized transportation system allows residents to access businesses both for employment and leisure. Transportation options, such as buses, walkways, and bike paths, diversify communities, reduce traffic, and enhance quality of life.

- 1. Improve traffic management of flea market patrons on weekends
- 2. Install flashing school zone speed signs
- Install traffic signals at the intersection of Gulfbank Road and Cobbleshire Road
- 4. Improve pedestrian traffic control at the flea markets
- 5. Restripe yellow lines
- 6. Investigate installing speed bumps on Rockeliff, Lillja, and Karen Streets
- 7. Increase and improve METRO bus service
- 8. Prevent drivers from using turn lanes as passing lanes
- Investigate feasibility bussing flea market patrons into community from nearby Park & Ride lots

#### Recommendations

The following recommendations will assist the Airline community in developing an effective transportation network in the community to assist current and future residents.

The following recommendations will assist the Airline community in developing an effective transportation network in the community to assist current and future residents:

- Installing of sidewalks
- · Installing of streetlights
- Water and sewer service
- Addressing flooding and drainage issues with appropriate government entities
- Bilingual signage
- Restriping of major thoroughfares
- More flashing school zone speed signs
- Developing alternate routes to deal with weekend flea market traffics with the appropriate government entitites
- · Installing crosswalk signals and widening streets
- Working with METRO to provide additional bus routes in Airline
- Becoming a partner agency with the Harris County Coordinated Transportation Program

## Community Facilities and Public Services

2143464201

The provision of community facilities and public services are the primary activities of local government and non-profit organizations. This element of the plan analyzes the current community facilities and public services available to Airline residents, identifies inadequacies and delinquencies, and provides recommendations to ensure that the development of facilities and services keep pace with current and future development.

#### Parks

- Airline residents have a fraction of park space per person recommended by the National Recreation and Park Association (NRPA). Currently, Airline has less than 1/20 of the recommended park space per person. The necessary park space recommended by NRPA for urban communities accounts for less than 4 percent of the total acreage in Airline.
- Dow Park is the only park/recreational sports field located in the Airline target area.

## Community Centers/Facilities/Programs

- There are no community centers in Airline. Pep Mueller Community Center and Hardy Community Center are within several miles of the Airline target area.
- Opportunities exist in the community for a multi-purpose community center and Sheriff storefront.

## Crime and Police/Fire Services

- Between 2002 and 2004, crimes of assault, burglary, drug-related activity, and theft increased 24. 50 percent. This indicates that Airline needs a more visible and unified law enforcement presence.
- Between 2002 and 2004, automobile accidents increased 7.29 percent; driving under the influence (DUI) traffic offenses decreased 10.00 percent.
- The nearest Harris County Sheriff's Department community storefronts/substations are located in the Aldine community and Greenspoint Mall.
- The Little York Volunteer Fire Department has an Insurance Services Office, Public Protection Classification System (ISO) rating of 6 (the best rating is 1 and the worst rating is 10). This rating is a critical determinant in what area residents will pay for the fire protection portion of their homeowner's insurance.

#### Education

The Airline community is home to twelve early childhood/prekindergarten, elementary, middle and high schools. Of the twelve schools. only five are directly situated in the Airline plan/target area. The balance of schools is not located in the target area, but children from the target area attend their campuses.

- The Airline community is home to two school districts: Aldine Independent School District (AISD) and Houston Independent School District (HISD). AISD earned a Recognized accountability rating from the Texas Education Agency (TEA) for the 2004-2005 academic year. HISD earned an Acceptable accountability rating from the TEA for the 2004-2005 academic year.
- Several junior and community colleges located in proximity to the Airline community offer adult education programs in English as a Second Language (ESL), adult basic education, and general education development (GED).

#### Goals

Community Facilities constitute the cultural, educational, and social gathering places of a neighborhood. There are two types of community facilities: public and private. Public facilities include parks, schools, community centers, and any other site specifically designed for general resident gathering and owned by the public. Private facilities include churches, hospitals, theaters, and any other sites privately owned. Community centers, elementary schools, parish churches, and local libraries help define the sense of place within a given area. They provide a location for the collective energies of a community.

- 1. Locate a Harris County Sheriff's Department Storefront at the intersection of Airline Drive and Gulfbank Road.
- 2. Locate a community center in the target area
- 3. Provide greater police presence throughout the entire Community & Economic Development Department
- 4. Initiate a Weed & Seed Program in Airline
- Clean up parks and locate new parks (possibly small pocket parks) in the Community & Economic Development Department

## Recommendations

The following recommendations have been suggested to ensure that community facilities and public services meet current and future residents' needs and contribute to an enhanced quality of life.

The following recommendations are suggested to ensure that the community facilities and public services meet current and future residents' needs and contribute to an enhanced quality of life:

- Designation as a Weed and Seed community
- Annual National Night Out celebrations
- Hiring contract deputies to patrol the Airline Improvement District
- Hiring nuisance abatement officers
- Locating new parks in Airline
- · Locating a community center in Airline

- Developing a newsletter and website
- Developing a community beautification program
- Organizing and partnering with community organizations to have afterschool programs, summer and youth mentoring programs; and senior citizen programs
- · Locating a Harris County Sheriff Storefront/Substation in Airline

## Public Health and Human Services

Public health refers to the overall mental and physical health of a community. It includes the surveillance and control of infectious disease and promotion of healthy behaviors among members of a community.

- An assessment of the Airline community reveals that the area is void of
  hospitals and 24-hour medical clinics. There are a minimal number of
  physician's offices and dental clinics in the community.
- Data from the 2003 Harris County Public Health and Environmental (HCPHES) Retrospective Immunity Survey state that only 56 percent of children in the Airline community were appropriately immunized at age two.
- Litter and debris are threatening public health in Airline. Illegal dumping
  of household items and litter can collect water, which harbor and attract
  vermin and pests. Improperly stored automotive equipment can release
  noxious toxins into the water table and contaminate drinking water.

#### Goals

Human Services connect people to each other. They assist people in meeting health, welfare, employment, and other basic needs. Human service providers can be public or private, non-profit or for-profit, and range from day care to drug counseling to job training. Human services create the social fabric that supports a community.

- 1. More heavy trash collection days (4 times a year)
- 2. Develop a community watch program
- 3. Better litter control of public places
- 4. Provide more after-school programs/activities for children and adolescents (investigate partnerships with school districts and other youth organizations)
- 5. Investigate locating a 24-hr medical clinic in the community
- 6. Provide adult education programs
- 7. Make childcare more affordable

#### Recommendations

A community health initiative that merges existing and imminent health resources will provide more efficient services to Airline residents. The following recommendations will assist in this objective:

- Locating a 24-hour clinic in Airline
- More heavy trash collection days and litter control
- Ditch/culvert cleaning

#### Housing

Housing of profound importance to Airline residents. Housing is an auchor, providing a link to family, neighbors, and the greater community. The home provides an important foundation for obtaining and maintaining employment, creating a secure and supportive environment for raising children, accessing public and private services, and building the web of relationships that underpin a socially cohesive community.

## Housing Supply

- Approximately 70 percent of all Airline residents reside in single-family detached housing. More than 23 percent of Airline residents reside in manufactured homes (mobile homes). The balance of residents lives in multi-family housing.
- More than 75 percent of Airline residents reside in owner-occupied housing. In contrast, approximately 60 percent of Harris County residents live in owner occupied housing.

## Housing Tenure

- Homeownership enhances the lives of individual households and increases the social capital of communities.
- More than 75 percent of all housing units in Airline are owner-occupied. In contrast, 55 percent of all housing units in Harris County are owneroccupied.

## Overcrowding

- Many residents find overcrowding a threat to property values, public safety, and public infrastructure. It also creates problems for trash removal and debris. This is a common occurrence in Airline as many families commonly live in housing units with a large number of intergenerational family members living in a single home.
- Approximately 28 percent of Airline households have five persons or more; nearly 15 percent of Harris County households have five persons or more.

#### Vacancu

- Housing vacancy rates are an indicator of the saturation of the total housing stock.
- Approximately 6 percent of housing units in Airline are vacant compared to 7.13 percent for Harris County.

## Housing Values

- According to the National Association of Realtors, the average single-family home price in Airline is \$111, 368; in Harris County, \$133,555.
- Almost 40 percent of owner occupied housing units in Airline are valued less than \$50,000.
- Approximately 70 percent of Airline renters pay between \$300 and \$699/month for housing.

## Age of Housing Structures

- Airline did not equally share in the substantial growth in housing construction that occurred in Harris County in the 1970s and 1980s. The median year housing was built in Airline is 1968; in Harris County it is 1976.
- More than 58 percent of Airline's housing stock was constructed before 1969. Subsequently, residents have commented about the lack of resources for home repairs and infill housing to strengthen the housing stock.

## Condition of Housing Structures

- The 2002 Harris County Appraisal District (HCAD) Housing Inspection Survey of houses in Airline indicates that the majority of dwellings are classified as average.
- No homes in Airline were classified as excellent. Homes west of Airline
  Drive are classified as good, average, or fair. Housing units to the north
  and east are primarily classified as fair and average, yet populated with
  several poor, very poor and unsound units.

#### Goals

The following goals support the Airline Improvement District and the community's commitment to sustainable, quality and affordable housing:

- Demolish abandoned properties
- Deed restriction enforcement
- Homeownership program/campaign
- Infill housing program
- · Home repair program
- Nuisance abatement of garbage, noise, weeds, rodents, insects, and junk
- Restrictions on trucks with more than two axles in residential neighborhoods

Housing specifies places where one raises a family and displays personal items. Homes can be single-family, multi-family, and mobile, contain garages or patios, and generally portray any characteristics a resident wishes to display. It is important that housing contain basic services, such as safe drinking water, as well as providing both a sense of privacy and connection to the larger community.

1. Improve flooding and drainage problems

- 2. Greater enforcement of deed restrictions
- 3. Restrict multiple families (housing units) living on one lot
- 4. Restrict trucks with more than 2 axles on residential streets
- 5. Install streetlights and sidewalks along major thoroughfares and residential neighborhoods
- 6. Limit the number of mobile home communities
- 7. Remove abandoned cars from street and yards
- 8. Landscape trees and cut overgrown lawns to beautify community
- 9. Demolish burnt and abandoned homes
- 10. Clean yards of trash and debris

#### Recommendations

The purpose of the following recommendations and goals is to support the Airline Improvement District and community's commitment to sustainable, quality and affordable housing through the implementation and enforcement of appropriate incentives and programs.

The following recommendations and goals support the Airline Improvement District and the community's commitment to sustainable, quality and affordable housing:

- Demolish abandoned properties
- Deed restriction enforcement
- Homeownership program/campaign
- Infill housing program
- Home repair program
- · Nuisance abatement of garbage, noise, weeds, rodents, insects, and junk
- Restrictions on trucks with more than two axles in residential neighborhoods

## **Economic Empowerment**

The Airline Improvement District is committed to improving the retail/commercial (re)investment and development in the Airline community. There are several overarching goals for strengthening and promoting retail development in Airline. These goals should inform the articulation of criteria for the selection of sites and choices of retail development.

- Increase local access to goods and services at reasonable prices for Airline residents
- 2. Attract and retain businesses
- 3. Provide destinations and nodes to attract visitors/new residents to Airline
- 4. Reuse the existing commercial fabric in Airline
- 5. Provide employment for area residents
- 6. Increase the tax base
- 7. Reinforce and stimulate other investment in Airline

## 8. Encourage local entrepreneurship

## Recommendations

The purpose of the following recommendations and goals is to support the Airline Improvement District commitment to sustainable economic development through the implementation and enforcement of appropriate organizations, incentives and programs, and legislation.

1. Economic Development Council

The creation of a local economic development council will benefit the Airline business community by creating a more favorable business environment; enhancing communication between businesses, government, and residents; and attracting new industries and businesses. To develop this organization:

- Determine if the organization should become private, nonprofit, or a membership driven organization
- Determine the focus of the organization (attracting, strengthening, and recruiting new businesses; encourage public/private cooperative partnerships)
- Create partnerships with the civic associations, the Airline Improvement
  District, the North Harris Greenspoint Chamber of Commerce, schools,
  Harris County Precinct One, the Greater Houston Partnership, University
  of Houston Small Business Development Center, SCORE: Counselors to
  America's Small Businesses
- Seek funding (grants and loans) to pay for business development or expansion, employee and business training, G.E.D. courses, remedial education, vocational training, professional certification, and advanced degrees

An economic development council, separate, but in coordination with the Airline Improvement District and North Houston Greenspoint Chamber of Commerce, will reinforce the Airline community's role in the regional business community. This organization will give citizens and business owners and employees the opportunity to enhance/improve local business networking opportunities and achieve greater economic prosperity for all business through a united and aggressive organization.

2. Enforcement of HB 414 (Junkyard Legislation)

The uncontrolled growth of automotive salvage and junkyards adjacent to residential homes, schools, and churches over the years in unincorporated Harris County has lead to the violation of state laws regulating distance requirements. Junkyard owners routinely pay the occasional Class C misdemeanor fine and consider it an expense of doing business in Airline.

Residents in Airline and other affected communities commonly live on small lots with backyard water wells that are 25-50 feet deep. Several schools have encroaching junkyards moving closer with cars piled high above fences, if indeed the back of the salvage and/or junkyard is fenced. The chemicals used at these

salvage and junkyards run-off into the local water table and penetrate the residents' shallow backyard water wells and cause other deleterious impacts to the potable water in the community. Rusting cars and automotive parts are commonly in violation of height requirements and are considered to be a visual blight on the community and threaten the public health and safety of all residents.

Thus, during the 79<sup>th</sup> Texas Legislative session, State Representative Kevin Bailey introduced legislation aiding Harris County in enforcing current laws restricting automotive wrecking and salvage yards from violating regulations and requirements for distance from existing homes, schools, and churches. The legislation, passed into law in May 2005, provides injunctive relief that will give Harris County a much desired tool in enforcing the existing law (Chapter 397, Texas Transportation Code – Automotive Wrecking and Salvage Yards in Certain Counties).

Enforcement of this law will quell Airline residents concerns with the lack of aesthetic attention junkyard owners give to their property. Retail establishments commonly locate in communities with a strong and stable housing stock and high property values. Economic prosperity can occur in harmony with the natural environment. Prospective businesses will not establish themselves in Airline if the drinking water is negatively impacted by other businesses.

#### 3. Locate a Chain or Independent Grocery Store in Airline

The Airline Improvement District, in partnership with the North-Houston Greenspoint Chamber of Commerce, Airline residents, Airline business owners, and other concerned individuals must unite to locate a chain or large, independent grocery store in Airline. The Fiesta grocery store at West Rd. and Airline Drive is the closest grocery store to Airline.

A chain or independent grocery store in Airline will fill the voids that small convenience stores and fast food restaurants leave in the community. A chain or independent grocery store with a varied target niche to the community will provide higher wages to workers, yet provide staple and ethnic foods to consumers at lower prices. To locate a chain or independent grocery store in Airline:

- Create a partnership with the North Houston Greenspoint Chamber of Commerce, Airline business owners, residents, and other concerned individuals
- Seek subsidies and tax breaks from Harris County to locate a chain grocery store in Airline
- Locate vacant buildings/land for a grocery store
- Identify large developable parcels and parcel owners
- Raise support and interest of large land owners in redevelopment of land
- · Gain control of land
- Issue a request for proposals to identify and attract potential developers

#### Contract with a developer

Attempting to locate a large scale development in Airline will possibly take several years. While attempting to locate a chain grocery store in the community, ask independent grocers to begin carrying more staple foods at lower prices.

#### 4. Flea Market Business Development Organization

A flea market business development organization/association will serve as a separate, but collaborative organization with the Airline Improvement District and the Airline Economic Development Council. This organization will benefit the community by regaining and maintaining public trust in Airline residents to engage in ethical businesses practices, controlling noise and traffic along major corridors and residential streets, providing greater police protection to consumers and community members, and facilitating revitalization in Airline.

#### 5. Enforcement of HB 2509 (Curbstoning Law)

Curbstoning, or the illegal sale of automobiles on a street curb, right of way or in parking lots by individuals, licensed and unlicensed dealers, is a consumer protection issue. Not only does it reduce business of licensed dealers but it causes blight in local neighborhoods and brings an unsavory criminal element into communities. Curbstoners do not pay taxes on vehicle sales or transfer titles, thus creating a loss of revenue for the Airline Improvement District. Harris County has the power to adjudicate curbstoning cases.

6. Small Business Education Workshops. Small business education workshops strengthen local businesses and assist in attracting new and retaining businesses through employee and owner education and training.

#### Performance Measurement

#### **Community Vision**

The Airline Community created the Airline Improvement District which was created by House Bill #1458, authored by State Representative Kevin Bailey and sponsored in the Senate by Mario Gallegos in the 79th Regular Session of the Texas Legislature. The bill creating the District took effect June 17, 2005.

The Harris County Community and Economic Development Department (HCEDD), in coordination with the offices of State Representative Kevin Bailey and County Commissioner El Franco Lee, worked with area business and community leaders in a planning process for the Airline community's revitalization. The group, referred to as the Airline Drive District Community Plan Vision Team, held a series of public meetings conducted by area business and community leaders that helped develop a revitalization plan and established priorities for the District.

PAGE

40

2143464201

The District is located completely within unincorporated Harris County and is solely within a portion of the 77037 zip code, The District is predominately urban with some facets of suburban and rural landscape. It is approximately 4 square miles, has approximately 16,000 residents and is north of Downtown Houston. The District is surrounded by the City of Houston but is outside its corporate limits. Like many areas in unincorporated portions of North Houston it has experienced economic decline and social change. These elements have combined to create public needs that state laws do not empower county governments to serve.

The District's mission is to promote, develop, encourage and maintain employment, commerce, transportation, housing, tourism, recreation, the arts, entertainment, economic development, safety and the public welfare of the District. It is the desire of the District to improve the overall quality of life and create an environment where people want to live, work and raise their families.

The District generates revenue through a 1% retail sales tax that brings the total offective tax rate to 8.25% and began January 1, 2006 within the boundaries of the District. The revenue generated by the sales tax remains in the community to pay for projects improving such things as public safety, transportation and drainage, along with the costs of operating the District.

#### **Key Strategies**

The Airline Improvement District will implement the following strategies to promote economic empowerment for low- to moderate-income individuals and families.

#### Airline Projects and Recommendations

The following goals and recommendations have been organized to provide a systematic approach to community development and revitalization. The projects and recommendations are arranged in a matrix by year from one (2006) to five (2010). Each project or recommendation is described, objectives and responsible actors identified, and possible resources recognized. Projects recommendations were developed in cooperation with Airline residents and community leaders utilizing a planning process that combines an understanding of the community's existing resources and innovative community development models.

#### **Economic Opportunity**

- 1. The creation of a Local Economic Development Council. The local economic development council will benefit the Airline business community by creating a more favorable business environment; enhancing communication between businesses, government, and residents; and attracting new industries and businesses.
- 2. Enforcement of HB 414 (Junkyard Legislation). Enforcement of this law will quell Airline residents concerns with the lack of aesthetic

attention junkyard owners give to their property. Retail establishments commonly locate in communities with a strong and stable housing stock and high property values. Economic prosperity can occur in harmony with the natural environment. Prospective businesses will not establish themselves in Airline if the drinking water is negatively impacted by other businesses.

- 3. Locate a Chain or Independent Grocery Store in Airline. A chain or independent grocery store in Airline will fill the voids that small convenience stores and fast food restaurants leave in the community. A chain or independent grocery store with a varied target niche to the community will provide higher wages to workers, yet provide staple and ethnic foods to consumers at lower prices.
- 4. Flea Market Business Development Organization. A flea market business development organization/association will serve as a separate, but collaborative organization with the Airline Improvement District and the Airline Economic Development Council. This organization will benefit the community by regaining and maintaining public trust in Airline residents to engage in ethical businesses practices, controlling noise and traffic along major corridors and residential streets, providing greater police protection to consumers and community members, and facilitating revitalization in Airline.
- 5. Enforcement of HB 2509 (Curbstoning Law). Curbstoning, or the illegal sale of automobiles on a street curb, right of way or in parking lots by individuals, licensed and unlicensed dealers, is a consumer protection issue. Not only does it reduce business of licensed dealers but it causes blight in local neighborhoods and brings an unsavory criminal element into communities. Curbstoners do not pay taxes on vehicle sales or transfer titles, thus creating a loss of revenue for the Airline Improvement District. Harris County has the power to adjudicate curbstoning cases.
- 6. Small Business Education Workshops. Small business education workshops strengthen local businesses and assist in attracting new and retaining businesses through employee and owner education and training.

## Strategies Being Implemented

- Strategy #1: Airline Improvement District leveraging funds from the 1 percent tax on commercial properties. Funds are being used for revitalization efforts in Airline.
- Strategy #2: Ensure that CDBG and HOME funds are used in the Airline community.
- Strategy #3: Created a partnership with the North Houston Greenspoint Chamber of Commerce, Airline business owners, residents, and other concerned individuals.

- Strategy #4: Identified a large parcel of land to develop a park. In the process of acquisitioning the land.
- Strategy #5: Partnering with the North-Houston Greenspoint Chamber of Commerce, the University of Houston Small Business Development Center, North Harris Montgomery Community College, SCORE: Counselors to America's Small Businesses, residents, other organizations, businesses, schools to assess job skills/training programs needed and currently available in the greater Houston area.

#### **Affordable Housing**

- 1. Demolish abandoned properties. Reinvestment of abandoned properties supports the existing housing stock and increases property values in communities.
- 2. Deed Restriction Enforcement. Deed restrictions protect property values, residential character, and guard against locally unwanted land uses in communities. Northline Terrace and Bellmar Civic Associations have active deed restrictions that limit lots to residential use only. The Northline Terrace and Bellmar Civic Associations must work with property owners to ensure the proper and effective enforcement of deed restrictions in communities.
- 3. Homeownership Program/Campaign. Homeownership provides economic, social and civic benefits to communities. The Harris County CEDD Down-payment Assistance Program (DAP) assists prospective homeowners with down-payment and closing cost assistance. The Airline Improvement District will partner with the HCCEDD DAP to educate families about homeownership.
- 4. Infill Housing Program. Infill housing is an alternative for providing affordable housing to many low-income residents in Airline.
- 5. Home Repair Program. A home repair and rehabilitation program that includes minor home repairs and lead-based paint screening will assist local residents, particularly seniors, the disabled population, and families with young children with repairs, painting, etc.
- 6. Nuisance Abatement (garbage, noise, weeds, rodents, insects, junk etc.). The Neighborhood Nuisance Abatement Act (NNAA) is designed to abate public nuisances in unincorporated areas of Texas counties.
- 7. Restrictions on Trucks with more than 2 Axles in neighborhoods. To restrict trucks in the Airline community with more than 2 axles in neighborhoods (ex. Northline Terrace and Bellmar):

## Strategies Being Implemented

Strategy #1: Identified properties (residential and commercial)
that need to be demolished in the Airline community. Met with the
Harris County Public Health & Environmental Services Department to
determine the process to clear abandoned properties in the area.

- Strategy #2: Investigating re-use opportunities for properties (possible pocket parks, infill housing, community center)
- Strategy #3: Developing a program to implement Infill Housing. The
  Airline Improvement District along with the civic associations
  contacted LISC for housing program development information.
  Members of the civic associations and members of the Airline
  Improvement District will develop a CDC to become a certified CHDO
  (Community Housing Development Corporation) and build affordable
  housing on vacant lots.
- Strategy #4: Selecting and purchasing vacant properties within existing neighborhoods and the entire Airline Improvement District for infill housing development.
- Strategy #5: Meeting with housing developers and realtors, banks, renters to discuss needs in community and plan programs.

#### Transportation and Infrastructure

- 1. The installation of Sidewalks. The installation of sidewalks will not only provide an alternate route of transit for residents, but it provides protection for children and other residents in the presence of vehicular traffic. The installation of sidewalks must be phased over several years to manage expenses, acquire right of way, establish plan for maintenance, etc.
- 2. The installation of Streetlights. The installation of streetlights in Airline will not only provide additional lighting and serve as a deterrent to crime. The installation of streetlights must be phased over several years to manage expenses, acquire right of way, establish plan for maintenance, etc.
- 3. The installation of Water & Sewer Service. The installation of water and sewer service is crucial for economic development, public health, public safety and overall quality of life. The installation of water and sewer service must be phased over several years to manage expenses, acquire right of way, establish plan for maintenance, etc.
- 4. Eliminating Flooding and Drainage Issues. Flooding and adequate drainage are critical issues for the Airline community. Flooding and inadequate drainage destroy private property, economic development opportunities, and infrastructure. The installation of adequate drainage must be phased over several years to manage expenses, acquire right of way, establish plan for maintenance, etc.
- 5. Bilingual signage. Hispanics/Latinos comprise 60.98% of all residents in Airline. Thus, in an effort to meet the need of all members of the Airline community, bilingual signage must be a consideration.

- 6. Restriping of major thoroughfares. The restriping of major thoroughfares is necessary for traffic safety pedestrian and vehicular.
- 7. Flashing school zone speed signs. To combat traffic violations (speeding, pedestrian right of way) and ease traffic flow (particularly along Gulf Bank Rd. with the impeding construction and the September 2005 death of a Bussey Elementary school student), and protect the safety of all children in school zones, the installation of flashing school zone speed signs and other traffic calming techniques is needed.
- 8. Flea market traffic. Work with the flea market owners, engineering firms, and the Harris County Public Infrastructure Department regarding traffic on Airline Drive (develop alternate routes in and out the main area, provide more parking, work with METRO to use the nearest Park & Ride to alleviate congestion in the community).
- 9. Cross walk signals/Widening of streets. Investigate which intersections need cross walk signals and widening of streets (traffic feasibility studies done by an engineering or transportation firm). Met with Harris County PID Engineering to discuss the plans to put cross walk signals at target intersections in the Airline Improvement District; possible traffic feasibility study conducted by Harris County PID. Met with Harris County PID Engineering and TXDOT to discuss projected and impending construction plans.
- 10. Greater bus service in the Airline community. Discuss with METRO plans to add additional routes in the target area and increase frequency of pick-ups. Discuss with METRO plans to include the Airline community its transportation plans for light rail and/or bus rapid transit (BRT)

#### Strategies Being Implemented

- Strategy #1: The Airline Improvement District must develop a phased implementation program (budget, financing, location of sidewalks, design of sidewalks, acquiring right of way)
- Strategy #2: Partner with Precinct One to acquire, install, and maintain sidewalks (particularly with the installation of stormwater drains).
- Strategy #3: The Airline Improvement District is developing a phased implementation program (budget, financing, location of streetlights, design of lights, operating costs) and applying for grants.

- Strategy #4: The Airline Improvement District is in the process of hiring a consultant to do a water and sewer feasibility study to assess installation of lines and linkage to current water and sewer lines, etc.
- Strategy #5: Partnering with Precinct One, the Harris County Flood Control District, and water districts to deal with the installation of stormwater drains.

#### **Community and Education Services**

- 24-Hour Medical Clinic. Airline does not have a 24-Hour Medical Clinic.
   Residents must leave Airline for all emergent care needs.
- 2. Provide adult education programs. Partner with the Galena Park ISD and local community college to bring classes to local churches and schools in the evenings.

#### Strategies Being Implemented

- Strategy #1: Partnering with the Harris County Health Department and Harris County Precinct One to explore possibilities of bringing a mobile health provider or a 24 Hour Health Clinic to Airline.
- Strategy #2: Identify possible locations for a health clinic (existing or leased structure), possibly a community health clinic housed in a community center.
- Strategy #3: Identify school sites and local churches where classes can be held.
- Strategy #4: Investigate/explore partnerships with Precinct One, the Harris County Public Health & Environmental Services Department (HCPHES) to provide healthcare (immunizations, checkups, etc.) in the community (decide on frequency). The Airline Improvement District and the HCPHES should partner to bring mobile immunization units to the community. The Airline Improvement District can schedule immunization services with HCPHES to ensure that services are provided at convenient times for families (including evenings and weekends). The Airline Improvement District and HCPHES can distribute the information to the civic associations, schools, churches, apartment complexes, mobile home communities, and child care centers.
- Strategy #5: Investigate funding opportunities with other organizations to develop a clinic.

### **Economic Actions**

#### Enforcement of County Salvage yard Regulations

Harris County Commissioners Court has created a committee to review how the county can administer and enforce county salvage yard regulations. The committee is made up of representatives from each Court member, the County Attorney's Office, Public Health and Environmental Services as well as industry representatives.

The Airline Improvement District supports the County's decision to enforce Chapter 397 of the Transportation code that governs auto salvage yards. The District is interested in the counties enforcement of the regulations so that both salvage yards and residents can operate and live in the same community while taking quality of life issues into account for area residents.

The Harris County Public Health and Environmental Services Department has requested the County Attorney to file suit on Ortiz Auto Parts located at 8401 Airline Drive to compel compliance with current regulations. Commissioners Court approved the order on August 22, 2006.

#### National Night out Celebration

The Bellmar and Northline Terrace Civic Clubs joined together to celebrate National Night Out. Teri Koerth, Executive Director for the Airline Improvement District presented the Deputies with a plaque in appreciation for their dedication and commitment to the District. "Police presence is a top priority of the District," said Airline Improvement District President Glenn Nitsch. "The goal of the Airline Improvement District is to improve our community where people want to live, work, and raise their families. To do that, we have been proactive in creating that environment and making sure people feel safe. Participating in the County's Contract Deputy Program was a huge step in that direction."

The Contract Deputy Program has provided Sheriff's deputies on patrol devoted strictly within the District boundaries since January 1, 2006 when the legislation authored by State Representative Kevin Bailey creating the District became effective.

Among the attendees, were approximately 65 citizens, staff from State Representative Kevin Bailey and Congressman Gene Green's offices, Glenn Nitsch, President of the Board of the Airline Improvement District, the Little York Volunteer Fire Department as well as Harris County Sheriff's Department Captain Tommy Wilson, Deputy J. Shriver, Deputy Malinowski and Reserve Deputy K. Horton. Also on hand was one of the Sheriff Department's mobile command centers.

Community Service Award The President of the Board of the Airline Improvement District received an award for community service from the North Houston - Greenspoint Chamber of Commerce during their annual Public Safety

awards luncheon on October 19, 2006. Glenn Nitsch was recognized by the Chamber for his continued dedication to the Airline area. Mr. Nitsch has been active in the community for many years and has testified in the Texas House and Senate on many occasions on topics such as noise levels, salvage yards, county rule making, creation of the Improvement District and water utility issues.

Joe Shriver, a Contract Deputy for the Airline Improvement District, also received an award from the Chamber for his outstanding performance during the past year. Deputy Shriver grew up near the Airline area and has chosen to come back and help the community with its revitalization plan. His dedication to making the Airline area a safer place is giving residents and businesses a renewed sense of hope and commitment to the Airline community.

The Airline community has already taken many positive steps to achieve thriving revitalization of the Airline community. According to the 2006 Airline Revitalization Plan, Airline has already taken positive steps to revitalizing their neighborhood.

100 Congress, Suite 300 Austin, TX 78701 Telephone: 512-305-4700 Fax: 512-305-4800 www.lockelord.com

Cynthia L. Bast Direct Telephone: 512-305-4707 Direct Fax: 512-391-4707

cbast@lockelord.com

# Locke Lord Bissell & Liddell

Attorneys & Counselors

June 27, 2011

#### VIA HAND DELIVERY

Ms. Raquel Morales
Texas Department of Housing and Community Affairs
221 West 11<sup>th</sup> Street
Austin, Texas 78701

Re:

Tidwell Lakes Ranch (Houston)

**TDHCA No. 11087** 

#### Dear Raquel:

We represent Tidwell Lakes Ranch, Ltd. (our "Client"), which is the Applicant for tax credits for Tidwell Lakes Ranch in Houston (the "Development"), bearing application number 11087. Our Client is responding to a letter dated June 15, 2011 from Randall Ackerman of Ackerman & Savage L.L.C. with respect to scoring of its Application (the "Challenge").

The Challenge is not entirely clear but alleges that the Development does not qualify for points for location in an area that is part of a Community Revitalization Plan under Section 49.9(a)(13) of the Qualified Allocation Plan (the "QAP")<sup>1</sup>. Our Client believes that any question about whether the Development is located in an area that is part of a Community Revitalization Plan has been satisfactorily resolved by additional documentation provided in the Administrative Deficiency process.

The Development is located in an unincorporated area of Harris County. Therefore, it is subject to Harris County's Consolidated Plan, which is a five-year document. According to the Harris County website:

The Consolidated Plan represents the Harris County's vision for improving the quality of life in Harris County, *particularly in low- and moderate-income areas.* (emphasis added)

The Consolidated Plan is updated by an Annual Action Plan, which is required by HUD.

The PY2011 Annual Action Plan is identifies itself as "the County's blueprint for facilitating change within the lower-income communities." (emphasis added) Concentration of low-income persons is a criterion used to determine priorities, with a

<sup>&</sup>lt;sup>1</sup> Capitalized terms used but not defined in this letter will have the meanings given them in the QAP.

Ms. Raquel Morales June 27, 2011 Page 2

concentration of low-income persons being defined as a block group in which at least 51% or more of the total population is low-income. "Low-income" is defined as earning less than 80% of the area median family income. The Annual Action Plan includes a map that identifies the areas with 51% or greater low-income population. These areas are highlighted in pink on the map enclosed. The Development is located within one of these pink areas, as shown.

In fact, in a similar challenge against another Applicant, Mr. Ackerman asserts that location in a low-income area is essential to being in a targeted area for a Community Revitalization Plan. See the challenge for Hidden Valley Estates on page 363 of the Supplemental materials for this week's Board Book, posted on TDHCA's website.

Further, the Annual Action Plan states that there is a need to alleviate overcrowding for larger households having five or more persons. The Plan affirms there is an overabundance of one and two bedroom units but a void in meeting the needs of larger households, requiring three bedrooms or more. Applicant's four bedroom houses target this shortage. Relevant pages from the Annual Action Plan are enclosed.

Recent census data, also enclosed, confirms that the Development is in a census tract with a median family income of 75% of the area median family income. The census tract qualifies as low-income and therefore is a priority under the county's Annual Action Plan update to the Consolidated Plan.

Finally, the challenge suggests a lack of evidence as to the location of the Development in a state enterprise zone. We believe any question about the location in an enterprise zone was resolved during the Administrative Deficiency process with a letter from the Harris County Community Services Department.

We trust that this response provides adequate information to show that the allegation in the Challenge is without merit and the points that have been awarded to the Application are consistent with the QAP requirements and should remain. However, if you need additional information, please feel free to contact me or our Client.

Thank you very much.

Sincerely,

Cynthia & Bash
Cynthia L. Bast

Barry Kahn CC:

# **Executive Summary**

Harris County anticipates receiving \$15,421,045 for use towards community development activities during Program Year 2011 (PY2011), which begins March 1, 2011 and ends February 28, 2012. The U.S. Department of Housing and Urban Development (HUD) determines this allocation amount based on Harris County's Service Area population, poverty, housing overcrowding and age of housing. Based on this funding formula, the total HUD Entitlement Grant funds will be comprised of \$11,683,390 in Community Development Block Grant (CDBG) Program funds, \$3,263,385 in HOME Investment Partnerships (HOME) Program funds, \$474,270 in Emergency Shelter Grants (ESG) Program funds, \$1,079,180 in 2009 prior year funds plus an estimated \$29,733 in program income for a total of \$16,500,522. Please note that the anticipated allocation for CDBG and HOME funding have been voluntarily reduced by \$29,436 and \$443,500 respectively as resolution to program findings.

In accordance with HUD's philosophy of comprehensive community development, Harris County is proposing to fund 51 projects addressing the PY2008-2012 Consolidated Plan's priority need areas of housing, homelessness, public facilities, infrastructure, public services and other needs.

Project allocations for PY2011 total \$12,968,909 in a combination of CDBG, HOME and ESG funds. The following matrix reflects Harris County's funding allocations by Consolidated Plan Need area:

Consolidated Plan Need Area	Number of Projects	Amount Allocated
Housing	7	\$4,494,000
Homelessness	12	\$716,798
Public Facilities	2	\$383,100
Infrastructure	9	\$5,801,110
Public Services	20	\$1,423,901
Other *	1	\$150,000
Total Allocations	51	\$12,698,909
Unprogrammed Funds	The state of the s	\$839,688
Administration		\$2,691,925
Total Funds		\$16,500,522

<sup>\*</sup>Project classified in the Other category include a demolition/nuisance abatement project.

Harris County believes its comprehensive and community-based approach to solving the complex socio-economic ailments within the County is the most effective way to stimulate private reinvestment in the County's most underserved areas. The PY2011 Annual Action Plan (AAP) is the County's blueprint for facilitating change within lower-income communities and ultimately improving the quality of life in Harris County.

## Introduction

The AAP is the annual update to the five-year Consolidated Plan, which sets forth Harris County's long-term community development goals and strategies. Program Year 2011 will be the fourth year of the Consolidated Plan for Harris County. The AAP process has been specifically created to assist in mapping one-year actions for community development and making good use of available federal, state, and local resources.

In addition, the AAP details the allocation of Harris County resources and entitlement grants, allocated by HUD, toward improving the quality of life for Harris County residents. Resources reported in this document will be available between March 1, 2011 and February 28, 2012.

The majority of these resources are utilized within Harris County's Service Area (Map 1), which includes unincorporated Harris County and fifteen smaller cities within the County which have signed cooperative agreements with Harris County. The cities of Baytown, Houston and Pasadena utilize their own community development resources and, therefore, are not within the Harris County service area.

Resources available through the County are almost exclusively dedicated toward improving the living conditions for low-income individuals. Low-income is defined as earning less than 80 percent of the median family income (MFI). The MFI for the Houston, Texas, Primary Metropolitan Statistical Area is \$61,100 for a family of four. Table 1 denotes MFI limits for FY2010.

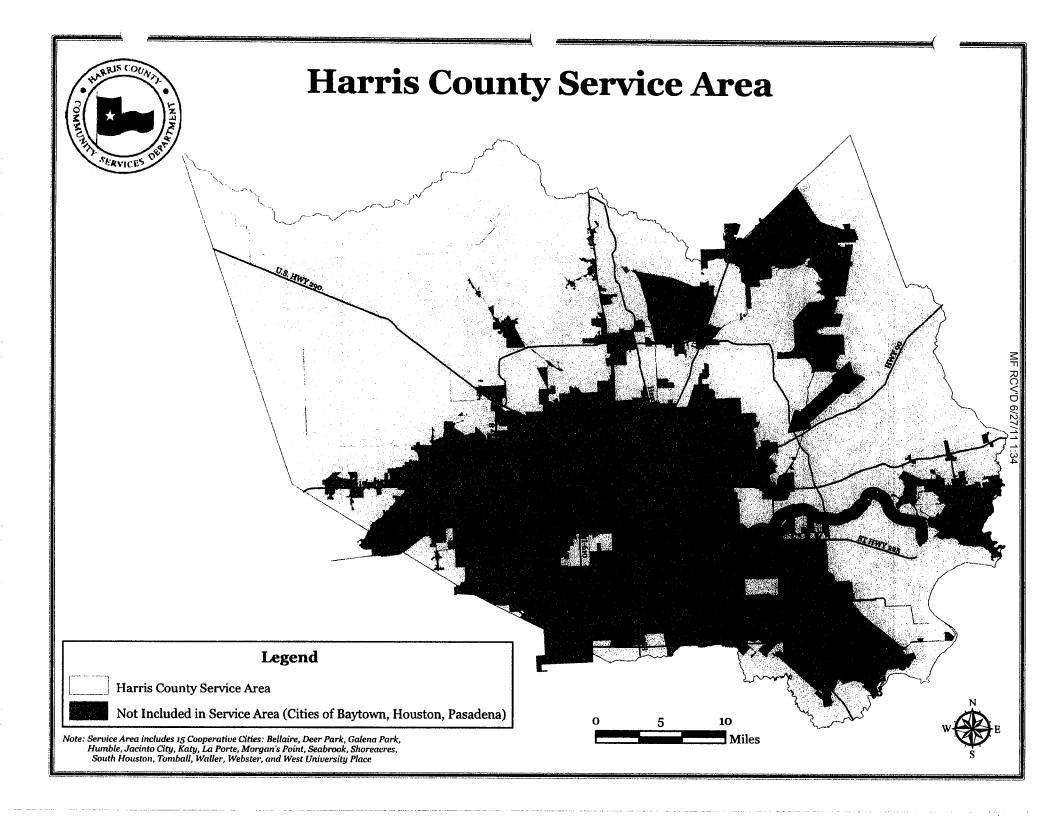
Table 1: FY 2010 Median Family Income (MFI) Limits\*

Income Levels*	% of MFI	Amount
Extremely Low Income	0-30%	\$19,550
Very-Low Income	31-50%	\$32,550
Low Income	51-80%	\$52,100

\*Based on a family of four

U.S. Department of Housing and Urban Development,

http://www.huduser.org/datasets/il/il2010/2010summary.odn



comply with affirmative marketing requirements will be found out of compliance and may be unable to receive future federal assistance until corrective action is taken. If the project sponsor fails to take corrective action in a timely manner, one or all of the following actions may result:

a. Expended funds will be due and payable upon demand

- b. The withholding of federal funds for current projects/funds for projects will be de-obligated.
- c. Compliance/affordability period extension.
- d. Exclusion from participation in future Requests for Proposal process.

The following table details the number of minority households estimated to be assisted with HCCSD's DAP in PY2011. This information is based upon data collected during the previous program year.

Ethnicity	Number	Percentage
Asian	6	4.4%
Black	57	41.6%
Hispanic	53	38.7%
White	16	11.7%
Totals	137	100%

## **Geographic Distribution**

When selecting projects to receive funding, HCCSD considers geographic location to ensure equitable distribution of resources throughout Harris County. Factors considered include concentration of low-income persons, concentration of minorities, proximity to other similar projects, proximity to amenities and consistency with community needs.

## Concentration of Low-Income Persons

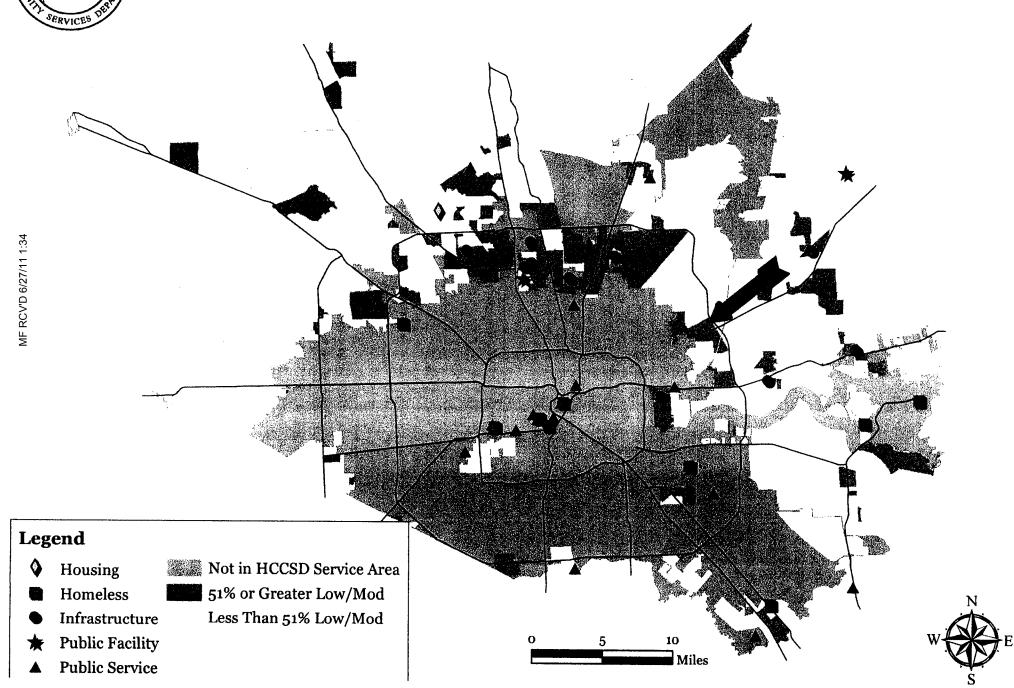
Harris County defines a concentration of low-income persons as a block group in which at least 51 percent or more of the total population is low-income according to HUD guidelines. Forty-two (42) areas within the County meet this criterion, and HUD has designated these areas as Target Areas for community development. Priority consideration is given to projects that impact these target areas, particularly those that provide local impact, such as infrastructure projects and community centers.

For PY2011, ten projects were selected to specifically meet infrastructure and public facility needs in nine (9) of the 42 target areas, including Aldine, Channelview, Crosby, Jacinto City, Greenwood Heights, Granada, McNair, Northington-Kenwood and Woodsdale.

Appendix D contains a map illustrating all proposed projects in relation to the low-income areas of the county.



# **PY 2011 Proposed Projects and Low-Income Areas**



#### Housing

Currently, interest rates have been the lowest in 30 years. This has sparked a buying frenzy; however, while the housing market is strong in Harris County, current statistics show that the developers are responding to the demands of higher income households and thus are producing a housing product that does not meet the needs of all Harris County households. Low-income households—those households earning less than 80 percent of the median family income-are faced with a housing market that is not meeting their specific housing needs.

The most pressing housing need of low-income households is the availability of affordable housing. According to the Houston Association of Realtors MLS report, as of December 2007, "the median price of single-family homes soared to \$159,000. If the price of a typical monthly home mortgage payment is one percent of the total cost of the home, the median price of a family's monthly mortgage payment would be \$1,590. This is far above what is considered affordable for low-income families (an affordable monthly housing cost is considered to be no more than 30 percent of a family's total monthly income,

#### Overview

- The most pressing housing need of low-income households is the availability of affordable housing.
- In 2000, there were 157,039 overcrowded housing units in Harris County, 13 percent of the total housing stock, a 5 percent increase from 1990.
- According to the analysis of the condition of housing in the CEDD service area, approximately 122,257 single-family housing units are in need of replacement or major rehabilitation.

see Housing Market Analysis). Other housing needs of low- and moderate-income households include housing with adequate space for large households and structurally sound and hazard free housing for all households.

## Household Types in Need

#### Low-income households

Low-income households are expected to increase over the next five-year period. By 2002, HUD projected that 41 percent of all Harris County households qualified as low-income according to 2002 Consolidated Housing Affordability Strategy (CHAS) Table 1c. This represents 419,045 low-income households. Of this number, 136,764 households will reside within the CEDD service area, a 44.1 percent increase in low-income households from 1990. If conditions remain constant, by 2005 low-income households will increase to 153,175 in the CEDD service area. If current housing trends continue, approximately 71 percent of low-income households will be in need of affordable housing.

#### Renters/Owners

Of all low-income households, renter households make up 42 percent (554,905 households) and owners comprise 58 percent. Based on these totals, both renters and owners are in need of some form of housing assistance, such as rental assistance, housing rehabilitation, and construction of affordable units. Renter and owner households in need of housing were determined based upon the estimated housing cost deficits and rehabilitation needs of those households. Households with housing needs are identified by high ("H"), medium ("M") and low ("L") need level in Table 5.1, Priority Housing Needs/Investment Plan Table.

Table 5.1 Priority Housing Needs/Investment Plan Table (Table 2A)

Table 5.1 Priority Housing Needs/Investment PRIORITY HOUSING NEEDS		Priority		Unmet Need	
(households)			·		
		0-30%	Н	32,360	
	Small Related	31-50%	M	24,910	
		51-80%	L	10,235	
		0-30%	Н	12,025	
	Large Related	31-50%	Н	6,370	
		51-80%	M	1,357	
Renter		0-30%	M	10,474	
	Elderly	31-50%	M	5,414	
		51-80%	L	3,112	
		0-30%	Н	22,955	
	All Other	31-50%	M	20,000	
		51-80%	Н	12,760	
		0-30%	Н	10,485	
	Small Related	31-50%	Н	10,705	
		51-80%	M	14,690	
		0-30%	Н	5,085	
	Large Related	31-50%	Н	5,805	
Owner		51-80%	М	5,140	
		0-30%	M	12,324	
	Elderly	31-50%	M	7,299	
		51-80%	L	5,114	
		0-30%	Н	5,325	
	All Other	31-50%	Н	3,320	
		51-80%	M	4,914	
	Elderly	0-80%	Н	7,016	
	Frail Elderly	0-80%			
	Severe Mental Illness	0-80%			
	Physical Disability		Н	14,400	
Non-Homeless	Developmental Disability	0-80%			
Special Needs	Alcohol/Drug Abuse	0-80%			
	HIV/AIDS	0-80%	Н	1,500	
	Victims of Domestic	0-80%			

\*Number of units was determined using the 2000 Consolidated Housing Affordability Strategy (CHAS)

Large Households

Large, related renter households of five or more persons, account for 13 percent of all low-income households. Based upon estimated housing cost deficits, large households earning less than 50 percent of the MFI are identified as having a high housing cost burden. In particular, large households earning less than 30 percent of the MFI are faced with cost deficits as much as \$454 in meeting the fair housing market rent of housing units with three or more bedrooms. There are an estimated 4,756 large, low-income households who are in need of some form of housing assistance. Large households are threatened with housing cost burdens due to the cost of existing housing and the lack of large, affordable rental housing units. According to O'Connor & Associates, the average monthly rent for three-bedroom units in the Greater Houston housing market area was \$1,024 in 2007. For very-low (0-30 percent MFI) and low- (31-50 percent MFI) income families of five or more persons a rent at this cost creates a housing deficit and poses a severe cost burden.

#### Small Related Households

Small, related households of two to four persons are also in need of some form of housing assistance. This household type accounts for 52 percent of all low- and moderate-income households. Small related households earning less than 30 percent of the MFI face housing affordability deficits. There are 7,084 small related households with housing needs.

#### Other Households

All other households, primarily single persons living alone, account for 36 percent of all households. Other households earning less than 50 percent of the MFI face are in need of some form of housing assistance. There are 10,721 households of this type with housing needs.

#### Elderly Households

Elderly households are estimated to account for almost 12.9 percent of the all households in the Harris County service area by 2006. Numerically, this accounts for 297,327 elderly households. Of low-income households, elderly households represent 29,511, or 13.3 percent. Elderly renter households earning less than 30 percent of the MFI and nearly all elderly owner households will be in need of housing assistance over the next five years. There are approximately 30,149 households of this type with housing needs.

**Public Housing Residents** 

There are approximately 30 subsidized multi-family, renter occupied low-income housing units available in Houston/Harris County supported through federal and state programs. These units are supported by HUD's Section 8 Project Based Housing and the Texas Department of Housing and Community Affairs Low Income Housing Tax Credits Program. In addition, to these units, the Harris County Housing Authority assists more than 12,000 individuals and families with housing vouchers for housing units, located throughout Harris County. However, we are still experiencing a major shortage of subsidized housing especially for a county of this size.

#### Persons with Disabilities

According to the 2006 American Community Survey (ACS) profile for Harris County, there were 424,659 persons age 5 and over with disabilities living in the Houston MSA. As of 2006, the percentage of disabled persons who earned incomes below the poverty level was over twice that of the percentage of the total population of Harris County with similar income levels. The median monthly earnings of men and women between 21 and 64 years of age with a severe disability, respectively is \$1,262 and \$1,000.

#### Persons with HIV/AIDS

According to the Centers for Disease Control, Texas ranks as one of ten leading with the highest number of cumulative AIDS cases as of June 2007, with 24,398 reported cases. According to the AIDS Foundation Houston, one in ninety Houstonians is HIV positive. AIDS has dropped to the second leading cause of death in Texas for men 25 to 44 years of age and has remained the third leading cause of death for Texas women 25 to 34 years of age according to the Texas Department of Health Bureau of HIV/STD. Persons with HIV/AIDS generally have a more difficult time retaining employment due to discrimination and/or illness and risks of exposure to illness. These factors, combined with the high costs of health care, result in a greater likelihood for persons with HIV/AIDS to have low incomes and a greater need for affordable housing.

Harris County CEDD will be seeking projects that provide a variety of independent and assisted-living housing environments. CEDD has placed a priority on projects that serve the elderly. Housing construction projects will have the ability to convert housing plans for those in need of enhanced accessibility (i.e. wheel chair ramp or lower countertops). Rehabilitation projects will be available to add accessibility elements to existing housing stock.

## Housing Problems and Needs

#### Cost Burden/Extreme Cost Burden

While median family income (MFI) has increased in proportion to single family housing cost, a substantial affordability gap still exists. Affordability deficits are as much as \$788 for families making less than 50 percent of the MFI. There are an estimated 24,022 renter households with housing cost deficits or extreme housing cost burdens paying 30 percent or more of their income for rent or mortgage payments.

#### Overcrowding

Overcrowding is often a problem for large households (five or more persons), when the housing market fails to provide an adequate supply of housing units with three or more bedrooms. Analysis of Harris County housing development trends, particularly multifamily development, shows that the market is pumping out an abundant supply of one-and two bedroom housing units in response to estimated and projected increase of smaller households. However, the market's response to meet the needs of smaller households has created a void in meeting the needs of large households, thus enhancing the issue of overcrowding.

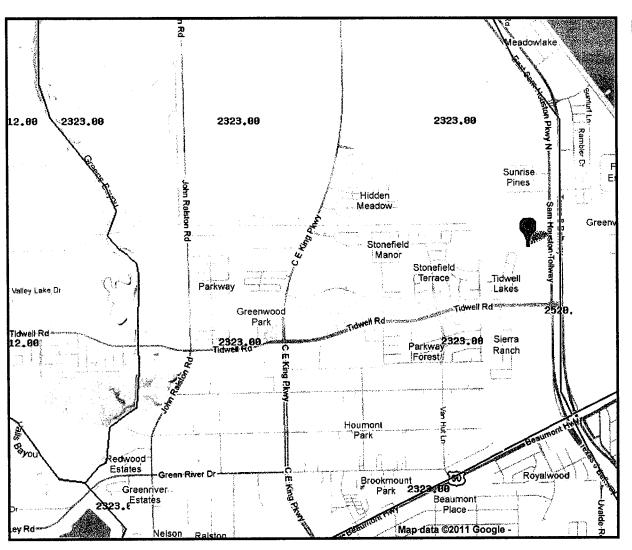
Table 5.4 Priority Housing Needs/Investment Plan Goals (Table 2A)

Priority Need	5-Yr. Goal Plan	Yr. 1 Goal Plan	Yr. 2 Goal Plan	Yr. 3 Goal Plan	Yr. 4 Goal Plan	Yr. 5 Goal Plan
Renters						
0 - 30 of MFI	90	18	18	18	18	18
31 - 50% of MFI	117	23	23	23	24	24
51 - 80% of MFI	173	35	35	35	34	34
Owners						
0 - 30 of MFI	128	25	25	26	26	26
31 - 50 of MFI	375	75	75	75	75	75
51 - 80% of MFI	512	104	102	102	102	102
Homeless*						
Individuals	1,000	200	200	200	200	200
Families						
Non-Homeless Special Needs						
Elderly	500	100	100	100	100	100
Frail Elderly						
Severe Mental Illness						
Physical Disability	100	20	20	20	20	20
Developmental Disability						
Alcohol/Drug Abuse						
HIV/AIDS	50	10	10	10	10	10
Victims of Domestic Violence						
Total	3,045	610	608	609	609	609
<b>Total Section 215</b>						
212 Renter						
215 Owner						

<sup>\*</sup> Homeless individuals and families assisted with transitional and permanent housing

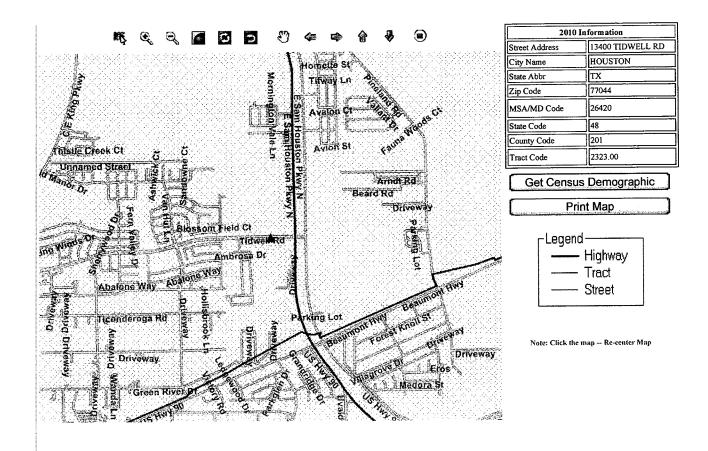


U.S. Department of Housing and Urban Development Office of Policy Development and Research



# SEARCH Map options - Clear|Reset Tract 48201232300 Search SELECT LAYERS TO BE DRAWN Current Zoom Level Show Tracts Outline (Zoom 11+) Show LIHTC Projects (Zoom 11+) **Color Qualified Tracts** CENSUS TRACT QUALIFICATIONS Tract Outline Qualified Census Tracts (2010-2011)

Version 5.0





**GET STREET MAP** 

Help on Data

Back to Geocode

Search Contact Us **Privacy Policy** 

FFIEC Main

Geocoding System

MSA Code: 26420

State Code: 48

County Code: 201

Tract Code: 2323.00


**Summary Census Demographic Information** 

Tract Income Level	Moderate	Tract Population	10105
Underserved or Distressed Tract	No	Tract Minority %	68.64
2010 HUD Estimated MSA/MD/non-MSA/MD Median Family Income	\$65,100	Minority Population	6936
2010 Est. Tract Median Family Income	\$48,858	Owner-Occupied Units	2178
2000 Tract Median Family Income	\$38,601	1- to 4-Family Units	3138
Tract Median Family Income %	75.05		1

CENSUS DATA | INCOME DATA | POPULATION DATA | HOUSING DATA

Last update: 08/04/2010 07:30 AM

Maintained by the FFIEC. For suggestions regarding this site, Contact Us.



Geocoding System

Tract Code: 2323.00 County Code: 201 MSA Code: <u>26420</u> State Code: 48

#### **Census Income Information**

Tract Income Level	Moderate	Tract Median Family Income %	75.05
2004 MSA/MD/statewide non-MSA/MD Median Family Income	\$51,431	2000 Tract Median Family Income	\$38,601
2010 HUD Estimated MSA/MD/non- MSA/MD Median Family Income	\$65,100	2010 Estimated Tract Median Family Income	\$48,858
% below Poverty Line	18.83	2000 Tract Median Household Income	\$35,804

CENSUS DATA | INCOME DATA | POPULATION DATA | HOUSING DATA

Last update: 08/04/2010 07:30 AM

Maintained by the FFIEC. For suggestions regarding this site, Contact Us.

MF RCV'D 6/27/11 1:34



100 Congress Avenue, Suite 300 Austin, Texas 78701-2748, Telephone: (512) 305-4700 Fax: (512) 305-4800 www.lockelord.com

# Request for Runner

Date: June 27, 2011	Time:	10:56 AM	Deadline	: 1:00 PM
Sender: Shirley Ford		Ext: 4	1714	
Requesting Attorney:	Cynthia L. Ba	ıst	Ext: 470	7
Delivery: 🛛	Pick up:		Round trip:	
Address:				
Ms. Raquel Morales Texas Department of 221 East 11 <sup>th</sup> Street Austin, TX 78711	Housing & Co	mmunity Affai	rs	
Phone: (512) 475-22	13			
Special Instructions:	Morales			
Client Name & Numb Matter Name & Numb			NCH TDHCA	#11087
Package Contains: Le	etter	•		
	nfirmation (ww ture Confirmat	w.corporateco	•	□ RECEIVED
Received By:	· Vega	Date	and Time:	JUN 2 7 2011  Texas Department of Housing and Community Affairs
INTERNAL USE ONLY				
Completed By:		Milea	ige:	



Gilbert M. Piette
Executive Director
and CEO

#### **Board of Directors**

John Longoria President

Eugenie A. Blaskovitz Vice President

George H. Rodriguez Secretary

Marvin Melson Treasurer

BJ Burns
Joan Cortinas
Perry Deckard
Gloria Flores
Carl Forinash
Diamantina Garcia
Nancy Hard
Adolph D. Jacobson
Lucy Martinez
Anthony Nanes
Rafael Torres
Ernestine Trujillo

# Housing and Community Services, Inc.

8610 North New Braunfels, Suite 500 San Antonio, Texas 78217-6397

Phone 210.821.4300

Fax 210.821.4303 • Toll Free 888.732.3394

Email: qilp@hcscorp.org

June 14, 2011

Robbye Meyer
Director of Multifamily Finance
Texas Department of Housing and Community Affairs
P.O. Box 13941
Austin, Texas 78711-3941

Re: Low Income Housing Tax Credit Applications:

11227 Dolphin's Landing Apartments

11115 Castle Manor Apartments

11045 Lexington Vista 11050 Palm Gardens

Clarification QAP -49.9(a)(5)Commitment of Development Funding by Units of General Local Government Clarification of economic viability

Dear Ms. Meyer:

The purpose of this letter is to request clarification and justification for the points awarded to the above noted applications under 49.9(a)(5) and to inquire how these applications are economically viable without an award of Corpus Christi HOME funds. Region 10 of the 2011 Texas Qualified Allocation Plan incorporates the City of Corpus Christi where six of the project applications are located.

First and foremost, the City of Corpus Christi has not supported the above four referenced applications with any funds. On February 22, 2011 the City Council of Corpus Christi passed a resolution supporting tax credit application 11166, The Palms at Leopard (see Exhibit 1). Further emphasizing this project as a priority for the City, on April 26, 2011 the Corpus Christi City Council awarded all of its 2011 funding for housing (HOME funds) to tax credit application 11166, The Palms at Leopard as it meets multiple housing priorities for the City (see Exhibit 2), including but not limited to, building a new project in an area targeted for redevelopment, transferring residents from an obsolete property which in turn will be torn down, and transferring the project based

section 8 subsidy to the new location. Consequently, none of the above four referenced applications have local funding nor are they a priority for the City.

Second, none of the four referenced applications have obtained consent from the applicable Unit of General Local Government as evidenced by an executed Inter-local Agreement. The City of Corpus has not executed an Inter-local Agreement and does not intend to execute one that would allow another application to circumvent the 2011 top priority established by the Corpus Christi City Council at its meeting on February 22, 2011.

In addition, please verify the financial feasibility of applications 11227, 11045 and 11050 each of which included funding from the City of Corpus Christi as part of their financial feasibility. It appears that without funding from the City of Corpus Christi these applications are not financially feasible.

We respectfully request that you deduct the 18 points for the commitment of development funding by units of general local government as the local Governing Body (City of Corpus Christi) where the four referenced projects are located has not provided 2011 general local government support. If these points are deducted from these applications then tax credit application 11166 The Palms at Leopard, which the City of Corpus Christi has designated as its highest priority, would be the top application in Region 10 and would qualify for tax credit funding.

Your earliest consideration of this matter would be greatly appreciated.

Sincerely,

Gilbert M. Piette Executive Director

Attachments: Exhibits 1 and 2

# EXHIBIT 1

# City of Corpus Christi Council Resolution

#### RESOLUTION

# DECLARING THE CITY OF CORPUS CHRISTI'S SUPPORT OF THE DEVELOPMENT OF THE PALMS AT LEOPARD STREET

WHEREAS, The Palms at Leopard Street, Ltd. Has proposed a development for affordable rental housing on a tract of land on Palm Avenue between Lipan Street and Leopard Street named The Palms at Leopard Street in the City of Corpus Christi, Texas; and,

WHEREAS, The Palms at Leopard Street, Ltd. Intends to submit an application to the Texas Department of Housing and Community Affairs (TDHCA) for 2011 Housing Tax Credits funds; and,

WHEREAS, The Palms at Leopard Street is intended to serve as a replacement site for the units at the existing Northside Manor Apartments which is in dire need of demolition and relocation of families due to substandard living conditions and deterioration of the neighborhood; and,

WHEREAS, the development of The Palms at Leopard Street will bring much needed reinvestment to a major Urban Core area of the City marked by a medium and high density residential and commercial uses;

NOW, THEREFORE, BE IT RESOLVED BY THE CITY COUNCIL OF THE CITY OF CORPUS CHRISTI, TEXAS THAT:

**Section 1.** The City of Corpus Christi supports the development of The Palms at Leopard Street as its first priority application in the Region 10-Urban area designated by the State of Texas that includes the City.

DULY adopted at a regular meeting of the City Council of the City on the day of Jebruary, 2011.

ATTEST:

CITY OF CORPUS CHRISTI

By:

Armando Chapa City Secretary Rv

Joe Adame, Mayor

## APPROVED AS TO LEGAL FORM:

FEBRUATY 17, 201

By: Carlos Valder City Att

Carlos Valdez, City Attorney

Corpus Christi, Texas	
22nd day of Jebru	ary 2011
The above Resolution wa	s passed by the following vote:
Joe Adame	-Aye
Chris N. Adler	An
Larry R. Elizondo, Sr.	Ay_
Kevin Kieschnick	- Ay
Priscilla Leal	Aix
John E. Marez	Any
Nelda Martinez	- Aye
Mark Scott	Absent
Linda Strong	Anc

# **EXHIBIT 2**

# Excerpts from Corpus Christi City Council Meeting – 4/26/2011 Award of HOME Funds to The Palms at Leopard

#### **MINUTES**

CITY OF CORPUS CHRISTI, TEXAS Regular Council Meeting April 26, 2011 - 12:00 p.m.

PRESENT

Mayor Joe Adame Mayor Pro Tem Nelda Martinez

> Council Members: Chris Adler Larry Elizondo, Sr.\*\* Kevin Kieschnick John Marez Mark Scott Linda Strong\*

City Staff: Interim City Manager Margie C. Rose City Attorney Carlos Valdez City Secretary Armando Chapa

**ABSENT** 

Priscilla Leal

\*Arrived at 12:32 p.m. \*\*Arrived at 1:38 p.m.

Mayor Adame called the meeting to order in the Council Chambers of City Hall.

The invocation was delivered by Council Member Martinez and the Pledge of Allegiance to the United States flag was led by Council Member Marez.

City Secretary Chapa called the roll and verified that the necessary quorum of the Council and the required charter officers were present to conduct the meeting.

Mayor Adame called for approval of the minutes of the Workshop meeting of April 12, 2011 and the regular Council meeting of April 19, 2011. A motion was made and passed to approve the minutes as presented.

Mayor Adame called for consideration of the consent agenda (Items 2 - 18). There were no comments from the public. Council members requested that Items 4, 5, 7, 8, 12 and 15 be pulled for individual consideration. City Secretary Chapa polled the Council for their votes as follows:

#### 2. <u>MOTION NO. 2011-096</u>

Motion approving a supply agreement with Ferguson Enterprises, Corpus Christi, Texas for approximately 3,755 non-shear flexible couplings ranging in size from 3" to 10", in accordance with Bid Invitation No. BI-0030-11, based on low bid, for an estimated annual expenditure of \$76,069.52 of which \$19,017.38 is budgeted for FY10-11. The term of the contract is for twelve months with options to extend for up to two additional twelve-month periods, subject to the approval of the contractor and the City Manager, or designee. These items are purchased into the Warehouse Inventory and charged out to the Wastewater Department.

The foregoing motion was passed and approved with the following vote: Adame, Adler, Kieschnick, Marez, Martinez, and Scott, voting "Aye"; Elizondo, Leal, and Strong were absent.

Minutes - Regular Council Meeting April 26, 2011 - Page 11

owners were not informed by the City that there were problems with the property at 1414 Leopard and so the property owners concentrated their efforts to demolish the property at 1420 Leopard.

The following topics pertaining to this item were discussed: the date of the last inspection; the anticipated costs to restructure the property; whether the owner has received bids that include a structural analysis; the proposed use for the property; when the property owner would begin improvements to the property if an appeal is granted; concern with the deterioration of the property; and notification to the property owner for 1414 Leopard.

Mayor Adame called for comments from the audience. Abel Alonzo, 1701 Thames, stated that it is not easy to demolish someone's property however based on the presentation by staff the City has no choice but to deny the appeal.

Mr. Kieschnick made a motion to deny the appeal. The motion was seconded by Ms. Martinez. City Secretary Chapa polled the Council for their votes as follows:

#### 23. <u>MOTION NO. 2011-104</u>

Motion to deny an appeal by Mr. Manuel N. Cantu, Jr., of the Building Standards Board's decision to require demolition of a structure(s) located at Lot 4, Block 1, West End, commonly known as 1414 Leopard Street.

The foregoing motion was passed and approved with the following vote: Adame, Adler, Elizondo, Kieschnick, Marez, Martinez, Scott, and Strong, voting "Aye"; Leal was absent.

Mayor Adame opened discussion on Item 25 regarding the Downtown Street (Chaparral) project. Director of Engineering Services Pete Anaya introduced the presentation team including Raymond Gignac with Gignac & Associates and Carl Crull with HDR Engineering. Mr. Anaya explained that this is item is for the design of the project and allows the City to go out for bids on Chaparral Street. Mr. Anaya reported that the project would be bid two ways including a complete closure and a partial closure. Mr. Anaya also stated that the City is going to resubmit the U.S. Department Economic Development Administration (EDA) grant in the amount of \$3.7 million. Mr. Gignac referred to a powerpoint presentation including the proposed design for the crosswalks, intersections parking and travel lanes; sidewalk paving; an aerial view; a realistic view of intersection; example of catenary lighting; and the proposed schedule.

The following topics pertaining to this item were discussed: the EDA grant funding; status of the kiosks at the Bayfront Park; start of construction date; and landscaping.

Council Member Martinez requested a future agenda item on the kiosks at the Bayfront Park. There were no comments from the audience. City Secretary Chapa polled the Council for their votes as follows:

#### 25. <u>MOTION NO. 2011-103</u>

Motion authorizing the City Manager or designee to execute Amendment No. 2 to the Contract for Professional Services with Gignac Architects of Corpus Christi, Texas, in the amount of \$407,503, for a total re-stated fee of \$757,883 for the Downtown Street (Chaparral) project. (BOND ISSUE 2008)

The foregoing motion was passed and approved with the following vote: Adame, Adler, Elizondo, Kieschnick, Marez, Martinez, Scott, and Strong, voting "Aye"; Leal was absent.

Mayor Adame opened discussion on Item 24 regarding the adoption of the FY2011-2012 Consolidated Annual Action Plan. Director of Neighborhood Services Eddie Ortega reported that the City has received the further estimates from the U.S. Department of Housing and Urban Development with a reduction of 16 ½ % and highlighted the following changes: an additional reduction for CDBG- Program Administration in the amount of \$30,315 for a total funding level of \$401,309; a reduction of CDBG-Code Enforcement Program in the amount of \$25,000; a reduction of \$25,000 for the CDBG- Comprehensive Planning Assistance Program; funding of \$100,000 for the CDBG-Ethel Eyerly Senior Center by eliminating funding from the CDBG-Neighborhood Initiative Program & Model Block Revitalization Program in the amount of \$100,000 (working on the assumption that have available funding from previous years to support this year); reduction of \$25,000 for CDBG-Rehabilitation Services; funding for CDBG-Amistad Community Health Center in the amount of \$31,024; reduction from CDBG-Coastal Bend Alcohol & Drug Rehabilitation Center d/b/a Charlie's Place in the amount of \$31,024; and a reduction of \$5,766 to all of the agencies recommended for funding with the exception of CDBG-Boys and Girls Club which was reduced in the amount of \$5,756.

Mr. Ortega announced that the Emergency Shelter Grant (ESG) program received an additional \$56,424 and each ESG program received an additional \$5,936 with the exception of the ESG-Administrative Costs which received an additional \$2,811. Mr. Ortega announced that the HOME program received an additional \$4,174 and highlighted the following changes: HOME Administration/Technical Assistance receiving an additional \$7,745 for a total of \$156,662; HOME-Major Rehabilitation program receiving a total of \$764,965; HOME-Nueces County Community Action Agency receiving a total of \$300,000; and The Palms at Leopard will be recommended for funding in the amount of \$865,000. Mr. Ortega reported that after the last meeting, staff recommended funding Dolphin's Landing and The Palms at Leopard equally, however, after checking with the Texas Department of Housing and Community Affairs, it was determined that the City essentially needs to support one project so that the project can receive the 16 points for tax credits.

Mayor Adame called for comments from the audience. Abel Alonzo, 1701 Thames, stated that MHMR is extremely grateful for the funding that was provided. Eric Martinez, Association Coordinator for the World Changers Projects, thanked Mr. Ortega and Neighborhood Services employees Diana Garza and Tony Recio for their support of the World Changers Project and the CDBG-Neighborhood Initiative Program & Model Block Revitalization Project. Mr. Martinez asked the Council to continue to support the use of anticipated funds available for the Model Block Program. Therese Perez, Corpus Christi Hope House, expressed gratitude for the funding provided for the shelter. Michael Wynn, Atlantic Housing, spoke on behalf of Dolphin's Landing and thanked the Council for listening to concerns during the April 12th meeting. Council Member Martinez reiterated that staff was not supporting funding for Dolphin's Landing. Jaime Nodarse, Amistad Community Health Center, thanked the Council for their reconsideration for funding CDBG-Amistad Community Health Center. Mark Lechner, Lexington Vista and Palm Gardens, stated that it was hard to argue with staff's recommendation for their support to one HOME project to receive tax credits. Mr. Lechner provided information on both proposed projects and requested that Council consider a mechanism to transfer HOME funds to the project that gets awarded by TDHCA. Jose Mascorro, Housing and Community Services, spoke regarding The Palms at Leopard Project and thanked staff for their hard work on this project and the importance of the City supporting the project 100% to ensure tax funding does come to the City of Corpus Christi.

Mr. Scott made a motion to amend the Consolidated Annual Action Plan to include changes as recommended by staff in today's handout. The motion was seconded by Mr. Elizondo.

The foregoing motion was passed and approved with the following vote: Adame, Adler, Elizondo, Kieschnick, Marez, Martinez, Scott, and Strong, voting "Aye"; Leal was absent.

City Secretary Chapa polled the Council for their votes as follows:

#### 24. RESOLUTION NO. 029047

Resolution adopting the Fiscal Year 2011-12 Consolidated Annual Action Plan ("CAAP") which includes the Community Development Block Grant (CDBG), Emergency Shelter Grant (ESG), and Home Programs (HOME); authorizing the City Manager or designee to submit the Fiscal Year 2011-12 CAAP to the U. S. Department of Housing and Urban Development ("HUD"); and authorizing the City Manager or designee to execute all necessary documents to make changes in the Fiscal Year 2011-12 CAAP if required by HUD.

The foregoing resolution was passed and approved as amended with the following vote: Adame, Adler, Elizondo, Kieschnick, Marez, Martinez, Scott, and Strong, voting "Aye"; Leal was absent.

\*\*\*\*\*

Mayor Adame returned to discussion on Item 8 regarding the acceptance of an anonymous donation for the decorative lighting of the Harbor Bridge project. City Secretary Chapa polled the Council for their votes as follows:

#### 8.a. RESOLUTION NO. 029036

Resolution authorizing the City Manager or designee to accept an anonymous donation in the amount of \$300,000 for support of the decorative lighting of the Harbor Bridge project.

The foregoing resolution was passed and approved with the following vote: Adame, Adler, Elizondo, Marez, Martinez, Scott, and Strong, voting "Aye"; Kieschnick voting "No"; Leal was absent.

#### 8.b. ORDINANCE NO. 029037

Ordinance appropriating \$300,000 from an anonymous donation into the No. 1020 General Fund for support of the decorative lighting of the Harbor Bridge project; changing the FY 2010-2011 Operating Budget adopted by Ordinance No. 028683 to increase revenues and appropriations by \$300,000 each.

An emergency was declared, and the foregoing ordinance was passed and approved with the following vote: Adame, Adler, Elizondo, Marez, Martinez, Scott, and Strong, voting "Aye"; Kieschnick voting "No"; Leal was absent.

Mayor Adame opened discussion on Item 12 regarding the Memorial Coliseum Demolition Project. Director of Engineering Services Pete Anaya provided a project budget showing the construction liquidated damages in the amount of \$70,000 and the \$28,000 for Amendment No. 1 to the contract with R.H. Shackelford, Inc. In response to Council Member Scott, the net savings on the project is approximately \$42,000. City Secretary Chapa polled the Council for their votes as follows:



250 W. Colorado Blvd., Suite 210 Arcadia, CA 91007 Telephone, 626 294-9230 Facsimile, 626 294-9270 www.highlandcompanies.com

June 23, 2011

Ms. Robbye Meyer Director of Multifamily Programs Texas Department of Housing and Community Affairs 221 East 11<sup>th</sup> Street Austin, Texas 78701

Subject: Castle Manor Apartments (TDCHA #11115)

Response to Challenge dated June 14, 2011

Dear Ms. Meyer:

This letter is in response to the challenge presented by Mr. Gilbert M. Piette regarding the Commitment of Development Funding by Government Instrumentality for Castle Manor Apartments (TDHCA #11115). Mr. Piette stated that points under QAP Section 49.9(a)(5) should not be awarded to this application because he does not believe the City of Corpus Christi will execute an inter-local agreement with the Capital Area Housing Finance Corporation (CAHFC) that would enable the subject to receive local government funding by the commitment notice date anticipated to occur in Mid-August 2011.

Per QAP Section 49.9(a)(5)(viii), an applicant may provide either (a) a copy of the commitment of funds, (b) a copy of the application to the funding entity, or (c) or a letter from the funding entity indicating that the award of funds with respect to the funding cycle for which the Applicant intends to apply for will be made by August 1, 2011. Please be advised that the subject's application included a letter from CAHFC that stated that a loan funding decision will be made by August 1, 2011, which properly satisfied item (c) described above. Therefore, the application for Castle Manor Apartments met the submission requirements under QAP Section 49.9(a)(5)(viii) of the QAP.

In summary, we believe that based on the application submission requirements of the QAP, it is currently premature to determine the final merit of points to be awarded under QAP Section 49.9(a)(5).

Please feel free to contact me if you have any questions with regard to this matter.

Sincerely,

Paul Patierno Vice President

Encl.

cc: Raquel Morales (TDHCA)



Gilbert M. Piette Executive Director and CEO

#### **Board of Directors**

John Longoria President

Eugenie A. Blaskovitz Vice President

George H. Rodriguez Secretary

Marvin Melson Treasurer

BJ Burns
Joan Cortinas
Perry Deckard
Gloria Flores
Carl Forinash
Diamantina Garcia
Nancy Hard
Adolph D. Jacobson
Lucy Martinez
Anthony Nanes
Rafael Torres
Ernestine Trujillo

## Housing and Community Services, Inc.

8610 North New Braunfels, Suite 500 San Antonio, Texas 78217-6397

Phone 210.821.4300

Fax 210.821.4303 • Toll Free 888.732.3394

Email: qilp@hcscorp.org

June 14, 2011

Robbye Meyer
Director of Multifamily Finance
Texas Department of Housing and Community Affairs
P.O. Box 13941
Austin, Texas 78711-3941

Re: Low Income Housing Tax Credit Applications:

11227 Dolphin's Landing Apartments 11115 Castle Manor Apartments

11045 Lexington Vista 11050 Palm Gardens

Clarification QAP -49.9(a)(5)Commitment of Development Funding by Units of General Local Government Clarification of economic viability

Dear Ms. Meyer:

The purpose of this letter is to request clarification and justification for the points awarded to the above noted applications under 49.9(a)(5) and to inquire how these applications are economically viable without an award of Corpus Christi HOME funds. Region 10 of the 2011 Texas Qualified Allocation Plan incorporates the City of Corpus Christi where six of the project applications are located.

First and foremost, the City of Corpus Christi has not supported the above four referenced applications with any funds. On February 22, 2011 the City Council of Corpus Christi passed a resolution supporting tax credit application 11166, The Palms at Leopard (see Exhibit 1). Further emphasizing this project as a priority for the City, on April 26, 2011 the Corpus Christi City Council awarded all of its 2011 funding for housing (HOME funds) to tax credit application 11166, The Palms at Leopard as it meets multiple housing priorities for the City (see Exhibit 2), including but not limited to, building a new project in an area targeted for redevelopment, transferring residents from an obsolete property which in turn will be torn down, and transferring the project based

section 8 subsidy to the new location. Consequently, none of the above four referenced applications have local funding nor are they a priority for the City.

Second, none of the four referenced applications have obtained consent from the applicable Unit of General Local Government as evidenced by an executed Inter-local Agreement. The City of Corpus has not executed an Inter-local Agreement and does not intend to execute one that would allow another application to circumvent the 2011 top priority established by the Corpus Christi City Council at its meeting on February 22, 2011.

In addition, please verify the financial feasibility of applications 11227, 11045 and 11050 each of which included funding from the City of Corpus Christi as part of their financial feasibility. It appears that without funding from the City of Corpus Christi these applications are not financially feasible.

We respectfully request that you deduct the 18 points for the commitment of development funding by units of general local government as the local Governing Body (City of Corpus Christi) where the four referenced projects are located has not provided 2011 general local government support. If these points are deducted from these applications then tax credit application 11166 The Palms at Leopard, which the City of Corpus Christi has designated as its highest priority, would be the top application in Region 10 and would qualify for tax credit funding.

Your earliest consideration of this matter would be greatly appreciated.

Sincerely,

Gilbert M. Piette Executive Director

Attachments: Exhibits 1 and 2

## EXHIBIT 1

## City of Corpus Christi Council Resolution

#### RESOLUTION

## DECLARING THE CITY OF CORPUS CHRISTI'S SUPPORT OF THE DEVELOPMENT OF THE PALMS AT LEOPARD STREET

WHEREAS, The Palms at Leopard Street, Ltd. Has proposed a development for affordable rental housing on a tract of land on Palm Avenue between Lipan Street and Leopard Street named The Palms at Leopard Street in the City of Corpus Christi, Texas; and,

WHEREAS, The Palms at Leopard Street, Ltd. Intends to submit an application to the Texas Department of Housing and Community Affairs (TDHCA) for 2011 Housing Tax Credits funds; and,

WHEREAS, The Palms at Leopard Street is intended to serve as a replacement site for the units at the existing Northside Manor Apartments which is in dire need of demolition and relocation of families due to substandard living conditions and deterioration of the neighborhood; and,

WHEREAS, the development of The Palms at Leopard Street will bring much needed reinvestment to a major Urban Core area of the City marked by a medium and high density residential and commercial uses;

NOW, THEREFORE, BE IT RESOLVED BY THE CITY COUNCIL OF THE CITY OF CORPUS CHRISTI, TEXAS THAT:

**Section 1.** The City of Corpus Christi supports the development of The Palms at Leopard Street as its first priority application in the Region 10-Urban area designated by the State of Texas that includes the City.

	<i>ስ ሳላ</i>	9
DULY adopted at a regular meeting of the	the City Council of the City on the	_
day of Jebruary, 2011.		_
day of <u>Seromany</u> , 2011.		

ATTEST:

CITY OF CORPUS CHRISTI

By:

Armando Chapa

City Secretary

By:

Joe Adame, Mayor

### APPROVED AS TO LEGAL FORM:

FEBRUARY 17, 201

Ву:

Carlos Valdez, City Attorney

Corpus Christi, Texas	
22nd day of Jebru	ng, 2011
The above Resolution was	passed by the following vote:
Joe Adame	_Aye
Chris N. Adler	An
Larry R. Elizondo, Sr.	_ Aix
Kevin Kieschnick	-Ax
Priscilla Leal	Avy
John E. Marez	Ay
Nelda Martinez	Aye_
Mark Scott	Absent
Linda Chrona	Anc

## **EXHIBIT 2**

# Excerpts from Corpus Christi City Council Meeting – 4/26/2011 Award of HOME Funds to The Palms at Leopard

#### MINUTES

CITY OF CORPUS CHRISTI, TEXAS Regular Council Meeting April 26, 2011 - 12:00 p.m.

PRESENT

Mayor Joe Adame Mayor Pro Tem Nelda Martinez

> Council Members: Chris Adler Larry Elizondo, Sr.\*\* Kevin Kieschnick John Marez Mark Scott Linda Strong\*

City Staff: Interim City Manager Margie C. Rose City Attorney Carlos Valdez City Secretary Armando Chapa

**ABSENT** 

Priscilla Leal

\*Arrived at 12:32 p.m.

\*\*Arrived at 1:38 p.m.

Mayor Adame called the meeting to order in the Council Chambers of City Hall.

The invocation was delivered by Council Member Martinez and the Pledge of Allegiance to the United States flag was led by Council Member Marez.

City Secretary Chapa called the roll and verified that the necessary quorum of the Council and the required charter officers were present to conduct the meeting.

Mayor Adame called for approval of the minutes of the Workshop meeting of April 12, 2011 and the regular Council meeting of April 19, 2011. A motion was made and passed to approve the minutes as presented.

Mayor Adame called for consideration of the consent agenda (Items 2 - 18). There were no comments from the public. Council members requested that Items 4, 5, 7, 8, 12 and 15 be pulled for individual consideration. City Secretary Chapa polled the Council for their votes as follows:

#### 2. MOTION NO. 2011-096

Motion approving a supply agreement with Ferguson Enterprises, Corpus Christi, Texas for approximately 3,755 non-shear flexible couplings ranging in size from 3" to 10", in accordance with Bid Invitation No. BI-0030-11, based on low bid, for an estimated annual expenditure of \$76,069.52 of which \$19,017.38 is budgeted for FY10-11. The term of the contract is for twelve months with options to extend for up to two additional twelve-month periods, subject to the approval of the contractor and the City Manager, or designee. These items are purchased into the Warehouse Inventory and charged out to the Wastewater Department.

The foregoing motion was passed and approved with the following vote: Adame, Adler, Kieschnick, Marez, Martinez, and Scott, voting "Aye"; Elizondo, Leal, and Strong were absent.

owners were not informed by the City that there were problems with the property at 1414 Leopard and so the property owners concentrated their efforts to demolish the property at 1420 Leopard.

The following topics pertaining to this item were discussed: the date of the last inspection; the anticipated costs to restructure the property; whether the owner has received bids that include a structural analysis; the proposed use for the property; when the property owner would begin improvements to the property if an appeal is granted; concern with the deterioration of the property; and notification to the property owner for 1414 Leopard.

Mayor Adame called for comments from the audience. Abel Alonzo, 1701 Thames, stated that it is not easy to demolish someone's property however based on the presentation by staff the City has no choice but to deny the appeal.

Mr. Kieschnick made a motion to deny the appeal. The motion was seconded by Ms. Martinez. City Secretary Chapa polled the Council for their votes as follows:

#### 23. MOTION NO. 2011-104

Motion to deny an appeal by Mr. Manuel N. Cantu, Jr., of the Building Standards Board's decision to require demolition of a structure(s) located at Lot 4, Block 1, West End, commonly known as 1414 Leopard Street.

The foregoing motion was passed and approved with the following vote: Adame, Adler, Elizondo, Kieschnick, Marez, Martinez, Scott, and Strong, voting "Aye"; Leal was absent.

Mayor Adame opened discussion on Item 25 regarding the Downtown Street (Chaparral) project. Director of Engineering Services Pete Anaya introduced the presentation team including Raymond Gignac with Gignac & Associates and Carl Crull with HDR Engineering. Mr. Anaya explained that this is item is for the design of the project and allows the City to go out for bids on Chaparral Street. Mr. Anaya reported that the project would be bid two ways including a complete closure and a partial closure. Mr. Anaya also stated that the City is going to resubmit the U.S. Department Economic Development Administration (EDA) grant in the amount of \$3.7 million. Mr. Gignac referred to a powerpoint presentation including the proposed design for the crosswalks, intersections parking and travel lanes; sidewalk paving; an aerial view; a realistic view of intersection; example of catenary lighting; and the proposed schedule.

The following topics pertaining to this item were discussed: the EDA grant funding; status of the kiosks at the Bayfront Park; start of construction date; and landscaping.

Council Member Martinez requested a future agenda item on the kiosks at the Bayfront Park. There were no comments from the audience. City Secretary Chapa polled the Council for their votes as follows:

#### 25. <u>MOTION NO. 2011-103</u>

Motion authorizing the City Manager or designee to execute Amendment No. 2 to the Contract for Professional Services with Gignac Architects of Corpus Christi, Texas, in the amount of \$407,503, for a total re-stated fee of \$757,883 for the Downtown Street (Chaparral) project. (BOND ISSUE 2008)

The foregoing motion was passed and approved with the following vote: Adame, Adler, Elizondo, Kieschnick, Marez, Martinez, Scott, and Strong, voting "Aye"; Leal was absent.

Mayor Adame opened discussion on Item 24 regarding the adoption of the FY2011-2012 Consolidated Annual Action Plan. Director of Neighborhood Services Eddie Ortega reported that the City has received the further estimates from the U.S. Department of Housing and Urban Development with a reduction of 16 ½ % and highlighted the following changes: an additional reduction for CDBG- Program Administration in the amount of \$30,315 for a total funding level of \$401,309; a reduction of CDBG-Code Enforcement Program in the amount of \$25,000; a reduction of \$25,000 for the CDBG- Comprehensive Planning Assistance Program; funding of \$100,000 for the CDBG-Ethel Eyerly Senior Center by eliminating funding from the CDBG-Neighborhood Initiative Program & Model Block Revitalization Program in the amount of \$100,000 (working on the assumption that have available funding from previous years to support this year); reduction of \$25,000 for CDBG-Rehabilitation Services; funding for CDBG-Amistad Community Health Center in the amount of \$31,024; reduction from CDBG-Coastal Bend Alcohol & Drug Rehabilitation Center d/b/a Charlie's Place in the amount of \$31,024; and a reduction of \$5,766 to all of the agencies recommended for funding with the exception of CDBG-Boys and Girls Club which was reduced in the amount of \$5,756.

Mr. Ortega announced that the Emergency Shelter Grant (ESG) program received an additional \$56,424 and each ESG program received an additional \$5,936 with the exception of the ESG-Administrative Costs which received an additional \$2,811. Mr. Ortega announced that the HOME program received an additional \$4,174 and highlighted the following changes: HOME Administration/Technical Assistance receiving an additional \$7,745 for a total of \$156,662; HOME-Major Rehabilitation program receiving a total of \$764,965; HOME-Nueces County Community Action Agency receiving a total of \$300,000; and The Palms at Leopard will be recommended for funding in the amount of \$865,000. Mr. Ortega reported that after the last meeting, staff recommended funding Dolphin's Landing and The Palms at Leopard equally, however, after checking with the Texas Department of Housing and Community Affairs, it was determined that the City essentially needs to support one project so that the project can receive the 16 points for tax credits.

Mayor Adame called for comments from the audience. Abel Alonzo, 1701 Thames, stated that MHMR is extremely grateful for the funding that was provided. Eric Martinez, Association Coordinator for the World Changers Projects, thanked Mr. Ortega and Neighborhood Services employees Diana Garza and Tony Recio for their support of the World Changers Project and the CDBG-Neighborhood Initiative Program & Model Block Revitalization Project. Mr. Martinez asked the Council to continue to support the use of anticipated funds available for the Model Block Program. Therese Perez, Corpus Christi Hope House, expressed gratitude for the funding provided for the shelter. Michael Wynn, Atlantic Housing, spoke on behalf of Dolphin's Landing and thanked the Council for listening to concerns during the April 12th meeting. Council Member Martinez reiterated that staff was not supporting funding for Dolphin's Landing. Jaime Nodarse, Amistad Community Health Center, thanked the Council for their reconsideration for funding CDBG-Amistad Community Health Center. Mark Lechner, Lexington Vista and Palm Gardens, stated that it was hard to argue with staff's recommendation for their support to one HOME project to receive tax credits. Mr. Lechner provided information on both proposed projects and requested that Council consider a mechanism to transfer HOME funds to the project that gets awarded by TDHCA. Jose Mascorro, Housing and Community Services, spoke regarding The Palms at Leopard Project and thanked staff for their hard work on this project and the importance of the City supporting the project 100% to ensure tax funding does come to the City of Corpus Christi.

Mr. Scott made a motion to amend the Consolidated Annual Action Plan to include changes as recommended by staff in today's handout. The motion was seconded by Mr. Elizondo.

The foregoing motion was passed and approved with the following vote: Adame, Adler, Elizondo, Kieschnick, Marez, Martinez, Scott, and Strong, voting "Aye"; Leal was absent.

City Secretary Chapa polled the Council for their votes as follows:

#### 24. RESOLUTION NO. 029047

Resolution adopting the Fiscal Year 2011-12 Consolidated Annual Action Plan ("CAAP") which includes the Community Development Block Grant (CDBG), Emergency Shelter Grant (ESG), and Home Programs (HOME); authorizing the City Manager or designee to submit the Fiscal Year 2011-12 CAAP to the U. S. Department of Housing and Urban Development ("HUD"); and authorizing the City Manager or designee to execute all necessary documents to make changes in the Fiscal Year 2011-12 CAAP if required by HUD.

The foregoing resolution was passed and approved as amended with the following vote: Adame, Adler, Elizondo, Kieschnick, Marez, Martinez, Scott, and Strong, voting "Aye"; Leal was absent.

\*\*\*\*\*

Mayor Adame returned to discussion on Item 8 regarding the acceptance of an anonymous donation for the decorative lighting of the Harbor Bridge project. City Secretary Chapa polled the Council for their votes as follows:

#### 8.a. RESOLUTION NO. 029036

Resolution authorizing the City Manager or designee to accept an anonymous donation in the amount of \$300,000 for support of the decorative lighting of the Harbor Bridge project.

The foregoing resolution was passed and approved with the following vote: Adame, Adler, Elizondo, Marez, Martinez, Scott, and Strong, voting "Aye"; Kieschnick voting "No"; Leal was absent.

#### 8.b. ORDINANCE NO. 029037

Ordinance appropriating \$300,000 from an anonymous donation into the No. 1020 General Fund for support of the decorative lighting of the Harbor Bridge project; changing the FY 2010-2011 Operating Budget adopted by Ordinance No. 028683 to increase revenues and appropriations by \$300,000 each.

An emergency was declared, and the foregoing ordinance was passed and approved with the following vote: Adame, Adler, Elizondo, Marez, Martinez, Scott, and Strong, voting "Aye"; Kieschnick voting "No"; Leal was absent.

Mayor Adame opened discussion on Item 12 regarding the Memorial Coliseum Demolition Project. Director of Engineering Services Pete Anaya provided a project budget showing the construction liquidated damages in the amount of \$70,000 and the \$28,000 for Amendment No. 1 to the contract with R.H. Shackelford, Inc. In response to Council Member Scott, the net savings on the project is approximately \$42,000. City Secretary Chapa polled the Council for their votes as follows:



May 16, 2011

Robbye Meyer
Director of Multifamily Finance
Texas Dept.of Housing & Community Affairs
P.O. Box 13941
Austin, Texas 78711-3941

Re: Low Income Housing Tax Credit Application #11124 People's El Shaddai

Dear Ms Meyer:

The purpose of this letter is to request clarification and justification for points awarded to LIHTC application #11124 People's El Shaddai under the 2011 Qualified Allocation Plan 50.9(i) Selection (5) Local Political Subdivision Funding.

After the application for People's El Shaddai was reviewed by the Dallas City Council on February 23, 2011, the Council voted not to support the project (see attached). The project is not in keeping with the priorities for the City of Dallas. As we understand the nature of the language in the QAP under 50.9(i) Selection (5)(A)(ix), the Governing Body of the Local Political Subdivision should be the City of Dallas, where the project is located. This particular applicant provided a letter of commitment from an Austin based Housing Corporation, Capital Area Housing Finance Corporation. We do not believe that an Austin company should be able to approve projects for Dallas.

Additionally, this particular corporation's by-laws state that their assistance is conditioned on the "consent of the applicable Local Political Subdivision as evidenced by an executed Interlocal Agreement" (see attached). The City of Dallas has not executed an Interlocal Agreement nor do we intend to execute such an agreement.

The City of Dallas would ask TDHCA to deduct the 18 points for Local Political Subdivision Funding given that the Governing Body where the project is located does not support the project.

Sincere

A.Q. Garzalez, Assistant City Manager

City Manager's Office

C: Kent Conine, TDHCA Board Chairman Michael Gerber, Executive Director



STATE OF TEXAS §
COUNTY OF DALLAS §

I, **DEBORAH WATKINS**, City Secretary of the City of Dallas, Texas, do hereby certify that the attached is a complete true and correct copy of:

#### **FILE NO. 11-0606**

filed in my office as official records of the City of Dallas, and that I have custody and control of said records.

WITNESS MY HAND AND THE SEAL OF THE CITY OF DALLAS, TEXAS, this the 28<sup>th</sup> day of February, 2011.

DEBORAH WATKINS
CITY OF DALLAS TEX

CITY OF DALLAS, TEXAS

PREPARED BY G. S. Ruelas

WHEREAS, on February 10, 2010, the City Council approved a modification to the policy for the acceptance of applications seeking City of Dallas support for low income housing tax credit financing, when the State of Texas does not require direct City of Dallas approval by Resolution No. 10-0498; and

WHEREAS, the Applicant, Owen Metz, submitted an application to the City of Dallas on behalf of Dallas Leased Housing Associates II, Limited Partnership, for support of their application to TDHCA for the 2011 Low Income Housing Tax Credit Program; and

WHEREAS, on February 7, 2011 and February 22, 2011, the Peoples El Shaddai Low Income Housing Tax Credit multifamily project was briefed to the Housing Committee; and

WHEREAS, as a condition for being considered for the award of the 9% tax credit, the Applicant has committed to 100 units or 100% of the units to tenants with household incomes capped at 60% or below the AMFI with rents affordable to tenants whose household incomes are 60% or below the AMFI; and

WHEREAS, as with the City of Dallas' funding and endorsement of the TDHCA LIHTC application for Peoples El Shaddai, the owner of the project will provide social services with the project approved by the Housing/Community Services Department, if the owner is utilizing City funding in the financing of the low income housing tax credit project; and

WHEREAS, the City of Dallas desires to provide approval of the TDHCA LIHTC application for the Peoples El Shaddai project located at 2836 East Overton Road; NOW, THEREFORE

#### BE IT RESOLVED BY THE CITY COUNCIL OF THE CITY OF DALLAS:

**SECTION 1.** That the City of Dallas supports the Texas Department of Housing and Community Affair's (TDHCA) 9% low-income housing tax credit allocation for Peoples El Shaddai project located at 2836 East Overton Road for the acquisition and rehabilitation of the 100-unit multifamily residential development for low income family housing, provided, however, that the City's approval of the tax credit financing for this project shall be contingent upon, among other things, future City Couricil approval of zoning.

SECTION 2. That the City of Dallas' funding and endorsement of the TDHCA LIHTC application for Peoples El Shaddai will be contingent on the following if the owner is utilizing City funding in financing of the low income housing tax credit project: (1) the Project Owner expending a minimum of \$40,000 (a minimum of \$40,000 or \$200 per unit per year, whichever is greater) for social services for, and at no cost to, the residents of the development, based on a survey of residents needs, to be implemented within three months of project completion; (2) inclusion of this requirement in the Land Use Restriction Agreement (LURA) by the Texas Department of Housing and Community Affairs (TDHCA) and the City's Deed Restrictions containing the social services requirement; and, (3) if the LURA does not require the social services expenditures to be made prior to debt service payment, a separate guarantee by an entity or individual acceptable to the City that the social services expenditures will be made. Up to 50% of the social service requirement can be fulfilled with in kind social services provided the Housing/Community services department gives prior approval of the social service plan.

**SECTION 3.** That prior to receiving a conditional City of Dallas building permit required by TDHCA prior to closing on the tax credits, the Project Developer will consult with the City of Dallas Sustainable Development and Construction Department with regard to security related design standards.

**SECTION 4.** That the City of Dallas' funding and endorsement for this project will be contingent on the Project Owner paying to the City an annual monitoring review fee in the amount of \$500, beginning on the anniversary of the closing on the 9% tax credits and ending at the end of the tax credit compliance period, for the cost of monitoring compliance with the social service requirement, if the Project Owner is utilizing City funding in the financing of the low income housing tax credit project.

SECTION 5. That this resolution shall take effect immediately from and after its passage in accordance with the Charter of the City of Dallas, and it is accordingly so resolved.

#### **DISTRIBUTION:**

Housing/Community Services Department City Attorney's Office Office of Financial Services/Community Development, 4FN

#### **ADDENDUM ITEM # 16**

**KEY FOCUS AREA:** 

Economic Vibrancy

**AGENDA DATE:** 

February 23, 2011

COUNCIL DISTRICT(S):

4

**DEPARTMENT:** 

Housing/Community Services

CMO:

A. C. Gonzalez, 671-8925

**MAPSCO:** 

5**6S** 

#### <u>SUBJECT</u>

Authorize a resolution in support of the Texas Department of Housing and Community Affair's (TDHCA) 9% low-income housing tax credit (LIHTC) allocation for Peoples El Shaddai located at 2836 East Overton Road for the acquisition and rehabilitation of the proposed 100-unit multifamily residential development for low income families - Financing: No cost consideration to the City

Recommendation of Staff: Denial

#### **BACKGROUND**

On February 10, 2010, the City Council approved an action item authorizing a modification to the City of Dallas' policy for accepting applications seeking City of Dallas support for low income housing tax credit financing, when the State of Texas does not require direct City of Dallas approval to: 1) allow for only one application to be submitted; and 2) require applicants to submit a \$1,000 fee with the single application to cover administrative costs associated with reviewing the applications for City consideration of funding and endorsement by the City Council.

On January 21, 2011, the Applicant, Owen Metz, submitted an application to the City of Dallas on behalf of Dallas Leased Housing Associates II, Limited Partnership, for support of their application to TDHCA for the 2011 Low Income Housing Tax Credit Program.

The Applicant has committed to 100 units or 100% of the units to tenants with household incomes capped at 60% or below the AMFI with rents affordable to tenants whose household incomes are 60% or below the AMFI.

#### **BACKGROUND** (continued)

As a requirement for City of Dallas' funding and endorsement of low income housing tax credit projects, the Applicant(s) are required to conduct a survey of the needs of the tenants as each lease is signed and will provide some or all of the following social services at no cost to the tenants, such as: after-school and summer break care for children, health screenings; counseling/domestic crisis intervention; emergency assistance, computer education, adult education programs (such as: ESL, life skills and nutrition classes, etc.); and social and recreational activities. This requirement only applies if the Applicant(s) is utilizing City funding in the financing of the low income housing tax credit project.

The Housing/Community Services Department is not recommending that City Council grant funding and endorsement of the application to TDHCA for Peoples El Shaddai for the LIHTC program.

#### PRIOR ACTION/REVIEW (Council, Boards, Commissions)

On February 10, 2010, the City Council approved a modification to the policy for the acceptance of applications seeking City of Dallas support for low income housing tax credit financing, when the State of Texas does not require direct City of Dallas approval by Resolution No. 10-0498.

On February 7, 2011, the Housing Committee of the City Council was briefed on the Low Income Housing Tax Credit Program.

On February 22, 2011, the Peoples El Shaddai Low Income Housing Tax Credit multifamily project was briefed to the Housing Committee.

#### FISCAL INFORMATION

No cost consideration to the City.

#### OWNER(S)

Dallas Leased Housing Associates II, Limited Partnership

#### **DEVELOPER**

Dallas Leased Housing Development LLC

Dallas Leased Housing Associates GP II, LLC

David L. Brierton, Chief Manager & President Jeffery R. Huggett, Vice President

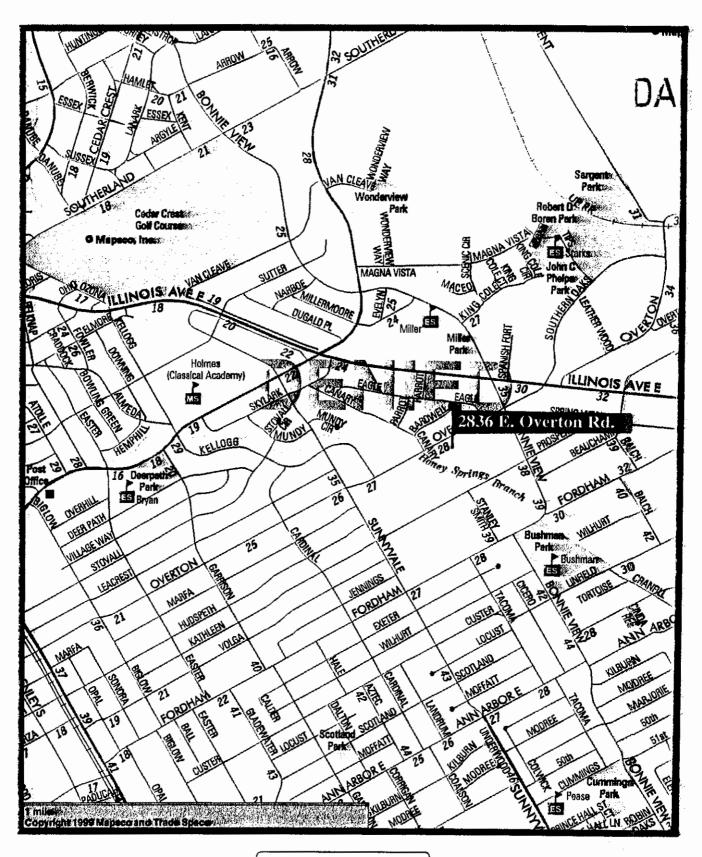
Investor Limited Partner (to be determined)

Dailas Leased Housing Associates SLP II, LLC David L. Brierton, Chief Manager & President Jeffery R. Huggett, Vice President

MAP

Attached





**MAPSCO 56S** 





Rules for 9% Tax Credit Loans

#### **ABOUT CAHFC**

- Mission
- O Board Members & Staff
- D Service Area / Data
- Contact Us
- Capital Area Affordable Housing, LLC
- Capital Area Multi-Housing

#### **NEWS / RESOURCES**

- D Publications
- Website Links

#### **BUYERS & RENTERS**

- C Homes For Sale
- First Time Home Buyer Program
- Find an Affordable Apartment

## HOUSING PROGRAMS

- Multi-Family Finance
- Previously Financed Projects

#### **APPLICATIONS**

- Financing Qualified

  Residential Rental

  Property
- Rules for 9% Tax Credit Loans.

#### **Capital Area Housing Finance Corporation**

Rules for Loans in Connection with Obtaining Tax Credits for Multifamily Residential Rental Projects

#### Article I. Purpose and Scope

Capital Area Housing Finance Corporation (the "Corporation") was created as a public non-profit corporation under the provisions of the Texas Housing Finance Corporations Act, Texas Local Government Code, Chapter 394, as amended (the "Act"). The Corporation's primary purpose is to assist individuals of low and moderate income to obtain decent, safe, sanitary, and affordable housing. The Corporation is authorized by the Act to make loans to further its purposes thereunder. Applications for loans will be considered in connection with developments located in one or more of the following: Counties of Bastrop, Blanco, Burnet, Caldwell, Fayette, Hays, Lee, Llano and Williamson (collectively, the "Program Area") or in locations outside of the Program Area with the consent of the applicable Local Political Subdivision as evidenced by an executed Interlocal Agreement. The Corporation has adopted these Rules to set forth the general requirements and procedures applicable to qualifying for a loan in connection with obtaining tax credits from the Texas Department of Housing and Community Affairs (the "TDHCA") in connection with applicant's residential development. The Corporation makes no representation or warranty that the loan will comply with the rules and regulations of the TDHCA.

- A. Application of Rules. These Rules apply to specific multifamily rental residential developments for which an applicant or a Local Political Subdivision on behalf of an applicant requests the Corporation to make a loan to obtain tax credits in connection with such development
- B. Waiver of Rules. Specific provisions of these Rules may be waived by a majority vote of the Board of Directors of the Corporation
- C. Amendment of Rules. These Rules may be amended, revised, repealed or otherwise altered by a majority of the Board of Directors of the Corporation at any time and from time to time and with or without notice.

#### Article II. General Requirements

The Corporation will not make a loan of funds to any applicant in connection with any financing for any residential development that has not satisfied, as determined by the

May 20, 2011

## Peoples El Shaddai Apartments Dallas, Texas

#### Deficiency:

- Volume 4, Tab 5 Commitment of Development Funding by Governmental Instrumentality – 18 Points for commitment of funds equal to or greater than \$4,500 per unit
- 2.) **Volume 4, Tab 26** Leveraging of Private, State and Federal Resources 1 point for commitment of funds equal to or greater than 2% of the Total Housing Development Costs.

The application for Peoples El Shaddai was submitted to TDHCA requesting points under the above categories by including an application for funds from the Capital Area Housing Finance Corporation. Approval for funds from CAHFC requires consent of the applicable Local Political Subdivision through an executed Inter-local Agreement.

On May 16, 2011 the City of Dallas submitted a letter to TDHCA stating they have not and do not intend to execute an Inter-Local agreement with the Capital Area Housing Finance Corporation for the Peoples El Shaddai Village Project.

#### Response:

Peoples El Shaddia is currently a 100% Project Based Section 8 property with a twenty (20) year HAP contract dated 9/1/2008. According to Sections 49.9(a)(5) & 49.9(a)(26) of the QAP, Development Based Rental Subsidies are considered an eligible source of funding, provided:

- The Development Based Rental Subsidy must be administered by a Unit of General Local Government.
- Evidence of the remaining value of the contract as of December 31<sup>st</sup> of the application year, is provided from the Unit of General Local Government. If a signed contract is submitted the remaining value of the subsidies must be evident. It must also be evident that the contract does not include past subsidies.
- Only the value of the contract between August 1, 2011 and the expiration of the current contract will be eligible.

#### Please see attached:

- 1.) Amended Volume 4, Tab 5 18 Points.
- 2.) Amended Volume 4, Tab 26 1 Point.
- 3.) The calculation of remaining HAP value from 8/1/2011 until expiration.
- 4.) Executed HAP contract listing the Southwest Housing Compliance Corporation as the Contract Administrator.
- 5.) The executed HAP contract dated 9/1/2008 8/31/2028 with the rent schedule and subsidy obligation by HUD.

#### COMMITMENT OF DEVELOPMENT FUNDING by GOVERNMENTAL INSTRUMENTALITY (49.9)(a)(5)

Applications may qualify to receive up to 18 points for qualifying under this exhibit. An Applicant may submit enough sources to substantiate the point request.

Complete 1 form for each source. Use additional pages if necessary.

All funding, including in-kind contributions (except Development Based Rental Subsidies), must be reflected in the Volume 1, Tab 4, Part A

Project Based Section 8 HAP Contract: Southwest Housing Compliance Corporation (HUD)  unding Source. Refer to ASPM and QAP for specific requirements of each funding source. Check one box.  Loan:  Loans must have a minimum term of the later of one year and Placed in Service Date, and the interest rate must be at or below the Applicable Federal Rate (AFR) at the time of loan closing  Source:  Amount:  Source:  Amount:  Total Amount attributed to the Total Housing Development Cost:  Source:  Amount:  Source:  Amount:  Total Amount attributed to the Total Housing Development Cost:  \$0  TDHCA HOME Funds  Are solution, dated on or before March 1, 2011, is submitted with the Application from the Unit of General Local Government authoriz Applicant to act on behalf of the Unit of General Local Government in applying for HOME Funds from TDHCA for the pa  Total Amount attributed to the Total Housing Development Cost:  In-kind Contribution  In-kind Contributions must provide a tangible economic benefit that results in a quantifiable reduction in the Total Housing Development evidence from the Unit of General Local Government that substantiates the value must be provided; the value of t  Source:  Amount:  Source:  Amount:  Source:  Amount:  Source:  Amount:  Total Amount attributed to the Total Housing Development Cost (For all contributions except for land, include value of contribution from August 1, 2011 through Placed in Service date):  Source:  Amount:  Total Amount attributed to the Total Housing Development Cost (For all contributions except for land, include value of contribution from August 1, 2011 through Placed in Service date):  Source:  Amount:  Total Amount attributed to the Total Housing Development Cost (For all contributions except for land, include value of contribution from August 1, 2011 through Placed in Service date):	D' ID 10 I' OHADO I COL	ermental Instrumentality:
Loans: Loans must have a minimum term of the later of one year and Placed in Service Date, and the interest rate must be at or below the Applicable Federal Rate (AFR) at the time of loan closing    Source :	Project Based Section 8 HAP Contract: Southwest	Housing Compliance Corporation (HUD)
Loans must have a minimum term of the later of one year and Placed in Service Date, and the interest rate must be at or below the Applicable Federal Rate (AFR) at the time of loan closing    Source:	unding Source. Refer to ASPM and QAP for specifi	ic requirements of each funding source. Check one box.
below the Applicable Federal Rate (AFR) at the time of loan closing  Source:		
Source: Amount: Source: Amount: Source: Amount: Total Amount attributed to the Total Housing Development Cost:  Source: Amount: Source: Amount: Source: Amount: Source: Amount: Source: Amount:  Total Amount attributed to the Total Housing Development Cost:  Source: Amount:  Total Amount attributed to the Total Housing Development Cost:  \$0  TDHCA HOME Funds A resolution, dated on or before March 1, 2011, is submitted with the Application from the Unit of General Local Government authoriz Applicant to act on behalf of the Unit of General Local Government in applying for HOME Funds from TDHCA for the pa  Total Amount attributed to the Total Housing Development Cost:  In-kind Contribution In-kind contributions must provide a tangible economic benefit that results in a quantifiable reduction in the Total Housing Development evidence from the Unit of General Local Government that substantiates the value must be provided; the value of t  Source: Amount: Source: Amount: Total Amount attributed to the Total Housing Development Cost (For all contributions except for land, include value of contribution from August 1,		
Source: Amount:  Total Amount attributed to the Total Housing Development Cost: \$0  Grant  Source: Amount: Source: Amount: Source: Amount: Total Amount attributed to the Total Housing Development Cost: \$0  TOTAL AMOUNT SOURCE: SOURCE: SOURCE: Amount: Total Amount attributed to the Total Housing Development Cost: \$0  TDHCA HOME Funds A resolution, dated on or before March 1, 2011, is submitted with the Application from the Unit of General Local Government authoriz Applicant to act on behalf of the Unit of General Local Government in applying for HOME Funds from TDHCA for the pa  Total Amount attributed to the Total Housing Development Cost:  In-kind Contribution In-kind contributions must provide a tangible economic benefit that results in a quantifiable reduction in the Total Housing Development evidence from the Unit of General Local Government that substantiates the value must be provided; the value of t  Source: Amount: Source: Amount: Total Amount attributed to the Total Housing Development Cost (For all contributions except for land, include value of contribution from August 1,	below the Applicable Federal Rate (AFR) at the tim	le of foan closing
Source:	Source :	Amount:
Total Amount attributed to the Total Housing Development Cost:    Source:	Source:	Amount:
Source: Amount: Source: Amount attributed to the Total Housing Development Cost: Source: Amount: Source: Source: Amount: Source: Source: Amount: Source: Sourc	Source:	Amount:
Source: Amount: Source: Amount: Source: Source: Amount: Source: Source: Amount: Source: Source: Amount: Source: Source	Total Amount attributed to the Total House	sing Development Cost: \$0
Source: Amount:  Source: Amount:  Total Amount attributed to the Total Housing Development Cost: \$0  TDHCA HOME Funds A resolution, dated on or before March 1, 2011, is submitted with the Application from the Unit of General Local Government authoriz Applicant to act on behalf of the Unit of General Local Government in applying for HOME Funds from TDHCA for the pa  Total Amount attributed to the Total Housing Development Cost:  In-kind Contribution In-kind contributions must provide a tangible economic benefit that results in a quantifiable reduction in the Total Housing Development evidence from the Unit of General Local Government that substantiates the value must be provided; the value of t  Source: Amount:  Source: Amount:  Total Amount attributed to the Total Housing Development Cost (For all contributions except for land, include value of contribution from August 1,	Grant	
Source: Amount:  Total Amount attributed to the Total Housing Development Cost: \$0  TDHCA HOME Funds A resolution, dated on or before March 1, 2011, is submitted with the Application from the Unit of General Local Government authoriz. Applicant to act on behalf of the Unit of General Local Government in applying for HOME Funds from TDHCA for the pa  Total Amount attributed to the Total Housing Development Cost:  In-kind Contribution In-kind contributions must provide a tangible economic benefit that results in a quantifiable reduction in the Total Housing Development evidence from the Unit of General Local Government that substantiates the value must be provided; the value of t  Source:  Amount:  Source: Amount: Total Amount attributed to the Total Housing Development Cost (For all contributions except for land, include value of contribution from August 1,	Source:	Amount:
Total Amount attributed to the Total Housing Development Cost:  50  TDHCA HOME Funds A resolution, dated on or before March 1, 2011, is submitted with the Application from the Unit of General Local Government authoriz Applicant to act on behalf of the Unit of General Local Government in applying for HOME Funds from TDHCA for the pa  Total Amount attributed to the Total Housing Development Cost:  In-kind Contribution In-kind contributions must provide a tangible economic benefit that results in a quantifiable reduction in the Total Housing Development evidence from the Unit of General Local Government that substantiates the value must be provided; the value of t  Source:  Amount:  Source:  Amount:  Total Amount attributed to the Total Housing Development Cost (For all contributions except for land, include value of contribution from August 1,	Source:	Amount:
TDHCA HOME Funds A resolution, dated on or before March 1, 2011, is submitted with the Application from the Unit of General Local Government authoriz Applicant to act on behalf of the Unit of General Local Government in applying for HOME Funds from TDHCA for the pa  Total Amount attributed to the Total Housing Development Cost:  In-kind Contribution In-kind contributions must provide a tangible economic benefit that results in a quantifiable reduction in the Total Housing Development evidence from the Unit of General Local Government that substantiates the value must be provided; the value of t  Source:  Amount:  Source: Amount: Total Amount attributed to the Total Housing Development Cost (For all contributions except for land, include value of contribution from August 1,	Source:	Amount:
A resolution, dated on or before March 1, 2011, is submitted with the Application from the Unit of General Local Government authoriz Applicant to act on behalf of the Unit of General Local Government in applying for HOME Funds from TDHCA for the pa  Total Amount attributed to the Total Housing Development Cost:  In-kind Contribution In-kind contributions must provide a tangible economic benefit that results in a quantifiable reduction in the Total Housing Development evidence from the Unit of General Local Government that substantiates the value must be provided; the value of t  Source:  Amount:  Source:  Amount:  Total Amount attributed to the Total Housing Development Cost (For all contributions except for land, include value of contribution from August 1,	Total Amount attributed to the Total House	sing Development Cost: \$0
A resolution, dated on or before March 1, 2011, is submitted with the Application from the Unit of General Local Government authoriz Applicant to act on behalf of the Unit of General Local Government in applying for HOME Funds from TDHCA for the pa  Total Amount attributed to the Total Housing Development Cost:  In-kind Contribution  In-kind contributions must provide a tangible economic benefit that results in a quantifiable reduction in the Total Housing Development evidence from the Unit of General Local Government that substantiates the value must be provided; the value of t  Source:  Amount:  Source:  Amount:  Total Amount attributed to the Total Housing Development Cost (For all contributions except for land, include value of contribution from August 1,	TDHCA HOME Funds	
Total Amount attributed to the Total Housing Development Cost:  In-kind Contribution In-kind contributions must provide a tangible economic benefit that results in a quantifiable reduction in the Total Housing Development evidence from the Unit of General Local Government that substantiates the value must be provided; the value of t  Source:  Amount:  Source:  Amount:  Total Amount attributed to the Total Housing Development Cost (For all contributions except for land, include value of contribution from August 1,		submitted with the Application from the Unit of General Local Government authorizing
In-kind Contribution In-kind contributions must provide a tangible economic benefit that results in a quantifiable reduction in the Total Housing Development evidence from the Unit of General Local Government that substantiates the value must be provided; the value of t    Source:	Applicant to act on behalf of the Unit of General Lo	ocal Government in applying for HOME Funds from TDHCA for the pa
In-kind contributions must provide a tangible economic benefit that results in a quantifiable reduction in the Total Housing Development evidence from the Unit of General Local Government that substantiates the value must be provided; the value of t  Source:  Source:  Amount:  Source:  Amount:  Total Amount attributed to the Total Housing Development Cost (For all contributions except for land, include value of contribution from August 1,	Total Amount attributed to the Total House	sing Development Cost:
In-kind contributions must provide a tangible economic benefit that results in a quantifiable reduction in the Total Housing Development evidence from the Unit of General Local Government that substantiates the value must be provided; the value of t  Source:  Source:  Amount:  Source:  Amount:  Total Amount attributed to the Total Housing Development Cost (For all contributions except for land, include value of contribution from August 1,	1	
evidence from the Unit of General Local Government that substantiates the value must be provided; the value of t  Source:  Source:  Amount:  Source:  Amount:  Total Amount attributed to the Total Housing Development Cost (For all contributions except for land, include value of contribution from August 1,		omic benefit that results in a quantifiable reduction in the Total Housing Development
Source:  Source:  Amount:  Total Amount attributed to the Total Housing Development Cost (For all contributions except for land, include value of contribution from August 1,		
Source: Amount:  Source: Amount:  Total Amount attributed to the Total Housing Development Cost (For all contributions except for land, include value of contribution from August 1,		
Source: Amount:  Source: Amount:  Total Amount attributed to the Total Housing Development Cost (For all contributions except for land, include value of contribution from August 1,		
Source: Amount:  Source: Amount:  Total Amount attributed to the Total Housing Development Cost (For all contributions except for land, include value of contribution from August 1,		
Source: Amount:  Source: Amount:  Total Amount attributed to the Total Housing Development Cost (For all contributions except for land, include value of contribution from August 1,		
Source: Amount:  Source: Amount:  Total Amount attributed to the Total Housing Development Cost (For all contributions except for land, include value of contribution from August 1,		
Source: Amount:  Total Amount attributed to the Total Housing Development Cost (For all contributions except for land, include value of contribution from August 1,		
Total Amount attributed to the Total Housing Development Cost (For all contributions except for land, include value of contribution from August 1,	Source:	Amount:
contributions except for land, include value of contribution from August 1,		
contributions except for land, include value of contribution from August 1,	Source:	Amount:
	Source:	Amount:  Amount:

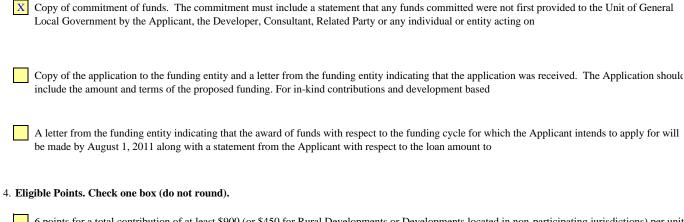
#### COMMITMENT OF DEVELOPMENT FUNDING FROM LOCAL POLITICAL SUBDIVISION (50.9)(i)(5)

X Development Based Rental Subsidy

Total Amount of Remaining Subsidy (from Aug. 1, 2011 through expiration of contract):

\$13,228,684

#### 3. Evidence of Funding. One of the following must be submitted behind this exhibit.



	6 points for a total contribution of at least \$900 (or \$450 for Rural Developments or Developments located in non-participating jurisdictions) per uni
--	--

12 points for a total contribution of at least \$2,250 (or \$1,125 for Rural Developments or Developments located in non-participating jurisdictions)

18 points for a total contribution equal to or greater than \$4,500 (or \$2,250 for Rural Developments or Developments located in a non-participating ju



PLACE EVIDENCE TO SUPPORT THE POINTS REQUESTED UNDER THIS SELECTION CRITERIA BEHIND THIS TAB, EVEN IF IT WAS PROVIDED EARLIER IN THE APPLICATION

#### LEVERAGING OF PRIVATE, STATE AND FEDERAL RESOURCES (§49.9(a)(26))

Complete the following information for 1 point under §49.9(a)(26) of the 2011 QAP. Applicants may submit enough sources to substantiate the point request. For example, two sources may be submitted if each is for an amount equal to 1% of the Total Housin

The funding must be equal to or greater than 2% of the Total Housing Development Costs, without rounding, reflected in the Volume 1, Tab 3, Part A. Development Cost Schedule. In addition, the Volume 1, Tab 2, Part B. Rent Schedule must show that at least

IMPORTANT! Funding sources used for points under §49.9(a)(5) may be used for this point item but funding may not earn points twice. Funds committed must be enough so that both requests can be covered by the committed funds without counting any of the fun

Complete one form for each score. Use additional pages if necessary.

. Na	me of Private, State or Fe	deral Funding Entity:	Section 8 HAP	Contract: Southwe	est Housing Comp	pliance Corporation (HUD)
. Fu	nding Source. Refer to HT	C Procedures Manual a	<del></del>			
	Loan					
	Source:					
	Source:					
	Source:					
	Total Loan Amour	nt attributed to the Total F	Housing Development	Costs:	<b>\$0</b>	
	Grant					
	Source:					
	Source:					
	Source:					
	•			•		
	Total Grant Amou	nt attributed to the Total	Housing Development	Costs:	<u>\$0</u>	
	TDHCA HOME Funds TDHCA HOME funds with that NOFA.	ll only qualify if there is $\epsilon$	Notice of Funding A	vailability (NOFA	a) out for available	e funds and the Applicant is e
	Total Amount attr	ibuted to the Total Housir	ng Development Costs	:		
	In-kind Contribution For in-kind contributions, in-kind contribution.	evidence must be submit	ted from a private, stat	e or federal resou	rce which substan	ntiates the value of the
	Source:					
	Source:					
	Source:					
		ibuted to the Total Housir ed in Service date):	ng Development Costs	(from August 1,	\$0	
	Type of in-kind co	ntribution:				

#### LEVERAGING OF PRIVATE, STATE AND FEDERAL RESOURCES (§49.9(a)(26)) (cont.)

X Development Based Rental Subsidy

Development based rental subsidies from private, state or federal resource may qualify under this section if evidence of the remaining value of the contract is submitted rom the source. In this case, the value of the contract does not include past subsidi

Total Amount of Remaining Subsidy (August 1, 2011 through expiration of contract):

\$500,000

#### 3. Evidence of Funding. One of the following must be submitted.

X Copy of commitment of funds. The commitment must include a statement that the provider of funds is not the Applicant, the Developer, Consultant, Related Party or any individual or entity acting on behalf of the proposed Application and that none of the f

Copy of the application to the funding entity and a letter from the funding entity indicating that the application was received. The Application should include the amount and terms of the proposed funding. For in-kind contributions and development based



#### REMEMBER TO SUBMIT YOUR EVIDENCE BEHIND THIS FORM

#### Volume 1, Tab 2. Populations Served

#### Part B. Rent Schedule (Required for All Rental Developments)

Unit types should be entered from smallest to largest based on "# of Bedrooms" and "Unit Size", then within the same "# of Bedrooms" and "unit Size" from lowest to highest "Rental Income/Unit". If "# of Bedrooms". "Unit Size", or 'Rent Collected/Unit" cells turn RED, this indicates the order of the unit types in the schedule is Type of Unit designation should be one or more of the following based on the unit's rent/income restrictions:

Tax Credit: (TC30%), (TC40%), (TC50%), (TC60%), Employee Occupied (EO), Market Rate 80% (MR80%),

Market Rate (MR), as allowed by Sec. 42.

HOME: High HOME (HH), Low HOME (LH), Employee Occupied non LI unit (EO), Market Rate (MR). Each of these rent designations is followed by the income restriction for that

Development Name: Peoples El Shaddai Village

**501(c)(3) Mortgage Revenue Bond:** (MRB), (MRB30%), (MRB40%), (MRB50%), (MRB60%), Market Rate(MRBMR).

Other: describe any "Other" rental assistance or rent restrictions in the space provided; documentation supporting the rental assistance or restrictions must be provided

City: Dallas

Housing Trust Fund: (HTF30%), (HTF40%), (HTF50%), (HTF60%), (HTF80%), Market Rate (MR)

Units funded under more than one program, the "Program Rent Limit" should be the most restrictive - for example, a LH and TC60% unit would use the "LH" Program rent limit.

The rent and utility limits available at the time the Application Packet is submitted should be used to complete this form. Gross Rent cannot exceed the HUD maximum rent limits unless documentation of project-based rental assistance is provided. The unit mix and net rentable square footages must be consistent with the site plan and

te Activity Bo	ond Priority (	For Tax-Exer	npt Bond De	velopment	ts ONLY):								
HTC Unit Designation	HOME Unit Designation (Rent/Inc)	HIF Unit	MRB Unit Designation	Other Designati on/Subsid y	# of Units	# of Bedrooms	# of Baths	Unit Size (Net Rentable Sq. Ft.) (B)	Total Net Rentable Sq. Ft.  (A) x (B)	Program Rent Limit	Tenant Paid Utility Allow.	Rent Collected /Unit (E)	Total Monthly Rent (A) x (E)
TC30%				S8	10	1	1.0	482	4,820	394	43	591	5,910
TC50%				S8	10	1	1.0	482	4,820	657	43	591	5,910
TC50%				S8	20	2	1.0	699	13,980	788	52	722	14,440
TC50%				S8	5	3	1.0	882	4,410	911	62	885	4,425
TC60%				S8	25	3	1.0	882	22,050	1,093	62	885	22,125
TC60%				S8	30	4	1.0	1,089	32,670	1,219	76	1,028	30,840
10070					30	-	1.0	1,007	0	1,217	70	1,020	-
									0				-
									0				-
									0				_
									0				-
									0				_
									0				-
									0				-
									0				-
									0				1
									0				1
									0				1
									0				-
									0				-
									0				-
									0				-
									0				-
									0				-
									0				-
									0				-
									0				-
									0				-
									0				ı
									0				1
			TOTAL		100				82,750				83,650
Non Rental Income \$2.08 per unit/month for: Laundry/Vending							208						
	Non Rental Income 1.67 per unit/month for: Application Fees/Credit Check/Damages						167						
Non Rental Income 0.00 per unit/month for:													
+ TOTAL NONRENTAL INCOME \$3.75 per unit/month						375							
= POTENTIAL GROSS MONTHLY INCOME						84,025							
			- Provision	for Vacar	ncy & Coll	ection Loss	3		% (	of Potential Gros	ss Income:	5.00%	4,201
			- Rental Co										
			= EFFECT	TIVE GR	OSS MON	THLY IN	COME						79,824
x 12 = EFFECTIVE GROSS ANNUAL INCOME 95						957,885							

#### MF RCV'D Mon 5/23/2011 2:14 PM-LC

#### Volume 1, Tab 2. Populations Served

#### Part B. Rent Schedule (Cont.)

		% of LI	% of Total	
	TC30%	10%	10%	10
	TC40%			0
HOUSING	TC50%	35%	35%	35
	TC60%	55%	55%	55
TAX	HTC LI Tota	ıl		100
	TCEO			0
CREDITS	MR			0
	MR Total			0
	TC Total			100
·				
	MRB30%			0
	MRB40%			0
MORTGAGE	MRB50%			0
	MRB60%			0
	MRB LI Tota	al		0
REVENUE	MRBMR			0
	MRBMR To	tal		0
BOND	MRB Total			0

		% of LI	% of Total	
	HTF30%			0
HOUSING	HTF40%			0
	HTF50%			0
	HTF60%			0
TRUST	HTF80%			0
	HTF LI Total			0
	MR			0
FUND	MR Total			0
	HTF Total			0
	30%			0
	LH/50%			0
	HH/60%			0
HOME	HH/80%			0
	<b>HOME LI Total</b>			0
	EO			0
	MR			0
	MR Total			0
	HOME Total			0
OTHER	Total OT Units			0

Note: Pursuant to \$49.8(8)(C)(i), any local, state or federal financing identified in this section which restricts household incomes at any AMGI lower than restrictions required in accordance with the Rules must be identified in the Rent Schedule and the local, state or federal income restrictions must include corresponding rent levels that do not exceed 30% of the income limitation in accordance with \$42(g), Internal Revenue Code. The income and corresponding rent restrictions will be continuously maintained over the compliance and extended use period as specified in the Land Use Restriction Agreement.

- A Subsidiary of the Housing Authority of the City of Austin —

May 27, 2011

Texas Department of Housing & Community Affairs Attn: Liz Cline 221 E. 11<sup>th</sup> St Austin, TX 78701

Re: Peoples El Shaddai Village

TX16M000183

To Whom It May Concern:

The Southwest Housing Compliance Corporation processed a renewal for the units covered by the Housing Assistance Payment (HAP) contract referenced above. The contract renewal date is effective 09/01/2008 and expires on 08/31/2028.

There are approximately 17.10 years remaining in the HAP contract from 08/01/2011 through 08/31/2028 and the current HUD form 92458, rent schedule, has a yearly contract rent potential of \$1,003,800. The estimated remaining value of subsidy payments from 08/01/2011 - 08/31/2028 is \$17,164,980.

If you have any questions, please contact me at 512-474-5332, extension 3150, or lonniew@hacanet.org.

Sincerely.

Lonnie Winton Financial Analyst

Southwest Housing Compliance Corporation



## Southwest Housing Compliance Corporation

A Subsidiary of the Housing Authority of the City of Austin

November 20, 2008

People's Investors, LLC

C/o: PK Management, LLC

880 S. Pleasentburg Dr., Suite 4D

Greenville, Sc 29607

Attn: Brenda Jones, V.P. Southern Region

Re: Peoples El Shaddai Village

TX16M000183

Dear Ms. Jones,

We have processed a renewal for the units covered by the Housing Assistance Payments (HAP) contract referenced above. Enclosed is a fully executed copy of the form HUD 92458, Rent Schedule. Also enclosed are the HAP Contract and Notification of Section 8 Contract Rents and Funding. The new rents are effective 09/01/2008.

If you have any questions, please contact me at (512) 474-5332.

Sincerely,

Lonnie Winton

Financial Analyst

Cc: PK Management, LLC

Leslie Greene, Regional Property Manager

5521 Davis Blvd.

North Richland Hills, Tx 76180

Enclosures

## U.S. Department of Housing and Urban Development Office of Housing

**Project-based Section 8** 

# HOUSING ASSISTANCE PAYMENTS BASIC RENEWAL CONTRACT MULTI-YEAR TERM

#### PREPARATION OF CONTRACT

Reference numbers in this form refer to notes at the end of the contract text. These endnotes are instructions for preparation of the Basic Renewal Contract. The instructions are not part of the Renewal Contract

SHCC RECEIVED

NOV 1 0 2008

#### **TABLE OF SECTIONS**

1 CONTRACT INFORMATION	•
PROJECT	•
TYPE OF RENEWAL	2
2 TERM AND FUNDING OF RENEWAL CONTRACT	2
3 DEFINITIONS	4
4 RENEWAL CONTRACT	5
a Parties	5
b Statutory authority	6
c Expiring Contract	6
d Purpose of Renewal Contract	6
e Contract units	6
5 EXPIRING CONTRACT - PROVISIONS RENEWED	6
6 CONTRACT RENT	7
a Initial contract rents	7
b Contract rent adjustments	7
(1) OCAF or Budget-Based Rent Adjustments	7
2) Comparability adjustments	8
a) Applicability	8
b) Fifth year adjustment (comparability adjustment at ex of each 5-year period, <i>if applicable</i> )	piration 8

#### Attachment 11-2

(c) Mid-term adjustment	(discretionary	comparability	adjustment
within 5-year term)			9

## (d) Adjusting contract rent

10

## (3) Procedure for rent adjustments during renewal term

10

### (4) No other adjustments

10

7 OWNER WARRANTIES	11
8 OWNER TERMINATION NOTICE	11
9 HUD REQUIREMENTS	11
10 STATUTORY CHANGES DURING TERM	11
11 PHA DEFAULT	12
12 EXCLUSION OF THIRD-PARTY RIGHTS	12
13 WRITTEN NOTICES	13
SIGNATURES	14

11-19-2008

## U.S. Department of Housing and Urban Development Office of Housing

**Project-based Section 8** 

#### HOUSING ASSISTANCE PAYMENTS

## BASIC RENEWAL CONTRACT' MULTI-YEAR TERM

#### 1 CONTRACT INFORMATION<sup>2</sup>

#### **PROJECT**

Section 8 Project Number: TX16M000183

Section 8 Project Number of Expiring Contract: N/A


FHA Project Number (if applicable): N/A

Project Name: Peoples El Shaddai Village

Project Description:3

2836 Overton Road, Dallas, TX 75216-4763

**Dallas County** 



Basic Renewal Contract
Multi-Year Term
REV-11-05-2007
SHCC RECEIVED

NOV 1 0 2008

(received from owner)

#### **TYPE OF RENEWAL**

Check this box for a project renewed under Section 524(a) of MAHRA (including a Mark-Up-To-Market renewal).	(not

Check this box for a project renewed at exception rents under Section 524(b)(1) of MAHRA.

#### **PARTIES TO RENEWAL CONTRACT**

Name of Contract Administrator4

Southwest Housing Compliance Corporation

**Address of Contract Administrator** 

1124 South IH 35 Austin, TX 78704

#### 2 TERM AND FUNDING OF RENEWAL CONTRACT

- The Renewal Contract begins on September 1, 2008<sup>6</sup> and shall run for a period of twenty (20)<sup>7</sup> years.
- **b** Execution of the Renewal Contract by the Contract Administrator is an obligation by HUD of \$ 949,368,<sup>8</sup> an amount sufficient to provide housing assistance payments for approximately eleven(11)<sup>9</sup> months of the first annual increment of the Renewal Contract term.

Basic Renewal Contract Multi-Year Term REV-11-05-2007

Attachment 11-2

Basic Renewal Contract Multi-Year Term REV-11-05-2007 HUD will provide additional funding for the remainder of the first annual increment and for subsequent annual increments, including for any remainder of such subsequent annual increments, subject to the availability of sufficient appropriations. When such appropriations are available, HUD will obligate additional funding and provide the Owner written notification of (i) the amount of such additional funding, and (ii) the approximate period of time within the Renewal Contract term to which it will be applied.

#### 3 DEFINITIONS

ACC. Annual contributions contract.

**Anniversary.** The annual recurrence of the date of the first day of the term of the Renewal Contract.

**Contract rent.** The total monthly rent to owner for a contract unit, including the tenant rent (the portion of rent to owner paid by the assisted family).

**Contract units.** The units in the Project which are identified in Exhibit A by size and applicable contract rents.

**Fifth year anniversary.** The Renewal Contract annual anniversary that falls at expiration of each 5-year period of the Renewal Contract term.

**Fifth year comparability adjustment.** An adjustment of contract rents by the contract administrator at the Fifth Year Anniversary. The contract rent for each unit size is set at comparable rent as shown by comparability analysis.

**HAP contract.** A housing assistance payments contract between the Contract Administrator and the Owner.

**HUD.** The United States Department of Housing and Urban Development.

**HUD requirements.** HUD regulations and other requirements, including changes in HUD regulations and other requirements during the term of the Renewal Contract.

**MAHRA.** The Multifamily Assisted Housing Reform and Affordability Act of 1997 (Title V of Public Law No.105-65, October 27, 1997, 111 Stat. 1384), as amended.

Mid-term comparability adjustment. An adjustment of contract rents by the contract administrator within each 5-year period of the Renewal Contract term (in addition to the comparability analysis and adjustment at the Fifth Year Anniversary). The contract rent for each unit size is set at comparable rent as shown by comparability analysis.

**OCAF.** An operating cost adjustment factor established by HUD.

**PHA.** Public housing agency (as defined and qualified in accordance with the United States Housing Act of 1937. 42 U.S.C. 1437 et seq.).

**Project.** The housing described in section 1 of the Renewal Contract.

**Renewal Contract.** This contract, including applicable provisions of the Expiring Contract (as determined in accordance with section 5 of the Renewal Contract).

**Section 8.** Section 8 of the United States Housing Act of 1937 (42 U.S.C. 1437f).

#### 4 RENEWAL CONTRACT

#### a Parties

- (1) The Renewal Contract is a housing assistance payments contract ("HAP Contract") between the Contract Administrator and the Owner of the Project (see section 1).
- (2) If HUD is the Contract Administrator, HUD may assign the Renewal Contract to a public housing agency ("PHA") for the purpose of PHA administration of the Renewal Contract, as Contract Administrator, in accordance with the Renewal Contract (during the term of the annual contributions contract ("ACC") between HUD and the PHA). Notwithstanding such assignment, HUD shall remain a party to the provisions of the Renewal Contract that specify HUD's role pursuant to the Renewal Contract, including such provisions of section 9 (HUD requirements), section 10 (statutory changes during term) and section 11 (PHA default), of the Renewal Contract.

#### b Statutory authority

The Renewal Contract is entered pursuant to section 8 of the United States Housing Act of 1937 (42 U.S.C. 1437f), and section 524 of MAHRA.

#### c Expiring Contract

Previously, the Contract Administrator and the Owner had entered into a HAP Contract ("expiring contract") to make Section 8 housing assistance payments to the Owner for eligible families living in the Project. The term of the expiring contract will expire prior to the beginning of the term of the Renewal Contract.

#### d Purpose of Renewal Contract

- (1) The purpose of the Renewal Contract is to renew the expiring contract for an additional term. During the term of the Renewal Contract, the Contract Administrator shall make housing assistance payments to the Owner in accordance with the provisions of the Renewal Contract.
- Owner for contract units occupied by eligible families leasing decent, safe and sanitary units from the Owner in accordance with statutory requirements, and with all HUD regulations and other requirements. If the Contract Administrator determines that the Owner has failed to maintain one or more contract units in decent, safe and sanitary condition, and has abated housing assistance payments to the Owner for such units, the Contract Administrator may use amounts otherwise payable to the Owner pursuant to the Renewal Contract for the purpose of relocating or rehousing assisted residents in other housing.

#### e Contract units

The Renewal Contract applies to the Contract units.

#### 5 EXPIRING CONTRACT – PROVISIONS RENEWED

a Except as specifically modified by the Renewal Contract, all provisions of the Expiring Contract are renewed (to the extent such

provisions are consistent with statutory requirements in effect at the beginning of the Renewal Contract term).

- **b** All provisions of the Expiring Contract concerning any of the following subjects are not renewed, and shall not be applicable during the renewal term:
  - Identification of contract units by size and applicable contract rents;
  - (2) The amount of the monthly contract rents;
  - (3) Contract rent adjustments; and
  - (4) Project account (sometimes called "HAP reserve" or "project reserve") as previously established and maintained by HUD pursuant to former Section 8(c)(6) of the United States Housing Act of 1937 (currently Section 8(c)(5) of the Act, 42 U.S.C. 1437f(c)(5)). Section 8(c)(5) does not apply to the Renewal Contract, or to payment of housing assistance payments during the Renewal Contract term.
- **c** The Renewal Contract includes those provisions of the Expiring Contract that are renewed in accordance with this section 5.

#### 6 CONTRACT RENT

a Initial contract rents

At the beginning of the Renewal Contract term, and until contract rents for units in the Project are adjusted in accordance with section 6b, the contract rent for each bedroom size (number of bedrooms) shall be the initial contract rent amount listed in Exhibit A of the Renewal Contract.

- b Contract rent adjustments
  - (1) OCAF or Budget-Based Rent Adjustments

- (a) Except as provided in section 6b(2) below (concerning comparability adjustments at each Fifth Year Anniversary and discretionary comparability adjustments within each five-year term), during the term of the Renewal Contract the Contract Administrator shall annually, on the anniversary of the Renewal Contract, adjust the amounts of the monthly contract rents in accordance with HUD requirements by either of the following methods (as determined by the Contract Administrator in accordance with HUD requirements):
  - (i) Using an OCAF; or
  - (ii) At the request of the owner, based on the budget for the Project, as approved by the Contract Administrator in accordance with HUD requirements.
- (b) Adjustments by use of the OCAF shall not result in a negative adjustment (decrease) of the contract rents. The OCAF shall not be used for adjustment of rent at each Fifth Year Anniversary (as determined in accordance with section 6b(2)(b) below).

#### (2) Comparability adjustments

- (a) Applicability. This section 6b(2) is applicable only if the contract has been renewed pursuant to Section 524(a) of MAHRA. This section 6b(2) does not apply to a project renewed at exception rents under Section 524(b)(1) of MAHRA (See section 1 of the Renewal Contract).
- (b) Fifth year adjustment (comparability adjustment at expiration of each 5-year period, *if applicable*).
  - (i) This section 6b(2)(b) is only applicable if the term of the Renewal Contract is longer than five (5) years (from the first day of the term specified in section 2a).

- At the expiration of each 5-year period of the (ii) Renewal Contract term ("Fifth Year Anniversary"), the Contract Administrator shall conduct a comparability analysis of existing contract rents. At such Fifth Year Anniversary of the Renewal Contract, the Contract Administrator shall make any adjustments in the monthly contract rents, as reasonably determined by the Contract Administrator in accordance with HUD requirements, necessary to set the contract rent for each unit size at comparable market rent. Such adjustment may result in a negative adjustment (decrease) or positive adjustment (increase) of the contract rents for one or more unit sizes.
- (iii) To assist in the redetermination of contract rents at each Fifth Year Anniversary, the Contract Administrator may require that the Owner submit to the Contract Administrator a rent comparability study prepared (at the Owner's expense) in accordance with HUD requirements.
- (c) Mid-term adjustment (discretionary comparability adjustment within 5-year term)

In addition to the comparability analysis and adjustment of contract rents at the Fifth Year Anniversary, HUD may, at HUD's discretion, require or permit the Contract Administrator to conduct a comparability analysis and adjustment of contract rents ("mid-term adjustment"), one more time within each 5-year period of the Renewal Contract term

#### (d) Adjusting contract rent

At the time of a fifth year or mid-term comparability adjustment, the Contract Administrator shall make any adjustments in the monthly contract rents, as reasonably determined by the Contract Administrator in accordance with HUD requirements, necessary to set the contract rent for each unit size at comparable rent. Such adjustment may result in a negative adjustment (decrease) or positive adjustment (increase) of the contract rents for one or more unit sizes.

#### (3) Procedure for rent adjustments during renewal term

- (a) To adjust contract rents during the term of the Renewal Contract (including an OCAF or budget-based adjustment in accordance with section 6b(1), or a fifth year or midterm adjustment in accordance with section 6b(2)), the Contract Administrator shall give the Owner notice with a revised Exhibit A that specifies the adjusted contract rent amounts.
- (b) The revised Exhibit A shall specify the adjusted contract rent amount for each bedroom size as determined by the Contract Administrator in accordance with this section. The adjustment notice by the Contract Administrator to the Owner shall specify when the adjustment of contract rent is effective.
- (c) Notice of rent adjustment by the Contract
  Administrator to the Owner shall automatically
  constitute an amendment of the Renewal Contract.

#### (4) No other adjustments

Except for contract rent adjustments in accordance with this section, there shall not be any other adjustments of the contract rents during the term of the Renewal Contract. Special adjustments shall not be granted.

#### 7 OWNER WARRANTIES

- The Owner warrants that it has the legal right to execute the Renewal Contract and to lease dwelling units covered by the contract.
- The Owner warrants that the rental units to be leased by the Owner under the Renewal Contract are in decent, safe and sanitary condition (as defined and determined in accordance with HUD regulations and procedures), and shall be maintained in such condition during the term of the Renewal Contract.

#### 8 OWNER TERMINATION NOTICE

- a Before termination of the Renewal Contract, the Owner shall provide written notice to the Contract Administrator and each assisted family in accordance with HUD requirements.
- b If the Owner fails to provide such notice in accordance with the law and HUD requirements, the Owner may not increase the tenant rent payment for any assisted family until such time as the Owner has provided such notice for the required period.

#### 9 HUD REQUIREMENTS

The Renewal Contract shall be construed and administered in accordance with all statutory requirements, and with all HUD regulations and other requirements, including changes in HUD regulations and other requirements during the term of the Renewal Contract. However, any changes in HUD requirements that are inconsistent with the provisions of the Renewal Contract, including the provisions of section 6 (contract rent), shall not be applicable.

#### 10 STATUTORY CHANGES DURING TERM

If any statutory change during the term of the Renewal Contract is inconsistent with section 6 of the Renewal Contract, and if HUD determines, and so notifies the Contract Administrator and the Owner, that the Contract Administrator is unable to carry out the provisions of section 6 because of such statutory change, then the Contract Administrator or the Owner may terminate the Renewal Contract upon notice to the other party.

#### 11 PHA DEFAULT

- This section 11 of the Renewal Contract applies if the Contract Administrator is a PHA acting as Contract Administrator pursuant to an annual contributions contract ("ACC") between the PHA and HUD. This includes a case where HUD has assigned the Renewal Contract to a PHA Contract Administrator, for the purpose of PHA administration of the Renewal Contract.
- b If HUD determines that the PHA has committed a material and substantial breach of the PHA's obligation, as Contract Administrator, to make housing assistance payments to the Owner in accordance with the provisions of the Renewal Contract, and that the Owner is not in default of its obligations under the Renewal Contract, HUD shall take any action HUD determines necessary for the continuation of housing assistance payments to the Owner in accordance with the Renewal Contract.

#### 12 EXCLUSION OF THIRD-PARTY RIGHTS

- The Contract Administrator does not assume any responsibility for injury to, or any liability to, any person injured as a result of the Owner's action or failure to act in connection with the Contract Administrator's implementation of the Renewal Contract, or as a result of any other action or failure to act by the Owner.
- The Owner is not the agent of the Contract Administrator or HUD, and the Renewal Contract does not create or affect any relationship between the Contract Administrator or HUD and any lender to the Owner or any suppliers, employees, contractors or subcontractors used by the Owner in connection with implementation of the Renewal Contract.
- If the Contract Administrator is a PHA acting as Contract Administrator pursuant to an annual contributions contract ("ACC") between the PHA and HUD, the Contract Administrator is not the agent of HUD, and the Renewal Contract does not create any relationship between HUD and any suppliers, employees, contractors or subcontractors used by the Contract Administrator to carry out functions or responsibilities in connection with contract administration under the ACC.

#### 13 WRITTEN NOTICES

- Any notice by the Contract Administrator or the Owner to the other party pursuant to the Renewal Contract shall be given in writing.
- A party shall give notice at the other party's address specified in section 1 of the Renewal Contract, or at such other address as the other party has designated by a contract notice. A party gives a notice to the other party by taking steps reasonably required to deliver the notice in ordinary course of business. A party receives notice when the notice is duly delivered at the party's designated address.

08:50:30 a.m.

11-19-2008

HUD

	Attachment 11-2
SIGNATURES	
Contract administrator (HUD or PHA)	
Name of Contract Administrator	
Southwest Housing Compliance Corporation	
By:	•
James Hargrove, President and CEO  Name and official title	
Date	
U.S. Department of Housing and Urban Development	
By: 4 Cau 2 Signature of authorized representative	
Ray Carson, Director, Fort Worth Multifamily Program Center Name and official title	
Date	
Owner	
Date LILILOS	

#### **EXHIBIT A**

## IDENTIFICATION OF UNITS ("CONTRACT UNITS") BY SIZE AND APPLICABLE CONTRACT RENTS

Section 8 Contract Number: TX16M000183
FHA Project Number (if applicable): N/A
Effective Date of the Rent Increase (if applicable): 09/01/2008

Number of Contract Units	Number of Bedrooms	Contract Rent	Utility Allowance	Gross Rent
20	1 BR	\$547	\$66	\$613
20	2 BR	\$668	\$78	\$746
30	3 BR	\$819	\$78	\$897
30	4 BR	\$951	\$120	\$1,071

NOTE: This Exhibit will be amended by Contract Administrator notice to the Owner to specify adjusted contract rent amounts as determined by the Contract Administrator in accordance with section 6b of the Renewal Contract.

Comments:

Basic Renewal Contract Multi-Year Term REV-11-05-2007

SHCC

RECEIVED

#### **INSTRUCTIONS FOR PREPARATION OF RENEWAL CONTRACT**

The following instructions are not part of the Renewal Contract.

Endnote numbers are keyed to references in the text of the Renewal Contract.

<u>This form may not be used for Mark-Up-To-Market Renewals</u>. The HUD prescribed form of Mark-Up-To-Market Renewal Contract must be used for this purpose.

Section 2 of the Renewal Contract specifies the contract term.

- <sup>2</sup> To prepare the Renewal Contract for execution by the parties, fill out all contract information in section 1 and section 2.
- <sup>3.</sup> Enter a description of housing that will be covered by the Renewal Contract. The description must clearly identify the Project by providing the Project's name, street address, city, county, state, and zip code, block and lot number (if known), and any other information, necessary to clearly designate the covered Project.
- <sup>4</sup> Enter the name of the Contract Administrator that executes the Renewal Contract. If HUD is the Contract Administrator, enter "United States of America Department of Housing and Urban Development (HUD)". If the Contract Administrator is a public housing agency ("PHA"), enter the full legal name of the PHA.
- <sup>5</sup> Enter the full legal name of the Owner. For example: "ABC Corporation, Inc., a Maryland corporation."

<sup>&</sup>lt;sup>1</sup> This form of Renewal Contract is to be used for initial and subsequent renewals of an expiring Section 8 project-based HAP contract under the authority of Section 524(a) or 524(b)(1) of MAHRA for a term of two years or more. Attachment 11-1 is to be used for renewals under the authority of Section 524(a) or 524(b)(1) of MAHRA for a renewal term of one year.

<sup>&</sup>lt;sup>6</sup> The Renewal Contract must be entered before expiration of the Expiring Contract. Enter the date of the first day after expiration of the term of the Expiring Contract.

<sup>&</sup>lt;sup>7</sup> Enter a whole number of two or more years.

<sup>&</sup>lt;sup>8</sup> Enter the amount of funding obligated.

<sup>&</sup>lt;sup>9</sup> Enter a whole number of months.

# NOTIFICATION OF SECTION 8 CONTRACT RENTS AND FUNDING

For:	Subsequent Rene     Subsequent Rene	ewal				
Section 8 Contract No. TX16M000183 Expires on: 08/31/2008						
Owner Name: People's In	vestors, LLC .					
Project Name: Peoples El	Shaddai Village					
Project Location: 2836 Ov	verton Road, Dallas, T	TX 75216				
FHA Project No.: N/A						
	TION OF UNITS ("C ND APPLICABLE C	CONTRACT UNITS") BY SIZE CONTRACT RENTS				
Section 8 Number: TX16M	1000183 Rent Effec	ctive Date: <u>09/01/2008</u>				
Number of Units	UnitType	Gontract Rent Utility Gross Rent				
20	1 BR	\$ 547.00 \$ 66.00 \$ 613.00				
20	2 BR	\$ 668.00 \$ 78.00 \$ 746.00				
30	3 BR	\$ 819.00 \$ 78.00 \$ 897.00				
30	4 BR	\$ 951.00 \$ 120.00 \$ 1,071.00				
FUNDING  BUDGET AUTHORITY INCREASE: \$ 949,368						
Contract/Renewal Effective	e Date: <u>09/01/2008</u> Ex	piration date: 08/31/2028				
EX16M000183	PBR	BA: \$949,368				
By Cim Signature)						
Ann Gass						
(Printed Name)						
Director of Contracts						
(Official Title)						
(Date)						

- A Subsidiary of the Housing Authority of the City of Austin —

May 27, 2011

Texas Department of Housing & Community Affairs Attn: Liz Cline 221 E. 11<sup>th</sup> St Austin, TX 78701

Re: Peoples El Shaddai Village

TX16M000183

To Whom It May Concern:

The Southwest Housing Compliance Corporation processed a renewal for the units covered by the Housing Assistance Payment (HAP) contract referenced above. The contract renewal date is effective 09/01/2008 and expires on 08/31/2028.

There are approximately 17.10 years remaining in the HAP contract from 08/01/2011 through 08/31/2028 and the current HUD form 92458, rent schedule, has a yearly contract rent potential of \$1,003,800. The estimated remaining value of subsidy payments from 08/01/2011 - 08/31/2028 is \$17,164,980.

If you have any questions, please contact me at 512-474-5332, extension 3150, or lonniew@hacanet.org.

Sincerely.

Lonnie Winton Financial Analyst

Southwest Housing Compliance Corporation

#### TEXAS HOUSE OF REPRESENTATIVES



#### STATE REPRESENTATIVE

## Barbara Hallory Caraway DISTRICT 110

June 13, 2011

Robbye Meyer
Director of Multifamily Finance
Texas Dept.of Housing & Community Affairs
P.O. Box 13941
Austin, Texas 78711-3941

Re: Low Income Housing Tax Credit Application #11124 People's El Shaddai

Dear Ms Meyer:

The purpose of this letter is to challenge points awarded to LIHTC application #11124 People's El Shaddai under the 2011 Qualified Allocation Plan 49.9(a) Selection (5) The Commitment of Development Funding by Governmental Instrumentality.

The application for People's El Shaddai was reviewed by the Dallas City Council on February 23, 2011 and the City Council voted to DENY support for the project. The proposed rehabilitation of an existing LIHTC project is not in keeping with the City's goal to develop new construction of mixed-income housing. The proposed project would extend the life of an existing LIHTC complex for another 30 years and limit the opportunities for new development in the neighborhood.

This particular applicant provided a letter of commitment from an Austin based Housing Corporation, Capital Area Housing Finance Corporation to garner points in the category of Commitment of Development Funding.

I strongly request that TDHCA deduct the 18 points for the Commitment of Development Funding by Governmental Instrumentality given that the Governing Body where the project is located does not support the project.

Additionally, due to the city of Dallas's lack of support for this project, I too would like to register my opposition to application #11124 People's El Shaddai.

Sincerely,

Representative Barbara Mallory Caraway Texas House of Representatives

Barbara Marlony Caraman

District 110

CC: Kent Conine, TDHCA Board Chairman Michael Gerber, Executive Director Mary K. Suhm, Dallas City Manager Stephanie Pegues, Dallas City Hall From: Metz, Owen
To: Robbye Meyer;

cc: Liz Cline; Raquel Morales; JSpicer@statestreethousing.com;

Moorhouse, Mark; Ostrom, Patrick;

Subject: RE: 11124 El Shaddai

**Date:** Tuesday, June 14, 2011 9:22:47 AM

Attachments: RE 11124 People"s El Shaddai-Challenge.msg

RE 11124 People"s El Shaddai-Challenge.msg

11124 Caraway Challenge\_.pdf

#### Good Morning Robbye,

Southwest Housing Compliance Corporation was created by the Housing Authority of the City of Austin, which qualifies it as a Governmental Instrumentality. In addition, per the attached email correspondence with Raguel and Liz it was represented that the 18 points would be awarded if a letter was received from Southwest Housing substantiating the remaining value of the HAP Contract. Further, I understand based on a phone conversation with Liz Cline that the Department has awarded these points to other Applicant(s) based on the same set of facts, which included a similar letter from Southwest Housing stating the remaining value of the HAP Contract and acknowledged that Southwest Housing was created by the City of Austin. We provided the letter from Southwest Housing and all other documentation that was requested by the Department (per the attached email), closed-out the previous challenge from the City of Dallas, and subsequently our scoring notice came out showing 209 points, including the 18 points for the remaining value of the HAP Contract. It was represented and communicated to us on several occasions that the letter from Southwest Housing would clear out the deficiency.

Finally, the following is our response to the attached challenge from Representative Caraway. First, per the above, we are not claiming any points associated with the Capital Area HFC. Second, any opposition was required to be received by April 1, 2011 (and withdrawn by June 1, 2011).

Best,

#### Owen C. Metz

Senior Development Associate **Dominium Development & Acquisition, LLC**2905 Northwest Blvd, Suite 150

Plymouth, MN 55441

763.354.5618 (direct) 920.210.1428 (cell) **From:** Robbye Meyer [mailto:robbye.meyer@tdhca.state.tx.us]

**Sent:** Thursday, June 09, 2011 5:54 PM

To: Metz, Owen

**Cc:** Liz Cline; Raquel Morales **Subject:** 11124 El Shaddai

Good Afternoon Owen,

In reviewing your response to the challenge to your El Shaddai application, you did not explain how the Southwest Housing Compliance Corporation would qualify as a Governmental Instrumentality from the Unit of General Local Government in the City of Dallas.

#### Robbye G. Meyer

Director of Multifamily Finance Texas Department of Housing and Community Affairs 221 E. 11th Street | Austin, TX 78701

Office: 512.475.2213 Fax: 512.475.0764

#### **About TDHCA**

The Texas Department of Housing and Community Affairs is the state agency responsible for affordable housing, community services, energy assistance, colonia housing programs, and disaster recovery housing programs. It currently administers over \$3 billion through for-profit, nonprofit, and local government partnerships to deliver local housing and community-based opportunities and assistance to Texans in need. For more information please visit <a href="https://www.tdhca.state.tx.us">www.tdhca.state.tx.us</a>.

From: <u>Liz Cline</u>
To: <u>Metz, Owen;</u>

**cc:** Raquel Morales; Huggett, Jeff; Ostrom, Patrick; JSpicer@statestreethousing.

com; Liz Cline;

Subject: RE: 11124 People"s El Shaddai-Challenge Date: Monday, May 23, 2011 2:34:49 PM

Please see the updates to the deficiency responses below in a bold blank font. Please let me know of any questions.

1. If the same source is being used for §49.9(a)(5) and §49.9(a)(26), the total amount of the source must be enough to cover both requests without counting any of the funds twice. You have requested the amount of \$12,702,930 for both items. Revise the appropriate exhibit(s).

[OCM] Please see attached and revised exhibits. In addition, please see attached and updated HAP Value calculation based on the 2010 HUD Rent Schedule. You'll see the annual amount of the subsidy used in the calculation ties to the attached rent schedule annual subsidy.

I will need to wait on the value of the remaining contract received from SWHCC before I am able to clear the deficiency.

2. Please submit a statement from SWHCC indicating the remaining value of the subsidy. Additionally, please clarify the calculation of the annual HAP rent as submitted in your calculation.

[OCM] Please see attached letter and rent schedule from SWHCC confirming the annual HAP subsidy. In addition, HUD and SWHCC have executed the HAP Contract that was previously submitted, which is a 20-year commitment by HUD & SWHCC to provide rental subsidy for People's El Shaddai apartments. While this correspondence does not explicitly specify the total value of the remaining HAP Contract, it is implicit in the 20-year term and the annual rental HAP Contract rent potential.

Pursuant to §49.9 (a)(5)(vii)-the statement regarding the remaining value of the HAP contract is required from the GI or Unit of Local Government. I have also verified with Raguel Morales.

3. The Section 8 units do not appear to be designated on the Rent Schedule in the "Other/Rental Subsidy" column. Please clarify and revise any appropriate exhibit(s).

[OCM] The cells are password protected in the rent schedule so we are unable to enter S8 in to each cell. Revised Rent Schedule received. RESOLVED.

4. Revise the Financing Narrative to include a description of the Development Based Rental Subsidy.

[OCM] The attached Development Narrative submitted with the application briefly describes the

Section 8 HAP Contract. As the HAP Contract is an operating subsidy and not a Source of funds it does not appear on the S&U Schedule and thus it doesn't appear in the Financing Narrative. RESOLVED.

Please confirm receipt of this email.

Thank you,

#### Liz Cline

Multifamily Finance Housing Specialist Texas Department of Housing and Community Affairs 221 E. 11th Street | Austin, TX 78701

Office: 512.475.3227 Fax: 512.475.1895



#### **About TDHCA**

The Texas Department of Housing and Community Affairs is the state agency responsible for affordable housing, community services, energy assistance, colonia housing programs, and disaster recovery housing programs. It currently administers over \$3 billion through for-profit, nonprofit, and local government partnerships to deliver local housing and community-based opportunities and assistance to Texans in need. For more information please visit <a href="https://www.tdhca.state.tx.us">www.tdhca.state.tx.us</a>.

**From:** Metz, Owen [mailto:ometz@dominiuminc.com]

**Sent:** Monday, May 23, 2011 12:24 PM

To: Liz Cline

**Cc:** Raquel Morales; Huggett, Jeff; Ostrom, Patrick; JSpicer@statestreethousing.com

**Subject:** RE: 11124 People's El Shaddai-Challenge

Liz,

We have received your emails and appreciate the quick response. Please see below follow-up and attachments that respond to your below questions.

Thank you - Owen

**From:** Liz Cline [mailto:liz.cline@tdhca.state.tx.us]

**Sent:** Monday, May 23, 2011 12:00 PM

To: Metz, Owen

**Cc:** Raquel Morales; Huggett, Jeff; Ostrom, Patrick; JSpicer@statestreethousing.

com; Liz Cline

Subject: RE: 11124 People's El Shaddai-Challenge

Importance: High

Please provide the following information below to complete the Challenge response for #11124 People's El Shaddai.

1. If the same source is being used for §49.9(a)(5) and §49.9(a)(26), the total amount of the source must be enough to cover both requests without counting any of the funds twice. You have requested the amount of \$12,702,930 for both items. Revise the appropriate exhibit(s).

[OCM] Please see attached and revised exhibits. In addition, please see attached and updated HAP Value calculation based on the 2010 HUD Rent Schedule. You'll see the annual amount of the subsidy used in the calculation ties to the attached rent schedule annual subsidy.

2. Please submit a statement from SWHCC indicating the remaining value of the subsidy. Additionally, please clarify the calculation of the annual HAP rent as submitted in your calculation.

[OCM] Please see attached letter and rent schedule from SWHCC confirming the annual HAP subsidy. In addition, HUD and SWHCC have executed the HAP Contract that was previously submitted, which is a 20-year commitment by HUD & SWHCC to provide rental subsidy for People's EI Shaddai apartments. While this correspondence does not explicitly specify the total value of the remaining HAP Contract, it is implicit in the 20-year term and the annual rental HAP Contract rent potential.

3. The Section 8 units do not appear to be designated on the Rent Schedule in the "Other/Rental Subsidy" column. Please clarify and revise any appropriate exhibit(s).

[OCM] The cells are password protected in the rent schedule so we are unable to enter S8 in to each cell.

4. Revise the Financing Narrative to include a description of the Development Based Rental Subsidy.

[OCM] The attached Development Narrative submitted with the application briefly describes the Section 8 HAP Contract. As the HAP Contract is an operating subsidy and not a Source of funds it does not appear on the S&U Schedule and thus it doesn't appear in the Financing Narrative.

Please confirm receipt of this email.

Thank you,

#### Liz Cline

Multifamily Finance Housing Specialist Texas Department of Housing and Community Affairs 221 E. 11th Street | Austin, TX 78701

Office: 512.475.3227 Fax: 512.475.1895



#### **About TDHCA**

The Texas Department of Housing and Community Affairs is the state agency responsible for affordable housing, community services, energy assistance, colonia housing programs, and disaster recovery housing programs. It currently administers over \$3 billion through for-profit, nonprofit, and local government partnerships to deliver local housing and community-based opportunities and assistance to Texans in need. For more information please visit <a href="https://www.tdhca.state.tx.us">www.tdhca.state.tx.us</a>.

From: Metz, Owen [mailto:ometz@dominiuminc.com]

**Sent:** Monday, May 23, 2011 9:40 AM

To: Liz Cline

Cc: Raquel Morales; Huggett, Jeff; Ostrom, Patrick; JSpicer@statestreethousing.com

Subject: RE: 11124 People's El Shaddai-Challenge

Good Morning Liz,

Please see attached response to the Challenge to application #11124, Peoples El Shaddai. If you have any questions or require additional follow-up please let me know.

Thanks – Owen

Owen C. Metz

Senior Development Associate **Dominium Development & Acquisition, LLC**2905 Northwest Blvd, Suite 150

Plymouth, MN 55441

763.354.5618 (direct) 920.210.1428 (cell) 763.249.8712 (fax)

**From:** Liz Cline [mailto:liz.cline@tdhca.state.tx.us]

**Sent:** Thursday, May 19, 2011 3:24 PM

**To:** Huggett, Jeff; Metz, Owen **Cc:** Raquel Morales; Liz Cline

Subject: 11124 People's El Shaddai-Challenge

Please see the attached challenge to application #11124, People's El Shaddai. Pursuant to §49.10(e) of the 2011 QAP, you have seven days from the date of this email to respond to this challenge. Please acknowledge receipt of the challenge. Should you have any questions please contact me directly.

Thank you,

#### Liz Cline

Multifamily Finance Housing Specialist Texas Department of Housing and Community Affairs 221 E. 11th Street | Austin, TX 78701

Office: 512.475.3227 Fax: 512.475.1895



#### **About TDHCA**

The Texas Department of Housing and Community Affairs is the state agency responsible for affordable housing, community services, energy assistance, colonia housing programs, and disaster recovery housing programs. It currently administers over \$3 billion through for-profit, nonprofit, and local government partnerships to deliver local housing and community-based opportunities and assistance to Texans in need. For more information

### 1400 Belleview, L.P.

June 15, 2011

Email to michael.gerber@tdhca.state.tx.us

Mr. Michael Gerber, Executive Director Texas Department of Housing and Community Affairs 221 East 11<sup>th</sup> Street Austin, TX 78701-2410

RE: TDHCA # 11136 – Sphinx at Lawnview – Challenge to Development Location Points.

Dear Mr. Gerber:

This letter is a challenge to the award of four points to Sphinx at Lawnview for Development Location in a High Opportunity Area. We wish to direct your attention to the following considerations:

- 1. Sphinx at Lawnview has applied for points under §49.9(a)(16)(E) of the QAP, which permits four points for being located in a high opportunity area as defined in §49.5(d)(3)(D)(i) (iii). Although the application form clearly states that evidence must be provided behind Volume 4, Tab 16 in order to qualify for the points, the application as published on the TDHCA website does not have any evidence included. The applicant checked the box to indicate that points were sought for being in a "high opportunity area" as described in §49.5(d)(3)(D), but there was no certification included as to which of the following subsections applied:
  - (i) A four story or greater Development with structural parking that is proposed to be located within one-quarter mile of existing major bus transfer centers, regional or local commuter rail transportation stations, and/or Transit Oriented Districts that are accessible to all residents including Persons with Disabilities; or
  - (ii) A Development that is proposed to be located in a census tract which has an AMGI that is higher than the AMGI of the county or place in which the census tract is located as of the first day of the Application Acceptance Period; or
  - (iii) A Development that is proposed in a census tract that has no greater than 10% poverty population according to the most recent census data (these census tracts are designated in the 2011 Housing Tax Credit Site Demographic Characteristics Report).

We believe that the Sphinx at Lawnview does not meet any of the requirements for Development Location points in a high opportunity area.

2. The Sphinx at Lawnview application does not qualify under (i) because the building elevations in Volume 3, Tab 2 of the Application (pages 96 and 97) clearly show that all buildings are only one story, as does the site plan (page 91). There also appears to be no structural parking.

1660 S Stemmons Fwy, Suite 100, Lewisville, TX 75067
Telephone: 972-221-1199 Email: 1400belleview@gmail.com

## 1400 Belleview, L.P.

Although the application claims that there will be 32 detached garage spaces, such garages do not appear to be shown on the site plan, and no architectural drawings were provided showing the garages.

- 3. The Sphinx at Lawnview application fails to qualify under (ii) because the demographic information provided behind Volume 4, Tab 18 clearly shows that the AMGI for the project's census tract (\$31,966) is **not** greater than the AMGI for Dallas County (\$49,062).
- 4. The Sphinx at Lawnview application fails to qualify under (iii) because the demographic information provided behind Volume 4, Tab 18 clearly shows that project's census tract <u>does</u> <u>not</u> have no greater than 10% poverty population. See the column entitled "Eligible for Poverty <10% Points" which indicated "No."

The application for Sphinx at Lawnview did not provide any evidence of qualification under §49.5(d)(3)(D), although the box was checked in Volume 4, Tab 16 and the points were claimed in the Applicant Self-Score. Indeed, all of the evidence needed to refute the claim of points is included within the application. For this reason, we request that the claim of points be denied.

Thank you for your consideration of this challenge.

Sincerely,

Kristian Teleki

Senior Vice President

CC: Raquel Morales – 9% Housing Tax Credit Administrator

From: Nedra Nortey
To: "Liz Cline";

cc: jay@sdcus.com; "Joseph Agumadu";

**Subject:** FW: TDHCA#11136

**Date:** Tuesday, June 28, 2011 2:22:12 PM

Attachments: <u>LawnviewAppWdLtr.pdf</u>

11136 - Sphinx at Longview-Challenge.pdf

Liz,

We will not have a response to the challenge pertaining to Sphinx at Lawnview. We have submitted our request to withdraw the application from the 2011 tax credit cycle.

Thank you,

#### Nedra Nortey



3030 LBJ Freeway, Suite 880

Dallas, TX 75234

Phone: 214-342-1400



Dallas | Houston | Austin

3800 Lincoln Plaza 500 N. Akard Street Dallas, Texas 75201-6659 Main 214.855.7500 Fax 214.855.7584 munsch.com

Direct Dial 214.855.7594 Direct Fax 214.978.4379 rvoelker@munsch.com

May 13, 2011

Robbye Meyer (via overnight & email <a href="mailto:robbye.meyer@tdhca.state.tx.us">robbye.meyer@tdhca.state.tx.us</a>)
Texas Department of Housing & Community Affairs
221 East 11th Street
Austin, Texas 78701-2410

Re:

Application Challenge – Villas of Giddings; TDHCA #11140

Dear Robbye:

This law firm has been retained by a client to present the enclosed Application Challenge to the Texas Department of Housing & Community Affairs with respect to the 2011 low income housing tax credit allocations. This Challenge is pursuant to Section 49.10(e) of the 2011 Qualified Allocation Plan.

As you will see from the enclosed detailed materials, the applicant requested points for being in a census tract where no other existing same type developments were purported to exist; however, the Reference Manual clearly indicates that a development of the same type does exist in this census tract such that the points should not be awarded.

Please consider these materials in connection with finalizing the scoring of the applications in this Region, and place these materials in the applicant's file for review by the TDHCA Board as allocations are finalized and approved.

Please feel free to call me if you have any questions.

Very truly yours.

Robert H. Voelker

c: Raquel Morales (via email Raquel.morales@tdhca.state.tx.us)

**Enclosures** 

## **Application Challenges**

# Villas of Giddings – Giddings, TX TDHCA # 11140

## <u>Volume 4 Tab 18 – Developments in Census Tracts with No Other Existing Same Type</u> <u>Developments Supported by Tax Credits (4 Points)</u>

According to page 74 of the HTC Procedures Manual, a Development is eligible for 4 points "if there are no other existing housing tax credit Developments in the census tract that serve the same population as the proposed Development". The Villas at Giddings, a proposed family development to be located in Giddings, Lee County Texas in census tract 42887980400, has claimed 4 points in this category. However, a family project supported by tax credits, Windmill Apartments, was previously awarded tax credits in this particular census tract, and according to the 2011 Housing Tax Credit Site Demographic Characteristics Report in the Reference Manual the census tract where this project is proposed in is not eligible for points in this category for family (General) projects. Therefore, Villas of Giddings should not be awarded the 4 points they have claimed in their application self score for Developments in Census Tracts with No Other Existing Same Type Developments Supported by Tax Credits. Please see Exhibit A for documentation supporting this challenge of the points claimed in Volume 4 Tab 18.

# **EXHIBIT A**

## Volume 4 Tab 18 – Previous Projects in Census Tract

- Page 74 of the HTC Procedures Manual
- HTC Site Demographic Characteristics
- Map of Census Tract for Villas of Giddings

- the location of the Development Site identified; the map must indicate the complete 11-digit census tract number.
- Provide evidence that the proposed Development is located in an Urban Core on a site where the proposed use is not prohibited by the Unit of General Local Government via ordinance or regulation.
- The proposed Development is located in a high opportunity area as identified in §49.5(d)(2)(D)(i)-(iii) of the QAP.

## Volume 4. Tab 17. (V4 T17) Economic Development Initiatives (Maximum 4 points)

Points may be awarded to Developments located in one of the following areas provided that not more than 3 Tax Credit Developments have been awarded in the area in the last 7 years, as of December 20, 2010:

- Designated State or Federal Empowerment/Enterprise Zone, Urban Enterprise Community, or Urban Enhanced Enterprise Community
  - Submit a letter and a map of the designated zone or community from a city/county official. The letter and map must:
    - Verify that the proposed Development is located within the designated zone or community; and
    - Not be older than June 20, 2010.
  - o The appropriate designation should be noted on the Volume 3, Tab 3 Site Information.
- An area that has received an award within the past three years (as of December 20, 2010) from state or federally funded economic development initiatives approved by the Department. Examples of acceptable initiatives are the Texas Capital Fund, Texas or Federal Enterprise Zone Fund, Texas Leverage Fund, Industrial Revenue Bond Program, Rural Business Enterprise Grants, Certified Development Company Loans or Grants, and broad regional transportation initiatives targeted to expanding economic development.
- An Economically Distressed Area; a Colonia; or a Difficult Development Area (DDA) as designated by the Secretary of HUD at the time of Application submission. See the 2011 Housing Tax Credits Site Demographics Characteristics Report for the qualifying census tracts.

In order to qualify for these points, the Application must include evidence of the award, provided by the funding entity, including receipt of funds to the area by evidence of a map of the designated area for such funding and documentation of the recipient of the award of funds or a letter from the entity granting such funds stating that funds were awarded in the designated area.

- Volume 4. Tab 18. (V4 T18) Developments in Census Tracts with No Other Existing Same Type Developments Supported by Tax Credits (Maximum 4 points) Provide a census tract map, indicating the full 11-digit census tract number, with the location of the Development Site identified.
  - A Development is eligible if there are no other existing housing tax credit
    Developments in the census tract that serve the same population as the proposed
    Development. Refer to the 2011 Housing Tax Credit Site Demographic
    Characteristics Report in the Reference Manual to determine the eligibility of a
    census tract, based on the population the proposed Development will serve.



#### 2011 Housing Tax Credit Site Demographic Characteristics as of February 17, 2011

#### Tract Level - Sorted by County then Tract

Tract Data Source: U.S. Census 2000

The complete tract identifier used by the Census Bursau is provided below (i.e. 48001950600). The first five digits are the state and county code. The remaining six digits are the tract code. Often in general use, only the tract code is shown with a decimal prior to the final two digits. For example, the above referenced fract would be shown as 9506.00.

Applicants may petition TDHCA to update the unit concentration data if they believe that the number of HTC units in the tract is in error. Such petition must be provided to Jason Burr via email at Jason, burr@id/hea.state, b. us or at fax at (512) 475 0784 prior to the commencement of the pre-application submission period for HTC applications. The results of such petitions will be posted on the HTC application updates portion of the website at http://www.idhca.stete.bx.us/hulfdemity/hitc/index.htm and any changes to the area designations will be e-mailed to the applicant contact e-mail addresses as listed in the application.

(1) QAP §49.9(a)(16)(A), Tract MFI > County MFI Points - If "Yes", the Application is eligible for points pursuant to this section.

(2) QAP \$49.9[e](16)(0), Developments Outside of Poverty Areas - If "Yes", the Application is eligible for points pursuant to this section.
(3) QAP \$49.9[e](18), Developments Localed in Census Tracts with No Other Same Type HTC Developments - if Development proposes to serve General populations - column says "Yes", the Application is eligible for points pursuant to this section.

(4) OAP §49.9(a)(18), Developments Located in Census Trects with No Other Same Type HTC Developments - If Development proposes to serve Elderly populations - column says "Yes", the

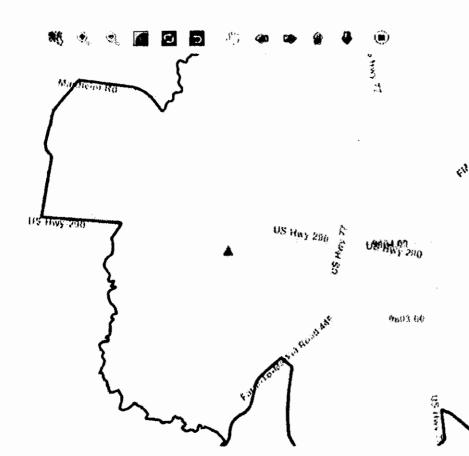
Application is eligible for points pursuant to this section.

(5) QAP \$49.9(a)(18), Developments Located in Census Tracts with No Other Same Type HTC Developments - If Development proposes to serve Inlergenerational populations - column says "Yes", the Application is eligible for points pursuant to this section.

(6) QAP Ineligibility Hem 49.8(2)(C): If "Yes", New Construction Applications are ineligible for Housing Tax Credits unless the Applicant submits to the Department an approval of the Development referencing this rule in the form of a resolution from the Governing Body of the appropriate municipality or county containing the Development by the required deadlines outlined in the QAP.

(7) For QAP ineligibility Item 49.5(d)(1), if "Yes", Application is ineligible for the 30% Eligible Basis Increase. (February 17, 2011 Version)

Trect ID Coun		2000 County Median Farmy Income Eighe for §49.9(a)(16)(A) Tract MF1 > County MF1 Points (1)	2000 Tract Population	2000 Tract Poverty Population Eligible for Poverty < 10% Points? (2)	Eligible for \$49.9(a)(18)? If proposed to serve General (3)	Eligible for §49.9(a)(15)? If proposed to serve Erderly (4)	Etgible for §49.9(a)(18)? If proposed to serve intergenerational (5)	neligible Tract? (6)	neigibe For 30% Basis Increase? (7)	HTC Units/Occupied Housing Unit
48287960400 Les	38024	42073 No	5778	767 No	No	'Yes	No	·No	No	1.31%



2009 Information			
Street Address	298 OAKBEND LN		
City Name	GIDDINGS		
State Abbr	rx		
Zip Code	78942		
MSA/MD Code	NA		
State Code	[48		
County Code	[287		
Tract Code	9804.00		

Get Census Demographic

Print Map

Legend
Highway
Tract
Street

Note: Click the map - Re-center Map



3333 Lee Parkway, Tenth Floor Dallas, Texas 75219 Telephone 214.780.1400 Facsimile 214.780.1401 www.shacklaw.net

John C. Shackelford
Also Admitted in Florida and
Georgia
Direct 214.780.1414
ishack@shacklaw.net

May 25, 2011

Via Email

Robbye G. Meyer Director of Multifamily Finance Texas Department of Housing and Community Affairs 221 E. 11<sup>th</sup> Street Austin, TX 78701

RE: Response to Application Challenge; Villas of Giddings; TDHCA No. 11140

Our File No. 50449.1

Dear Ms. Meyer:

This law firm represents GS Old Denton Housing, LP ("Owner") and I have been requested by Kelly Garrett to respond to the challenge made by Robert H. Voelker on May 13, 2011 regarding Villas of Giddings ("Project").

Mr. Voelker challenges the eligibility of the Project to receive 4 points for being a development in a census tract with no other existing same type developments supported by tax credits. To support his challenge, Mr. Voelker cites the language from page 74 of the HTC Procedures Manual which provides, "A Development is eligible if there are no other existing housing tax credit Developments in the census tract that serves the same population as the proposed Development." No one disputes that the Project is a proposed family development to be located in Giddings, Lee County, Texas, in census tract 42887980400 and that there is an existing family project supported by tax credits allocated in 2001 known as Windmill Apartments (herein so called) located in the same census tract.

It is the position of Owner that Mr. Voelker has mistakenly interpreted the following language "same population as the proposed Development." His interpretation is overly broad and conveniently compromises the meaning of the words "same population" to a definition that would prohibit <u>any</u> family development regardless of the actual population served, with its own particular and distinguishable characteristics, from being eligible for the 4 points given for a development in this category.

The Project contemplated is a single-family project consisting of solely three and four bedroom houses. The population that will be served by the Project will be families comprised by several persons and thus constituting a larger family unit and necessitating their need for a three bedroom or four bedroom house. In contrast, the Windmill Apartments is an apartment complex Ms. Robbye Meyer May 25, 2011 – Page 2

comprised of only one and two bedroom units. The population served by Windmill Apartments is dramatically different from the population that will be served by the Project. The limited number of bedrooms clearly mandates a population served that consists of much smaller family units.

It is our position that the Project and the Windmill Apartments do <u>not</u> serve the "same population", and to claim otherwise is grossly overgeneralizing the nature of each development.

As you know, a Deficiency Notice was sent to Owner on April 12, 2011 and this issue was cited as a deficiency. Owner responded to the Deficiency Notice on April 14, 2011 and the Department has taken no further action with respect to Owner's application for the Project. I am hopeful upon further review of this matter that you and Raquel Morales will conclude that the Project and the Windmill Apartments do not serve the "same population" and therefore the Project is eligible for receiving 4 points for being in a census tract with no other existing same type developments supported by tax credits.

Thank you for your consideration in this matter.

Very truly yours,

John C. Shacke ford

JCS/klm

cc: Raquel Morales (via email)

Kelly Garrett (via email) Dru Childre (via email)



3800 Lincoln Plaza 500 N. Akard Street Dallas, Texas 75201-6659 Main 214.855.7500 Fax 214.855.7584 munsch.com

Direct Dial 214.855.7594 Direct Fax 214.978.4379 rvoelker@munsch.com

June 15, 2011

Robbye Meyer (via overnight & email <a href="mailto:robbye.meyer@tdhca.state.tx.us">robbye.meyer@tdhca.state.tx.us</a>)
Texas Department of Housing & Community Affairs
221 East 11th Street
Austin. Texas 78701-2410

Re: Additional Application Challenge – Villas of Giddings; TDHCA #11140

Dear Robbye:

This law firm has been retained by a client to present the enclosed <u>additional</u> Application Challenge to the Texas Department of Housing & Community Affairs with respect to the 2011 low income housing tax credit allocations. This Challenge is pursuant to Section 49.10(e) of the 2011 Qualified Allocation Plan.

As you will see from the enclosed detailed materials, the applicant stated that it would receive HOME funds with a match. However, the source of the matching funds was not identified, no firm commitment for such matching funds was provided, and the apparent source of the match is probably ineligible under the HOME Procedures Manual.

Please consider these materials in connection with finalizing the scoring of the applications in this Region, and place these materials in the applicant's file for review by the TDHCA Board as allocations are finalized and approved.

Please feel free to call me if you have any questions.

Very truly yours,

Robert H. Voelker

c: Raquel Morales (via email Raquel.morales@tdhca.state.tx.us)

Enclosures

### Giddings Challenge II

The LIHTC application submitted by GS Old Denton Housing, L.P. for Villas of Giddings (application #11140) lists HOME Funds as a source and has included a HOME Funds request as part of their LIHTC application. As part of the HOME program requirements (Per the HOME Program Rule at 10 TAC Chapter §53.80), a Match equal to 2% of the HOME award must be provided and Volume 7 TAB 8 MATCHING FUNDS form must be completed and included in the original application to be considered for an award of HOME funds. The required MATCHING FUNDS form provided by TDHCA directs the applicant to "indicate the amount of Match funds provided and the source". As you can see in the VOLUME 7 TAB 8 MATCHING Funds form from the Villas of Giddings original Application (attached as Exhibit A), the form shows that \$36,000 in donated services (namely donated site preparation) will be provided to the project, however, the applicant has not provided the source of the matching funds as required. Furthermore, the VOLUME 7 TAB 8 instructions direct the applicant to "provide supporting documentation" of the matching funds "in the form of firm commitments from the source of the matching funds", yet there was no firm commitment from the fund provider included in the Villas of Giddings application as required. Also, as the donated match is construction related (site preparation), it seems as there is an identity of interest between the match provider who would donate the services and the development owner, as Kelly Garrett is listed as principal of both the project's general contractor (GS Housing Construction, L.P.), as well as the development owner (GS Old Denton Housing, L.P.). Per the Match guidance (page 2 of 32 of the HOME Procedures Manual) if "a construction company (donating sitework) is owned by an individual who is also the owner of the general partner of the partnership that will own and benefit from the development" the donation "would not be considered eligible Match". Without the required match, the application for Villas of Giddings is an incomplete HOME fund application, and per page 5 of 32 of the Application Submission Procedures Manual "Incomplete Applications or improperly bound HOME Applications will not be accepted".

#### MF RCV'D Wed 6/15/2011 10:43 AM

#### **Application Submission Procedures Manual**

The Texas Department of Housing and Community Affairs' (the Department) Application Submission Procedures Manual (ASPM) sets forth the basic information needed for filing a Multifamily Development application. This document is meant to serve only as a complementary guide on how to put the Application together. Applicants are encouraged to familiarize themselves with all of the applicable state and federal rules that govern the programs they are applying for.

The Application consists of two parts: electronic submission and unbound items. A complete Volume I, II, III and VII must be submitted (unless an application qualifies for the Abbreviated Application process), as described in this section, for each proposed HOME Development. Incomplete Applications or improperly bound HOME Applications will not be accepted. Other Volumes may be required if an application is also being submitted for other Department programs.

Electronic Submission of the Uniform Application (Volume I, Volume II and VII) must be completed in the manner described in the Application Submission Procedures Manual (ASPM).

Exhibits shown in *italics* are forms, templates or reference material included on the Department's website and in the Application. Other forms, templates and reference materials required to complete the Application are:

- 1. "2011 Uniform Application" Will be referred to as "Uniform Application" in the ASPM. Link found at <a href="http://www.tdhca.state.tx.us/multifamily/applications.htm">http://www.tdhca.state.tx.us/multifamily/applications.htm</a>.
- 2. "2011 Reference Manual Items" Will be referred to as "*Reference Manual*" in this ASPM. Link found at <a href="http://www.tdhca.state.tx.us/multifamily/applications.htm">http://www.tdhca.state.tx.us/multifamily/applications.htm</a>.
- 3. "2011 Real Estate Analysis Rules and Guidelines (PDF)" Will be referred to as "REA Rules" in the ASPM. Link found at <a href="http://www.tdhca.state.tx.us/rea/">http://www.tdhca.state.tx.us/rea/</a>.

#### Non-Federal, Below-Market Financing

Below-market interest rate financing can be used toward HOME MFD applicants' Match obligation. For HOME MFD developments, the market interest rate is defined as the yield on 10-year Treasury notes on the date of application submittal, plus 300 basis points. For example, the 10-year Treasury yield on 11/10/2010 was 2.65%; for an application submitted on this date, the market interest rate would be 5.65%.

In order to calculate Match contributions when below-market financing is utilized, the net present value (NPV) of the interest savings should be calculated, using the market interest rate as the discount rate.

#### Example:

Texas Development Co. received a financing commitment from a non-profit lender to assist in its HOME deal. Texas Development Co. agreed to borrow \$100,000 at 4% interest, with a 30 year term and 30 year amortization. They then submitted a complete HOME MFD application on 11/10/2010. The steps Texas Development Co. should take to calculate their Match contribution from this below-market financing are below:

Loan Amount	\$100,000
Monthly Payment at Market Interest Rate (5.65%)	\$577.24
Monthly Payment at Below-Market Rate (4%)	\$477.42
Interest Savings (per month)	\$99.82
NPV (360 months, 5.65% discount rate)	\$17,292.85

Texas Development Co. can claim \$17,292.85 in Match contribution from its below-market financing commitment.

#### **Property Tax Abatements**

Match stemming from property tax abatements should be calculated according to the net present value of the taxes foregone by the taxing entity. The discount rate used will be the yield on the Treasury notes with a maturity closest to the number of years the tax abatement is in effect.

#### Example:

Texas Development Co. also received a 10-year property tax abatement from the local appraisal district. The tax abatement will be for \$5,000 per year. The yield on 10-year Treasury notes on 11/10/2010 (Texas Development Co.'s date of application submittal) was 2.65%. Texas Development Co. should calculate Match from the property tax abatement as follows:

Annual Tax Abatement	\$5,000
Term	10 years
Discount Rate (10-year Treasury yield)	2.65%
Net Present Value	\$43,423.07

Texas Development Co.'s eligible match from its property tax abatement is \$43,423.07.

#### **Donated Services**

Donated services such as those provided by a general contractor, subcontractor or architect (among other service providers) can be considered eligible Match. However, a principal of the contractor, subcontractor, or architect providing the contribution cannot be related to the development owner or member of the development owner.

In order to document this Match in the application, the Applicant must submit, at a minimum, a signed letter from the company committing to provide the Match identifying the value of the donated services that are being committed. Once an award is made, this Match must be documented in a formal service agreement or contractor/subcontractor agreement.

#### Example:

A construction company is willing to donate \$50,000 in sitework to the HOME assisted project. This sitework will be done by the employees of the construction company. The construction company is owned by an individual who is also the owner of the general partner of the partnership that will own and benefit from the development.

Under this scenario, the \$50,000 donation would not be considered eligible Match.

#### **VOLUME 7 TAB 8 MATCHING FUNDS**

Per the HOME Program Rule at 10 TAC §53.80, Match equal to 2% of the HOME award must be provided (except applications awarded under Persons with Disabilities Set-Aside or applications financed with USDA 515 funds). To the extent that Match in the amount of 5% of the HOME award is provided, the interest rate may be adjusted to as low as 0%; otherwise, the interest rate will be as low as 2%.

Indicate the amount of Match funds provided and the source in the appropriate spaces in the table below. Provide supporting documentation in the form of firm commitments from the source of the matching funds. If a property tax abatement is pledged as Match, include a letter from the appropriate appraisal district documenting a specific cash value and duration for the abatement.

TYPE OF MATCH PLEDGED	Pledged Amount	Source of Funds
Non-Federal Grants	\$	
Waived, foregone or deferred fees and charges (ex: debris removal and container fees, tap fees, building permits, other mandatory fees charged by the local municipality) CANNOT INCLUDE DEVELOPER FEES	\$	
Below-Market Financing**	\$	
Property Tax Abatement**	\$	
Donated Non-Professional Labor	\$	
Donated Professional Labor	\$	
Non-Federally Funded Infrastructure	\$	
Rental Value of Donated Use of Site Preparation or Construction Equipment	\$	
Donated Construction Materials	\$	
Donated Site Preparation	\$ 36,000	
Donated Demolition Services	\$	
Donated Real Property	\$	
Total Value of Match Pledged:	\$ 36,000	
Percentage of Project Funds to be Matched (Total Value of Match /Project Funds Requested)	%2.0	

<sup>\*</sup>Generally, a related party contribution to the development is not considered eligible Match. Please contact the Department for specific examples that are not provided in the following guidance.

<sup>\*\*</sup>See following page for additional guidance and examples.

#### Villas of Giddings GS Old Denton Housing, LP

#### **Appeal Request**

June 24, 2011

Via Email

Robbye G. Meyer Director of Multifamily Finance Texas Department of Housing and Community Affairs 221 E. 11<sup>th</sup> Street Austin, TX 78701

RE: Response to Application Challenge dated June 15, 2011; Villas of Giddings; TDHCA No. 11140

Dear Ms. Meyer:

This letter is a response to the challenge made by Robert H. Voelker on June 15, 2011 regarding Villas of Giddings ("Project").

Mr. Voelker challenges the Source of Funds being pledged in the Volume 7, Tab 8 Matching Funds section of the HOME Application and whether the Source is considered eligible. The Pledge Amount submitted as a match is indicated as \$36,000 coming from a Donated Site Preparation pledge. The Source of this match is from Bonner Carrington Construction which will be a non-related, 3<sup>rd</sup>-Party, subcontractor to be used during the construction period of the development and there is no conflict of interest between parties which designates the Source and its Pledge Amount to be an eligible Match.

Mr. Voelker is also challenging the completeness of the HOME Application stating that a firm commitment from the source of funds needs to be provided. Not submitting a firm commitment from the source provider was an oversight by the Applicant and is something that can be submitted as a deficiency request during the HOME Application review process. The HOME Application review process is separate from the TDHCA 9% Application review process and only takes place in the event of Tax Credits being recommended or awarded. The TDHCA 9% Application review process should not and is not dependent upon the HOME Application review.

The Applicant appreciates the Challenge process that the QAP offers but feels that this specific Challenge being submitted is in-valid and would appreciate Staffs concurrence.

Thank you for your consideration in this matter

Yours truly,

Dru Childre

Authorized Representative

cc:

Raquel Morales (via email) Jeff Spicer (via email) Kelly Garrett (via email)

3333 Lee Parkway, Tenth Floor Dallas, Texas 75219 Telephone 214.780.1400 Facsimile 214.780.1401 www.shacklaw.net

John C. Shackelford Also Admitted in Florida and Georgia Direct 214.780.1414 jshack@shacklaw.net

June 15, 2011

Ms. Robbye Meyer
Director of Multifamily Programs
Texas Department of Housing
& Community Affairs
221 E. 11<sup>th</sup> Street
Austin, Texas 78701

Re: Application Challenge - The Grove at Elm Park; TDHCA #11163 (the

"Development")

Dear Ms. Meyer:

This law firm has been retained to provide this Application Challenge, in accordance with Section 49.10(e) of the 2011 Qualified Action Plan (the "QAP"), for points awarded with respect to The Grove at Elm Park 2011 low income housing tax credit application (the "Application").

Volume 4, Tab 13 of the Application, a copy of which is attached hereto as Exhibit A, claims 3 points under Section 49.9(a)(13)(D) of the QAP as a new construction development proposed to be located in an area that is part of a Community Revitalization Plan. (See Exhibit B). In support of this position, the Application includes a letter from Tom Martin, Mayor of City of Lubbock, which states that the City of Lubbock's Consolidated Plan serves as a Community Revitalization Plan, and that the Development is within the area covered by the Community Revitalization Plan. Per our review of the 2009-2013 Consolidated Plan of the City of Lubbock (the "Lubbock Consolidated Plan"), as currently implemented by the City of Lubbock's 2010-2011 Annual Action Plan (the "Lubbock Action Plan"), the Development is not located within an area covered by a Community Revitalization Plan and does not meet the definitional requirements to claim 3 points under Section 49.9(a)(13)(D) of the QAP for the following reasons:

## I. The Lubbock Consolidated Plan Does Not Qualify as a Community Revitalization Plan

The Lubbock Consolidated Plan, on its own, does not implement its objectives nor does it specifically target areas for revitalization and, therefore, does not meet the definition of a Community Revitalization Plan.

The QAP defines a Community Revitalization Plan as "A published document under any name, approved and adopted by the local Governing Body or, if the Governing Body has lawfully assigned responsibility for oversight of communication or activities to a body created or sponsored by that Governing Body, the vote of the Governing Body so designated, by ordinance, resolution, or vote that targets specific geographic areas for revitalization and development of residential developments."

The Lubbock Consolidated Plan, prepared in accordance with the U.S. Department of Housing and Urban Development ("HUD") regulations, identifies the housing and community development needs and priorities of the City of Lubbock (the "City") and sets out long-term goals and develops a strategic blueprint for the City to best meet such needs. As part of its strategy, the Lubbock Consolidated Plan sets forth parameters by which areas are to be targeted for revitalization by providing (a) that the City will direct assistance to low to moderate income Block Groups in the City, (b) proposed CDBG Target Areas (See Exhibit C), and (c) that to the extent specific geographic areas have greater needs than other areas in the City, such areas will receive a larger proportionate share of funding. Still, the Lubbock Consolidated Plan only provides proposed target areas and parameters to select the areas to be revitalized. It does not specify geographic areas to be revitalized and developed for residential developments and, accordingly, does not meet the definition of a Community Revitalization Plan under the QAP.

Furthermore, the mere fact that the Development is located in the City and the Lubbock Consolidated Plan's objectives are the objectives of the entire City does not qualify the Development for the points under Section 49.9(a)(13)(D) of the QAP. Such rationale would undermine the purpose of the points awarded under Section 49.9(a)(13)(D) of the QAP. HUD requires every city to prepare a consolidated plan if it chooses to participate in the Community Development Block Grant, HOME Investment Partnerships or Emergency Shelter Grant and Housing Opportunities for Persons with AIDS programs. If a city's broadly written HUD mandated consolidated plan constituted a Community Revitalization Plan under the QAP, then every development located in a city with a consolidated plan would automatically qualify for these points when the clear intent is to reward only those developments located in the areas specifically targeted to be revitalized.

# II. Development Not Located in a Revitalization Area Under the Lubbock Consolidated Plan

Assuming, in arguendo, the Lubbock Consolidated Plan constitutes a Community Revitalization Plan under the QAP, the Application still does not qualify for the points under Section 49.9(a)(13)(D) of the QAP because the location of the Development

identified in the Application is not located in the proposed CDBG Target Areas identified in the Lubbock Consolidated Plan.

To claim the points under Section 49.9(a)(13)(D) of the QAP, the Development for new construction must be located in an area that is part of a plan that targets specific geographic areas for revitalization and development of residential developments. The location of the Development identified in the Application is at the southwest corner of the intersection of 34<sup>th</sup> Street and Milwaukee Avenue (See Exhibit D), which is not located within the specific geographic areas designated for revitalization and development of residential developments under the Lubbock Consolidated Plan. Moreover, the Development is not even located in the areas proposed as CDBG Target Areas under the Lubbock Consolidated Plan (See Exhibit C).

With the Development <u>not</u> located in an area under the Lubbock Consolidated Plan that targets specific geographic areas for revitalization and development of residential developments, then assuming, *in arguendo*, that the Lubbock Consolidated Plan constitutes a Community Revitalization Plan, the Development still does not qualify for the points under Section 49.9(a)(13)(D) of the QAP.

#### III. Development Not Located in Revitalization Area Under the Lubbock Action Plan

As required annually by HUD, a consolidated plan is implemented only by an action plan adopted by the local governing body which identifies the resources that will be used in the upcoming year to address the consolidated plan's priority objectives and includes the geographic areas assistance will be directed during the ensuing program year.

The Lubbock Consolidated Plan, together with the Lubbock Action Plan, constitute a Community Revitalization Plan under the QAP. The Lubbock Action Plan is the document that implements the broad policies set forth in the Lubbock Consolidated Plan. The Lubbock Action Plan specifies both where the funds go and the areas targeted for revitalization. The current target areas and eligible areas set forth in the Lubbock Action Plan are identified in Exhibit E attached hereto.

The Development is not only outside the broader area designated in the Lubbock Consolidated Plan as above stated in Section II., but it is clearly and unquestionably outside the current target areas and eligible areas set forth in the Lubbock Action Plan. The Grove at Elm Park is located at the southwest corner of the intersection of 34<sup>th</sup> Street and Milwaukee Avenue, in the western portion of the City (See Exhibit D). According to the Lubbock Action Plan, the CDBG Eligible Area identified in the Lubbock Action Plan includes only the northwest corner of the intersection of 34<sup>th</sup> Street and Milwaukee Avenue, and not the other 3 corners of the intersection. Furthermore, the location of the

Grove at Elm Park is not located in any of the CDBG Target Areas set forth in the Lubbock Action Plan.

To summarize this argument, the Lubbock Action Plan, together with the Lubbock Consolidated Plan, does constitute a Community Revitalization Plan, but the Development is not located within the boundaries of the area targeted in the Lubbock Action Plan.

#### IV. No Evidence of Ordinance, Resolution or Specific Vote Included in the Application

Pursuant to the instructions in the 2011 low income housing tax credit application, to claim the points under Section 49.9(a)(13)(D) of the QAP the applicant could submit, "A letter from the Appropriate Local Official stating there is a Community Revitalization Plan in effect and the Development is within the area covered by the plan." (See Exhibit A). In addition, Page 72 of the 2011 HTC Procedure Manual requires "evidence that the Community Revitalization Plan has been adopted by the local Governing Body by ordinance, resolution or specific vote." (See Exhibit F). No such ordinance, resolution or specific vote was included in the Application.

Although the letter from the Appropriate Local Official was included in the Application, evidence that the Community Revitalization Plan has been adopted by the local Governing Body by ordinance, resolution or specific vote has not be included in the Application (See Exhibit A). Failure to include evidence that the Community Revitalization Plan has been adopted by the local Governing Body by ordinance, resolution or specific vote in the application is not an administrative deficiency that can be cured. Pursuant to Section 49.7(a)(2) of the QAP, "For exhibits and other information required under §49.9 of this chapter (relating to Selection Criteria) not originally submitted in the Application (i.e. Community Revitalization Plan or letter from Appropriate Local Official missing entirely from the Applicant's Self Scoring Form." (See Exhibit G).

Since no evidence that an ordinance, resolution or specific vote approving the Community Revitalization Plan was included in the Application, we further request that the 3 points awarded under the Application in relation to Section 49.9(a)(13)(D) of the QAP be deducted.

For the foregoing reasons, we respectfully request the 3 points awarded under the Application with regard to Section 49.9(a)(13)(D) of the QAP be deducted.

Should you have any questions, please do not hesitate to contact me at (214) 780-1414 or jshack@shacklaw.net.

Sincerely,

John C. Shackelford, Esq.

cc: Raquel Morales

#### Exhibit A

# Volume Four

# Tab 13

Community Revitalization, Historic Preservation, or Rehabilitation

#### Volume 4, Tab 13

#### COMMUNITY REVITALIZATION or HISTORIC PRESERVATION (§49.9(a)(13))


The Application proposes:
Community Revitalization- the Development includes the use of an Existing Residential Development and proposes any Rehabilitation or any Reconstruction that is part of a Community Revitalization Plan. (§42(m)(1)(C)(iii))  Evidence to be provided to satisfy this requirement:
Volume 2, Tab 1, Part B- 2011 Existing Residential Development Certification Form is present in Volume 2, and is fully executed.
AND
A letter from the Appropriate Local Official stating there is a Community Revitalization Plan in effect and the Development is within the area covered by the plan.
If the Applicant is unable to obtain a letter from an Appropriate Local Official, then the following must be provided:
If the Community Revitalization Plan has specific boundaries, a copy of the Plan adopted by the jurisdiction or its designee and a map showing that the Development is within the area covered by the Community Revitalization Plan.
Historic Preservation - The Development includes the use of an existing building that is designated as historic by a federal or state Entity and proposes Rehabilitation (including Reconstruction) or Adaptive Reuse.
Evidence to be provided includes:
The Development includes* the use of an existing building that is designated as historic by a federal or state entity and proposes Rehabilitation (including reconstruction) or Adaptive Reuse.
Proof of the historic designation from the appropriate Governmental Body is included.
Letter from the Texas Historical Commission indicating the effect of the proposed rehabilitation on historical structure is included.
*The Development itself must have the designation; points in this subparagraph are not available for Developments simply located within historic districts or areas that do not have a designation on the building. The Development must include the historic building.
Rehabilitation - Application proposes to build solely Rehabilitation.
Reconstruction - Application proposes to build solely Reconstruction.
Adaptive Reuse - Application proposes to build solely Adaptive Reuse.
New Construction - the Development is New Construction and is proposed to be located in an area that is part of a Community Revitalization Plan.
Evidence to be provided includes one of the following:
Evidence to be provided to satisfy this requirement:
x A letter from the Appropriate Local Official stating there is a Community Revitalization Plan in effect and the Development is within the area covered by the plan.
If the Applicant is unable to obtain a letter from an Appropriate Local Official, then the following must be provided:



showing that the Development is within the area covered by the Community Revitalization Plan.

REMEMBER TO PLACE YOUR EVIDENCE BEHIND THIS FORM

If the Community Revitalization Plan has specific boundaries, a copy of the Plan adopted by the jurisdiction or its designee and a map



Tom Martin \* Mayor

### Certification of Consistency with City of Lubbock Community Revitalization Plan

February 7, 2011

Ms. Raquel Morales 9% Housing Tax Credit Administrator Texas Department of Housing and Community Affairs P.O. Box 13941 Austin, Texas 78711-3941

I, Tom Martin, Mayor of the City of Lubbock and authorized to act on behalf of the City, certify that the housing development activities proposed by **The Villas at Tuscany**, are consistent with and located within the boundaries covered by the city's concerted Community Revitalization Plan currently in effect, namely the Consolidated Plan.

The Villas at Tuscany is located south of 66<sup>th</sup> Street, between Iola Avenue and Milwaukee Avenue, in the City of Lubbock, Lubbock County, Texas. The proposed 2011 LIHTC Application for The Villas at Tuscany, contributes to the revitalization objectives of the Consolidated Plan.

Signed on this the 8th day of February 2011.

Tom Martin, Mayor

Exhibit B

- schools, charter schools and depending on how characterized could include day care centers; a PTA or PTO would qualify. Should an Applicant elect this option and the Application receives letters in opposition, then 2 points will be subtracted from the score for each letter in opposition, provided that the letter is from an organization serving the community.
- (B) An Application may receive 6 points for a letter of support, from a property owners association created for a master planned community whose boundaries include the Development Site that does not meet the requirements of a Neighborhood Organization for points under paragraph (2) of this subsection.
- (C) An Application may receive 6 points for a letter of support from a Special Management District, whose boundaries, as of the Full Application Delivery Date as identified in \$49.3 of this chapter, include the Development Site and for which there is not a Neighborhood Organization on record with the county or state.
- (12) Housing Needs Characteristics. (\$42(m)(1)(C)(ii)) Applications may qualify to receive up to 6 points (if the Development Site is located in a Place with a certain Affordable Housing Need Score). Each Application may receive a score if correctly requested in the Self Score form based on objective measures of housing need in the Place where the Development is located. This Affordable Housing Need Score for each Place will be published in the 2011 Site Demographic Characteristics Report. For purposes of this item a Place is defined as the geographic area contained within the boundaries of:
  - (A) An incorporated place; or
  - (B) Census Designated Place (CDP) as established by the U.S. Census Bureau for the most recent Decennial Census. For Developments located outside the boundaries of an incorporated place or CDP, the Development shall take up the Place characteristics of the incorporated place or CDP whose boundary is nearest to the Development Site.
- (13) Community Revitalization, (\$42(m)(1)(C)(iii)) Historic Preservation or Rehabilitation. Applications may qualify to receive 6 points under subparagraphs (A) (C) of this paragraph or 3 points under subparagraph (D) of this paragraph.
  - (A) The Development includes the use of an Existing Residential Development and proposes any Rehabilitation or any Reconstruction that is part of a Community Revitalization Plan. Evidence of the Community Revitalization Plan must be in the form of a letter from the Appropriate Local Official stating there is a Community Revitalization Plan in effect and the Development is within the area covered by the plan or only if the Community Revitalization Plan has specific boundaries, a copy of the plan, adopted by the jurisdiction or its designee and a map showing that the Development is within the area covered by the Community Revitalization Plan; or
  - (B) The Development includes the use of an existing building that is designated as historic by a federal or state Entity and proposes Rehabilitation (including Reconstruction) or Adaptive Reuse. The Development itself must have the designation; points in this subparagraph are not available for Developments simply located within historic districts or areas that do not have a designation on the building. The Development must include the historic building. Evidence will include proof of the historic designation from the appropriate Governmental Entity.
  - (C) Rehabilitation (includes Reconstruction). Applications proposing to build solely Rehabilitation (excluding New Construction of non-residential buildings), solely Reconstruction (excluding New Construction of non-residential buildings), or solely Adaptive Reuse;
  - (D) The Development is New Construction and is proposed to be located in an area that is part of a Community Revitalization Plan (3 points).
  - (14) Pre-application Participation Incentive Points. (\$2306.6704) Applicants that submitted a pre-application during the Pre-Application Acceptance Period and meet the requirements

#### Exhibit C

#### City of Lubbock

Exhibit VI-3. CDBG Target Areas, City of Lubbock, 2009-2013





P.O. Box 2000 1625 13th Street (Room 107) Lubbock, TX 79457



Source: City of Lubbock.

2. Geographic allocation. The City's primary method of allocating CDBG dollars is to assist low- to moderate-income and special needs populations.

To the extent that specific geographic areas have greater needs than other areas in the City and/or if service and housing organizations are located in certain areas, they will receive a larger proportionate share of the funding. For street and sidewalk improvements, the City will focus on the geographic areas where street, sidewalks, curb cuts and related ADA accommodations are lacking. Finally, to provide affordable single-family housing, the City's dollars will be allocated in areas of new development where affordable housing is lacking and/or infill areas that can accommodate affordable housing.

3. Obstacles to meeting underserved needs. The primary obstacle to meeting underserved needs is insufficient financial resources and operating funds. The City will pursue all potential funding resources and funding applications for other resources from other agencies will be supported. Funding resources will continue to be leveraged when possible by the City. When appropriate, funds provided to projects and programs will be in the form of loans and repayments will revolve to serve the greatest possible number of households over time.

#### Exhibit D

# Volume Two

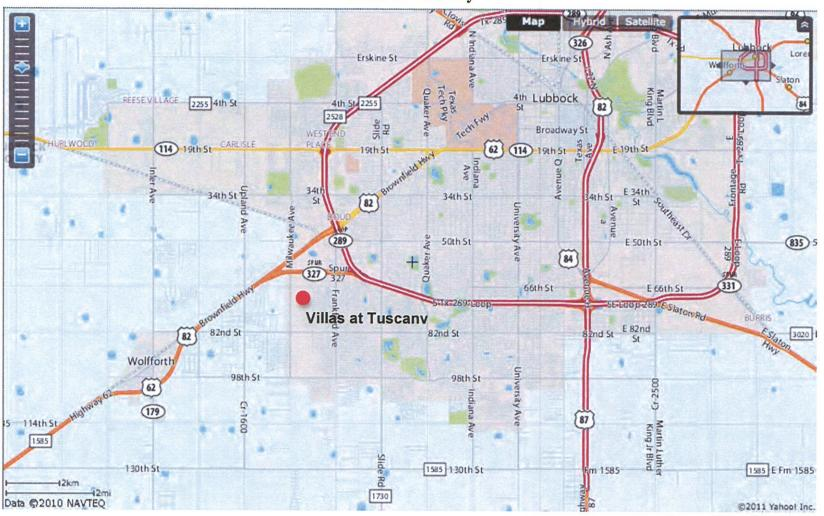
## Tab 1

Part C: Development Location in relation to Entire City

Map indicating the following within two miles of the site:

- Existing HTC or other affordable housing projects
- Retail Centers
- Medical Complexes
- Recreational Facilities
- > Educational Facilities
- ➤ Large Scale Employment Centers
- Public Transportation Stop Closest to the Site
- Census Tracts

Vol 2 Tab 1 Part C: Development in Relation to City Villas at Tuscany



Source: Yahoo Maps

182 Target, Ross, and other retail Cracker Barrel 04088 fam Best Buy and Movie Theater South Plains Mall Sonic and retail 07423 fam Oakridge Elem Villas at Tuscany 289 White side Elem Walgreens ut and Sonic CVS and food Crestview Elem Lakeridge Primary Health Center businesses Burger King Walmart Ruler Line Path Measure the distance between two points on the ground Length: 2.00 Miles \* Image U.S. Geological Survey © 2010 Google 90.02 degrees Heading: Mouse Navigation Save Clear Imagery Date: 1/31/2009 29 1991

V2 T1 PC: Villas at Tuscany Facilities Map

Source: Google Earth

#### Census Tract Map The Villas at Tuscany 48303001707

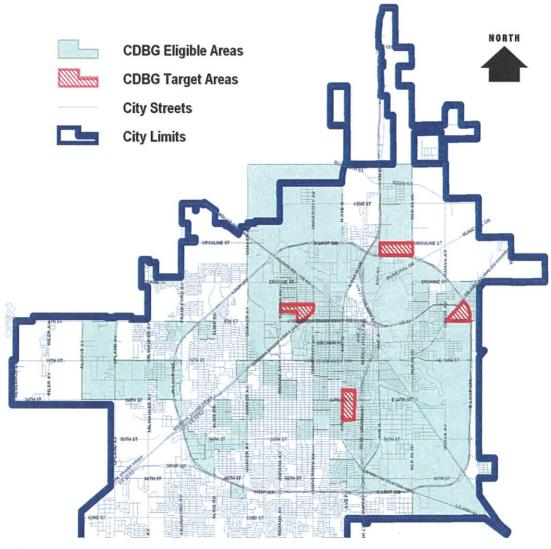


Source: 2000 US Census

#### Exhibit E

Clearance, Demolition	20 Units	4 Units
Senior and Handicapped Services	125 Persons	25 Persons
Youth Services	250 Persons	50 Persons
Transportation Services	1000 Disabled Persons	200 Disabled Persons
Child Care Services	375 Persons	75 Persons
Health and Dental Care Services	250 Persons	50 Persons
Interim Assistance	25 Persons	5 Persons
Code Enforcement	2500 Persons	500 Persons
Section 108 Loan Payments	N/A	N/A

In keeping with the Consolidated Plan goals the majority of activities will be conducted in areas of higher low-mod household concentration as specified in the Consolidated Plan. The target areas are within the CDBG eligible areas as indicated on the map below.



**Funding Summary** 

#### Exhibit F

#### 2011 HTC Procedures Manual

#### Volume 4, Tab 13, (V4 T13) Community Revitalization, Historic Preservation or Rehabilitation (Maximum 6 points)

- Volume 2, Tab 1, Part B- 2011 Existing Residential Development Certification Form must be present in Volume 2, and must be fully executed.
  - Community Revitalization
    - Submit a letter from the Appropriate Local Official stating that the Development Site is located within the area covered by the Community Revitalization Plan; or
    - Only if the Community Revitalization Plan has specific boundaries, a copy
      of the plan, adopted by the jurisdiction or its designee and a map showing
      that the Development is within the area covered by the Community
      Revitalization Plan.
    - Submit evidence that the Community Revitalization Plan has been adopted by the local Governing Body by ordinance, resolution or specific vote.

#### Historic Preservation

Developments proposing Rehabilitation (including Reconstruction) or Adaptive Reuse, which include the use of an existing building that is designated as historic by a federal or state Entity.

- The historic building itself must be part of the Development; points in this subparagraph are not available for Developments simply located within historic districts or areas that do not have a designation on the building. The Development must include the historic building.
- Submit proof of the historic designation from the appropriate Governmental Entity. As a resource, information regarding state and federal historic designations can be printed from the following site: <a href="http://atlas.thc.state.tx.us/index.asp">http://atlas.thc.state.tx.us/index.asp</a>.
- Developments proposing solely Rehabilitation (includes Reconstruction), solely Reconstruction or solely Adaptive Reuse.
- New Construction Development proposed to be located in an area that is part of a Community Revitalization Plan (this item worth 3 points).

### Volume 4, Tab 14, (V4 T14) Pre-Application Incentive Points (Maximum 6 points)

- To be eligible for Pre-Application Incentive Points the Applicant must be able to affirm the following:
  - The site under control is identical to or is a reduced portion of the site as proposed in the Pre-Application; and
  - The Application has met the Pre-Application Threshold Criteria as determined by the Department; and
  - A certification must be included as part of the exhibit, signed by the Principals who signed the site control at Pre-Application, confirming that they are the same Principals at Application; and
  - The Development must serve the same target population (general or elderly) as indicated in the Pre-Application; and



#### Exhibit G

(i)

- an Applicant or Related Party; and
- any Person who is: (ii)
  - active in the construction, rehabilitation, ownership, or Control of the proposed Development, including:
    - (-a-) a General Contractor; and
    - (-b-) a Developer; and
    - (-c-) a General Partner, Principal or Affiliate of a General Partner or General Contractor; or
  - employed as a consultant, lobbyist, or attorney by an Applicant or a Related Party.
- (B) During the period beginning on the first date of the Application Acceptance Period and ending on the date the Board makes a final decision with respect to the approval of any Application in that Application Round, an employee of the Department may communicate about any Application with the following Persons:
  - the Applicant or a Related Party; and
  - (ii) any Person who is:
    - active in the construction, rehabilitation, ownership, or Control of the (I) proposed Development, including:
      - (-a-) a General Partner or General Contractor; and
      - (-b-) a Developer; and
      - (-c-) a Principal or Affiliate of a General Partner or General Contractor;
    - employed as a consultant, lobbyist or attorney by the Applicant or a Related Party.
- A communication under paragraph (2) of this subsection may be oral or in any written form, including electronic communication through the Internet, and must satisfy the following conditions:
  - the communication must be restricted to technical or administrative matters (i) directly affecting the Application;
  - (ii) the communication must occur or be received on the premises of the Department during established business hours; and
  - a record of the communication must be maintained and included with the (iii) Application for purposes of Board review and must contain the following information:
    - the date, time, and means of communication;
    - the names and position titles of the Persons involved in the (II)communication and, if applicable, the Person's relationship to the Applicant:
    - the subject matter of the communication; and (III)
    - (IV) a summary of any action taken as a result of the communication.
- Notwithstanding subparagraph (A) or (B) of this paragraph, a Board member or Department employee may communicate without restriction with a Person listed in subparagraph (A) or (B) of this paragraph during any Board meeting or public hearing held with respect to the Application, but not during a recess or other non-record portion of the meeting or hearing.
- Subparagraph (A) of this paragraph does not prohibit the Board from participating in social events at which a Person with whom communications are prohibited may, or will be present, provided that all matters related to Applications to be considered by the Board will not be discussed.
- Administrative Deficiency Process. The purpose of the Administrative Deficiency process is to allow the Applicant an opportunity to provide clarification or correction to information originally submitted in the Application. For example, if exhibits and other information required under \$49.8 of this chapter (relating to Threshold Criteria) are not originally submitted in the Application (i.e. financing commitment missing entirely from

the Application) staff will recommend termination of the Application. However, for information missing in part from the Application (i.e. financing commitment is submitted but it is not executed by the lender) staff will request the missing or corrected information via an Administrative Deficiency. For exhibits and other information required under \$49.9 of this chapter (relating to Selection Criteria) not originally submitted in the Application (i.e. Community Revitalization Plan or letter from Appropriate Local Official missing entirely from the Application) staff will not award points for that item, even if points were requested in the Applicant's Self Scoring Form. For information missing in part from the Application (i.e. the letter from the Appropriate Local Official does not include all required information) staff will request the missing information via an Administrative Deficiency and award points provided the information submitted in response to the Administrative Deficiency is satisfactory to the Department.

- Administrative Deficiencies for Applications submitted under the State Housing Credit Ceiling and Rural Rescue Applications. If an Application contains Administrative Deficiencies which, in the determination of the Department staff, require clarification or correction of information submitted at the time of the Application, the Department staff may request clarification or correction of such Administrative Deficiencies. Because the review for Eligibility, Selection, Threshold Criteria, Quantifiable Community Participation (QCP) and review for financial feasibility by the Department's Real Estate Analysis Division may occur separately, Administrative Deficiency requests may be made during any of these reviews. The Department staff will request clarification or correction in a deficiency notice in the form of an e-mail, or if an e-mail address is not provided in the Application, by facsimile, and a telephone call (only if there has not been confirmation of the receipt of the e-mail within twenty-four (24) hours) to the Applicant and one other party identified by the Applicant in the Application advising that such a request has been transmitted. If Administrative Deficiencies are not clarified or corrected to the satisfaction of the Department by 5:00 p.m. on the fifth business day following the date of the deficiency notice, then five (5) points shall be deducted from the Selection Criteria score for each additional day the deficiency remains unresolved. If Administrative Deficiencies are not clarified or corrected by 5:00 p.m. on the seventh business day following the date of the deficiency notice, then the Application shall be terminated. The time period for responding to a deficiency notice begins at the start of the business day following the deficiency notice date. Deficiency notices may be sent to an Applicant prior to or after the end of the Application Acceptance Period. An Applicant may not change or supplement any part of an Application in any manner after the filing deadline, and may not add any Set-Asides, increase the requested credit amount, revise the Unit mix (both income levels and bedroom mixes), or adjust their self-score except in response to a direct request from the Department as a result of an Administrative Deficiency or by approved amendment of an Application after a commitment or allocation of tax credits as further described in §49.13(b) of this chapter (relating to Board Reevaluation) (§2306.6708). This Administrative Deficiency process applies to requests for information made by the Real Estate Analysis Division during their review. To the extent that the review of Administrative Deficiency documentation during the review alters the score assigned to the Application, Applicants will be re-notified of their final score.
- (B) Administrative Deficiencies for Tax Exempt Bond Applications. If an Application contains deficiencies which, in the determination of the Department staff, require clarification or correction of information submitted at the time of the Application, the Department staff may request clarification or correction of such Administrative Deficiencies. Because the review for Eligibility, Threshold Criteria, and review for financial feasibility by the Department's Real Estate Analysis Division may occur separately, Administrative Deficiency requests may be made during any of these



### LUBBOCK HOUSING FINANCE CORPORATION

3212 Avenue Q . Lubbock, Texas 79411 . Phone (806) 745-9559 . Fax (806) 765-5828

June 27, 2011

Ms. Robbye Meyer
Director of Multifamily Programs
Texas Department of Housing & Community Affairs
221 E. 11th Street
Austin, TX 78701

Re: Application Challenge Response - The Grove at Elm Park #11163

Dear Robbye,

This letter is in response to the Application Challenge submitted to Texas Department of Housing and Community Affairs (TDHCA) against The Grove at Elm Park with respect to TDHCA's award of points for Community Revitalization, Historic Preservation or Rehabilitation. The Applicant stands by its claim for these points and has met the requirements of the Qualified Allocation Plan (QAP).

The first objection that the Applicant has towards this challenge is the fact that the challenge was improperly filed. All exhibits to this challenge are not for The Grove at Elm Park. Instead, the exhibits refer to another project, The Villas at Tuscany. Because the challenger has not properly filed a challenge with respect to The Grove at Elm Park, the challenge should not be considered.

However, should TDHCA still consider this challenge, the Applicant will address the comments made in the challenge letter.

The challenger first asserts that the Lubbock Consolidated Plan does not qualify as a Community Revitalization Plan (CRP). Per the QAP, a Community Revitalization Plan is "A published document under any name, approved and adopted by the local Governing Body or, if the Governing Body has lawfully assigned responsibility for oversight of communication or activities to a body created or sponsored by that Governing Body, the vote of the Governing Body so designated, by ordinance, resolution, or vote that targets specific geographic areas for revitalization and development of residential developments."

The Lubbock Consolidated Plan meets all of parts of the QAP's definition of Community Revitalization Plan. First, the City of Lubbock (City) is the local Governing Body and second, the City of Lubbock has approved the plan by way of ordinance. Furthermore, the plan itself does target specific geographic areas for revitalization and the development of residential development. The plan titles these areas as "target areas", "blighted areas", "low and moderate-income Block Groups", "eligible areas" and "older parts of the city".



Andy Cates

Director

Kenneth P. Flagg

Director

The challenger further objects to the Consolidated Plan as being a CRP because this plan also serves purposes for the City with respect to funding by the US Department of Housing and Urban Development (HUD) and that many other cities also form their own Consolidated Plan. Nothing in the CRP definition in the QAP precludes a CRP from performing multiple functions for a city. The fact that this document may also be a requirement for HUD funding does not in any way undermine its function as a CRP for the City.

Later, the challenger does acknowledge that the Consolidated Plan coupled with the Action Plan does meet the QAP's definition of a CRP. These two documents, along with the Five Year Strategic Plan, are bundled together as one working document. When the mayor named the "Consolidated Plan" in his certification, he was really referring to the entirety of the documents. Please see the attached clarification statement. If TDHCA had asked for clarification on this point during the deficiency period, such clarification would have been provided.

After acknowledging the legitimacy of the Consolidated Plan documents in totality as a CRP, the challenger asserts that the project's location is not a targeted area as being "located in an area that is part of a Community Revitalization Plan" is a requirement to attain the points. As noted earlier, the documents reference multiple targeted areas. This project does have frontage on 34th Street which fronts a CDBG Eligible area. Furthermore, the plan specifies that older parts of the city are in need of revitalization. The project's location is in an area that was widely developed during the 1960s. The mayor has indicated that the proposed application contributes to the revitalization objectives of the plan. In this case, the proposed development also falls within an older part of the City wherein the City wishes to revitalize an abandoned golf course. This site is currently completely underused and will meet the City's objectives.

The final argument that the challenger makes is with respect to the provision of evidence that the CRP was adopted by ordinance, resolution or specific vote. The QAP is silent on the documentation that is required to obtain these points. Documentation for these points is described in the Manual, the Volume 4 Tab 13 Form, the training slides and a Frequently Asked Question. The language in the Manual does mention providing evidence of the adoption by ordinance, resolution or specific vote but only after what appears to be a condition to providing a copy of the CRP in lieu of the letter by the Appropriate Local Official. The interpretation that the need to provide a copy of the ordinance, resolution or specific vote only as a condition to providing the CRP is further supported the Volume 4, Tab 13 Form which states that "A letter from the Appropriate Local Official stating there is a Community Revitalization Plan in effect and the Development is within the area covered by the plan" satisfies the requirement (attached). The training slide and frequently asked question (both attached) provide similar language regarding the required evidence.

While the Applicant still believes that it is unnecessary to provide evidence of CRP adoption given the certification provided in the application by the Appropriate Local Official, the Applicant is providing such evidence as attached. The challenger states that this omission is not curable through the deficiency process. However, if TDHCA truly did expect this documentation to be provided with the application, then the inconsistency between the various materials should afford the Applicant the opportunity to make a correction.

In summary, The Grove at Elm Park is a New Construction Development in a targeted area of the City of Lubbock's CRP. The Applicant provided the necessary certification at the time of application and has further substantiated its claim to these points by providing additional documentation herein. The Applicant requests that TDHCA maintain the points under Section 49.9(a)(13)(D).

Sincerely,

Cathy H. Allen

President



# LUBBOCK HOUSING FINANCE CORPORATION

3212 Avenue Q • Lubbock, Texas 79411 • Phone (806) 745-9559 • Fax (806) 765-5828

June 27, 2011

Ms. Robbye Meyer
Director of Multifamily Programs
Texas Department of Housing & Community Affairs
221 E. 11th Street
Austin, TX 78701

Re: Application Challenge Response - The Grove at Elm Park #11163

Dear Robbye,

This letter is in response to the Application Challenge submitted to Texas Department of Housing and Community Affairs (TDHCA) against The Grove at Elm Park with respect to TDHCA's award of points for Community Revitalization, Historic Preservation or Rehabilitation. The Applicant stands by its claim for these points and has met the requirements of the Qualified Allocation Plan (QAP).

The first objection that the Applicant has towards this challenge is the fact that the challenge was improperly filed. All exhibits to this challenge are not for The Grove at Elm Park. Instead, the exhibits refer to another project, The Villas at Tuscany. Because the challenger has not properly filed a challenge with respect to The Grove at Elm Park, the challenge should not be considered.

However, should TDHCA still consider this challenge, the Applicant will address the comments made in the challenge letter.

The challenger first asserts that the Lubbock Consolidated Plan does not qualify as a Community Revitalization Plan (CRP). Per the QAP, a Community Revitalization Plan is "A published document under any name, approved and adopted by the local Governing Body or, if the Governing Body has lawfully assigned responsibility for oversight of communication or activities to a body created or sponsored by that Governing Body, the vote of the Governing Body so designated, by ordinance, resolution, or vote that targets specific geographic areas for revitalization and development of residential developments."

The Lubbock Consolidated Plan meets all of parts of the QAP's definition of Community Revitalization Plan. First, the City of Lubbock (City) is the local Governing Body and second, the City of Lubbock has approved the plan by way of ordinance. Furthermore, the plan itself does target specific geographic areas for revitalization and the development of residential development. The plan titles these areas as "target areas", "blighted areas", "low and moderate-income Block Groups", "eligible areas" and "older parts of the city".



The challenger further objects to the Consolidated Plan as being a CRP because this plan also serves purposes for the City with respect to funding by the US Department of Housing and Urban Development (HUD) and that many other cities also form their own Consolidated Plan. Nothing in the CRP definition in the QAP precludes a CRP from performing multiple functions for a city. The fact that this document may also be a requirement for HUD funding does not in any way undermine its function as a CRP for the City.

Later, the challenger does acknowledge that the Consolidated Plan coupled with the Action Plan does meet the QAP's definition of a CRP. These two documents, along with the Five Year Strategic Plan, are bundled together as one working document. When the mayor named the "Consolidated Plan" in his certification, he was really referring to the entirety of the documents. Please see the attached clarification statement. If TDHCA had asked for clarification on this point during the deficiency period, such clarification would have been provided.

After acknowledging the legitimacy of the Consolidated Plan documents in totality as a CRP, the challenger asserts that the project's location is not a targeted area as being "located in an area that is part of a Community Revitalization Plan" is a requirement to attain the points. As noted earlier, the documents reference multiple targeted areas. This project does have frontage on 34th Street which fronts a CDBG Eligible area. Furthermore, the plan specifies that older parts of the city are in need of revitalization. The project's location is in an area that was widely developed during the 1960s. The mayor has indicated that the proposed application contributes to the revitalization objectives of the plan. In this case, the proposed development also falls within an older part of the City wherein the City wishes to revitalize an abandoned golf course. This site is currently completely underused and will meet the City's objectives.


The final argument that the challenger makes is with respect to the provision of evidence that the CRP was adopted by ordinance, resolution or specific vote. The QAP is silent on the documentation that is required to obtain these points. Documentation for these points is described in the Manual, the Volume 4 Tab 13 Form, the training slides and a Frequently Asked Question. The language in the Manual does mention providing evidence of the adoption by ordinance, resolution or specific vote but only after what appears to be a condition to providing a copy of the CRP in lieu of the letter by the Appropriate Local Official. The interpretation that the need to provide a copy of the ordinance, resolution or specific vote only as a condition to providing the CRP is further supported the Volume 4, Tab 13 Form which states that "A letter from the Appropriate Local Official stating there is a Community Revitalization Plan in effect and the Development is within the area covered by the plan" satisfies the requirement (attached). The training slide and frequently asked question (both attached) provide similar language regarding the required evidence.

While the Applicant still believes that it is unnecessary to provide evidence of CRP adoption given the certification provided in the application by the Appropriate Local Official, the Applicant is providing such evidence as attached. The challenger states that this omission is not curable through the deficiency process. However, if TDHCA truly did expect this documentation to be provided with the application, then the inconsistency between the various materials should afford the Applicant the opportunity to make a correction.

In summary, The Grove at Elm Park is a New Construction Development in a targeted area of the City of Lubbock's CRP. The Applicant provided the necessary certification at the time of application and has further substantiated its claim to these points by providing additional documentation herein. The Applicant requests that TDHCA maintain the points under Section 49.9(a)(13)(D).

Shar & Plynn

Shari D. Flynn Executive Director



Tom Martin ★ Mayor

June 27, 2011

Ms. Robbye Meyer Director of Multifamily Programs Texas Department of Housing & Community Affairs 221 E. 11<sup>th</sup> Street Austin, TX 78701

Re: Application Challenge Response - The Grove at Elm Park #11163

Dear Ms. Meyer,

I am writing this letter to clarify the certification that I provided for The Grove at Elm Park on December 30, 2010. In the certification, I indicated that the "Consolidated Plan" is the City of Lubbock's Community Revitalization Plan. I understand that this statement has been challenged because it did not also specifically reference the corresponding Action Plan. Please note that these documents all work in tandem and when I referred to the "Consolidated Plan", I intended it to mean all such documents which I view as one plan. This includes the Consolidated Plan, the Action Plan and the Strategic Plan. The documents all work together.

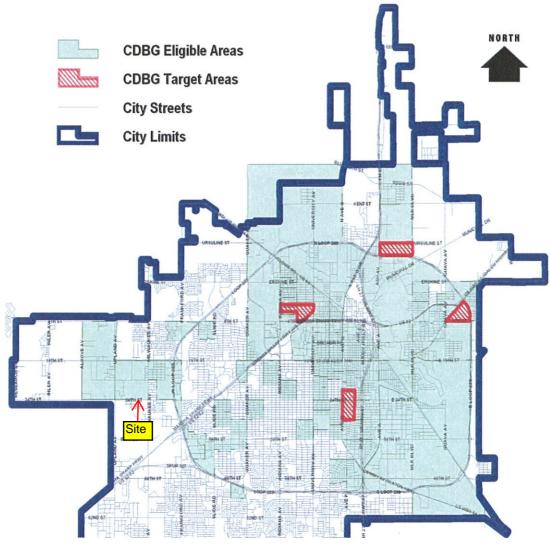
Sincerely

Tom Martin


Mayor

Clearance, Demolition	20 Units	4 Units	
Senior and Handicapped Services	125 Persons	25 Persons	
Youth Services	250 Persons	50 Persons	
Transportation Services	1000 Disabled Persons	200 Disabled Persons	
Child Care Services	375 Persons	75 Persons	
Health and Dental Care Services	250 Persons	50 Persons	
Interim Assistance	25 Persons	5 Persons	
Code Enforcement	2500 Persons	500 Persons	
Section 108 Loan Payments	N/A	N/A	

In keeping with the Consolidated Plan goals the majority of activities will be conducted in areas of higher low-mod household concentration as specified in the Consolidated Plan. The target areas are within the CDBG eligible areas as indicated on the map below.



**Funding Summary** 



#### Tom Martin \* Mayor

# Certification of Consistency with City of Lubbock Community Revitalization Plan

#### To Whom It May Concern:

I, Tom Martin, Mayor of the City of Lubbock and authorized to act on behalf of the City, certify that the housing development activities proposed by **The Grove at Elm Park**, **Ltd.**, are consistent with and located within the boundaries covered by the city's concerted Community Revitalization Plan currently in effect, namely the Consolidated Plan.

The Grove at Elm Park is located at the intersection of 34th St and Milwaukee Ave (.18 miles west) in the City of Lubbock, Lubbock County, Texas. The proposed 2011 LIHTC Application for The Grove at Elm Park, Ltd., contributes to the revitalization objectives of the Consolidated Plan.

Signed on this the 30th day of December 20 10.

Tom Martin, Mayor

As shown in Exhibit ES-11, renters who earn less than \$35,000 per year have a difficult time finding an affordable home to purchase. Indeed, 63 percent of renters earned less than \$35,000 per year, while 38 percent of the for sale market (around 1,400 units) was affordable to them in 2008. Households who earn \$25,000 to \$35,000 would benefit from programs such as downpayment assistance, homebuyer education and credit counseling to help get them into homes.

In addition, 21 percent of Lubbock's households who own their own homes were cost burdened. This is equivalent to 10,079 households. Cost burden is very high among Lubbock's lowest-income homeowners—98 percent of owners earning less than \$20,000 per year who have a mortgage were cost burdened in 2007 (2,783 households) and 67 percent of homeowners earning between \$20,000 and \$35,000 were cost burdened (2,457 households). In addition, 1,898 owner households earning less than \$20,000 and who do not have a mortgage were cost burdened. Households earning more than \$50,000 are very unlikely to be cost burdened in Lubbock's market.

#### **Housing and Community Development Needs**

The following includes Lubbock's top housing and community development needs, as identified by citizens, public service agencies and government officials through stakeholder consultation and public meetings.

Housing needs identified through the public participation process included: home rehabilitation and weatherization for homes; funding and support for emergency home repairs; low-income rental housing (such as more Section 8 rental vouchers); emergency rent and utility assistance; infill housing; accessible housing for persons with disabilities and seniors; and downpayment assistance, education and credit counseling support to assist potential first time homebuyers.

Community development needs included: code enforcement; affordable and accessible health care; development of the infrastructure (street paving, sewer, etc.) to help with affordable housing development and neighborhood revitalization; redevelopment/revitalization of older parts of the city; youth programs; senior programs; public transportation; job training; small business assistance; and park/recreational areas.

Organizations serving populations with special needs each considered the population they serve to have critical affordable-housing needs. The following are the top needs identified for special needs populations: transitional housing; emergency homeless shelters; homeless outreach, prevention, essential services and operational support; public transportation assistance; and a centralized place for supportive services.

#### Summary and Lubbock's Future

In 2007, the City of Lubbock was home to 218,000 residents and 84,000 households. The Lubbock MSA provided an estimated 133,400 jobs. The City of Lubbock had approximately 96,000 housing units. Between 2000 and 2007, the number of housing units in Lubbock grew by 14 percent. This growth was similar to the county overall, and slightly lower than Texas.

- Counsel section 8 tenants as to location of units outside of areas of poverty or minority concentration and assist them to locate those units.
- Market the section 8 program to owners outside of areas of poverty/minority concentrations.
- **3. Troubled.** LHA is not troubled; this section does not apply to the LHA.

#### Barriers to Affordable Housing (91.210 (e) and 91.215 (f))

- Explain whether the cost of housing or the incentives to develop, maintain, or improve affordable housing are affected by public policies, particularly those of the local jurisdiction. Such policies include tax policy affecting land and other property, land use controls, zoning ordinances, building codes, fees and charges, growth limits, and policies that affect the return on residential investment.
- 2. Describe the strategy to remove or ameliorate negative effects of public policies that serve as barriers to affordable housing, except that, if a State requires a unit of general local government to submit a regulatory barrier assessment that is substantially equivalent to the information required under this part, as determined by HUD, the unit of general local government may submit that assessment to HUD and it shall be considered to have complied with this requirement.
- 3-5 Year Strategic Plan Barriers to Affordable Housing response:
- **1. Barriers to affordable housing.** Key persons interviewed and public meetings conducted as a part of the Consolidated Plan identified few barriers to affordable housing in Lubbock.

The top barrier identified by interviewees was the needed infrastructure improvements and repair in the older areas of the City. Some streets are unpaved and some are in a bad state of repair and/or need complete resurfacing. In addition, as identified in the housing market analysis, lack of affordable housing is a barrier for households at low income levels.

**2. Strategy to remove barriers.** The City has developed objectives to mitigate barriers to affordable housing, provided below.

**Objective No. 1.** Provide/make available decent housing for residents.

#### Specific objectives:

 Use HOME funds to construct new homes for low-to-moderate-income households.

Outcome/5-year goal: 20 units

 Use HOME funds for down payment and closing cost assistance to moderateincome households

Outcome/5-year goal: 25 households

living environment and expand economic opportunities, principally for low- and moderate-income persons.

NOTE: Each specific objective developed to address a priority need, must be identified by number and contain proposed accomplishments, the time period (i.e., one, two, three, or more years), and annual program year numeric goals the jurisdiction hopes to achieve in quantitative terms, or in other measurable terms as identified and defined by the jurisdiction.

3-5 Year Strategic Plan Community Development response:

1 and 2. Non-housing community development needs. Please see the Needs tables for the City's priority level for housing and community development activities. The City prioritized its community development activities largely in response to the needs identified in the public meetings and stakeholder interviews. Community development needs included: code enforcement; affordable and accessible health care; development of the infrastructure (street paving, sewer, etc.) to help with affordable housing development and neighborhood revitalization; redevelopment/revitalization of older parts of the city; youth programs; senior programs; public transportation; job training; small business assistance; and park/recreational areas.

Given the top needs identified, the City has developed the following priorities for funding community development requests over the course of the Consolidated Plan:

**Priority No. 1.** (High): Neighborhood revitalization through code enforcement and infrastructure improvements.

#### Specific objectives:

Use CDBG funds to develop parks and recreation facilities for low-income areas.

Outcome/5-year goal: 2 public facilities

 Use CDBG funds to improve water/sewer systems by upgrading waterlines, improve safety through flood draining improvements and construct, replace or repair streets and sidewalks.

Outcome/5-year goal: 5 public facilities

 Use CDBG funds to reduce deterioration of neighborhoods through code enforcement emphasizing property maintenance of substandard home.

Outcome/5-year goal: 2,500 persons

**Priority No. 2.** (High): Support the local public transportation.

#### Specific objectives:

 Use CDBG funds to support and increase affordable and accessible public transportation services for low-income seniors and disabled adults.

Outcome/5-year goal: 1,000 persons

**Priority No. 3.** (High): Affordable and available health care.

#### How would you "fix housing"?

- Assist single parents with improving their credit scores and provide education and assistance to purchase a home.
- Build Tax Credit housing in areas of town with need
- Continue what the City is doing with CDBG and other grant funds by developing more well built concrete block homes that are energy efficient in good neighborhoods.
- Continue with the rehabilitation needs of homes.
- Develop the infrastructure (streets, sewer, etc.) to help with affordable housing development.
- Education of home repairs
- Help senior citizens on a fixed income with home maintenance and utility assistance.
   Help bring these homes up to code.
- Provide/promote and educational component that includes financial literacy and home maintenance
- Provide incentives for homeownership and do home buyer planning
- Target Insulating Concrete Form (ICF) houses
- Target small minority operated construction companies to build affordable housing

#### Future demand for housing:

- Demand for emergency shelters
- Population shifts
- The more you neglect an area the worse it will become.
- The senior citizen population will increase and the demand for more garden style homes will increase. So far the private market has responded to meet that demand.
- There will be more rentals due to credit tightening

#### What makes Lubbock unique in terms of its housing situation?

- Economy does not fluctuate as much as around the country
- Lubbock is a conservative community that supports low property taxes. Its population is hard working with unemployment around 4 percent. The economy is expanding, even now, and is looking for people to come and work. This is not a declining city. It is a younger city with needs of improving the older areas.
- Recession proof and a good economy

- The East and North parts of the City are older and if the neighborhoods are not maintained the infrastructure and homes will deteriorate.
- The East side of the city has many positives: it is the most beautiful part of the city; there is a major thoroughfare; there is a lot of property that can be developed; infrastructure is close by (water treatment and airport); and industry is close by.

#### High priority community development needs:

- CDBG funds have been declining and spending on social services has been cut. Would like to see more CDBG funds.
- Community clinics have long waiting lists and affordable health care is needed, especially dental care
- Continue to support for Citibus. It is an important mode of transportation that helps the disabled community and also workers get to where they need to go.
- Families with no health insurance
- Fix sidewalks and pave streets in District 1
- Improve infrastructure, especially water quality, in the older parts of Lubbock
- Street paving is needed in some subdivisions in the targeted areas. Community
   Development has paved quite a number of streets and that seems to help the area.
- The need for senior citizen services will increase in the future, therefore good medical care is important.
- The North and East part of town need attention. These areas have schools that are poor and older, more crime, an aged infrastructure and the market is not there. The City could assist by providing incentives to promote redevelopment.

#### Areas in City that are lacking community services:

- 34<sup>th</sup> and Boston areas needs new development and transportation
- 65<sup>th</sup> and Avenue P area is lacking social services and youth activities
- East and North side of the City are historically underserved, District 1 and 2.
- East of Avenue Q needs to focus on activities other than athletics
- Would like to see some of the Gateway Fund go toward redevelopment in the older parts of the City

## Volume 4, Tab 13

#### COMMUNITY REVITALIZATION or HISTORIC PRESERVATION (§49.9(a)(13))

The Application proposes:
Community Revitalization- the Development includes the use of an Existing Residential Development and proposes any
Rehabilitation or any Reconstruction that is part of a Community Revitalization Plan. (§42(m)(1)(C)(iii))
Evidence to be provided to satisfy this requirement:
Volume 2, Tab 1, Part B- 2011 Existing Residential Development Certification Form is present in Volume 2, and is fully executed.
AND
A letter from the Appropriate Local Official stating there is a Community Revitalization Plan in effect and the Development is within the area covered by the plan.
If the Applicant is unable to obtain a letter from an Appropriate Local Official, then the following must be provided:
If the Community Revitalization Plan has specific boundaries, a copy of the Plan adopted by the jurisdiction or its designee and a map showing that the Development is within the area covered by the Community Revitalization Plan.
Historic Preservation - The Development includes the use of an existing building that is designated as historic by a federal or state Entity and proposes Rehabilitation (including Reconstruction) or Adaptive Reuse.
Evidence to be provided includes:
The Development includes* the use of an existing building that is designated as historic by a federal or state entity and proposes Rehabilitation (including reconstruction) or Adaptive Reuse.
Proof of the historic designation from the appropriate Governmental Body is included.
Letter from the Texas Historical Commission indicating the effect of the proposed rehabilitation on historical structure is included.
*The Development itself must have the designation; points in this subparagraph are not available for Developments simply located within historic districts or areas that do not have a designation on the building. The Development must include the historic building.
Rehabilitation - Application proposes to build solely Rehabilitation.
Reconstruction - Application proposes to build solely Reconstruction.
Adaptive Reuse - Application proposes to build solely Adaptive Reuse.
X New Construction - the Development is New Construction and is proposed to be located in an area that is part of a Community Revitalization Plan.
Evidence to be provided includes one of the following:
Evidence to be provided to satisfy this requirement:
A letter from the Appropriate Local Official stating there is a Community Revitalization Plan in effect and the Development is within the area covered by the plan.
If the Applicant is unable to obtain a letter from an Appropriate Local Official, then the following must be provided:
If the Community Revitalization Plan has specific boundaries, a copy of the Plan adopted by the jurisdiction or its designee and a map showing that the Development is within the area covered by the Community Revitalization Plan.



REMEMBER TO PLACE YOUR EVIDENCE BEHIND THIS FORM

funds is requested and \$1M is used for #5 and the other \$1M is used for #26, this is allowed.

- Q3: Is a resolution from the local unit of government only required if we are seeking TDHCA HOME funds for this scoring item? This resolution from the city or county is NOT required for either local CDBG or HOME (participating jurisdictions) funds or loans from a valid Housing Finance Corporation, correct?
- A3: A resolution is required if an Applicant is seeking TDHCA HOME funds to use on behalf of the local unit of government, these resolutions are due with the application on March 1st. A resolution is not required for local CDBG or HOME funds. For Housing Finance Corporations, a resolution would be needed if the HFC is loaning or granting funds outside of its jurisdiction. Typically a development that receives an award of tax credits must prove up all financing, including that from an HFC, by Commitment. So, if an HFC provided funding in any form to the development the Applicant will be required to provide an executed Inter-local Agreement in cases where the HFC is providing funds to an area that is outside of its jurisdiction. It has been the Department's experience that in order for an Applicant to obtain an Inter-local Agreement between the HFC and the local unit of government, the local unit of government has to approve such agreement by vote or resolution.

#### §49.9(a)(6) Selection - Support from State Representative or State Senator

- Q1: What if an Applicant gets two letters one support and one opposition letter and then later the opposition letter is retracted does the Application still get the 14 points?
- A1: The opposition letter cannot change to support unless it is before April 1 but if the opposition is withdrawn then that letter score would result in a neutral score and the other letter would still have 14 points awarded.

#### §49.9(a)(9) Selection - Tenant Services

- Q1: Will the LURA still permit changes in the services over the years without an amendment?
- A1: No. Because each of the tenant service options have different point values if the services change over the years, this will require both an amendment to the Application as well as an amendment to the LURA.

#### §49.9(a)(13) Selection - Community Revitalization, Historic Preservation, Rehabilitation

- Q1: Is the community revitalization form going to specify that the new construction option is only 3 points while the other options are 6 points? The draft application on the website does not specify.
- A1: Yes, the final application has made that distinction.
- Q2: Can the Community Revitalization Plan for new construction be substantiated with a letter from the Governing Body stating that the Development Site is located within the targeted geographic areas outlined in the Community Revitalization Plan?
- A2: A letter from the Appropriate Local Official stating there is a Community Revitalization Plan in effect and the Development is within the area covered by the plan is acceptable. If the letter comes from the Governing Body, the Department will accept this also.

#### §49.9(a)(15) Selection - Green Building Amenities

- Q1: What happens if you select LEED certification and get points at application, but subsequently cannot substantiate at Cost Certification?
- A1: The Department strongly discourages the selection of any amenity that they believe will not ultimately be implemented into the Development as proposed. If LEED certification

# §49.9(a)(13) Community Revitalization, Historic Preservation, or Rehabilitation (Tab 12)

## Community Revitalization Plan:

- An Application may qualify to receive 6 points if the Development proposes any Rehabilitation or Reconstruction that is part of a Community Revitalization Plan. (Volume 4, Tab 12)
  - \* Required documents for evidence:
    - A letter from the Governing Body stating that the Development Site is located within the targeted geographic areas outlined in the Community Revitalization Plan. <u>OR</u>
    - A copy of the Community Revitalization Plan and any referenced documents <u>IF</u> the plan has specific boundaries; AND
    - If providing a copy because the plan has specific boundaries, then also provide proof of adoption by the jurisdiction (typically the Unit of General Local Government) or its designee. Evidence will be in the form of an ordinance, resolution or other written evidence of vote.

\_\_, 2009.

June

Resolution No. 2009-R0244 June 23, 2009 Item No. 5.19

#### RESOLUTION

#### BE IT RESOLVED BY THE CITY COUNCIL OF THE CITY OF LUBBOCK:

THAT the Mayor of the City of Lubbock BE and is hereby authorized and directed to execute for and on behalf of the City of Lubbock, a Resolution approving the City of Lubbock 2009-2013 Consolidated Plan as recommended by the Community Development and Services Board (CDSB) to be submitted to the U. S. Department of Housing and Urban Development (HUD), and all related documents. Said Plan is attached hereto and incorporated in this Resolution as if fully set forth herein and shall be included in the minutes of the City Council.

Passed by the City Council this 23rd	d day of
ATTEST:	
Delecce S	
Rebecca Garza, City Secretary	7
APPROVED AS TO CONTENT:	1
Mellowel	for
Bill Howerton, Jr.	0
Community Development Director	
APPROVED AS TO FORM:	
MA	-
Amy Sims, Assistant City Attorney	
*	

gs/ccdocs/CDSB res-2009-2013 Consolidated Plan(HUD)

6.8.09



June 15, 2011

Email to: raquel.morales@tdhca.state.tx.us

Mrs. Raquel Morales, Housing Tax Credit Administrator Texas Department of Housing and Community Affairs 221 East 11<sup>th</sup> Street Austin, TX 78701-2410

RE: TDHCA # 11169– Merritt Bryan Station Senior Village: Challenge to Quantifiable Community Participation Points

Dear Raquel,

This letter is to register a challenge to the award of twenty-four (24) points for Quantifiable Community Participation to Merritt Bryan Station Senior Village (the "Project"). In that regard, we wish to direct your attention to the following information. Please note that the supporting documentation for each paragraph below is attached under the number of the paragraph.:

- 1. DBB Old Reliance, LLC is the Seller of the site for the Project (the "Seller"). The Commercial Contract – Unimproved Property provided in the Project's tax credit application shows that Blake A. Rue is the Managing Member of the Seller. The Special Warranty Deed with Vendor's Lien into the Seller indicates that the Seller bought the site for the Project on November 23, 2010.
- 2. The records of the Secretary of State of Texas indicate that the Seller was organized by Blake Rue on November 9, 2010. Blake Andrew Rue is the Registered Agent and Blake Andrew Rue is one of three Managing Members. The other two Managing Members are David Middleton and Britt Hall Benton.
- 3. The broker representing the Seller is Oryx Commercial Properties, LLC, and the contact address for that broker is britt@oryxproperties.net. (see Commercial Contract – Unimproved Property enclosed under attachment 1). A TREC licensee Info Search (copy enclosed) indicates that Britt Hall Benton is a broker. The Secretary of State's records indicate that Britt H. Benton is the Managing Member of Oryx Commercial Properties, LLC.

Page 2 June 15, 2011 Challenge - TDHCA #11169 – Merritt Bryan Station Senior Village

- 4. The Project received a letter of support from Old Reliance Neighborhood Association (the "Association"), for which the Project was awarded 24 points. The letter of support (copy attached) shows that Blake Rue is an additional contact for the Association and is a Director of the Association.
- 5. The records of the Secretary of State of Texas indicate that the Association was organized on November 30, 2010. Blake Rue was the Organizer of the Association and currently serves as the Registered Agent of the Association and is one of three directors. The other two directors are shown to be Abigail Pfiester-**Rue** (who shares an address with Blake Rue) and Britt Benton.
- 6. The Notice of Old Reliance Neighborhood Association Meeting Agenda for a meeting on February 25, 2011 (less than a week prior to the TDHCA application filing deadline) indicates that of the four individuals physically present, Blake Rue and Britt Benton were two of those persons. The document does not indicate that the persons present are Members. Four persons were also present by proxy. Blake A. Rue signed the document as the Secretary of the Association.
- 7. On October 16, 2010, the American-Statesman newspaper in Austin ran a story titled "Investors form neighborhood groups to help get public financing for housing". In that article, Blake Rue and Britt Benton were identified as the organizers of four neighborhood associations during the past three years in Leander, Hutto, Buda and Schertz. Blake Rue is stated to have said that he discovered a niche business in which he works as a combination advance man and fixer for tax credit developers first finding sites whose neighbors appear willing to accept low-income senior housing developments, then buying the land through a company and assisting the neighbors in forming an association to give quantifiable community participation support to qualify the proposed project for maximum points.
- 8. Blake Rue was the Principal of the seller of each of the following TDHCA applications. Colby Dennison was the Principal of the developer of each of these applications. Copies of the earnest money contracts are provided.
  - a. 08253 Creekside Villas Senior Village Buda, TX
  - b. 09138 Belmont Senior Village Leander, TX
  - c. 10040 Ashton Senior Village Schertz, TX
  - d. 11169- Merritt Bryan Station Senior Village Bryan, TX

Page 3 June 15, 2011 Challenge - TDHCA #11169 – Merritt Bryan Station Senior Village

- 9. Blake Rue, Britt Benton and Colby Dennison appear to have been collaborating on the tax credit applications in the manner set forth in the American-Statesman since at least 2008. The scheme under which they work is that Blake Rue and Britt Benton find the land, buy the land, create the neighborhood organization, organize the neighborhood organization, are shown as members of the neighborhood organization (regardless of the fact that they do not reside in the neighborhood) and vote to support the Colby Dennison tax credit development.
- 10. Based on the course of conduct, it is clear that Messrs. Rue and Benton are acting as "agents" for Colby Dennison and, as such, their actions violate the TDHCA rules for obtaining points for quantifiable community participation. Further, the certification provided in the tax credit application that the organization was not formed by the applicant or any employee or agent of any applicant "... is not correct."

Because this association was formed by an agent of the Applicant the organization does not qualify as a "Neighborhood Organization" and the Applicant should not receive the 24 points.

Thank you for this opportunity to bring the circumstances to your attention.

Sincerely,

MGROUP HOLDINGS, INC.

Mark D. Musemeche

cc: Mrs. Robbye Meyer

Attachments

1



## TEXAS ASSOCIATION OF REALTORS® **COMMERCIAL CONTRACT - UNIMPROVED PROPERTY**

USE OF THIS FORM BY PERSONS WHO ARE NOT MEMBERS OF THE TEXAS ASSOCIATION OF REALTORS® IS NOT AUTHORIZED.

1,	PA to t	ARTIES: Seller agrees to sell and convey to Buyer the Property described in Paragraph 2. Buyer agree buy the Property from Seller for the sales price stated in Paragraph 3. The parties to this contract are:
		Seller: DBB Old Reliance, LLC
		Address: P.O.Box 302663, Austin, Tx 78703
		Phone: <u>(512) 294-4017</u> Fax:
		E-mail: <u>blake@rueinvestments.com</u>
		Buyer: Denison Construction. Inc.
		Address: 3701 N. Lamar, Suite 206, Austin, TX 78705
		Phone: <u>(512) 732–1226</u> Fax:
		E-mail: colby@denisondevelopment.com
2.	PR	OPERTY:
	A.	"Property" means that real property situated inBrazosCounty, Texas a
		Old Relaince Road
		(address) and that is legally described on the attached Exhibit a or as follows
		10.05 acres out of 24.96 acres as described
		m Exhibit "A"
	B.	Seller will sell and convey the Property together with:
	D.	(1) all rights, privileges, and appurtenances pertaining to the Property, including Seller's right, title
		and interest in any minerals, utilities, adjacent streets, alleys, strips, gores, and rights-of-way;
		(2) Seller's interest in all leases, rents, and security deposits for all or part of the Property; and
		(3) Seller's interest in all licenses and permits related to the Property.
		escribe any exceptions, reservations, or restrictions in Paragraph 12 or an addendum.)
	(If I	mineral rights are to be reserved an appropriate addendum should be attached.)
3.	SAI	LES PRICE:
	A.	At or before closing, Buyer will pay the following sales price for the Property:
		(1) Cash portion payable by Buyer at closing\$ 1,400,000.00
		(2) Sum of all financing described in Paragraph 4
		(3) Sales price (sum of 3A(1) and 3A(2))
		<b>A.</b> :
(TAI	₹-180	D2) 1-26-10 Initialed for Identification by Seller B. L., and Buyer, Page 1 of 13
		tics 2403 Rockmoor Austin, TX 78703

Con	nmer	cial Contract - Unimproved Property Concerning Old Relaince Road
		Adjustment to Sales Price: (Check (1) or (2) only.)
	$\overline{\mathbf{x}}$	(1) The sales price will not be adjusted based on a survey.
		(2) The sales price will be adjusted based on the latest survey obtained under Paragraph 6B.
	_	<ul> <li>(a) The sales price is calculated on the basis of \$ per:</li> <li>□ (i) square foot of □ total area □ net area.</li> <li>□ (ii) acre of □ total area □ net area.</li> </ul>
		<ul> <li>(b) "Total area" means all land area within the perimeter boundaries of the Property. "Net area" means total area less any area of the Property within:</li> <li>□ (i) public roadways;</li> <li>□ (ii) rights-of-way and easements other than those that directly provide utility services to the Property; and</li> <li>□ (iii)</li></ul>
	107	(c) If the sales price is adjusted by more than % of the stated sales price, either party may terminate this contract by providing written notice to the other party within days after the terminating party receives the survey. If neither party terminates this contract or if the variance is less than the stated percentage, the adjustment to the sales price will be made to the cash portion of the sales price payable by Buyer.
4.	FII	NANCING: Buyer will finance the portion of the sales price under Paragraph 3A(2) as follows:
	A.	Third Party Financing: One or more third party loans in the total amount of \$ This contract:
		<ul> <li>(1) is <u>not</u> contingent upon Buyer obtaining third party financing.</li> <li>(2) is contingent upon Buyer obtaining third party financing in accordance with the attached Commercial Contract Financing Addendum.</li> </ul>
	B,	Assumption: In accordance with the attached Commercial Contract Financing Addendum, Buyer will assume the existing promissory note secured by the Property, which balance at closing will be \$
	C.	<u>Seller Financing</u> : The delivery of a promissory note and deed of trust from Buyer to Seller under the terms of the attached Commercial Contract Financing Addendum in the amount of \$
5.	EA	RNEST MONEY:
	A.	Not later than 3 days after the effective date, Buyer must deposit \$ 15,000.00 as earnest money with Heritage Title Company Attn: Brenda Hindsman (escrow agent) at 401 Congress Ave. 15th Floor, Austin (address) Texas 78701 (closer). If Buyer fails to timely deposit the earnest money, Seller may terminate this contract or exercise any of Seller's other remedies under Paragraph 15 by providing written notice to Buyer before Buyer deposits the earnest money.
	B.	Buyer will deposit an additional amount of \$ with the escrow agent to be made part of the earnest money on or before:  i (i) days after Buyer's right to terminate under Paragraph 7B expires; or  iii Buyer will be in default if Buyer fails to deposit the additional amount required by this Paragraph 5B within 3 days after Seller notifies Buyer that Buyer has not timely deposited the additional amount.
	C.	Buyer may instruct the escrow agent to deposit the earnest money in an interest-bearing account at a federally insured financial institution and to credit any interest to Buyer.
(TAI	R-181	02) 1-26-10 Initialed for Identification by Seller SP, and Buyer Page 2 of 13

Com	mercial	al Contract - Unimproved Property ConcerningO	ld Relaince Road
6.	TITLE	E POLICY AND SURVEY:	
	A. <u>Tit</u>	itle Policy:	
	(1)	<ul> <li>Seller, at Seller's expense, will furnish Buyer an Owner's issued by</li></ul>	insuring Buyer against loss under the title may be approved by Buyer in writing; and
	<u>\</u>	<ul> <li>2) The standard printed exception as to discrepancies, con lines, or any encroachments or protrusions, or any overlaph</li> <li>i (a) will not be amended or deleted from the title policy.</li> <li>i (b) will be amended to read "shortages in areas" at the expension of t</li></ul>	pping improvements:
	(3)	3) Within <u>15</u> days after the effective date, Seller will furn (the commitment) including legible copies of recorded doc authorizes the title company to deliver the commitment a address.	cuments evidencing title exceptions. Seller
	B. <u>Տ</u> ւ	urvey: Within 220 days after the effective date:	4
	<b>(1</b> )	<ol> <li>Buyer will obtain a survey of the Property at Buyer's exp Seller. The survey must be made in accordance with standards, or (ii) Texas Society of Professional Survey under the appropriate condition.</li> </ol>	the: (i) ALTA/ACSM Land Title Survey
	<b>(2</b> )	<ol> <li>Seller, at Seller's expense, will furnish Buyer a survey of the survey must be made in accordance with the: (i) AL (ii) Texas Society of Professional Surveyors' standard appropriate condition.</li> </ol>	TA/ACSM Land Title Survey standards, or
	☐ (3 <sub>)</sub>	Soller will deliver to Buyer and the title company a true survey of the Property along with an affidavit required existing survey. If the existing survey is not acceptable expense, will obtain a new or updated survey accepta acceptable survey to Buyer and the title company within 2 existing survey is not acceptable to the title company. The 20 days if necessary for Seller to deliver an acceptable of reimburse Seller	by the title company for approval of the to the title company, Seller, at Seller's ble to the title company and deliver the 0 days after Seller receives notice that the e closing date will be extended daily up to
	C. <u>B</u> u	uyer's Objections to the Commitment and Survey.	•
	(1)	title exceptions, and any required survey, Buyer may ob- items if: (a) the matters disclosed are a restriction upon encumbrance to title other than those permitted by this closing or Buyer will assume at closing; or (b) the items a special flood hazard area (an "A" or "V" zone as define Buyer is deemed to receive the survey on the earlier of: ( survey; or (ii) of the deadline specified in Paragraph 6B.	pject in writing to matters disclosed in the property or constitute a defect or contract or liens that Seller will satisfy at show that any part of the Property lies in a led by FEMA). If Paragraph 6B(1) applies,

(TAR-1802) 1-26-10

Initialed for Identification by Seller



Page 3 of 13

Con	nme	rcial	Contract - Unimproved Property Concerning Old Relaince Road
		(2)	Seller may, but is not obligated to, cure Buyer's timely objections within 15 days after Seller receives the objections. The closing date will be extended as necessary to provide such time to cure the objections. If Seller fails to cure the objections by the time required, Buyer may terminate this contract by providing written notice to Seller within 5 days after the time by which Seller must cure the objections. If Buyer terminates, the earnest money, less any independent consideration under Paragraph 7B(1), will be refunded to Buyer.
		(3)	Buyer's failure to timely object or terminate under this Paragraph 6C is a waiver of Buyer's right to object except that Buyer will not waive the requirements in Schedule C of the commitment.
7.	P	ROF	ERTY CONDITION:
	A.		esent Condition: Buyer accepts the Property in its present condition except that Seller, at Seller's pense, will complete the following before closing:
		_	
	В.	Fe:	asibility Period: Buyer may terminate this contract for any reason within days after the ective date (feasibility period) by providing Seller written notice of termination. (Check only one box.)
	<b>X</b>	(1)	If Buyer terminates under this Paragraph 7B, the earnest money will be refunded to Buyer less \$ 100.00 that Seller will retain as independent consideration for Buyer's unrestricted right to terminate. Buyer has tendered the independent consideration to Seller upon payment of the amount specified in Paragraph 5A to the escrow agent. The independent consideration is to be credited to the sales price only upon closing of the sale. If no dollar amount is stated in this Paragraph 7B(1) or if Buyer fails to deposit the earnest money. Buyer will not have the right to terminate under this Paragraph 7B.
		(2)	Not later than 3 days after the effective date, Buyer must pay Seller \$
	C.	ins	pections, Studies, or Assessments:
			During the feasibility period, Buyer, at Buyer's expense, may complete or cause to be completed any and all inspections, studies, or assessments of the Property (including all improvements and fixtures) desired by Buyer.
			Buyer must:  (a) employ only trained and qualified inspectors and assessors;  (b) notify Seller, in advance, of when the inspectors or assessors will be on the Property;  (c) abide by any reasonable entry rules or requirements of Seller;  (d) not interfere with existing operations or occupants of the Property; and  (e) restore the Property to its original condition if altered due to inspections, studies, or assessments that Buyer completes or causes to be completed.
		(3)	Except for those matters that arise from the negligence of Seller or Seller's agents, Buyer is responsible for any claim, liability, encumbrance, cause of action, and expense resulting from

Commercia	l Contract - Unimp	roved Property Concerning	Old	Relaince Road	
	Buyer will in involving a n	ections, studies, or assessm demnify, hold harmless, an natter for which Buyer is res f this contract.	d defend Seller a	nd Seller's agents against	any claim
D. <u>Pr</u>	operty informa	tion:			
(1)		operty Information: Within	days afte	r the effective date, Seller wil	l deliver to
	Buyer: (a) copies of	all current leases pertaining	to the Property, inc	luding any modifications, sup	plements,
	or amend	ments to the leases; all notes and deeds of trust			
	will not pa	ly in full on or before closing;			
181	made on	all previous environmental or relating to the Property;			analyses
□ <b>∑</b>		operty tax statements for the	Property for the pre	evious 2 calendar years;	
	(f) copies of and	current utility capacity letter			e provider;
u	(g)				
(2	10 days after that Seller de of all inspecti	pperty Information: If this con the termination date: (a) retu- livered to Buyer and all copi- tion and assessment reports r I. This Paragraph 7D(2) survi	urn to Seller all tho es that Buyer made elated to the Prope	se items described in Paragr e of those items; and (b) deli erty that Buyer completed or	aph 7D(1) ver copies
on of ite no	the effective of any part of the ems described i	ng Operations: Until closing, sing operations: Until closing, single under reasonably prudel Property, any interest or riging Paragraph 2B or sold under nend, or terminate any other opproval.	nt business standa nt in the Property, o r this contract. Afte	rds; and (2) will not transfer or or any of the personal proper r the feasibility period ends, \$	or dispose ty or other Seller may
8. LEAS	SES:				
ac mi dis su (1) (2)	ccording to its to ake any amend sclose, in writing absequently occupantly any failure by any circumstour or damages; any advance	se Seller is to assign to Buerms. Seller may not enter indiment or modification to any one, if any of the following excur before closing:  Seller to comply with Seller's ances under any lease that excurs paid by a tenant under	to any new lease, frexisting lease without it at the time Selles obligations under ntitle the tenant to any lease;	all to comply with any existing out Buyer's written consent. Ser provides the leases to the the leases; terminate the lease or seek a	g lease, or seller must e Buyer or any offsets
(4	) any concessi	ons, bonuses, free rents, reb	ates, brokerage co	mmissions, or other matters	that affect
(5		payable under the leases the sumed or taken subject to un		ned or encumbered, except a	as security
B. <u>Es</u> ce in	stoppel Certifica ertificates signe the Property.	ates: Within <u>NA</u> days and not earlier than The estoppel certificates mus	after the effective d	ate, Seller will deliver to Buye by each tenant that lea cations contained in the curre	er estoppel ses space ent version
(TAR-1802)	1-26-10	Initialed for Identification by Seller	3. <u>R.</u> , and B	ryer <u>O</u>	Page 5 of 13

Co	mme	ercial Contract - Unimproved Property Concerning	Old Relaince Road
		by a third party lender providing financing under I	Certificate and any additional information requested Paragraph 4 if the third party lender requests such e earliest date that Seller may deliver the signed
9.	BR	OKERS:	
	A.	The brokers to this sale are:	
		Oryx Commercial Properties, LLC Principal Broker 0437687 License No.	E. Ted Davis & Associates Cooperating Broker 0323139 License No.
		Agent	Agent
		2403 Rockmoor Ave.	50 Briar Hollow Ln. Address
		Austin, Texas 78703	Houston, Texas, 77027
		(512) 636~6076	(713) 552-1920
		Phone Fax	Phone Fax
		britt@oryxproperties.net E-Mail	E-Mall
		Principal Broker: (Check only one box.)  ☑ represents Seller only. □ represents Buyer only. □ is an intermediary between Seller and Buyer.	Cooperating Broker represents Buyer.
	_	Fees: (Check only (1) or (2) below.)	
		between Principal Broker and Seller. Principal E in the Agreement Between Brokers found below	cified by separate written commission agreement Broker will pay Cooperating Broker the fee specified the parties' signatures to this contract.
	X	(2) At the closing of this sale, Seller will pay:	
		Principal Broker a total cash fee of:   3.000 % of the sales price.	Cooperating Broker a total cash fee of:  3.000 % of the sales price.
		The cash fees will be paid in	vis County, Texas. Seller authorizes s proceeds at closing.
		NOTICE: Chapter 62, Texas Property Code, au with a lien against the Property.	thorizes a broker to secure an eamed commission
	C.	The parties may not amend this Paragraph 9 without amendment.	ut the written consent of the brokers affected by the
10.	CL	OSING:	
	A.	The date of the closing of the sale (closing date) will (1) days after the expiration of the feasi September 30, 2011 (specific date).	
		(2) 7 days after objections made under Paragraph 6	C have been cured or waived.
	В.	If either party fails to close by the closing date, the Paragraph 15.	non-defaulting party may exercise the remedies in
(TA	NR-18	302) 1-26-10 Initialed for Identification by Seller 3. 1	and Buyer , Page 6 of 13
		Produced with Tieffers & burglet only 40070 Fifteen Mile Dead Croppe I	Michigan 40000 usus viola oriu nom

Commercial Contract - Unimproved Property Concerning	Old Relaince Road
--	-------------------

- C. At closing, Seller will execute and deliver, at Seller's expense, a general special warranty deed. The deed must include a vendor's lien if any part of the sales price is financed. The deed must convey good and indefeasible title to the Property and show no exceptions other than those permitted under Paragraph 6 or other provisions of this contract. Seller must convey the Property:
  - (1) with no liens, assessments, or other security interests against the Property which will not be satisfied out of the sales price, unless securing loans Buyer assumes;
  - (2) without any assumed loans in default; and
  - (3) with no persons in possession of any part of the Property as lessees, tenants at sufferance, or trespassers except tenants under the written leases assigned to Buyer under this contract.
- D. At closing, Seller, at Seller's expense, will also deliver to Buyer:
  - (1) tax statements showing no delinquent taxes on the Property;
  - (2) an assignment of all leases to or on the Property;
  - (3) to the extent assignable, an assignment to Buyer of any licenses and permits related to the Property:
  - (4) evidence that the person executing this contract is legally capable and authorized to bind Seller;
  - (5) an affidavit acceptable to the escrow agent stating that Seller is not a foreign person or, if Seller is a foreign person, a written authorization for the escrow agent to: (i) withhold from Seller's proceeds an amount sufficient to comply applicable tax law; and (ii) deliver the amount to the Internal Revenue Service (IRS) together with appropriate tax forms; and
  - (6) any notices, statements, certificates, affidavits, releases, and other documents required by this contract, the commitment, or law necessary for the closing of the sale and issuance of the title policy, all of which must be completed by Seller as necessary.
- E. At closing, Buyer will:
  - (1) pay the sales price in good funds acceptable to the escrow agent;
  - (2) deliver evidence that the person executing this contract is legally capable and authorized to bind Buver:
  - (3) sign and send to each tenant in a lease for any part of the Property a written statement that:
    - (a) acknowledges Buyer has received and is responsible for the tenant's security deposit; and (b) specifies the exact dollar amount of the security deposit;
  - (4) sign an assumption of all leases then in effect; and
  - (5) execute and deliver any notices, statements, certificates, or other documents required by this contract or law necessary to close the sale.
- F. Unless the parties agree otherwise, the closing documents will be as found in the basic forms in the current edition of the State Bar of Texas Real Estate Forms Manual without any additional clauses.
- 11. POSSESSION: Seller will deliver possession of the Property to Buyer upon closing and funding of this sale in its present condition with any repairs Seller is obligated to complete, ordinary wear and tear excepted. Any possession by Buyer before closing or by Seller after closing that is not authorized by a separate written lease agreement is a landlord-tenant at sufferance relationship between the parties.
- **12. SPECIAL PROVISIONS:** (If special provisions are contained in an Addendum, identify the Addendum here and reference the Addendum in Paragraph 22D.)

	28.	and Buyer Ob,
Initialed for Identification by Seller	<u>8</u> F	and Buyer,

Commercial Contract - Unimproved Property Concerning Old Relaince Road

#### 13. SALES EXPENSES:

- A. <u>Seller's Expenses</u>: Seller will pay for the following at or before closing:
  - (1) releases of existing liens, other than those liens assumed by Buyer, including prepayment penalties and recording fees;
  - (2) release of Seller's loan liability, if applicable;
  - (3) tax statements or certificates;
  - (4) preparation of the deed;
  - (5) one-half of any escrow fee;
  - (6) costs to record any documents to cure title objections that Seller must cure; and
  - (7) other expenses that Seller will pay under other provisions of this contract.
- B. <u>Buyer's Expenses</u>: Buyer will pay for the following at or before closing:
  - (1) all loan expenses and fees;
  - (2) preparation of any deed of trust;
  - (3) recording fees for the deed and any deed of trust;
  - (4) premiums for flood insurance as may be required by Buyer's lender;
  - (5) one-half of any escrow fee;
  - (6) other expenses that Buyer will pay under other provisions of this contract.

#### 14. PRORATIONS:

#### A. Prorations:

- (1) Interest on any assumed loan, taxes, rents, and any expense reimbursements from tenants will be prorated through the closing date.
- (2) If the amount of ad valorem taxes for the year in which the sale closes is not available on the closing date, taxes will be prorated on the basis of taxes assessed in the previous year. If the taxes for the year in which the sale closes vary from the amount prorated at closing, the parties will adjust the prorations when the tax statements for the year in which the sale closes become available. This Paragraph 14A(2) survives closing.
- (3) If Buyer assumes a loan or is taking the Property subject to an existing lien, Seller will transfer all reserve deposits held by the lender for the payment of taxes, insurance premiums, and other charges to Buyer at closing and Buyer will reimburse such amounts to Seller by an appropriate adjustment at closing.
- B. Rollback Taxes: If Seller changes the use of the Property before closing or if a denial of a special valuation on the Property claimed by Seller results in the assessment of additional taxes, penalties, or interest (assessments) for periods before closing, the assessments will be the obligation of the Seller. If this sale or Buyer's use of the Property after closing results in additional assessments for periods before closing, the assessments will be the obligation of Buyer. This Paragraph 14B survives closing.
- C. Rent and Security Deposits: At closing, Seller will tender to Buyer all security deposits and the following advance payments received by Seller for periods after closing: prepaid expenses, advance rental payments, and other advance payments paid by tenants. Rents prorated to one party but received by the other party will be remitted by the recipient to the party to whom it was prorated within 5 days after the rent is received. This Paragraph 14C survives closing.

#### 15. DEFAULT:

٩.	If Buyer fails	to comply w	ith this contract,	Buyer is in	default and	Seller may:
----	----------------	-------------	--------------------	-------------	-------------	-------------

- (1) terminate this contract and receive the earnest money, as liquidated damages and as Seller's sole remedy; or
- (2) seek any other relief provided by law. Seller 📮 may 🖼 may not enforce specific performance.

(TAR-1802) 1-26-10 Initialed for Identification by Seller <u>J.k.</u>, and Buyer <u>CD</u>, Page 8 of 13

- B. If, without fault, Seller is unable within the time allowed to deliver the estoppel certificates, survey or the commitment, Buyer may:
  - (1) terminate this contract and receive the earnest money, less any independent consideration under Paragraph 7B(1), as liquidated damages and as Buyer's sole remedy; or
  - (2) extend the time for performance up to 15 days and the closing will be extended as necessary.
- C. Except as provided in Paragraph 15B, if Seller fails to comply with this contract, Seller is in default and Buyer may:
  - (1) terminate this contract and receive the earnest money, less any independent consideration under Paragraph 7B(1), as liquidated damages and as Buyer's sole remedy; or
  - (2) enforce specific performance, or seek such other relief as may be provided by law, or both.
- **16. CONDEMNATION:** If before closing, condemnation proceedings are commenced against any part of the Property, Buyer may:
  - A. terminate this contract by providing written notice to Seller within 15 days after Buyer is advised of the condemnation proceedings and the earnest money, less any independent consideration paid under Paragraph 7B(1), will be refunded to Buyer; or
  - B. appear and defend in the condemnation proceedings and any award will, at Buyer's election, belong to:
    - (1) Seller and the sales price will be reduced by the same amount; or
    - (2) Buyer and the sales price will not be reduced.
- 17. ATTORNEY'S FEES: If Buyer, Seller, any broker, or any escrow agent is a prevailing party in any legal proceeding brought under or with relation to this contract or this transaction, such party is entitled to recover from the non-prevailing parties all costs of such proceeding and reasonable attorney's fees. This Paragraph 17 survives termination of this contract.

#### 18. ESCROW:

- A. At closing, the earnest money will be applied first to any cash down payment, then to Buyer's closing costs, and any excess will be refunded to Buyer. If no closing occurs, escrow agent may require payment of unpaid expenses incurred on behalf of the parties and a written release of liability of escrow agent from all parties.
- B. If one party makes written demand for the earnest money, escrow agent will give notice of the demand by providing to the other party a copy of the demand. If escrow agent does not receive written objection to the demand from the other party within 15 days after the date escrow agent sent the demand to the other party, escrow agent may disburse the earnest money to the party making demand, reduced by the amount of unpaid expenses incurred on behalf of the party receiving the earnest money and escrow agent may pay the same to the creditors.
- C. Escrow agent will deduct any independent consideration under Paragraph 7B(1) before disbursing any earnest money to Buyer and will pay the independent consideration to Seller.
- D. If escrow agent complies with this Paragraph 18, each party hereby releases escrow agent from all claims related to the disbursal of the earnest money.
- E. Notices under this Paragraph 18 must be sent by certified mail, return receipt requested. Notices to escrow agent are effective upon receipt by escrow agent.
- F. Any party who wrongfully fails or refuses to sign a release acceptable to escrow agent within 7 days after receipt of the request will be liable to the other party for liquidated damages in an amount equal to the sum of: (i) three times the amount of the earnest money; (ii) the earnest money; (iii) reasonable attorney's fees; and (iv) all costs of suit.

Sl	_ and Buyer <u>(</u>
Initialed for Identification by Seller	_ and Buyer,

Page 9 of 13

Cor	nme	rcial Contract - Unimpr	oved Property Concerning	Old Relaince Road
	G.	in accordance we connection with the not incur any expering good faith to an with the provision	ith Section 1031 of the Intendence contemplated exchange will ense or liability with respect to range and consummate the exc	saction as a part of an exchange of like-kind properties rnal Revenue Code, as amended. All expenses is be paid by the exchanging party. The other party we the exchange. The parties agree to cooperate fully another so as to comply to the maximum extent feasible al Revenue Code. The other provisions of this contract exchange fails to occur.
19.	MA	TERIAL FACTS:	To the best of Seller's knowledg	ge and belief: (Check only one box.)
	A.	Seller is not awar Condition Stateme		he Property except as stated in the attached Proper
	В.	<ul> <li>(1) any subsurfac</li> <li>(2) any pending</li> <li>(3) any environm</li> <li>(4) whether the F waste, a dum</li> <li>(5) whether rade paint, toxic m pollutants or end</li> <li>(6) any wetlands</li> <li>(7) any threatened</li> <li>(8) any present</li> <li>(9) any contemp detrimentally</li> </ul>	nental hazards or conditions that Property is or has been used for up site or landfill, or any undergron, asbestos containing mate hold (to the extent that it adver- contaminants of any nature now as defined by federal or state and or endangered species or the or past infestation of wood-desti	ngs, or improvements; Ination, or assessment affecting the Property; It materially affect the Property; If the storage or disposal of hazardous materials or tox Tound tanks or containers; Irials, urea-formaldehyde foam insulation, lead-base Issely affects the health of ordinary occupants), or other Is we exist or ever existed on the Property; Is wor regulation, on the Property; Is wor regulation, on the Property; Is improvements; Is property or surrounding area that would materially and property;
		(Describe any exc	ceptions to (1)-(10) in Paragrap	h 12 or an addendum.)
	hai pai to t A.	nd-delivered, maile rties addresses or the broker represe Seller also conser	ed by certified mail return rece facsimile numbers stated in Pa nting the party to whom the not nts to receive any notices by e-	nis contract must be in writing and are effective whe ipt requested, or sent by facsimile transmission to the aragraph 1. The parties will send copies of any notice ices are sent. mail at Seller's e-mail address stated in Paragraph 1. mail at Buyer's e-mail address stated in Paragraph 1.
21.	rela sul a r	ated to this contra bmit the dispute to nutually acceptable	nct that may arise. If the dispumediation before resorting to a mediator. This paragraph sur	potiate in good faith in an effort to resolve any disput ute cannot be resolved by negotiation, the parties we inhitration or litigation and will equally share the costs of vives termination of this contract. This paragraph does mea court of competent jurisdiction.
22.	AG	REEMENT OF TH	IE PARTIES:	
	Α.	permitted assigns any term or condi	. This contract is to be construct	r heirs, executors, representatives, successors, and in accordance with the laws of the State of Texas. Ald to be invalid or unenforceable, the remainder of the
	В.	This contract conf	tains the entire agreement of th	e parties and may not be changed except in writing.
	C.	If this contract is counterparts, colle	executed in a number of identic ectively, constitute one agreem	cal counterparts, each counterpart is an original and a ent.
(TA	R-18	302) 1-26-10	Initialed for Identification by Seller	S and Buyer D Page 10 of 1

Co	mme	rcial C	Contract	- Unim	roved	Property	Conce	ming _				010	d I	Rela	ince	Road				
	0000000	(1) (2) (3) (4) (5) (6) (7)	Prope Comm Comm Comm Notice Adder	rty De iercia iercia iercia to Pu idum idum	Scripti Conti Propo Conti rchas for Co	on Extract Firerty Coract Ader of Rastal Apperty	nibit ide nancing onditior Idendu Real Pro rea Pr Locate	entified g Adde n State m for operty operty d Sea	d in Fendu emer Spec in a (TA	Para im (Ta cial F Wa R-19	ck all th graph 2 FAR-19 AR-140 Provision ter Dist 915); the Gulf	2; 31); 8); ns (TA rict (MU	IR- UD	-1940) ));	1170	ay (T/	4R-1	916);		
	SF								•	•	s determir approprie		-			addenda	a whic	:h are pr	omulgate	ed by
	E.	of a		ıre lia	bility	under	this co	intract			ct. If Bu the ass									
23.	per	rform	nance.	If the	last d	ay to p	perforn	n und	er a	prov	partie vision o until the	f this c	con	ntract	falls c	n a S	atur	day, S	unday	y, or

#### **25. ADDITIONAL NOTICES:**

Sunday, or legal holiday.

A. Buyer should have an abstract covering the Property examined by an attorney of Buyer's selection, or Buyer should be furnished with or obtain a title policy.

24. EFFECTIVE DATE: The effective date of this contract for the purpose of performance of all obligations is

the date the escrow agent receipts this contract after all parties execute this contract.

- B. If the Property is situated in a utility or other statutorily created district providing water, sewer, drainage, or flood control facilities and services, Chapter 49, Texas Water Code, requires Seller to deliver and Buyer to sign the statutory notice relating to the tax rate, bonded indebtedness, or standby fees of the district before final execution of this contract.
- C. Notice Required by §13.257, Water Code: "The real property, described below, that you are about to purchase may be located in a certificated water or sewer service area, which is authorized by law to provide water or sewer service to the properties in the certificated area. If your property is located in a certificated area there may be special costs or charges that you will be required to pay before you can receive water or sewer service. There may be a period required to construct lines or other facilities necessary to provide water or sewer service to your property. You are advised to determine if the property is in a certificated area and contact the utility service provider to determine the cost that you will be required to pay and the period, if any, that is required to provide water or sewer service to your property. The undersigned purchaser hereby acknowledges receipt of the foregoing notice at or before the execution of a binding contract for the purchase of the real property described in the notice or at closing of purchase of the real property." The real property is described in Paragraph 2 of this contract.
- D. If the Property adjoins or shares a common boundary with the tidally influenced submerged lands of the state, §33.135 of the Texas Natural Resources Code requires a notice regarding coastal area property to be included as part of this contract.

(TAR-1802) 1-26-10

Initialed for Identification by Seller 2, and Buyer 0,

Page 11 of 13

Commerci	al Contract - Unimproved Property Concerning	Old Relaince Road
C	the Property is located seaward of the Gulf Intracoas Code, requires a notice regarding the seaward location	tal Waterway, §61.025, Texas Natural Resources on of the Property to be included as part of this
ir b d	the Property is located outside the limits of a municinate extra-territorial jurisdiction (ETJ) of a municipality the municipality. Each municipality maintains a letermine if the Property is located within a municipal ocated in the general proximity of the Property for furth	y and may now or later be subject to annexation map that depicts its boundaries and ETJ. To lity's ETJ, Buyer should contact all municipalities
	Brokers are not qualified to perform property inspections to determine compliance	

- assessments, or inspections to determine compliance with zoning, governmental regulations, or laws. Buyer should seek experts to perform such services. Buyer should review local building codes, ordinances and other applicable laws to determine their effect on the Property. Selection of inspectors and repairmen is the responsibility of Buyer and not the brokers.

READ THIS CONTRACT CAREFULLY. The brokers and agents make no representation or recommendation as to the legal sufficiency, legal effect, or tax consequences of this document or transaction. CONSULT your attorney BEFORE signing.

Seller: DDB Old Reliance, LLC	Buyer: Denison Construction, Inc.
By: Blake A. Rue  By (signature): Printed Name: Blake A. Rue  Title: Managing Member	By: Colby Denison  By (signature):  Printed Name: Colby Denison  Title: President
Ву:	By;
By (signature): Printed Name: Title:	The state of the s

RETURN TO:

ALAMO TITLE COMPANY

901 S. MOPAC EXPRESSWAY

BLDG. III, SUITE 100

AUSTIN, TEXAS 78746-5776

GF# HANGO GIGH - Company

For the contract of the co

DBB Old Reliance Road, LLC 3002 Kerbey Lane Austin, TX 78703 Doc 8k Vol Pa 01079595 OR 9961 92

Bill & Return to: University Title Company P.O. Drawer DT College Station, Texas 77841

Space above for Recorder's use only

NOTICE OF CONFIDENTIALITY RIGHTS: IF YOU ARE A NATURAL PERSON, YOU MAY REMOVE OR STRIKE ANY OF THE FOLLOWING INFORMATION FROM THIS INSTRUMENT BEFORE IT IS FILED FOR RECORD IN THE PUBLIC RECORDS: YOUR SOCIAL SECURITY NUMBER OR YOUR DRIVER'S LICENSE NUMBER.

# SPECIAL WARRANTY DEED WITH VENDOR'S LIEN (VENDOR'S LIEN RESERVED AND ASSIGNED TO THIRD PARTY LENDER)

STATE OF UTAH )
COUNTY OF SANPETE, SS: )

KNOW ALL MEN BY THESE PRESENTS THAT the undersigned, OLD RELIANCE ROAD, LLC, a Texas limited liability company (the "Grantor"), of 130 West 300 North, Ephraim, Sanpete County, Utah 84627, in consideration of the sum of TEN DOLLARS (\$10.00) and other good and valuable consideration paid to the Grantor by the Grantee hereinafter named, the receipt and sufficiency of which is hereby acknowledged, and for the further consideration of the execution and delivery by the Grantee of that certain promissory note of even date herewith in the principal sum of \$970,000.00, payable to the order of David Middleton, as therein specified, providing for acceleration of maturity and for attorney's fees, the payment of which note is secured by the vendor's lien herein retained and is additionally secured by a deed of trust of even date herewith to Thomas H. Daniel, Trustee, has GRANTED, SOLD AND CONVEYED, and by these presents does hereby GRANT, SELL AND CONVEY unto DBB OLD RELIANCE, LLC, a Texas limited liability company (the "Grantee"), whether one or more, of 3002 Kerbey Lane, Austin, Texas 78703, all of the Grantor's right, title and interest in and to the following described real property, to wit:

All that certain tract or parcel of land lying and being situated in the STEPHEN F. AUSTIN LEAGUE, No. 10, Abstract No. 63, Bryan, Brazos County, Texas and being part of the 102.545 acre Tract B lying northeast of State Highway No. 6 - East Bypass as described in the Declaration of Trust Capacity of Venture 102 to Keith Chunn, Jr., Successor Trustee, recorded in Volume 3029, Page 139, Official Records of Brazos County, Texas (O.R.B.C.) and being more particularly described by metes and bounds as follows:

COMMENCING: at a 6" cedar post fence corner found marking the original north corner of the said 102.545 acre Tract B, same being a four-way corner between the 25 acre and 50 acre Helen Bailey et al tracts recorded in Volume 2154, Page 336 (O.R.B.C.), the 202.3 acre Richard H. Harrison, III, Trustee remainder tract recorded in Volume 2563, Page 201 (O.R.B.C.), and the 12.91 acre Lot 1, Block 1, Luv Homes Subdivision as recorded in Volume 5683, Page 117 (O.R.B.C.);

THENCE: S 48° 07' 30" E (called S 45° E) along the common line between the beforesaid 102.545 acre tract and the 202.3 acre tract, adjacent to a fence, for a distance of 399.39 feet to a 1/2-inch iron rod set for the POINT OF BEGINNING, from whence a found 1/2-inch iron rod bears N 40° 16' 50" E at a distance of 0.80 feet for reference;

THENCE: S 48° 07' 30" E (called S 45° E) continuing along said common line for a distance of 1732.61 feet to a found 1/2-inch iron rod, said iron rod also being in the northwest margin of a public road commonly known as Old Reliance Road;

THENCE: S 41° 53' 00" W (called S 45° W) along said line of Old Reliance Road for a distance of 774.50 feet to a 1/2-inch iron rod set for corner, from whence a found 1/2-inch iron rod marking the most easterly corner of a 24.496 acre State Highway No. 6 (Earl Rudder Freeway) right-of-way tract as described in the Eminent Domain proceedings of the State of Texas, et al vs. F. W. Wheeler, et al, recorded in Volume 275, Page 727, Brazos County Deed Records (B.C.D.R.) bears S 41° 53' 00" W at a distance of 404.05 feet for reference;

THENCE: N 40° 04' 27" W into the interior of the said 102.545 acre tract, said line also being the northeast line of the 100-foot wide Gulf States Utility Company Easement described in Volume 130, Page 434 (B.C.D.R.); for a distance of 802.17 feet to a 1/2-inch iron rod set for corner;

THENCE: N 49° 45' 27" W continuing along said easement line for a distance of 479.25 feet to a 1/2-inch iron rod set for corner;

THENCE: N 36° 01' 39" E for a distance of 260.57 feet to a 1/2-inch iron rod set for corner;

THENCE: N 49° 43' 10" W for a distance of 200.87 feet to a 1/2-inch iron rod set for corner;

THENCE: S 40° 16' 50" W for a distance of 260.00 feet to a 1/2-inch iron rod set for corner, said iron rod also being in the beforementioned northeast line of the Gulf States Utility Company Easement;

THENCE: N 49° 45' 27" W for a distance of 220.00 feet along said easement to a 1/2-inch iron rod set for corner, said iron rod also being in the southeast line of the beforementioned Lot 1, Block 1, Luv Homes Subdivision;

THENCE: N 40° 16′ 50" E (Subdivision call N 43° 28′ 57" E) along the southeast line of said Lot 1, Block 1 for a distance of 688.62 feet to the POINT OF BEGINNING and containing 26.241 acres of land, more or less;

#### SAVE AND EXCEPT FROM SAID 26.241 ACRES THE FOLLOWING:

Being all that certain 1.287 acre parcel of land, located in the Stephen F. Austin Survey, Abstract No. 63 in Brazos County and being part of a called 26.241 acre tract from Keith Chunn, Jr., Successor Trustee, pursuant to Declaration of Trust Capacity of Venture 102 to BCS Development Company recorded in Volume 6901, Page 66 of the Official Records of Brazos County, Texas (ORBCT) and being more particularly described as follows:

BEGINNING at a 1/2-iron rod found for the easterly corner of the herin described tract in the existing fenced ROW of Old Reliance Road, said corner being the most easterly corner of the said 26.241 acre tract;

THENCE S 41°53'16" W 774.50 feet along the existing fenced ROW of Old Reliance Road to a 1/2-inch rod found for the most southerly corner of the said 26.241 acre tract;

THENCE N 40°04'27" W 78.98 feet along the southwesterly line of the said 26.241 acre tract to a 1/2" iron rod set for corner;

THENCE N 42'41'05" E 763.54 feet to a 1/2-inch iron rod set in the northeasterly line of the said 26.241 acre tract for the northerly corner of the herin described tract;

THENCE S 48'06'28" E 67.57 feet to the POINT OF BEGINNING and containing 1.287 acres of land more or less;

(the "Property") subject, however, to any and all restrictions, easement, covenants and conditions, if any, relating to the Property filed in the real property records of the County of Brazos, State of Texas, and the matters and instruments identified in Exhibit A attached hereto;

-3-

TO HAVE AND TO HOLD the above Property, together with all and singular the rights and appurtenances thereto in anywise belonging, unto the Grantee's, the Grantee's heirs, executors, administrators, successors and/or assigns forever; and the Granter does hereby bind the Grantor's heirs, executors, administrators, successors and/or assigns to WARRANT AND FOREVER DEFEND all and singular the said Property unto the Grantee, the Grantee's heirs, executors, administrators, successors and/or assigns, against every person whomsoever lawfully claiming or to claim the same or any part thereof, except as to the reservations from and exceptions to conveyance and warranty, but only when the claim is by, through or under Grantor and not otherwise.

But it is expressly agreed that the Vendor's Lien, as well as Superior Title in and to the above Property, is retained against the above Property, premises and improvements until the above described note and all interest thereon are fully paid according to the face, tenor, effect and reading thereof, when this Deed shall become absolute. David Middleton, at the instance and request of the Grantee herein, having advanced and paid in cash to the Grantor herein that portion of the purchase price of the Property as is evidenced by the Note, the Vendor's Lien, together with the Superior Title to the above Property, is retained herein for the benefit of the said Lender and the same are hereby TRANSFERRED AND ASSIGNED to the Lender, its successors and assigns.

Taxes have been prorated as of the date of this Deed. Grantee assumes payment of all ad valorem taxes, standby fees and assessments for the year 2010 and all subsequent years.

EXECUTED this 3 day of November, 2010.

**GRANTOR:** 

OLD RELIANCE ROAD, LLC, a Texas Limited Liability Company

Matthew A. Nielson, Its Manager Grantee's Address;

3002 Kerbey Lane Austin, TX 78703

#### ACKNOWLEDGMENT

STATE OF UTAH
COUNTY OF SANPETE, 85:

The foregoing instrument was acknowledged before me on the Z3\(\textit{L}\) disy of November, 2010, by Matthew A. Nielson, as the Manager of Old Reliance Road, LLC, a Texas limited liability company, on behalf of said company.

IN WITNESS WHEREOF, I have hereunto subscribed my name and affixed my official seal, on the day set forth above.

Notary Public

My Commission expires: An. 29. 7

Notary PUNCL ANGIE PARISH Commission BY7783 Wy Commission Expires January 29, 2013 State of Utah

# Exhibit A Reservations from and Exceptions to Conveyance and Warranty

- 1. All oil, gas and other minerals, together with the rights of ingress and egress for developing, mining, producing and transporting the same, heretofore reserved or conveyed by predecessors in title.
- 2. Any portion of the Property located within the boundaries of any roadway or highway.

3. Easement:

From:

E.E. Yeager

To:

**Gulf States Utilities** 

Date:

June 13, 1947

Recorded:

Volume 130, Page 434, Deed Records of Brazos County, Texas

4. Easement:

From:

Rose Carrabo, et al.

To:

Lone Star Gas Company

Date:

October 16, 1939

Recorded:

Volume 102, Page 62, Deed Records of Brazos County, Texas

Modified and Partially Released:

Recorded:

Volume 605, Page 523, Official Records of Brazos County, Texas

5. Easement:

From:

F.W. "Bert" Wheeler, Trustee

To:

City of Bryan September 10, 1974

Date: Recorded:

Volume 333, Page 548, Deed Records of Brazos County, Texas

6. Easement:

From:

F.W. "Bert" Wheeler, Trustee

To:

Ferguson Crossing Pipeline Company

Date:

December 14, 1981

Recorded:

Volume 508, Page 190, Deed Records of Brazos County, Texas

7. Easement:

From:

F.W. "Bert" Wheeler, Trustee

To:

Andrus Pipeline Corporation

Date:

February 17, 1983

Recorded:

Volume 562, Page 377 and 381, Deed Records of Brazos County, Texas

8. Easement:

From:

F.W. "Bert" Wheeler, Trustee

To:

Ferguson Crossing Pipe Line Company

Date:

December 14, 1981

Recorded:

Volume 508, Page 202, Deed Records of Brazos County, Texas

.....

9. Easement:

From:

Keith Chunn, Jr.

To: Date: City of Bryan

Recorded:

August 24, 2005 Volume 6901, Page 96, Official Records of Brazos County, Texas

10. Easement:

From:

Keith Chunn, Jr.

To: Date: City of Bryan August 24, 2005

Recorded:

Volume 6901, Page 101, Official Records of Brazos County, Texas

11. Easement:

From:

John Carrabo, et al.

To:

**Humble Pipe Line Company** 

Date:

June 14, 1919

Recorded:

Volume 48, Page 563, Deed Records of Brazos County, Texas

12. Roadway Reservation to Well Site in Deed:

By:

Keith Chunn, Jr., Successor Trustee

To:

**BCS Development Company** 

Date:

August 24, 2005

Recorded:

Volume 6901, Page 66, Official Records of Brazos County, Texas

13. Mineral Reservation in Deed:

By:

Keith Chunn, Jr., Successor Trustee

To:

**BCS Development Company** 

Date:

August 24, 2005

Recorded:

Volume 6901, Page 66, Official Records of Brazos County, Texas

14. Waiver of Surface Use:

From:

BWOC, Inc. Venture 102

To:

August 24, 2005

Date: Recorded:

Volume 6901, Page 57, Official Records of Brazos County, Texas

15. Memorandum of Oil and Gas Lease, and all terms, conditions and stipulations therein:

Lessor:

Bert Wheeler, Inc., et al.

Lessee:

Amalgamated Bonanza Petroleum, Ltd.

Date:

June 1, 1977

Recorded:

Volume 378, Page 325, Deed Records of Brazos County, Texas

Amended:

Recorded:

Volume 41, Page 420, Oil & Gas Lease Records, Brazos County, Texas

Doc 8k Vol Ps 01079595 OR 9961

Filed for Record in: BRAZOS COUNTY

On: Dec 21,2010 at 02:29P

As a Recordings

Document Number:

01079595

Amount

36.00

Receipt Humber - 404040

Krystal Ocon

STATE OF TEXAS

I hereby certify that this instrument was filed on the date and time stamped hereon by me and was duly recorded in the volume and page of the Official Public records of:

**BRAZOS COUNTY** 

as stamped hereon by me.

Dec 21,2010

HONDRABLE KAREN MCQUEEN, COUNTY CLERK BRAZOS COUNTY

Secretary of State P.O. Box 13697 Austin, TX 78711-3697 FAX: 512/463-5709

Filing Fee: \$300



# Certificate of Formation Limited Liability Company

Filed in the Office of the Secretary of State of Texas Filing #: 801340839 11/09/2010 Document #: 339543670002 Image Generated Electronically for Web Filing

## Article 1 - Entity Name and Type

The filing entity being formed is a limited liability company. The name of the entity is:

### DBB Old Reliance, LLC

## Article 2 - Registered Agent and Registered Office

A. The initial registered agent is an organization (cannot be company named above) by the name of:

#### OR

▼B. The initial registered agent is an individual resident of the state whose name is set forth below:

Name:

#### Blake Andrew Rue

C. The business address of the registered agent and the registered office address is:

#### Street Address:

# 3002 Kerbey Lane Austin TX 78703

## **Consent of Registered Agent**

A. A copy of the consent of registered agent is attached.

OR

B. The consent of the registered agent is maintained by the entity.

### Article 3 - Governing Authority

A. The limited liability company is to be managed by managers.

## OR

B. The limited liability company will not have managers. Management of the company is reserved to the members. The names and addresses of the governing persons are set forth below:

Managing Member 1: Blake Andrew Rue

Title: Managing Member

Address: PO Box 302663 Austin TX, USA 78703

Managing Member 2: David Middleton

Title: Managing Member

Address: 2509 Terryhill Place Austin TX, USA 78703

Managing Member 3: Britt Hall Benton

Title: Managing Member

Address: PO Box 302663 Austin TX, USA 78703

#### Article 4 - Purpose

The purpose for which the company is organized is for the transaction of any and all lawful business for which limited liability companies may be organized under the Texas Business Organizations Code.

Organizer

The name and address of the organizer are set forth below.

Blake Rue

3002 Kerbey Lane, Austin, Texas 78703

Effectiveness of Filing

A. This document becomes effective when the document is filed by the secretary of state.

OR

B. This document becomes effective at a later date, which is not more than ninety (90) days from the date of its signing. The delayed effective date is:

Execution

The undersigned affirms that the person designated as registered agent has consented to the appointment. The undersigned signs this document subject to the penalties imposed by law for the submission of a materially false or fraudulent instrument and certifies under penalty of perjury that the undersigned is authorized under the provisions of law governing the entity to execute the filing instrument.

Signature of Organizer
FILING OFFICE COPY

**Blake Rue** 

3



Home

Contact Us, Agency Info

Forms, Laws & Contracts

News & Public Data

Licenses: Apply/Renew

Education & Exams

Inspector Complaints, Information ConsumerInfo

Please Note: The information in this Licensee Info Search page is refreshed each night from our main computer system records. For example, if you have changed your mailing address online today, the new address will not show up on this page until tomorrow.

# TREC Licensee Info Search w/ sponsor info & completed MCE and SAE

Tip: A License Number search is faster than a Name search.

License Type: Salesperson or Broker Inspector E.R.W. License Number or Name: "LastName, FirstName" or "Business Name" 437687 Search (see search tips)

Licensee Details for: Salesperson or Broker - "Benton, Britt Hall"

Licensee Name Lic. Nbr Lic. Type Lic. Status Exp. Date Fingerprint Status

07/31/2012 Fingerprinting requirements have been met. Benton, Britt Hall 437687 Broker

Licensee Email Address (see disclosure policy) Licensee Phone

Optional: any part of name (for name searches only)

click for email address

Permanent Mailing Address

**Business Physical Address** 

2403 ROCKMOOR **AUSTIN, TX 78703**  3701 N LAMAR SUITE 206

AUSTIN, TX 78705

#### Education Information

This licensee may be subject to MCE Requirements - which mandates completion of 15 hours of MCE courses (including the

3 hr TREC Legal Update course and the 3 hr TREC Ethics course). Regarding "duplicate" courses, see 22 TAC Sec. 535.92(g).

Also, please see our MCE FAQs page.

#### Completed Courses

Course Date	Course Nbr	Course Name	Provider Name	Total I Hrs	_egal Hrs
07/19/2010	18657	TREC LEGAL UPDATE MCE (L) (ONLINE EXAM)		3	3
05/07/2010	19041	20TH ANNUAL OUTLOOK FOR TEXAS LAND MARKETS	REAL ESTATE CENTER	12	0
05/07/2010	18650	TREC ETHICS MCE (E)	REAL ESTATE CENTER	3	3
07/25/2008	17086	IT'S GOOD TO BE GREEN	TEXAS TECH UNIVERSITY CPD	9	0
07/25/2008	16503	TREC LEGAL UPDATE AND ETHICS MCE (EL) (INCLUDES TREC L & E)	TEXAS TECH UNIVERSITY CPD	3	3
07/25/2008	16503	TREC LEGAL UPDATE AND ETHICS MCE (EL) (INCLUDES TREC L & E)	TEXAS TECH UNIVERSITY CPD	3	3
07/21/2006	14202	TEXAS LEGAL UPDATE (EL) (INCUDLES TREC LEGAL & ETHICS)	TEXAS TECH UNIVERSITY CPD	3	3
07/21/2006	14202	TEXAS LEGAL UPDATE (EL) (INCUDLES TREC LEGAL & ETHICS)	TEXAS TECH UNIVERSITY CPD	3	3
04/04/2005	6100	ALL RELATED (EXCEPT R.E.)	SCHOOLS FROM WHICH RELATED CREDIT IS ACCEPTED	540	0
11/18/2004	13724	ANATOMY OF A PURCHASE AGREEMENT	FULBRIGHT & JAWORSKI LLP	1	0
10/04/2004	0511	REAL ESTATE MARKETING I	STATE UNIV OF NY COLLEGE TECHNOLOGY AT CANTON	30	0
08/21/2001	0412	REAL ESTATE FINANCE II	STATE UNIV OF NY COLLEGE TECHNOLOGY AT CANTON	30	0
10/19/2000	0511	REAL ESTATE MARKETING I	STATE UNIV OF NY COLLEGE TECHNOLOGY AT CANTON	30	0

## MF RCV'D Wednesday, June 15, 2011 4:30 PM

				_
07/24/1999	0911 REAL ESTATE INVESTMENTS I	ALL OUT OF STATE SCHOOLS	30	0
02/28/1998	0911 REAL ESTATE INVESTMENTS I	ALL OUT OF STATE SCHOOLS	30	0
07/31/1996	1021 RES INSPECTION RE AGENTS	SPENCER SCHOOL OF REAL ESTATE	30	0
05/31/1994	0711 REAL ESTATE BROKERAGE I	SPENCER SCHOOL OF REAL ESTATE	30	0
05/23/1994	6100 ALL RELATED (EXCEPT R.E.)	SCHOOLS FROM WHICH RELATED CREDIT IS ACCEPTED	90	0
03/31/1994	0411 REAL ESTATE FINANCE I	SPENCER SCHOOL OF REAL ESTATE	30	0
03/31/1994	0111 REAL ESTATE PRINCIPLES I	SPENCER SCHOOL OF REAL ESTATE	30	0

## Sponsoree Information (1 sponsorees)

Sponsoree Name	Lic. Nbr	License Type	Lic. Status	Exp. Date	Spons. Date	Fingerprint Status
Benton, Stacy Lynn	531776	Salesperson	Active	11/30/2012	12/31/2009	Fingerprinting requirements have been met.

# New Licensee Info Search

Site Map \* Privacy & Security Policy \* Open Records \* Linking to TREC site \* Accessibility

Texas Online (texas.gov) \* Statewide Search \* Texas Homeland Security \* Where the Money Goes \* Report Fraud

Secretary of State P.O. Box 13697 Austin, TX 78711-3697 FAX: 512/463-5709

Filing Fee: \$300



# Certificate of Formation Limited Liability Company

Filed in the Office of the Secretary of State of Texas Filing #: 800774076 02/15/2007 Document #: 160664340002 Image Generated Electronically for Web Filing

#### Article 1 - Entity Name and Type

The filing entity being formed is a limited liability company. The name of the entity is:

# Oryx Commercial Properties, LLC

The name of the entity must contain the words "Limited Liability Company" or "Limited Company," or an accepted abbreviation of such terms. The name must not be the same as, deceptively similar to or similar to that of an existing corporate, limited liability company, or limited partnership name on file with the secretary of state. A preliminary check for "name availability" is recommended.

#### Article 2 – Registered Agent and Registered Office

A. The initial registered agent is an organization (cannot be company named above) by the name of:

#### OR

▼B. The initial registered agent is an individual resident of the state whose name is set forth below:

#### Name:

#### Britt H Benton

C. The business address of the registered agent and the registered office address is:

#### Street Address:

## 3701 N Lamar

Suite 206 Austin TX 78705

#### **Article 3 - Governing Authority**

A. The limited liability company is to be managed by managers.

#### OR

☑B. The limited liability company will not have managers. Management of the company is reserved to the members. The names and addresses of the governing persons are set forth below:

#### Managing Member 1: Britt H Benton

Title: Managing Member

Address: 3701 N. Lamar Suite 206 Austin TX, USA 78705

#### Article 4 - Purpose

The purpose for which the company is organized is for the transaction of any and all lawful business for which limited liability companies may be organized under the Texas Business Organizations Code.

#### **Supplemental Provisions / Information**

[The attached addendum, if any, is incorporated herein by reference.]

# Organizer

The name and address of the organizer are set forth below.

Britt Hall Benton

3701 N Lamar, Suite 206 Austin, Texas 78705

# Effectiveness of Filing

A. This document becomes effective when the document is filed by the secretary of state.

#### OR

TB. This document becomes effective at a later date, which is not more than ninety (90) days from the date of its signing. The delayed effective date is:

# Execution

The undersigned signs this document subject to the penalties imposed by law for the submission of a materially false or fraudulent instrument.

# **Britt H Benton**

Signature of Organizer

FILING OFFICE COPY

4



# FORM FOR QUALIFIED NEIGHBORHOOD ORGANIZATIONS TO SUBMIT TO TOHCA FOR QUANTIFIABLE COMMUNITY PARTICIPATION

# Texas Department of Housing and Community Affairs

Certify to each requirement by checking each box as required and accurately filling in all blanks. All attachments must be included in QCP submission package.

1.	This organization is submitting this form and attachments regarding the following proposed application:  Development Name: Merrit Bryan Station Serior Village  Development Location: N. of Hwy to and W of old Relience  Development City: Bryan Development County: Brazos
2.	The persons signing this form have the authority to sign on behalf of this organization.  Organization Name:  1st Contact Name and Title:  1st Contact Mailing Address:  1st Contact City:  1st Contact City:  1st Contact Day Phone:  1st Contact Evening Phone:  1st Contact Evening Phone:  1st Contact Evening Phone:  1st Contact Evening Phone:  1st Contact E-Mail:  1st Contact E-Mail:
3.	This organization is also providing the following additional contact and information for our organization:  2nd Contact Name:  2nd Contact Mailing Address:  2nd Contact City:  2nd Contact City:  2nd Contact Day Phone:  2nd Contact Evening Phone:  2nd Contact Evening Phone:  2nd Contact Evening Phone:  2nd Contact E-Mail: ROBERT HOLLIES
4.	Boundary Description and Map: Provide a written description of the geographical boundaries of the neighborhood organization. (Example: North boundary is Main St, East boundary is a railroad track, South boundary is First St and West boundary is Jones Ave) Submit a boundary map. The boundary map should be legible, clearly marked with the geographical boundaries of the neighborhood organization, and indicate the location of the proposed development. The written description and boundary map should have the same geographical boundaries.  Written Boundary Description:  See attacked

5,	This organization certifies that the boundaries of this organization include the proposed Development site in it entirety. This organization acknowledges that annexations after March 1, 2011 are not considered eligible boundaries and a site that is only partially within the boundaries will not satisfy the requirement that the boundaries contain the proposed Development site.
6.	This organization certifies that it meets the definition of "Neighborhood Organization"; defined as an organization of persons living near one another within the organization's defined boundaries that contain the proposed Development Site and that has a primary purpose of working to maintain or improve the general welfare of the neighborhood. This organization further certifies that it is a (must check on of the following boxes):
	Homeowners Association
	Property Owners Association
	Resident Council and our members occupy the existing development
	Other (Explain)
7.	Certification of Record: Choose one box. Registration with the county or with the Secretary of State both require proof of registration. All 3 selections require evidence of the organization's existence (ex. bylaws, newsletter minutes, etc.) and the process to provide notice to persons living within the boundaries to join or participate in the affairs of the organization (ex: letter, posting notice, etc.).
	This organization certifies that it was:
	On record, as of March 1, 2011, with the county in which the development is proposed to be located (Attach documentation from the county of registration and required documentation)
	On record, as of March 1, 2011, with The Secretary of State as an incorporated entity in good standing (Attach documentation from the Secretary of State of registration and required documentation)
	Requesting to be on record, as of March 1, 2011, with The Texas Department of Housing and Community Affairs (the "Department"). (Attach required documentation)
8.	Statement of Support/Opposition: (Choose only one box and clearly and concisely state at least one or mor reason(s) for the organization's support/opposition; use additional sheets, as needed.)
	This organization certifies that we:
	Support the application for Competitive Housing Tax Credits referenced above for the following reasons:  UR ARCH NEEDS RESPONSIBLE DEVELOPMENT & I  Little of Bryan has a significant need for saniar affordable housing.  Oppose the application for Competitive Housing Tax Credits referenced above for the following reasons:
	Oppose the application for Competitive Housing Tax Credits referenced above for the following reasons:
6	Sy Sh
In	tials of Signer

Certify the following:	
This organization acknowledges that this form and attachments must be	e submitted no later than March 1, 2011
This organization certifies that it was not formed by any Applicant, De Applicant in the 2011 Competitive Housing Tax Credit Application Red did not accept money or a gift to cause the neighborhood organize opposition; the Applicant, Developer or any employee or agent of assistance, other than education and information sharing, to the neighborhoods to the neighborhood organization, or referring the neighborhoods to the neighborhood organization, or referring the neighborhoods are acceptable forms of assistance); and that the Applicant any Applicant has not provided any "production" assistance for any a use of fax machines owned by the Applicant, use of legal counsel relations assistance drafting a form).	ound; the organization, and any members, tation to take its position of support or of any Applicant has not provided any orthood organization for any application in the "TDHCA Information Packet for ighborhood organization to TDHCA staff at, Developer or any employee or agent of upplication in the Application Round (i.e.
This organization acknowledges that this completed form and required Department of Housing and Community Affairs, Attention: Director Input, P.O. Box 13941 (MC 332-10), Austin TX 78711-3941. For following physical address: 221 East 11th Street, Austin TX 78701-overnight or courier delivery. Form and Attachments may also be far 733-5120.	r of Multifamily Finance, Neighborhood or overnight or courier delivery use the 2410. <b>Do <u>not</u> use P.O. Box address</b> for
This organization certifies that all certifications contained herein are tre Contacts must sign below):	ue and accurate. (First and Second
(First Contact Signature)	2-25-2011 (Date)
GARI A. WEICH (Printed Name)	Director (Title)
(Second Contact Signature)	2-25-1) (Date)
Robett F. Howwelst (Printed Name)	DIACTOL (Title)
Additional Contact	
Blake Rue Blakernee hot	
Director 512-294-401	

Form 202

Secretary of State P.O. Box 13697 Austin, TX 78711-3697 FAX: 512/463-5709

Filing Fee: \$25



# Certificate of Formation Nonprofit Corporation

Filed in the Office of the Secretary of State of Texas Filing #: 801349017 11/30/2010 Document #: 343018970002 Image Generated Electronically for Web Filing

Article 1 - Corporate Name

The filing entity formed is a nonprofit corporation. The name of the entity is:

## Old Reliance Neighborhood Association

### Article 2 - Registered Agent and Registered Office

TA. The initial registered agent is an organization (cannot be corporation named above) by the name of:

#### OR

**▼**B. The initial registered agent is an individual resident of the state whose name is set forth below:

Name:

Blake Rue

C. The business address of the registered agent and the registered office address is:

Street Address:

3002 Kerbey Lane Austin TX 78703

#### **Consent of Registered Agent**

A. A copy of the consent of registered agent is attached.

OF

☑ B. The consent of the registered agent is maintained by the entity.

#### Article 3 - Management

A. Management of the affairs of the corporation is to be vested solely in the members of the corporation.

#### OF

B. Management of the affairs of the corporation is to be vested in its board of directors. The number of directors, which must be a minimum of three, that constitutes the initial board of directors and the names and addresses of the persons who are to serve as directors until the first annual meeting or until their successors are elected and qualified are set forth below.

Director 1: Blake Rue Title: Director

Address: PO Box 302663 Austin TX, USA 78703

Director 2: Abigail Pfiester-Rue Title: Director

Address: PO Box 302663 Austin TX, USA 78703

Director 3: Britt Benton Title: Director

Address: PO Box 302663 Austin TX, USA 78703

Article 4 - Organization Structure

A. The corporation will have members.

or

B. The corporation will not have members.

#### Article 5 - Purpose

The corporation is organized for the following purpose or purposes:

The purpose of the Association is to encourage the voluntary participation of members to maintain and improve the quality of residential life in Bryan, Texas within the boundaries of the Association

### **Supplemental Provisions / Information**

[The attached addendum, if any, is incorporated herein by reference.]

## **Effectiveness of Filing**

A. This document becomes effective when the document is filed by the secretary of state.

OR

B. This document becomes effective at a later date, which is not more than ninety (90) days from the date of its signing. The delayed effective date is:

Organizer

The name and address of the organizer are set forth below.

Blake A. Rue

3002 Kerbey Lane, Austin, Texas 78703

#### Execution

The undersigned affirms that the person designated as registered agent has consented to the appointment. The undersigned signs this document subject to the penalties imposed by law for the submission of a materially false or fraudulent instrument and certifies under penalty of perjury that the undersigned is authorized under the provisions of law governing the entity to execute the filing instrument.

## Blake A Rue

Signature of organizer.

**FILING OFFICE COPY** 

6

# NOTICE OF OLD RELIANCE NEIGHBORHOOD ASSOCIATION MEETING AGENDA

Meeting Date: Friday, February 25, 2011

Meeting Time: 6:00 P.M.

Location: Messina Hof Winery

4545 Old Relaince Rd. Bryan, TX 77808

The undersigned, being elected Secretary of the Old Reliance Neighborhood Association, Inc., a Texas Non-Profit Corporation (the "Association") do hereby certify the following took place at the February 25, 2011 Meeting of the Members (the "Meeting") of the Association

WHEREAS, notice of the Meeting was timely given to each property owner in the Association by electronic mail or UPS overnight mail.

WHEREAS, the following individuals were present at the Meeting either in person or by proxy: Karen Melvin, Becky Simmons, Blake Rue, Britt Benton, Robert Holzweiss (by proxy), Diane Cornett (by proxy), Gary Welch (by Proxy), Greg Lamb (by proxy).

RESOLVED, that the following is a true and accurate account of the minutes of the Meeting

Re: Meeting of the Members

- 1. Call to Order
- 2. Introduction
- 3. Open discussion and Q&A on the proposed Merritt Bryan Station. Developer Colby Denison and residents from other Merritt properties to be available to answer questions.

Becky Simmons asked about number of bedrooms and units. It was discussed that no 3 bedroom units would be included in the project. The project is currently projected to have approximately 60% one bedroom units with the remainder being two bedroom units.

The number of entrances was discussed. Two entrances would be developed off Old Reliance Road to access the project. Additionally, the city would require a median cut for a left turn entrance into the project when traveling east from Old Reliance Road.

The number of stories of the project was discussed. The project would be set off the road and will be three stories and is anticipated to conform to existing City ordinances. A number of elevators will be provided in the project to assist seniors accessing different floor levels.

Becky asked Britt Benton and Blake Rue if they had met with Mark Corraba a local developer in Bryan. Items covered in Britt and Blake's meeting with Mark where discussed.

Discussions of the numerous meetings with the City of Bryan regarding this project and the City's current position on the eight separate tax credit applications in Bryan for the 2011 application cycle.

Karen asked about under what circumstances the senior facility could be changed to a family facility. It was communicated that a land use restriction agreement would be filed on the property on which the project is located which would restrict the property to a senior multifamily use for 40 years.

Discussions regarding the project's potential application for a 50% property tax exemption. Although the Merritt Bryan Station developer initially considered applying for 50% property tax exemption, the developer of the project, Mr. Colby Denison, had indicated the structure of his ownership entity had changed and would result in no property tax exemptions being applied for The Merritt Bryan Station will not apply for a property tax exemption.

Questions about parking for the project were discussed. The developer currently expects to fully comply with existing City of Bryan parking requirements which are 1 parking space per bedroom

Becky and Karen asked what use of their land, if any, might Britt and Blake pursue should the Merritt Bryan Station not be awarded tax credit funding. Discussions of other potential multifamily uses, both family and senior, would be a possibility due to existing multifamily zoning. The portion of the property fronting Old Reliance is zoned commercial and therefore would be a candidate for commercial development. Becky would love to see a Chic-Filet or Corabba's restaurant in the area.

4. Discussion and possible action on previously distributed proposed Bylaws of Old Reliance Neighborhood Association. Action item

Vote was taken to adopt previously distributed proposed bylaws. Bylaws were adopted by a vote of 7-0. Voting in favor were Karen Melvin, Becky Simmons, Blake Rue, Robert Holzweiss (by proxy), Diane Cornett (by proxy), Gary Welch (by Proxy), Greg Lamb (by proxy).

5. Discussion and possible action on election of Directors. Action item.

Gary Welch, Robert Holzweiss and Blake Rue were nominated to serve as Directors. A Vote was taken to elect directors of the Association. Gary Welch, Robert Holzweiss and Blake Rue were elected to serve as Directors by a vote of 7-0. Voting in favor were Karen Melvin, Becky Simmons, Blake Rue, Robert Holzweiss (by proxy), Diane Cornett (by proxy), Gary Welch (by Proxy), Greg Lamb (by proxy).

6. Discussion and possible action on whether to grant support and write a letter to the Texas Department of Housing and Community affairs in support of the proposed Merritt Bryan Station Senior affordable housing project located within the boundaries of the Association. Action item.

A vote was taken to grant support and write a letter to the Texas Department of Housing and Community Affairs in support of the proposed Merritt Bryan Station Senior affordable housing project located within the boundaries of the Association and was approved 7-0. Voting in favor were Karen Melvin, Becky Simmons, Blake Rue, Robert Holzweiss (by proxy), Diane Cornett (by proxy), Gary Welch (by Proxy), Greg Lamb (by proxy).

7. Open discussion of the latest community issues regarding the quality of residential life affecting residents inside boundary of the Association such as zoning and future land use in the area and public services, drainage, water and sewage lines, traffic, neighborhood and pedestrian safety; taxation, property maintenance, restoration, and improvement.

Becky and Karen discussed the need for a fire hydrant to serve the 6 homes on Austin's Creek. Currently the closest fire hydrant is at the high school down Old Reliance too far away to serve their homes.

Extension of Austin Colony's road was discussed. Mark Corraba indicated in previous discussions that the timeline of the extension would be 3-5 years.

The potential uses of land on the corner of Old Reliance and Hwy 6 owned by Keith Chunn and M.D. Wheeler were discussed. Sewer lines that serve the Merritt Bryan Station would also serve these properties.

8. Close Meeting

#### CERTIFICATION OF SECRETARY

I certify that I am the duly elected and acting Secretary of Old Reliance Neighborhood Association, Inc. and that the foregoing minutes constitute a true and accurate account of the minutes of the Meeting of the Members on February 25, 2011

By:

Blake A. Rue, Secretary of the Association

Print this page

# Investors form neighborhood groups to help get public financing for housing

Community support of projects designed for people with lower incomes has evolved into pre-eminent part of Texas process.

By Eric Dexheimer

AMERICAN-STATESMAN STAFF

Published: 10:49 p.m. Saturday, Oct. 16, 2010

On paper, Blake Rue and Britt Benton appear to be among Central Texas' most community-minded people. According to state corporation records, the two have formed four neighborhood associations in the past three years, in Leander, Hutto, Buda and Schertz though the men themselves live in Austin.

Rue and Benton are also executives in companies that in recent years have invested in publicly financed housing projects for low-income residents — in Leander, Hutto, Buda and Schertz. Each of the neighborhood groups they formed later wrote letters of support on behalf of the affordable housing developments in which the men had invested.

Such letters can literally be worth millions of dollars. That's because in Texas, more than other states, neighborhood organizations play a make-or-break role in projects built with public money through tax credit financing.

Begun in 1987, the federal tax credit program pays for more affordable housing than any other program, about 10,000 units a year in Texas alone. Managed by the Texas Department of Housing and Community Affairs, the tax credit deals are highly sought after by developers, with more than twice as many applicants as awards.

Applications for the public money are graded on a point system. In it, a neighborhood association's letter of support is worth so many points that "it is not part of the scoring — it's virtually 'pass-fail,' " said Mike Rawlings, a businessman until recently known as Dallas' homeless czar.

Rue and Benton broke no laws by creating neighborhood organizations to provide support for projects in which they invested. Rather, affordable housing experts say, such behind-the-scenes maneuvering highlights a Byzantine — and broken — system of public financing for low-income housing that satisfies no one.

To affordable housing advocates, an application that lives and dies on a neighborhood's say-so has resulted in NIMBY — Not In My Backyard — sentiment gone wild. Thanks to state laws, "Texas is the most NIMBY state in the country," said Robert Voelker, a former Dallas affordable housing developer who now provides legal advice.

Studies show it has contributed to projects being clustered in less affluent areas with high concentrations of minorities, such as East Austin, while relatively wealthy and well-organized neighborhoods see few if any such projects.

It has also created a dramatic shift in the type of affordable housing being built in Texas using tax credits. Over the past decade, the percentage of projects intended for poor elderly residents, which tend to provoke milder community response, has nearly doubled, meaning fewer units built for low-income families.

State regulators, meanwhile, say they wage a constant battle monitoring developers angling to win the crucial neighborhood support points. In 2010, it took a housing department staffer working full time five months just to verify community support letters; a quarter were disqualified.

"It's an annual concern," said Thomas Gouris, the state housing department's deputy director of housing programs. "There's always an angle that is new, that no one could foresee."

In recent years, the agency has approved millions of dollars' worth of support for projects based on the backing of neighborhood organizations consisting of only two people.

'Make or break'

Issued by the U.S. Treasury, affordable housing tax credits are apportioned to states based on their populations. In Texas, the Department of Housing and Odming the Affairs distributes the Gewenstern credits by region, awarding about \$450 million worth of credits annually to developers to build new affordable housing or rehab existing developments.

Competition is intense for the credits, which offer a dollar-for-dollar reduction in their holders' income tax.

A developer who wins them typically sells the credits at a discount to a large corporation, which uses them to defray its tax bill. The developer uses the proceeds to pay for a project that promises to include a certain number of low-income units.

Developers covet the deals, which let them use government money instead of their own. They can also be lucrative: A typical arrangement has a built-in profit margin potentially worth several million dollars.

After scandals in the 1990s and early 2000s, in which housing department board members were found to have awarded the credits to favored developers, Texas legislators enacted a series of reforms designed to make the tax credit applications more objective and transparent.

The system awards applicants points if certain criteria — proximity to supermarkets and public transportation, financial feasibility and so on — are met. The higher the score, the better a developer's chances of winning the tax credits.

Early on, only a handful of points were awarded to developers who secured support from local officials and community organizations. But in 2003, a series of highly contentious battles over tax credit properties in the Houston suburb of Katy prompted the local House member, Bill Callegari, to sponsor a bill that radically changed the calculation.

"I felt it was important to get citizen input," Callegari recalled. "People in the vicinity deserve to have some input."

The new law required developers to put up signs alerting neighbors to proposed projects. And it ultimately gave their opinion dramatically more weight in the point system.

The law was tweaked again in the 2005 and 2007 legislative sessions, each time giving local organizations more say in tax credit developments. Today, a letter of support from a neighborhood association is more important than any other part of the application except the project's financial soundness.

A 2010 state survey found Texas gives neighborhood groups far more influence in housing projects than other states. "We tell our clients this is a make or break for them," said Sarah Anderson, an Austin-based consultant who advises developers seeking tax credits.

'Just say, "no" '

Few disagree that developers should work closely with locals. "Neighbors should have the right and ability to talk to you," said Stuart Shaw, whose Austin company has developed low-income tax credit projects for a decade. "It holds the developer accountable to do the right thing."

Yet experts also say a neighborhood's virtual veto power has altered the landscape in the way affordable housing is being built in Texas. "Because the community knows they wield this lever, they don't even sit around the table and negotiate," Rawlings said. "They just say 'no.' "

In some cases, "it gives residents the right to block projects based on their prejudices," said John Henneberger, codirector of the Texas Low Income Housing Information Service . "I believe in neighborhood associations, but I also believe they have to be told about the requirements of the Civil Rights Act."

Neighborhood groups often oppose deals because they equate low-income with high crime. In March, state Rep. Debbie Riddle, R-Houston, wrote to the housing department to protest a proposed 142-unit tax credit "multi-generational" development in her Harris County district.

"We are already dealing with an escalation of crime that will surely increase with this type of project," she wrote, adding "I will do everything in my power to represent my constituents in opposing this effort." The project was not funded.

"Once the community gets that fear of these people moving in," said Anderson, the Austin consultant, "there's absolutely nothing you can say to change their minds."

With the cost of preparing a tax credit application as high as \$80,000, many developers try to avoid such neighborhood fights altogether, said Jim Brown, director of the Texas Affiliation of Affordable Housing Providers: "Why would you want to invest your money with an application that will fail?"

One way has been to site new proposals in neighborhoods that are less organized. Often, that has meant lower-income minority communities that already have noted to the communities of the

A 2006 legislative report found that 86 percent of Austin's housing projects financed by tax credits were in areas with higher-than-average concentrations of minority residents; three-quarters were in neighborhoods considered low-income. The pattern in other large Texas cities was the same. Studies show that concentration hurts affordable housing residents. A recent national analysis found low-income elementary students perform better when attending affluent schools. A 2010 study by the Texas Low Income Housing Information Service found that the majority of the state's tax credit properties were located near poorer-performing schools.

Another way to avoid tangling with locals is to build where there are no neighbors. "We recommend the developer try to site where they're nowhere close to any single-family homes," preferably near vacant land, said Anderson.

Advocates say that has resulted in more low-income projects being built farther from the town and city centers where services and amenities needed by the poor and elderly are located. "The developments are not getting built where they ought to be built — in high-opportunity areas," Henneberger said.

Developers seeking to sidestep neighborhood ire have also altered the type of projects being built. Builders have learned that low-income housing targeting elderly residents "seems to be less offensive to some folks," Gouris said.

As a developer, Voelker said he regularly persuaded neighborhoods that had rejected low-income family housing to accept his affordable senior projects. "It's sort of the path of least resistance to go senior," Anderson added. "People just don't have the visceral reaction to the elderly that they do to the poor. It's an unintended consequence of the legislation."

In 2000, 22 percent of Texas tax credit projects targeted poor seniors, according to the Texas Low Income Housing Information Service. In 2009, it was 41 percent. Building more affordable housing for seniors and less for families "is not a sustainable trend," said Kevin Jewell, a researcher for the organization.

Some lawmakers have tried to tweak the state's tax credit laws to remedy the problems. In an effort to curtail so-called tax-credit neighborhoods, legislators several years ago proposed a new law prohibiting developers from siting two low-income tax credit developments within a mile of each other. But it was narrowed to include only Dallas, Houston and San Antonio, and only projects built within two years of each other.

Last month, the Sunset Advisory Commission released its review of the Texas Department of Housing and Community Affairs. Among its top recommendations: Change the law to give neighborhood associations less power in affordable housing decisions.

### Working the system

The rules that make locals' opinions worth millions of dollars also give developers and investors "an incentive to game the system," Voelker said.

Earlier this year, the housing agency rejected community support points for Evergreen at Richardson, a low-income seniors project north of Dallas. The reason: The property owners association that had given its blessing to the project had only two members — a husband and wife living in the same house.

The developer appealed, pointing out that the state defines members of a neighborhood organization simply as "persons living near one another."

"We define persons to be more than one person," the developer's lawyer explained, according to a transcript of the meeting. "The Legislature could have defined this requirement in terms of homes, households, dwellings, accommodations. But they didn't use those words. They used persons."

The housing board overturned its staff's decision, awarding the points. The project received \$20 million worth of tax credits.

State rules prohibit a developer or his employees from forming a neighborhood organization to support his own project. "But beyond that," the housing department's Gouris said, "it gets grayer and grayer."

That's where Rue said he discovered a niche business. A lawyer, Rue said he acts strictly according to state rules, working as a combination advance man and fixer for tax credit developers.

First, he looks for sites whose neighbors appear willing to accept low-income senior housing developments. One of his companies typically then buys the land and assists its new neighbors in forming an association whose support for an

affordable housing project will qualify it for the maximum application points. "We're out there creating opportunities for projects that are supported by neighborh of SpyrRule sanday, June 15, 2011 4:30 PM

If the project wins approval, the company then lends money to the developer. Since 2007, state housing records show Rue and partner Benton listed as financiers for at least four proposed tax credit properties: Creekside Village in Buda; the Enclave in Hutto; Belmont Senior Village in Leander; and Ashton Senior Village in Schertz, north of San Antonio. In each case, they also founded the neighborhood groups that wrote the letters in support of the projects, which have won a total of more than \$50 million worth of tax credits.

And some neighbors said they were happy to have the organizational help. T.J. Higginbotham, chairman of the 967 Gateway Neighborhood Association that signed the letter supporting Creekside Village, said residents knew development along their Onion Creek properties in Buda was inevitable, so "we founded the organization so we could collectively get things to work."

"We saw a presentation on (the proposed Ashton Senior Village), and we were all interested, and we needed something like that here," said Rebecca Schetter, who is chairman of the Gleaming Springs Neighborhood Association. "The developers needed our support, so we lent our support and said we wanted it for our area."

The approach hasn't always worked.

State corporation records show Rue, Benton and Hutto landowner John Lloyd founded the Hutto Exchange TS Neighborhood Association on Feb. 21, 2008. A day later, the new association sent a letter to the Texas Department of Housing and Community Affairs granting its support for the Hutto Enclave. "The Association feels a development of this type would be a welcome addition to the neighborhood," it read.

When Hutto residents in an existing association discovered the arrangement, however, many were outraged. "It was sneaky, and it was underhanded," said Jon Coyle, who organized neighbors against the Enclave.

The new neighborhood group eventually withdrew its support in the face of community opposition, and the project was scuttled.

edexheimer@statesman.com; 445-1774

# Find this article at:

http://www.statesman.com/news/statesman\_focus/investors-form-neighborhood-groups-to-help-get-public-976298.html

Print this page

Close



08253



# TEXAS ASSOCIATION OF REALTORS® COMMERCIAL CONTRACT AMENDMENT

USE OF THIS FORM BY PERSONS WHO ARE NOT MEMBERS OF THE TEXAS ASSOCIATION OF REALTORS IS NOT AUTHORIZED.

ΔΙ	MENDMENT TO COMMERCIAL CONTRACT BETWEEN THE UNDERSIGNED BUYER AND SELLER
	CONCERNING THE PROPERTY AT
-	11,902 Acres on FM 967, Buda, Texas
Effecti boxes	ive January 4, 2008 , Seller and Buyer amend the contract as follows: (Check all applicable
□ A.	Sales Price: The sales price in Paragraph 3 of the contract is changed to:
	Cash portion payable by Buyer at closing
	Sum of all financing described in the contract
	Sales price (sum of cash portion and sum of all financing)
<b>⊠</b> B.	Property Description: The Property's legal description in Paragraph 2A of the contract is changed to: The property size is modified as depicted on the attached Exhibit "B"
	Property size is reduced by 0.94 acres as depicted in Exhibit "B". Amended Property size is 10.962 acres. CD/3.R.
£3.	
□ c.	Repairs: Buyer accepts the Property in its present condition except that Seller; at Seller's expense, will complete the following before closing:
	and the state of t
TAR-193	12) 10-18-05 Page 1 of 2
	nies 3701 N. Larpar, Suite 206. Austin Te 78705

Amendment to Commercial Contract concerning 11.902 Acres C	on FM 967, Buda, Texas					
Paragraph 7B of the contract is extended until 11:	<ol> <li>Extension of Feasibility Period: For nominal consideration, the receipt of which Seller acknowledges, and the consideration described under (1) or (2) below, if any, Buyer's right to terminate under Paragraph 7B of the contract is extended until 11:59 p.m. on</li> </ol>					
money if Buyer terminates the contract under \$, (Insert an amount great	The independent consideration for Buyer's right to terminate that will be deducted from the earnest money if Buyer terminates the contract under Paragraph 7B(1) is increased to a total amount of (Insert an amount greater than the amount in Paragraph 7B(1) of the contract.)					
additional consideration (1) will (1) will flot be sale.	of \$for the extension. This credited to the sales price upon the closing of the					
	e contract is changed to					
F. Expenses: At closing Seller will pay the first \$ Paragraph 13 of the contract.	of Buyer's expenses under					
G. Waiver of Right to Terminate: Upon final accept terminate under Paragraph 7B of the contract.	tance of this Amendment, Buyer waives the right to					
☐ H. Other Modifications:						
Buyer:  Denison Construction, Inc.  By: Printed Name: Title:  Buyer:  By: Printed Name: Title:	Seller:  Rueben Investments, LLC  By:  Printed Name: Blake Rue  Title: Menaging Menber  Seller:  By:  Printed Name:  Title:  Title:					
(TAR-1932) 10-18-05	Page 2 of 2					



# Texas Association of Realtors® COMMERCIAL CONTRACT - UNIMPROVED PROPERTY

USE OF THIS FORM BY PERSONS WHO ARE NOT MEMBERS OF THE TEXAS ASSOCIATION OF REALTORS(4) IS NOT AUTHORIZED O'TOXAS ASSOCIATION OF REALTORS(4), Inc. 2005

		Seller: Rueben Investments, LLC Address: 6709 Capitol of Texas, Suite 300, Austin, Tx 78730
		Phone: (512) 637-3160 Fax: (512) 343-8793
		Construction
		Buyer: Denison Development, Inc., or Assigns Address: 3701 N Lamar, Suite 206, Austin, Tx 78705
		Phone: (512)732-1226 Fax: (512)732-1276
		E-mail:
2.	PR	OPERTY:
	A.	"Property" means that real property situated in Bayes County, Texas
		11.902 Acres on FM 967, Buda, Texas
		(address) and that is legally described on the attached Exhibit or as follow
	D	Soller will sell and convey the Dropady together with
	В.	Setter will sell and convey the Property together with:  (1) all rights, privileges, and appurenances pedaining to the Property including Settods right til
	В.	(1) all rights, privileges, and appurtenances pertaining to the Property, including Seller's right, tit
	В.	<ul> <li>(1) all rights, privileges, and appurtenances pertaining to the Property, including Seller's right, tit and interest in any minerals, utilities, adjacent streets, alleys, strips, gores, and rights-of-way;</li> <li>(2) Seller's interest in all leases, rents, and security deposits for all or part of the Property; and</li> </ul>
		<ol> <li>all rights, privileges, and appurtenances pertaining to the Property, including Seller's right, tit and interest in any minerals, utilities, adjacent streets, alleys, strips, gores, and rights-of-way;</li> <li>Seller's interest in all leases, rents, and security deposits for all or part of the Property; and</li> <li>Seller's interest in all licenses and permits related to the Property.</li> </ol>
3.	(De	<ul> <li>(1) all rights, privileges, and appurtenances pertaining to the Property, including Seller's right, tit and interest in any minerals, utilities, adjacent streets, alleys, strips, gores, and rights-of-way;</li> <li>(2) Seller's interest in all leases, rents, and security deposits for all or part of the Property; and</li> </ul>
3.	(De	<ol> <li>all rights, privileges, and appurtenances pertaining to the Property, including Seller's right, tit and interest in any minerals, utilities, adjacent streets, alleys, strips, gores, and rights-of-way;</li> <li>Seller's interest in all leases, rents, and security deposits for all or part of the Property; and</li> <li>Seller's interest in all licenses and permits related to the Property.</li> </ol> escribe any exceptions, reservations, or restrictions in Paragraph 12 or an addendum.) LES PRICE:
3.	(De	<ol> <li>all rights, privileges, and appurtenances pertaining to the Property, including Seller's right, tit and interest in any minerals, utilities, adjacent streets, alleys, strips, gores, and rights-of-way;</li> <li>Seller's interest in all leases, rents, and security deposits for all or part of the Property; and</li> <li>Seller's interest in all licenses and permits related to the Property.</li> </ol> Escribe any exceptions, reservations, or restrictions in Paragraph 12 or an addendum.) LES PRICE: At or before closing, Buyer will pay the following sales price for the Property:
3.	(De	<ul> <li>(1) all rights, privileges, and appurtenances pertaining to the Property, including Seller's right, tit and interest in any minerals, utilities, adjacent streets, alleys, strips, gores, and rights-of-way;</li> <li>(2) Seller's interest in all leases, rents, and security deposits for all or part of the Property; and</li> <li>(3) Seller's interest in all licenses and permits related to the Property.</li> <li>escribe any exceptions, reservations, or restrictions in Paragraph 12 or an addendum.)</li> <li>ILES PRICE:</li> <li>At or before closing, Buyer will pay the following sales price for the Property:</li> <li>(1) Cash portion payable by Buyer at closing</li> <li>\$</li></ul>
3.	(De	<ul> <li>(1) all rights, privileges, and appurtenances pertaining to the Property, including Seller's right, tit and interest in any minerals, utilities, adjacent streets, alleys, strips, gores, and rights-of-way;</li> <li>(2) Seller's interest in all leases, rents, and security deposits for all or part of the Property; and</li> <li>(3) Seller's interest in all licenses and permits related to the Property.</li> <li>escribe any exceptions, reservations, or restrictions in Paragraph 12 or an addendum.)</li> <li>LES PRICE:</li> <li>At or before closing, Buyer will pay the following sales price for the Property:</li> <li>(1) Cash portion payable by Buyer at closing</li> <li>(2) Sum of all financing described in Paragraph 4</li> </ul>
3.	(De	<ul> <li>(1) all rights, privileges, and appurtenances pertaining to the Property, including Seller's right, tit and interest in any minerals, utilities, adjacent streets, alleys, strips, gores, and rights-of-way;</li> <li>(2) Seller's interest in all leases, rents, and security deposits for all or part of the Property; and</li> <li>(3) Seller's interest in all licenses and permits related to the Property.</li> <li>escribe any exceptions, reservations, or restrictions in Paragraph 12 or an addendum.)</li> <li>ILES PRICE:</li> <li>At or before closing, Buyer will pay the following sales price for the Property:</li> <li>(1) Cash portion payable by Buyer at closing</li> <li>\$</li></ul>
	(De SAI A.	<ul> <li>(1) all rights, privileges, and appurtenances pertaining to the Property, including Seller's right, tit and interest in any minerals, utilities, adjacent streets, alleys, strips, gores, and rights-of-way;</li> <li>(2) Seller's interest in all leases, rents, and security deposits for all or part of the Property; and</li> <li>(3) Seller's interest in all licenses and permits related to the Property.</li> <li>escribe any exceptions, reservations, or restrictions in Paragraph 12 or an addendum.)</li> <li>LES PRICE:         <ul> <li>At or before closing, Buyer will pay the following sales price for the Property:</li> <li>(1) Cash portion payable by Buyer at closing</li> <li>(2) Sum of all financing described in Paragraph 4</li> <li>(3) Sales price (sum of 3A(1) and 3A(2))</li> <li>(4) Sales price (sum of 3A(1) and 3A(2))</li> </ul> </li> </ul>
(TA	( <i>De</i> <b>SAI</b> A.	(1) all rights, privileges, and appurtenances pertaining to the Property, including Seller's right, tit and interest in any minerals, utilities, adjacent streets, alleys, strips, gores, and rights-of-way; (2) Seller's interest in all leases, rents, and security deposits for all or part of the Property; and (3) Seller's interest in all licenses and permits related to the Property.  Secribe any exceptions, reservations, or restrictions in Paragraph 12 or an addendum.)  LES PRICE:  At or before closing, Buyer will pay the following sales price for the Property:  (1) Cash portion payable by Buyer at closing \$1,100,000.000.000.000.000.000.000.000.00
(TA	(De SAI A. R-180)	(1) all rights, privileges, and appurtenances pertaining to the Property, including Seller's right, tit and interest in any minerals, utilities, adjacent streets, alleys, strips, gores, and rights-of-way; (2) Seller's interest in all leases, rents, and security deposits for all or part of the Property; and (3) Seller's interest in all licenses and permits related to the Property.  Secribe any exceptions, reservations, or restrictions in Paragraph 12 or an addendum.)  LES PRICE:  At or before closing, Buyer will pay the following sales price for the Property:  (1) Cash portion payable by Buyer at closing \$1,100,000.000.000.000.000.000.000.000.00

Con	merc	tial Contract - Unimproved Property Concerning 11.902 Acres on FM 967, Buda, Texas					
	В.,	Adjustment to Sales Price: (Check (1) or (2) only.)					
	X	(1) The sales price will not be adjusted based on a survey.					
	☐ (2) The sales price will be adjusted based on the latest survey obtained under Paragraph 6B.						
		<ul> <li>(a) The sales price is calculated on the basis of \$ per.</li> <li>□ (i) square foot of □ total area □ net area.</li> <li>□ (ii) acre of □ total area □ net area.</li> </ul>					
		<ul> <li>(b) "Total area" means all land area within the perimeter boundaries of the Property. "Net area means total area less any area of the Property within:</li> <li>(i) public roadways;</li> <li>(ii) rights-of-way and easements other than those that directly provide utility services to the Property; and</li> </ul>					
		(iii)					
		(c) If the sales price is adjusted by more than					
4.	FIN	NANCING: Buyer will finance the portion of the sales price under Paragraph 3A(2) as follows:					
O	A.	Third Party Financing: One or more third party loans in the total amount of \$ This contract:					
		<ul> <li>(1) is not contingent upon Buyer obtaining third party financing.</li> <li>(2) is contingent upon Buyer obtaining third party financing in accordance with the attached Commercial Contract Financing Addendum.</li> </ul>					
	В.	Assumption: In accordance with the attached Commercial Contract Financing Addendum, Buyer will assume the existing promissory note secured by the Property, which balance at closing will be \$					
	C.	<u>Seller Financing</u> : The delivery of a promissory note and deed of trust from Buyer to Seller under the terms of the attached Commercial Contract Financing Addendum in the amount of \$					
5.	EA	RNEST MONEY:					
	A.	Not later than 3 days after the effective date, Buyer must deposit \$ 10,000.00 as earnest money with LandAmerica Commercial Services (escrow agent) at 1717 W 6th, Suite 100, Austin, Tx 78703 (address). If Buyer fails to timely deposit the earnest money,					
		Seller may terminate this contract by providing written notice to Buyer before Buyer deposits the earnest money and may exercise Seller's remedies under Paragraph 15.					
	B.	Buyer will deposit an additional amount of \$ 10,000.00 with the escrow agent to be made part of the earnest money on or before:  (i) days after Buyer's right to terminate under Paragraph 7B expires; or (ii) March 4, 2008  Buyer will be in default if Buyer fails to deposit the additional amount required by this Paragraph 5B					
		within 3 days after Seller notifies Buyer that Buyer has not timely deposited the additional amount.					
	C.	Buyer may instruct the escrow agent to deposit the earnest money in an interest-bearing account at a federally insured financial institution and to credit any interest to Buyer.					
(TA	R-18	02) 10-18-05 Initialed for Identification by Buyer 00, and Seller 2. Page 2 of 12					
		Produced with ZipForm™ by RE FormsNet, LLC 19025 Fifteen Mile Road, Clinton Township, Michigan 48035, www.kipform.com					

Comm	ercial	Contract - Unimproved Property Concerning 11.902 Acres on FM 967, Buda, Texas
6.	rITLE	POLICY AND SURVEY:
,	4. <u>Titl</u>	e Policy:
	(1)	Seller, at Seller's expense, will furnish Buyer an Owner's Policy of Title Insurance (the title policy) issued by LandAmerica Commercial Services (title company) in the amount of the sales price, dated at or after closing, insuring Buyer against loss under the title policy, subject only to:  (a) those title exceptions permitted by this contract or as may be approved by Buyer in writing; and (b) the standard printed exceptions contained in the promulgated form of title policy unless this contract provides otherwise.
		The standard printed exception as to discrepancies, conflicts, or shortages in area and boundary lines, or any encroachments or protrusions, or any overlapping improvements:  (a) will not be amended or deleted from the title policy.  (b) will be amended to read "shortages in areas" at the expense of  Buyer  Seller.
	(3)	Buyer may object to any restrictive covenants on the Property within the time required under Paragraph 6C.
	(4)	Within days after the effective date, Seller will furnish Buyer a commitment for title insurance (the commitment) including legible copies of recorded documents evidencing title exceptions. Seller authorizes the title company to deliver the commitment and related documents to Buyer at Buyer's address.
	B. <u>Տ</u> ւ	rvey: Within 10 days after the effective date:
	□ (1	Buyer will obtain a survey of the Property at Buyer's expense and deliver a copy of the survey to Seller. The survey must be made in accordance with the Texas Society of Professional Surveyors' standards for a Category 1A survey under the appropriate condition.
	C) (2	Seller, at Seller's expense, will furnish Buyer a survey of the Property dated after the effective date. The survey must be made in accordance with the Texas Society of Professional Surveyors standards for a Category 1A survey under the appropriate condition.
	<b>520</b> (3	Seller will deliver to Buyer and the title company a true and correct copy of Seller's existing survey of the Property dated November 23, 2004 along with an affidavit required by the title company for approval of the survey. If the survey is not acceptable to the title company, Seller, at Seller's expense, will obtain a survey acceptable to the title company and deliver the acceptable survey to the Buyer and the title company within 15 days after Seller receives notice that the existing survey is not acceptable to the title company. The closing date will be extended daily up to 15 days if necessary for Seller to deliver an acceptable survey within the time required.
	C. <u>B</u>	uyer's Objections to the Commitment and Survey:
	(1	) Within 30 days after Buyer receives the commitment, copies of the documents evidencing the title exceptions, and any required survey, Buyer may object in writing to matters disclosed in the items if: (a) the matters disclosed constitute a defect or encumbrance to title other than those permitted by this contract or liens that Seller will satisfy at closing or Buyer will assume at closing; of (b) the items show that any part of the Property lies in a special flood hazard area (an "A" or "V" zone as defined by FEMA). If Paragraph 6B(1) applies, Buyer is deemed to receive the survey or the earlier of: (i) the date of Buyer's actual receipt of the survey; or (ii) of the deadline specified in Paragraph 6B.
(TAF	R-1802	) 10-18-05 Initialed for Identification by Buyer Ob, and Seller ZR. Page 3 of 12

Commercial Contract - Unimproved Proj	perty Concerning	11.902 Acres o	n FM 967, Bud	a, Texas
objections. If Seller to	losing date will be ext fails to cure the object written notice to Seller er terminates, the earn	ended as necessations by the time within 5 days afte	required, Buyer rethe time by white	th time to cure the may terminate this the Seller must cure
(3) Buyer's failure to time object except that Buy	ely object or terminate yer will not waïve the re	under this Paragra quirements in Scho	ph 6C is a waiver edule C of the con	of Buyer's right to mitment.
7. PROPERTY CONDITION:				
A. <u>Present Condition</u> : Buyer expense, will complete th	e following before closi	ng:		
B. <u>Feasibility Period</u> : Buyer effective date (feasibility)	may terminate this con period) by providing Se	tract for any reason ller written notice o	within300 f termination. (Ch	days after the eck only one box.)
right to terminate. Bu amount specified in credited to the sales	that Seller will reta yer has tendered the ir Paragraph 5A to the of price only upon close Buyer fails to timely de	in as independent independent of the consideration of the sale. It is a least the sale that the	consideration for le eration to Seller u independent cor f no dollar amou	Buyer's unrestricted pon payment of the nsideration is to be nt is stated in this
Seller's agent. If Buy Buyer and Seller will credited to the sales Paragraph 7B(2) or i	after the effective date ration for Buyer's righ er terminates under thi retain the independers price only upon close Buyer fails to timely under this Paragraph 7	It to terminate by is Paragraph 7B, that consideration. The sale. I pay the independent	tendering such a ne earnest money he independent of f no dollar amou	mount to Seller or will be refunded to onsideration will be on is stated in this
C. Inspections, Studies, or A	Assessments:			
(1) During the feasibility any and all inspection fixtures) desired by B	ns, studies, or assess	er's expense, may ments of the Prop	complete or cau erty (including all	se to be completed improvements and
(b) notify Seller, in ac (c) abide by any reas (d) not interfere with (e) restore—the—Pro	ed and qualified inspectivence, of when the instance of when the instance or reexisting operations or coerty to its original.  Buyer completes or ca	spectors or assesson equirements of Sell accupants of the Pro- condition if altere	ors will be on the F er; operty; and ed due to inspe	, ,
(3) Except for those ma responsible for any	atters that arise from claim, liability, encum	the negligence of brance, cause of	Seller or Seller action, and expe	s agents, Buyer is ense resulting from
			On.	
(TAR-1802) 10-18-05 Initiale	d for Identification by Buyer	(J) and Selle	or BL	Page 4 of 12
Produced with ZicForm™ by RE Form	sNet, LLC 18025 Fifteen Mile Road.	Clinion Township, Michigan 4	18035 www.ziploimi.com	Buda Denison-

Com	mer	cial (	Cont	ract - Unimpro	oved Property (	Concerning	11	. 902 Ac	res on	FM 967	, Buda, '	Texas
			Bu	yer will ind olving a ma	lemnify, hold	d harmless, ch Buyer is	and de	fend Selle	er and S	Seller's a	gents aga	personal injury. inst any claim graph survives
	D.	Pro	per	ty Informati	on:							
		(1)	De	ivery of Pro	perty Inform	nation: Withir	n <u>10</u>	days	after the	effective	date, Selle	er will deliver to
			Bu <sub>y</sub>		all current lea		ing to the	e Property	r, includir	ng any mo	odifications	s, supplements,
		X	(b)	copies of a	all notes and	deeds of tr		nst the Pro	operty th	at Buyer	will assum	e or that Seller
		図	(c)	copies of	y in full on or all previous or relating to	environmen	ntal asse	ssments,	geotech	nical repo	orts, studie	es, or analyses
		<b>X</b>	(d)		perty tax sta			erty for the	e previou	ıs 2 calen	dar years;	
		<u>3</u>	(f)	copies of and	current utilit	y capacity le	etters fro	m the Pro	operty's	water and	d sewer se	ervice provider;
			(g)							9-1110-1-11		
		(2)	10 tha	days after it Seller del all inspection	the terminat ivered to Bu	ion date: (a) yer and all o ssment repo	return to copies th orts relate	o Seller al at Buyer i ed to the F	ll those it made of Property	tems desc those iter that Buye	cribed in Parish (b)	l, not later than aragraph 7D(1) ) deliver copies ed or caused to
	€.	on of a iter not	the any ns o en	effective d part of the described in	ate under re Property, ar Paragraph end, or term	asonably property interest of 2B or sold u	udent bur right in under this	siness state the Prope contract.	andards; erty, or ai . After the	and (2) v ny of the p e feasibilit	vill not tran personal pr ty period er	ame manner as isfer or dispose roperty or other nds, Seller may Property without
8.	LE	AS	ES:	:								
	Α.	ma dis sul (1)	ke : clos sec an	ling to its te any amend se, in writin quently occ y failure by	erms. Seller in ment or moding, if any of our before clo Seller to cor	may not ente dification to a the following esing: mply with Se	er into an any exist g exist a eller's obl	y new lea ing lease t the time	ise, fail to without E Seller p	o comply to Buyer's wrovides the leases:	with any ex ritten conse ne leases !	orce and effect kisting lease, or ent. Seller must to the Buyer or
			or	damages;					nt to term	inate the	lease or s	eek any offsets
		(4)	an	y advance : y concessio y lease; and	sums paid by ons, bonuse: d	y a tenant ur s, free rents,	nder any , rebates	lease; , brokeraç	ge comm	iissions, o	r other ma	tters that affect
		(5)	an	y amounts		er the lease en subject t	s that ha o under t	ive been a his contra	assigned ict.	or encum	nbered, exc	cept as security
	В.	Est cer in t	opr tific he	pel Certifica ates signed Property. T	ites: Within _ d not earlier the he estoppel	_N/A da than certificates r	ays after must stat	the effecti e:	ive date,	Seller will _ by each	I deliver to tenant tha	Buyer estoppel at leases space
(TA	₹-18	102)	10-1	8-05	Initialed for to	dentification by	Buyer_O	)_,a	nd Seller_	3 R.	_	Page 5 of 12
		P:o	duced	l with ZipForm <sup>th</sup> (	by RE FormsNet LI	LC 18025 Fifteen M	lile Road, Clin	ion Township, I	Michigan 480:	35 <u>www.zipforr</u>	n.com	Buda Denison-

Con	nme	rcial Contract - Unimproved Property Concerning11.	902 Acres on FM 967, Buda, Texas						
		(1) that no default exists under the lease by the land is signed;							
		<ul> <li>(2) the amount of the scheduled rents to be paid the that have been paid in advance;</li> <li>(3) the amount of any security deposit;</li> <li>(4) the amount of any offsets tenant is entitled again</li> <li>(5) the expiration date of the lease;</li> <li>(6) a description of any renewal options; and</li> </ul>							
		(7)							
9. 1	BR	OKERS:							
,	A.	The brokers to this sale are:  E. Teu Ouvis + Associates							
			Oryx Commercial Properties, LLC Principal Broker 0437687 License No.						
		Address	2403 Rockmoor Address Austin, Texas						
		Phone Fax	(512) 636-6076 Phone Fax						
		E-mail:	E-mail: britt@oryxproperties.net						
		Cooperating Broker represents buyer,	Principal Broker: (Check only one box.)  ☐ represents Seller only. ☐ represents Buyer only. ☐ is an intermediary between Seller and Buyer.						
	B.	Fees. (Check only one box.)							
[	(1) Seller will pay Principal Broker the fee specified by separate written commission between Principal Broker and Seller. Principal Broker will pay Cooperating Broker the fe- in the Agreement Between Brokers found below the parties' signatures to this contract.								
!	X	(2) At the closing of this sale, Seller will pay:							
		Cooperating Broker a total cash fee of:  3.000 % of the sales price.	3.000 % of the sales price						
		The cash fees will be paid inTra escrow agent to pay the brokers from the Seller'	vis County Texas Seller authorizes						
		NOTICE: Chapter 62, Texas Property Code, at with a lien against the Property.	ithorizes a broker to secure an earned commission						
	C <sub>i*</sub> ;	The parties may not amend this Paragraph 9 witho amendment.	ut the written consent of the brokers affected by the						
10.	CL	OSING:							
	A.	The closing of the sale will be on or before September 30, 2008							
		objections made under Paragraph 6C have been cured or waived, whichever date is later (the closing date).							
	В.	If either party falls to close by the closing date, the Paragraph 15.	non-defaulting party may exercise the remedies in						
(TA	R-18	802) 10-18-05 Initialed for Identification by Buyer <u>ûb</u>	and Seller BL Page 6 of 12						
		Produced with ZipForm** by RE FormsNet, LLC 18325 Fifteen Mila Road. Clinto	n Township, Michigan 48035 www.xiptorm.com Buda Denison-						

Commercial Co	ontract - Unimproved Property Concerning	11.902 Acres on FM 967, Buda	Техаѕ
deed conv unde (1) v s (2) v (3) v	closing, Seller will execute and deliver, and it is deed must include a vendor's lien very good and indefeasible title to the Proper Paragraph 6 or other provisions of this owith no liens, assessments, or other se satisfied out of the sales price, unless secularity and with no persons in possession of any patrespassers except tenants under the written.	if any part of the sales price is financed perty and show no exceptions other than ontract. Seller must convey the Property curity interests against the Property wiring loans Buyer assumes; if of the Property as lessees, tenants	I. The deed must those permitted: which will not be at sufferance, or
(1) t (2) a (3) t (4) a (5) a (6) a	losing, Seller, at Seller's expense, will also tax statements showing no delinquent taxe an assignment of all leases to or on the Proto the extent assignable, an assignment Property; evidence that the person executing this coan affidavit acceptable to the escrow agen foreign person, a written authorization for tamount sufficient to comply applicable tax Service (IRS) together with appropriate tax any notices, statements, certificates, afficontract, the commitment, or law necess policy, all of which must be completed by Service.	s on the Property; operty; to Buyer of any licenses and permit ntract is legally capable and authorized to t stating that Seller is not a foreign perso he escrow agent to: (i) withhold from Sel law; and (ii) deliver the amount to the forms; and davits, releases, and other documents ary for the closing of the sale and issu	o bind Seller; on or, if Seller is a ler's proceeds an Internal Revenue required by this
(1) (2) (2) (3) (3) (4) (5) (5) (6	closing, Buyer will: pay the sales price in good funds acceptate deliver evidence that the person executing Buyer; sign and send to each tenant in a lease for (a) acknowledges Buyer has received and (b) specifies the exact dollar amount of the sign an assumption of all leases then in effective and deliver any notices, statem contract or law necessary to close the sale	g this contract is legally capable and a rany part of the Property a written staten is responsible for the tenant's security de security deposit; fect; and tents, certificates, or other documents	nent that: eposit; and
F. Unle	ess the parties agree otherwise, the closi rent edition of the State Bar of Texas Real	ng documents will be as found in the b Estate Forms Manual without any additio	asic forms in the
in its pr Any pos	SSION: Seller will deliver possession of the resent condition with any repairs Seller is a session by Buyer before closing or by lease agreement is a landlord-tenant at su	obligated to complete, ordinary wear ar Seller after closing that is not authorize	nd tear excepted, and by a separate
Earnes	AL PROVISIONS: (Identify exhibit if special st Money in Section 5 A. herein of this Contract at the Title	will be released to Seller imm	ent.) mediatly upon
Buyer by dep	may have three options to exterpositing \$5,0000.00 for each ext	nd the Closing for periods of Stension with the Title Company	10 days each,
	onies deposited for Closing Exter Cable to the Purchase Price.	ensions shall be non refundable	e but
(TAR-1802) 11 Produ	0-18-05 Initialed for Identification by Buyouced with ZipForm™ by RE FormsNet. LLC 18025 Filteen Mile Ro		Page 7 of 12 Buda Denison-

Commercial Contract - Unimproved Property Concerning 11.902 Acres on FM 967, Buda, Texas

#### 13. SALES EXPENSES:

- A. Seller's Expenses: Seller will pay for the following at or before closing:
  - (1) releases of existing liens, other than those liens assumed by Buyer, including prepayment penalties and recording fees:
  - (2) release of Seller's loan liability, if applicable;
  - (3) tax statements or certificates;
  - (4) preparation of the deed:
  - (5) one-half of any escrow fee;
  - (6) costs to record any documents to cure title objections that Seller must cure, and
  - (7) other expenses that Seller will pay under other provisions of this contract.
- B. <u>Buyer's Expenses</u>: Buyer will pay for the following at or before closing:
  - (1) all loan expenses and fees:
  - preparation of any deed of trust;
  - (3) recording fees for the deed and any deed of trust;
  - (4) premiums for flood insurance as may be required by Buyer's tender;
  - (5) one-half of any escrow fee;
  - (6) other expenses that Buyer will pay under other provisions of this contract.

#### 14. PRORATIONS:

#### A. Prorations:

- (1) Interest on any assumed loan, taxes, rents, and any expense reimbursements from tenants will be prorated through the closing date.
- (2) If the amount of ad valorem taxes for the year in which the sale closes is not available on the closing date, taxes will be prorated on the basis of taxes assessed in the previous year. If the taxes for the year in which the sale closes vary from the amount prorated at closing, the parties will adjust the prorations when the tax statements for the year in which the sale closes become available. This Paragraph 14A(2) survives closing.
- (3) If Buyer assumes a loan or is taking the Property subject to an existing lien. Seller will transfer all reserve deposits held by the lender for the payment of taxes, insurance premiums, and other charges to Buyer at closing and Buyer will reimburse such amounts to Seller by an appropriate adjustment at closing.
- B. Rollback Taxes: If Seller changes the use of the Property before closing or if a denial of a special valuation on the Property claimed by Seller results in the assessment of additional taxes, penalties, or interest (assessments) for periods before closing, the assessments will be the obligation of the Seller. If this sale or Buyer's use of the Property after closing results in additional assessments for periods before closing, the assessments will be the obligation of Buyer. This Paragraph 14B survives closing.
- C. Rent and Security Deposits: At closing, Seller will tender to Buyer all security deposits and the following advance payments received by Seller for periods after closing: prepaid expenses, advance rental payments, and other advance payments paid by tenants. Rents prorated to one party but received by the other party will be remitted by the recipient to the party to whom it was prorated within 5 days after the rent is received. This Paragraph 14C survives closing.

#### 15. DEFAULT:

- A. If Buyer fails to comply with this contract, Buyer is in default and Seller may.
  - (1) terminate this contract and receive the earnest money as liquidated damages, thereby releasing the parties from this contract; or
  - (2) enforce specific performance, or seek other relief as may be provided by law, or both,

(TAR-1802) 10-18-05	Initialed for Identification by Buyer and Seller	Page 8 of 12
---------------------	--	--------------

Produced with ZipForm™ by RE FormsNet, LLC 18025 Fifteen Mile Road, Clinton Township, Michigan 48035 www.zipform.com

Buda Denison-

Commercial Contract - Unimproved Property Concerning 11,902 Acres on FM 967, Buda, Texas

- B. If, without fault, Seller is unable within the time allowed to deliver the estoppel certificates, survey, or commitment, Buyer may:
  - (1) terminate this contract and receive the earnest money, less any independent consideration under Paragraph 7B(1), as the sole remedy; or
  - (2) extend the time for performance up to 15 days and the closing will be extended as necessary.
- C. Except as provided in Paragraph 15B, if Seller fails to comply with this contract, Seller is in default and Buyer may:
  - (1) terminate this contract and receive the earnest money, less any independent consideration under Paragraph 7B(1), as liquidated damages, thereby releasing the parties from this contract; or
  - (2) enforce specific performance, or seek such other relief as may be provided by law, or both.
- **16. CONDEMNATION:** If before closing, condemnation proceedings are commenced against any part of the Property, Buyer may:
  - A. terminate this contract by providing written notice to Seller within 15 days after Buyer is advised of the condemnation proceedings and the earnest money, less any independent consideration paid under Paragraph 7B(1), will be refunded to Buyer; or
  - B. appear and defend in the condemnation proceedings and any award will, at Buyer's election, belong to:
    - (1) Seller and the sales price will be reduced by the same amount; or
    - (2) Buyer and the sales price will not be reduced.
- 17. ATTORNEY'S FEES: If Buyer, Seller, any broker, or any escrow agent is a prevailing party in any legal proceeding brought under or with relation to this contract or this transaction, such party is entitled to recover from the non-prevailing parties all costs of such proceeding and reasonable attorney's fees. This Paragraph 17 survives termination of this contract.

#### 18. ESCROW:

- A. At closing, the earnest money will be applied first to any cash down payment, then to Buyer's closing costs, and any excess will be refunded to Buyer.
- B. If both parties make written demand for the earnest money, escrow agent may require payment of unpaid expenses incurred on behalf of the parties and a written release of liability of escrow agent from all parties.
- C. If one party makes written demand for the earnest money, escrow agent will give notice of the demand by providing to the other party a copy of the demand. If escrow agent does not receive written objection to the demand from the other party within 15 days after the date escrow agent sent the demand to the other party, escrow agent may disburse the earnest money to the party making demand, reduced by the amount of unpaid expenses incurred on behalf of the party receiving the earnest money and escrow agent may pay the same to the creditors.
- D. Escrow agent will deduct any independent consideration under Paragraph 7B(1) before disbursing any earnest money to Buyer and will pay the independent consideration to Seller.
- E. If escrow agent complies with this Paragraph 18, each party hereby releases escrow agent from all claims related to the disbursal of the earnest money.
- F. Notices under this Paragraph 18 must be sent by certified mail, return receipt requested. Notices to escrow agent are effective upon receipt by escrow agent.
- 19. MATERIAL FACTS: To the best of Seller's knowledge and belief: (Check only one box.)
- A. Seller is not aware of any material defects to the Property except as stated in the attached Property Condition Statement.

00

(TAR-1802) 10-18-05	Initialed for Identification by Buyer and Seller	Page 9 of 12
---------------------	--	--------------

Produced with ZipForm™ by RE FormsNet, LLC 18025 Fifteen Mile Road. Clinton Township, Michigan 48035. www.zipform.com

Buda Denison-

Con	nmer	cial Contract - Unimproved Property Concerning 11.902 Acres on FM 967, Buda, Texas
320	В.	<ul> <li>Except as otherwise provided in this contract, Seller is not aware of:</li> <li>(1) any subsurface: structures, pits, waste, springs, or improvements;</li> <li>(2) any pending or threatened litigation, condemnation, or assessment affecting the Property;</li> <li>(3) any environmental hazards or conditions that materially affect the Property;</li> <li>(4) whether the Property is or has been used for the storage or disposal of hazardous materials or toxic waste, a dump site or landfill, or any underground tanks or containers;</li> <li>(5) whether radon, asbestos containing materials, urea-formaldehyde foam insulation, lead-based paint, toxic mold (to the extent that it adversely affects the health of ordinary occupants), or other pollutants or contaminants of any nature now exist or ever existed on the Property;</li> <li>(6) any wetlands, as defined by federal or state law or regulation, on the Property;</li> <li>(7) any threatened or endangered species or their habitat on the Property's improvements;</li> <li>(8) any present or past infestation of wood-destroying insects in the Property's improvements;</li> <li>(9) any contemplated material changes to the Property or surrounding area that would materially and detrimentally affect the ordinary use of the Property;</li> <li>(10) any condition on the Property that violates any law or ordinance.</li> </ul>
		(Describe any exceptions to (1)-(10) in Paragraph 12 or an addendum.)
83	har par to t A.	TICES: All notices between the parties under this contract must be in writing and are effective when not-delivered, mailed by certified mail return receipt requested, or sent by facsimile transmission to the ties addresses or facsimile numbers stated in Paragraph 1. The parties will send copies of any notices the broker representing the party to whom the notices are sent.  Seller also consents to receive any notices by e-mail at Seller's e-mail address stated in Paragraph 1. Buyer also consents to receive any notices by e-mail at Buyer's e-mail address stated in Paragraph 1.
21.	rela sub a n	SPUTE RESOLUTION: The parties agree to negotiate in good faith in an effort to resolve any dispute ated to this contract that may arise. If the dispute cannot be resolved by negotiation, the parties will omit the dispute to mediation before resorting to arbitration or litigation and will equally share the costs of nutually acceptable mediator. This paragraph survives termination of this contract. This paragraph does a preclude a party from seeking equitable relief from a court of competent jurisdiction.
22.	AG	REEMENT OF THE PARTIES:
	A.	This contract is binding on the parties, their heirs, executors, representatives, successors, and permitted assigns.
	B.	This contract is to be construed in accordance with the laws of the State of Texas.
	C.	This contract contains the entire agreement of the parties and may not be changed except in writing.
	Đ.	If this contract is executed in a number of identical counterparts, each counterpart is an original and all counterparts, collectively, constitute one agreement.
	$\widetilde{\mathbf{x}}$	Addenda which are part of this contract are: (Check all that apply.)  (1) Property Description Exhibit identified in Paragraph 2;  (2) Commercial Contract Financing Addendum;  (3) Commercial Property Condition Statement;  (4) Notice to Purchaser of Real Property in a Water District (MUD);  (5) Addendum for Coastal Area Property;  (6) Addendum for Property Located Seaward of the Gulf Intracoastal Waterway; and  (7)
		(Note: Counsel for the Toxas Association of REALTORS® (TAR) has determined that any of the foregoing addenda which are promulgated by the Texas Real Estate Commission (TREC) or published by TAR are appropriate for use with this form.)
(TA	R-18	102) 10-18-05 Initialed for Identification by Buyer 0, and Seller 1, Page 10 of 12
		Produced with ZipForm™ by RE FormsNat LLC 18025 Fifteen Mile Road, Clinton Township, Michigan 48035 www.zipform.com Buda Denison-

Commercial Contract - Unimproved Property Concerning	11.902 Acres	on FM 967	, Buda,	Texas

- F. Buyer 2 may may not assign this contract. If Buyer assigns this contract, Buyer will be relieved of any future liability under this contract only if the assignee assumes, in writing, all obligations and liability of Buyer under this contract.
- 23. TIME: Time is of the essence in this contract. The parties require strict compliance with the times for performance. If the last day to perform under a provision of this contract falls on a Saturday, Sunday, or legal holiday, the time for performance is extended until the end of the next day which is not a Saturday, Sunday, or legal holiday.
- 24. EFFECTIVE DATE: The effective date of this contract for the purpose of performance of all obligations is the date the escrow agent receipts this contract after all parties execute this contract.

### 25. ADDITIONAL NOTICES:

- A. Buyer should have an abstract covering the Property examined by an attorney of Buyer's selection, or Buyer should be furnished with or obtain a title policy.
- B. If the Property is situated in a utility or other statutorily created district providing water, sewer, drainage, or flood control facilities and services. Chapter 49, Texas Water Code, requires Seller to deliver and Buyer to sign the statutory notice relating to the tax rate, bonded indebtedness, or standby fees of the district before final execution of this contract.
- C. Notice Required by §13.257, Water Code: "The real property, described below, that you are about to purchase may be located in a certificated water or sewer service area, which is authorized by law to provide water or sewer service to the properties in the certificated area. If your property is located in a certificated area there may be special costs or charges that you will be required to pay before you can receive water or sewer service. There may be a period required to construct lines or other facilities necessary to provide water or sewer service to your property. You are advised to determine if the property is in a certificated area and contact the utility service provider to determine the cost that you will be required to pay and the period, if any, that is required to provide water or sewer service to your property. The undersigned purchaser hereby acknowledges receipt of the foregoing notice at or before the execution of a binding contract for the purchase of the real property described in the notice or at closing of purchase of the real property." The real property is described in Paragraph 2 of this contract.
- D. If the Property adjoins or shares a common boundary with the tidally influenced submerged lands of the state, §33.135 of the Texas Natural Resources Code requires a notice regarding coastal area property to be included as part of this contract.
- E. If the Property is located seaward of the Gulf Intracoastal Waterway, §61,025, Texas Natural Resources Code, requires a notice regarding the seaward location of the Property to be included as part of this contract.
- F. If the Property is located outside the limits of a municipality, the Property may now or later be included in the extra-territorial jurisdiction (ETJ) of a municipality and may now or later be subject to annexation by the municipality. Each municipality maintains a map that depicts its boundaries and ETJ. To determine if the Property is located within a municipality's ETJ, Buyer should contact all municipalities located in the general proximity of the Property for further information.
- G. Brokers are not qualified to perform property inspections, surveys, engineering studies, environmental assessments, or inspections to determine compliance with zoning, governmental regulations, or laws. Buyer should seek experts to perform such services. Selection of inspectors and repairmen is the responsibility of Buyer and not the brokers.

26. CONTRACT AS OFFER: The execution	ecution of this contract by the first party con	institutes an offer to buy or sell
the Property. Unless the other part	ty accepts the offer by 5:00 p.m., in the time	e zone in which the Property is
located, on	, the offer will lapse and become nu	ull and void
	The one in the page and poconic he	on and void.

(TAR-1802) 10-18-05 Initialed for Identification by Buyer Off, and Seller St., Page	(R-1802) 10-18-05	Initialed for Identification by Buyer , and Seller 31,	Page 11 of 1
---	-------------------	--	--------------

P-oduced with ApForm™ by RE FormsNet, LLC 18025 Fifteen Mile Road, Clinton Township, Michigan 48035 www.ziplom.com

Buda Denison-

Commercial Contract - Unimproved Property Concerning	11.902 Acres on FM 967. Buda, Texas
READ THIS CONTRACT CAREFULLY. The branch recommendation as to the legal sufficiency, legal transaction. CONSULT your attorney BEFORE signi	effect, or tax consequences of this document or
Buyer: Danison Construction, Inc.	Seller: Rueben Investments, LLC
By:	By: Atal K
Printed Name: Colby Denison	Printed Name: Blake Rue
Title: President	Title: Member
Buyer:	Seller:
By:	Ву:
Printed Name:	Printed Name:
Title:	Title:
AGREEMENT BET	WEEN BROKERS
Principal Broker agrees to pay	(Cooperating Broker) a
fee of \$ or	(Cooperating Broker) a% of the sales price when the Principal Broker's fee is
closing. This Agreement Between Brokers supersed between brokers.	pay Cooperating Broker from Principal Broker's fee at es any prior offers and agreements for compensation
Cooperating Broker	Principal Broker
By:	Ву:
ATTO	DAIEVE
Buyer's attorney is: Name	Seller's attorney is:
1	Address:
Phone & Fax	Address:
Phone & Fax	Address:Phone & Fax:
Phone & Fax.  E-mail:	Address:  Phone & Fax:  E-mail:
Phone & Fax	Address:Phone & Fax:
E-mail:  Buyer's attorney requests copies of documents, notices, and other information:  the title company sends to Buyer.	Address:  Phone & Fax:  E-mail:  Seller's attorney requests copies of documents, notices, and other information:  the title company sends to Seller.
E-mail:  Buyer's attorney requests copies of documents, notices, and other information:	Address:  Phone & Fax:  E-mail:  Seller's attorney requests copies of documents, notices, and other information:
E-mail:  Buyer's attorney requests copies of documents, notices, and other information:  the title company sends to Buyer.  Seller sends to Buyer.	Address:  Phone & Fax:  E-mail:  Seller's attorney requests copies of documents, notices, and other information:  the title company sends to Seller.
E-mail:  Buyer's attorney requests copies of documents, notices, and other information:  I the title company sends to Buyer.  Seller sends to Buyer.  ESCROW  Escrow agent acknowledges receipt of:	Address:  Phone & Fax:  E-mail:  Seller's attorney requests copies of documents, notices, and other information:  the title company sends to Seller.  Buyer sends to Seller.
E-mail:  Buyer's attorney requests copies of documents, notices, and other information:  I the title company sends to Buyer.  Seller sends to Buyer.  ESCROW  Escrow agent acknowledges receipt of:  A. the contract on this day	Address:  Phone & Fax:  E-mail:  Seller's attorney requests copies of documents, notices, and other information:  the title company sends to Seller.  Buyer sends to Seller.
E-mail:  Buyer's attorney requests copies of documents, notices, and other information:  I the title company sends to Buyer.  Seller sends to Buyer.  ESCROW  Escrow agent acknowledges receipt of:	Address:  Phone & Fax:  E-mail:  Seller's attorney requests copies of documents, notices, and other information:  the title company sends to Seller.  Buyer sends to Seller.
E-mail:  Buyer's attorney requests copies of documents, notices, and other information:  the title company sends to Buyer.  Seller sends to Buyer.  ESCROW  Escrow agent acknowledges receipt of:  A. the contract on this day 1 2007  B. earnest money in the amount of \$ 10,000 on 7 200 2007	Address:  Phone & Fax:  E-mail:  Seller's attorney requests copies of documents, notices, and other information:  the title company sends to Seller.  Buyer sends to Seller.
E-mail:  Buyer's attorney requests copies of documents, notices, and other information:  I the title company sends to Buyer.  Seller sends to Buyer.  ESCROW  Escrow agent acknowledges receipt of:  A. the contract on this day 1 24 20 7  B. earnest money in the amount of \$ 10,000	Address:  Phone & Fax:  E-mail:  Seller's attorney requests copies of documents, notices, and other information:  the title company sends to Seller.  Buyer sends to Seller.  RECEIPT  (effective date):  in the form of CL.  Address: 1717 W 6th, Suite 100 Austin, Tx. 78703
E-mail:  Buyer's attorney requests copies of documents, notices, and other information:  the title company sends to Buyer.  Seller sends to Buyer.  ESCROW  Escrow agent acknowledges receipt of:  A. the contract on this day 1 2007  B. earnest money in the amount of \$ 10,000 on 7 20 2007  Escrow Agent: LandAmerica Commercial Services	Address:  Phone & Fax:  E-mail:  Seller's attorney requests copies of documents, notices, and other information:  the title company sends to Seller.  Buyer sends to Seller.  RECEIPT  (effective date):  in the form of CL.  Address: 1717 W 6th, Suite 100
E-mail:  Buyer's attorney requests copies of documents, notices, and other information:  the title company sends to Buyer.  Seller sends to Buyer.  ESCROW  Escrow agent acknowledges receipt of:  A. the contract on this day 1 2007  B. earnest money in the amount of \$ 10,000 on 7 200 2007	Address:  Phone & Fax:  E-mail:  Seller's attorney requests copies of documents, notices, and other information:  the title company sends to Seller.  Buyer sends to Seller.  RECEIPT  (effective date):  in the form of Clc.  Address: 1717 W 6th, Suite 100  Austin, Tx 78703  Phone & Fax: 510-481-9510
E-mail:  Buyer's attorney requests copies of documents, notices, and other information:  the title company sends to Buyer.  Seller sends to Buyer.  ESCROW  Escrow agent acknowledges receipt of:  A. the contract on this day 1 2007  B. earnest money in the amount of \$ 10,000 on 7 20 2007  Escrow Agent: LandAmerica Commercial Services	Address:  Phone & Fax:  E-mail:  Seller's attorney requests copies of documents, notices, and other information:  the title company sends to Seller.  Buyer sends to Seller.  RECEIPT  (effective date):  in the form of CL.  Address: 1717 W 6th, Suite 100 Austin, Tx. 78703

SUBJECT TO THE TERMS AND CONDITIONS ON THE ATTACHED RECEIPT FOR EARNEST MONEY.



LandAmerica Commonwealth Title of Austin, Inc. 1717 West 6th Street, Suite 100 Austin, TX 78703 Phone 512-481-9560 Fax 512-481-9570

# RECEIPT FOR EARNEST MONEY

July 26, 2007					
Order No.: Buyer/Borrower(s): Seller(s): Property Address: Escrow Agent:	2519003074 Denison Construction, Inc. Rueben Investments, LLC FM 967, Buda, TX LandAmerica Commonwealth Title of Austin, Inc.				
Earnest Money	\$ 10,000.00				
	acknowledges receipt of Earnest Money from Purchaser in the form of:  Check  Cashier's Check  Wire Transfer  Other				
agreement or contract contract and does not agreement or contract on the Earnest Money	be held by Escrow Agent in accordance with the terms of the attached by the control of the attached agreement or the performance of any party to the attached agreement or the have liability for the performance or nonperformance of any party to this by liable for collection of any check(s) receipted herein, (d) liable for interest of any liable for the loss of any Earnest Money caused by the failure of any which the Earnest Money has been deposited.				
Escrow Agent may, a to the attached agree	t-its option, require the receipt, release and authorization in writing of all parties ment or contract before paying the Earnest Money to any party.				
otherwise not comple of unpaid expenses in agent may pay the sa document recording,	action contemplated by the attached agreement or contract is cancelled or sted, Escrow Agent's disbursal of Earnest Money may be reduced by the amount neurred on behalf of the party(ies) receiving the earnest money and escrow time to the creditors, including, without limitation, fees for tax certificates, delivery charges, copying fees, attorney's fees, document preparation fees, ees for abstracting services not related to the issuance of title insurance.				
account, unless all pa separate and specific terms or conditions of Agent reserves the rig	to the liable for placing Earnest Money in an interest-bearing or investment arties to the attached agreement or contract have previously executed the Investment Authorization form required by Escrow Agent, regardless of any contained in the attached agreement or contract to the contrary. NOTE: Escrow 1997 ght to refuse to invest any sum which it anticipates will generate interest in an 1998 for the projected period of the escrow.				
LandAmerica Commonwe	ealth Title of Austin, Inc.				
Bylthu Parlbe Massour					





# Texas Association of Realtors® COMMERCIAL CONTRACT - UNIMPROVED PROPERTY

USE OF THIS FORM BY PERSONS WHO ARE NOT MHMRERS OF THE TEXAS ASSOCIATION OF REALTORS® IS NOT AUTHORIZED.

\*\*TOXAG Apportation of REALTORS®, Inc. 2005

1,	PA to	RTIES: Seller agrees to sell and convey to Buyer the Property described in Paragraph 2. Buyer agrees buy the Property from Seller for the sales price stated in Paragraph 3. The parties to this contract are:
		Seller: Leander 2243 Investment, LLC
		Address: P.O. Box 302663, Augtin, Tx 78703
		Phone: (512) 294-4017 Fax:
		E-mail: blake@rueinvestemts.com
		Buyer DDC Belmont, Ltd.
		Address: 3701 N Lamar, Suite 206, Austin, Tz. 78703
		Phone: (512) 732-1226 Fax:
		E-mail: colby@denisondevelopment.com
2.	PR	OPERTY:
	A.	"Property" means that real property situated in <u>willfamson</u> County, Texas at
		(address) and that is legally described on the attached Exhibit or as follows: 12.3 acres out of lots 1,2,3 of the Leander 2243 Subdivision as shown on the attached Exhibit "A".
	В.	Seller will sell and convey the Property together with:
		<ul> <li>(1) all rights, privileges, and appurtenances pertaining to the Property, including Seller's right, title, and interest in any minerals, utilities, adjacent streets, alleys, strips, gores, and rights-of-way;</li> <li>(2) Seller's interest in all leases, rents, and security deposits for all or part of the Property; and</li> <li>(3) Seller's interest in all licenses and permits related to the Property.</li> </ul>
	(De	scribe any exceptions, reservations, or restrictions in Paragraph 12 or an addendum.)
3.		ES PRICE:
	A.	At or before closing, Buyer will pay the following sales price for the Property:
		(1) Cash portion payable by Buyer at closing\$ 1,854,000.00
		(2) Sum of all financing described in Paragraph 4
		(3) Sales price (sum of 3A(1) and 3A(2))
(TAF	R-1802	1) 10-18-05 Initialed for Identification by Buyer , and Seller 3. Page 1 of 12
Oryx P	ropertie	3 3701 N Lamar, Suite 206, Austin Tx 78705
none:	.214-40	7-8907 Fax: Britt Benton Leander 12.3 a Produced with ZipForm™ by RE FormsNef, tLC 18070 Fifteen Mile Road, Fraser, Michigan 48026 www.ziptorm.com

Con	nner	cial Contract - Unimproved Property Concerning				
	B.	Adjustment to Sales Price: (Check (1) or (2) only.)				
	( <u>X</u> )	(1) The sales price will not be adjusted based on a survey.				
		(2) The sales price will be adjusted based on the latest survey obtained under Paragraph 6B.				
		(a) The sales price is calculated on the basis of \$ per: ☐ (i) square foot of ☐ total area ☐ net area. ☐ (ii) acre of ☐ total area ☐ net area.				
		<ul> <li>(b) "Total area" means all land area within the perimeter boundaries of the Property. "Net area" means total area less any area of the Property within:</li> <li>(i) public roadways;</li> <li>(ii) rights-of-way and easements other than those that directly provide utility services to the Property; and</li> <li>(iii)</li></ul>				
		(c) If the sales price is adjusted by more than				
4.		NANCING: Buyer will finance the portion of the sales price under Paragraph 3A(2) as follows:				
	A.	Third Party Financing: One or more third party loans in the total amount of \$ This contract:				
		<ul> <li>□ (1) is not contingent upon Buyer obtaining third party financing.</li> <li>□ (2) is contingent upon Buyer obtaining third party financing in accordance with the attached Commercial Contract Financing Addendum.</li> </ul>				
O	B.	Assumption: In accordance with the attached Commercial Contract Financing Addendum, Buyer will assume the existing promissory note secured by the Property, which balance at closing will be \$				
	C.	Seller Financing: The delivery of a promissory note and deed of trust from Buyer to Seller under the terms of the attached Commercial Contract Financing Addendum in the amount of \$				
5.	E/	ARNEST MONEY:				
	Ä.	Not later than 3 days after the effective date, Buyer must deposit \$ 10,000.00 as earnest money with Heritage Title Company (escrow agent) at 401 Congress, Sulte 1500, Ausitn, Tx 78701 (address). If Buyer fails to timely deposit the earnest money, Seller may terminate this contract by providing written notice to Buyer before Buyer deposits the earnest money and may exercise Seller's remedies under Paragraph 15.				
	B.	Buyer will deposit an additional amount of \$ 10,000.00 with the escrow agent to be made part of the earnest money on or before:  (i) days after Buyer's right to terminate under Paragraph 7B expires; or (ii) March 31, 2009  Buyer will be in default if Buyer fails to deposit the additional amount required by this Paragraph 5B within 3 days after Seller notifies Buyer that Buyer has not timely deposited the additional amount.				
	C,	Buyer may instruct the escrow agent to deposit the earnest money in an interest-bearing account at a federally insured financial institution and to credit any interest to Buyer.				
(TAF	R-180	02) 10-18-05 Initialed for Identification by Buyer 0, and Seller 3.P. Page 2 of 12				

Cam	orcial Contract - Unimproved Property Concerning	
6.	ITLE POLICY AND SURVEY:	
•	Title Policy:	
	(1) Seller, at Seller's expense, will furnish Buyer an Owner's Policy of Title Insurance (the title policisued by <a href="Heritage Title Company">Heritage Title Company</a> (title compain the amount of the sales price, dated at or after closing, insuring Buyer against loss under the tipolicy, subject only to:  (a) those title exceptions permitted by this contract or as may be approved by Buyer in writing; at (b) the standard printed exceptions contained in the promulgated form of title policy unless the contract provides otherwise.	ny) itle and
	<ul> <li>(2) The standard printed exception as to discrepancies, conflicts, or shortages in area and bound lines, or any encroachments or protrusions, or any overlapping improvements:</li> <li>□ (a) will not be amended or deleted from the title policy.</li> <li>□ (b) will be amended to read "shortages in areas" at the expense of □ Buyer □ Seller.</li> </ul>	ary
	(3) Buyer may object to any restrictive covenants on the Property within the time required und Paragraph 6C.	der
	(4) Within 15 days after the effective date, Seller will furnish Buyer a commitment for title insurar (the commitment) including legible copies of recorded documents evidencing title exceptions. Se authorizes the title company to deliver the commitment and related documents to Buyer at Buyer address.	ller
	. <u>Survey</u> : Within <u>200</u> days after the effective date:	
	(1) Buyer will obtain a survey of the Property at Buyer's expense and deliver a copy of the survey Seller. The survey must be made in accordance with the Texas Society of Professional Surveyor standards for a Category 1A survey under the appropriate condition.	
	(2) Seller, at Seller's expense, will furnish Buyer a survey of the Property dated after the effective da The survey must be made in accordance with the Texas Society of Professional Surveyor standards for a Category 1A survey under the appropriate condition.	
	(3) Seller will deliver to Buyer and the title company a true and correct copy of Seller's existing survey of the Property dated along with an affidavit required by the title company for approval of the survey. If the survey is not acceptable to the title company, Seller, Seller's expense, will obtain a survey acceptable to the title company and deliver the acceptable survey to the Buyer and the title company within 15 days after Seller receives notice that the existing survey is not acceptable to the title company. The closing date will be extended daily up 15 days if necessary for Seller to deliver an acceptable survey within the time required.	itle at ble he
	Buyer's Objections to the Commitment and Survey:	
	(1) Within 21 days after Buyer receives the commitment, copies of the documents evidencing to title exceptions, and any required survey, Buyer may object in writing to matters disclosed in til tems if: (a) the matters disclosed constitute a defect or encumbrance to title other than the permitted by this contract or liens that Seller will satisfy at closing or Buyer will assume at closing; (b) the items show that any part of the Property lies in a special flood hazard area (an "A" or "zone as defined by FEMA). If Paragraph 6B(1) applies, Buyer is deemed to receive the survey of the earlier of: (i) the date of Buyer's actual receipt of the survey; or (ii) of the deadline specified Paragraph 6B.	he se or V"
(TAR	02) 10-18-05 Initialed for Identification by Buyer and Selfer	12

(2) Seller may, but is not obligated to, cure Buyer's timely objections within 15 days after Seller receives the objections. The closing date will be extended as necessary to provide such time to cure the objections. If Seller fails to cure the objections by the time required, Buyer may terminate this contract by providing written notice to Seller within 5 days after the time by which Seller must cure the objections. If Buyer terminates, the earnest money, less any independent consideration under Paragraph 7B(1), will be refunded to Buyer.
(3) Buyer's failure to timely object or terminate under this Paragraph 6C is a waiver of Buyer's right to object except that Buyer will not waive the requirements in Schedule C of the commitment.
7. PROPERTY CONDITION:
A. <u>Present Condition</u> : Buyer accepts the Property in its present condition except that Seller, at Seller's expense, will complete the following before closing:
B. Feasibility Period: Buyer may terminate this contract for any reason within <u>Aug. 1.109</u> days after the effective date (feasibility period) by providing Seller written notice of termination. (Check only one box.)
(1) If Buyer terminates under this Paragraph 7B, the earnest money will be refunded to Buyer less \$ 10,000,00 that Seller will retain as independent consideration for Buyer's unrestricted right to terminate. Buyer has tendered the independent consideration to Seller upon payment of the amount specified in Paragraph 5A to the escrow agent. The independent consideration is to be credited to the sales price only upon closing of the sale. If no dollar amount is stated in this Paragraph 7B(1) or if Buyer fails to timely deposit the earnest money, Buyer will not have the right to terminate under this Paragraph 7B.
(2) Not later than 3 days after the effective date, Buyer must pay Seller \$
C. Inspections, Studies, or Assessments:
(1) During the feasibility period, Buyer, at Buyer's expense, may complete or cause to be completed any and all inspections, studies, or assessments of the Property (including all improvements and fixtures) desired by Buyer.
<ul> <li>(2) Buyer must:</li> <li>(a) employ only trained and qualified inspectors and assessors;</li> <li>(b) notify Seller, in advance, of when the inspectors or assessors will be on the Property;</li> <li>(c) abide by any reasonable entry rules or requirements of Seller;</li> <li>(d) not interfere with existing operations or occupants of the Property; and</li> <li>(e) restore the Property to its original condition if altered due to inspections, studies, or assessments that Buyer completes or causes to be completed.</li> </ul>
(3) Except for those matters that arise from the negligence of Seller or Seller's agents, Buyer is responsible for any claim, liability, encumbrance, cause of action, and expense resulting from
(FAR-1802) 10-18-05 Initialed for Identification by Buyer and Seller

Produced with ZipForm™ by RE FormsNet, LLC 18070 Fifteen Mile Road, Fraser, Michigan 48026 www.zinform.com

Leander 12.3 a

Comme	rcial	Contract - Un	improved Property Co	oncerning			
		Buyer will involving	indemnify, hold	harmless, and	defend Seller	and Seller's a	mage or personal injury gents against any clain This paragraph survives
D	. <u>Pr</u>	perty Infor	mation:				
	(1)		f Property Informa	tion: Within	.5 days af	ter the effective	date, Seller will deliver to
					the Property, in	ncluding any mo	difications, supplements
	ם		endments to the le of all notes and		ainst the Prope	erty that Buyer	will assume or that Selle
		will not	pay in full on or b	pefore closing;		•	orts, studies, or analyses
		made d	on or relating to the property tax state	e Property;	_	•	•
	図	(e) plats o	f the Property;				
		and					sewer service provider
		(g)					100-10
	(2)	10 days at that Seller of all inspe	ter the termination delivered to Buye	n date: (a) retum er and all copies ment reports rela	to Seller all th that Buyer mad ted to the Pro	ose items desc de of those item perty that Buver	Buyer will, not later than ribed in Paragraph 7D(1) is; and (b) deliver copies completed or caused to
E.	on of a iter not	the effective any part of the ans describe	e date under reas the Property, any ed in Paragraph 2l amend, or termin	sonably prudent t interest or right i 3 or sold under th	ousiness stand in the Property, is contract. Aft	ards; and (2) wi or any of the p er the feasibility	y in the same manner as il not transfer or dispose ersonal property or other period ends, Seller may s of the Property without
8. LE	AS	ES:					
	ma disc sub (1) (2)	ording to its ke any ame close, in wr sequently c any failure any circum	s terms. Seller ma endment or modifi- iting, if any of the occur before closing by Seller to comp stances under an	ny not enter into a cation to any exist of following exist ng: ly with Seller's ob	my new lease, ting lease with at the time Sel ligations under	fail to comply wout Buyer's writeller provides the	in full force and effect ith any existing lease, or ten consent. Seller must e leases to the Buyer or ease or seek any offsets
	(3) (4)	or damages any advand any conces	s; se sums paid by a ssions, bonuses, f	tenant under any	lease:		other matters that affect
	(5)	any lease; a any amoun for loan(s) a		the leases that h subject to under	ave been assig this contract.	ned or encumb	ered, except as security
	cent	ificates sign	icates: Within	n		ate, Seller will d	eliver to Buyer estoppel enant that leases space
(TAR-180				ification by Buyer		aller S.R.	Page 5 of 12
			Form™ by RE FormsNet, Li				
					,,	- In the property with	Leander 12.3 a

Соп	nme	rcial Contract - Unimproved Property Concerning				
	<ul> <li>(1) that no default exists under the lease by the landlord or tenant as of the date the estoppel certificate is signed;</li> <li>(2) the amount of the scheduled rents to be paid through the end of the lease and any rental payments that have been paid in advance;</li> <li>(3) the amount of any security deposit;</li> <li>(4) the amount of any offsets tenant is entitled against rent;</li> <li>(5) the expiration date of the lease;</li> <li>(6) a description of any renewal options; and</li> </ul>					
9. 1		OKERS:				
•	A.	The brokers to this sale are:				
		E Ted Davis & Associates Cooperating Broker 0323139 License No.				
		50 Briar Hollow, Suite 490E Address	Address			
		Houston, Texas 77027				
		(713) 552-1920 Phone Fax	(512) 407-8907 Phone Fax			
		E-mail:				
		Cooperating Broker represents buyer.	Principal Broker: (Check only one box.)  The represents Seller only.			
			☐ represents Buyer only.			
_	_		is an intermediary between Seller and Buyer.			
	_	Fees. (Check only one box.)				
L	(1) Seller will pay Principal Broker the fee specified by separate written commission agreement between Principal Broker and Seller. Principal Broker will pay Cooperating Broker the fee specified in the Agreement Between Brokers found below the parties' signatures to this contract.					
[2	3	(2) At the closing of this sale, Seller will pay:				
		Cooperating Broker a total cash fee of:  3.000 % of the sales price.	Principal Broker a total cash fee of:			
			3.000 % of the sales price.			
			County Texas Seller authorizes			
		thorizes a broker to secure an earned commission				
7		The parties may not amend this Paragraph 9 withou amenoment.	t the written consent of the brokers affected by the			
<b>6.</b> C	LO	sing:)	<b>*</b>			
A The closing of the sale will be on or before						
		objections made under Paragraph 6C have been cu date).	or within 7 days after / red or waived, whichever date is later (the closing			
В	B.	If either party fails to close by the closing date, the Paragraph 15.	non-defaulting party may exercise the remedies in			
TAR	-180	02) 10-18-05 Initiated for Identification by Buyer	and Seller S.R. Page 6 of 12			
		Produced with ZipForm™ by RE FormsNet, LLC 18070 Fifteen Mile Road, Fra	aser, Michigan 48026 www.zipfonn.com Leander 12.3 a			

Commercial Contract - Unimproved Property Concerning

C. At closing, Seller will execute and deliver, at Seller's expense, a   special warrants deed. The deed must include a vendor's lien if any part of the sales price is financed. The deed must convey good and indefeasible title to the Property and show no exceptions other than those permitted under Paragraph 6 or other provisions of this contract. Seller must convey the Property: (1) with no liens, assessments, or other security interests against the Property which will not be satisfied out of the sales price, unless securing loans Buyer assumes; (2) without any assumed loans in default; and (3) with no persons in possession of any part of the Property as lessees, tenants at sufferance, of trespassers except tenants under the written leases assigned to Buyer under this contract.
<ul> <li>D. At closing, Seller, at Seller's expense, will also deliver to Buyer: <ol> <li>(1) tax statements showing no delinquent taxes on the Property;</li> <li>(2) an assignment of all leases to or on the Property;</li> <li>(3) to the extent assignable, an assignment to Buyer of any licenses and permits related to the Property;</li> <li>(4) evidence that the person executing this contract is legally capable and authorized to bind Seller;</li> <li>(5) an affidavit acceptable to the escrow agent stating that Seller is not a foreign person or, if Seller is a foreign person, a written authorization for the escrow agent to: (i) withhold from Seller's proceeds an amount sufficient to comply applicable tax law; and (ii) deliver the amount to the Internal Revenue Service (IRS) together with appropriate tax forms; and</li> <li>(6) any notices, statements, certificates, affidavits, releases, and other documents required by this contract, the commitment, or law necessary for the closing of the sale and issuance of the title policy, all of which must be completed by Seller as necessary.</li> </ol> </li></ul>
<ul> <li>E. At closing, Buyer will: <ol> <li>pay the sales price in good funds acceptable to the escrow agent;</li> <li>deliver evidence that the person executing this contract is legally capable and authorized to bind Buyer,</li> <li>sign and send to each tenant in a lease for any part of the Property a written statement that: <ol> <li>acknowledges Buyer has received and is responsible for the tenant's security deposit; and</li> <li>specifies the exact dollar amount of the security deposit;</li> </ol> </li> <li>sign an assumption of all leases then in effect; and</li> <li>execute and deliver any notices, statements, certificates, or other documents required by this contract or law necessary to close the sale.</li> </ol></li></ul>
F. Unless the parties agree otherwise, the closing documents will be as found in the basic forms in the current edition of the State Bar of Texas Real Estate Forms Manual without any additional clauses.
11. POSSESSION: Seller will deliver possession of the Property to Buyer upon closing and funding of this sale in its present condition with any repairs Seller is obligated to complete, ordinary wear and tear excepted. Any possession by Buyer before closing or by Seller after closing that is not authorized by a separate written lease agreement is a landlord-tenant at sufferance relationship between the parties.
12, SPECIAL PROVISIONS: (Identify exhibit if special provisions are contained in an attachment)

(TAR-1802) 10-18-05

Initialed for Identification by Buyer \_\_\_\_\_ and Seller \_\_\_\_ & R. .

Commercial Contract - Unimproved Property Concerni	
--	--

### 13. SALES EXPENSES:

A. Seller's Expenses: Seller will pay for the following at or before closing:

- (1) releases of existing liens, other than those liens assumed by Buyer, including prepayment penalties and recording fees;
- (2) release of Seller's loan liability, if applicable;
- (3) tax statements or certificates;
- (4) preparation of the deed;
- (5) one-half of any escrow fee;
- (6) costs to record any documents to cure title objections that Seller must cure; and
- (7) other expenses that Seller will pay under other provisions of this contract.
- B. Buyer's Expenses: Buyer will pay for the following at or before closing:
  - (1) all loan expenses and fees;
  - (2) preparation of any deed of trust;
  - (3) recording fees for the deed and any deed of trust;
  - (4) premiums for flood insurance as may be required by Buyer's lender;
  - (5) one-half of any escrow fee;
  - (6) other expenses that Buyer will pay under other provisions of this contract.

### 14. PRORATIONS:

### A. Prorations:

- (1) Interest on any assumed loan, taxes, rents, and any expense reimbursements from tenants will be prorated through the closing date.
- (2) If the amount of ad valorem texes for the year in which the sale closes is not available on the closing date, taxes will be prorated on the basis of taxes assessed in the previous year. If the taxes for the year in which the sale closes vary from the amount prorated at closing, the parties will adjust the prorations when the tax statements for the year in which the sale closes become available. This Paragraph 14A(2) survives closing.
- (3) If Buyer assumes a loan or is taking the Property subject to an existing lien, Seller will transfer all reserve deposits held by the lender for the payment of taxes, insurance premiums, and other charges to Buyer at closing and Buyer will reimburse such amounts to Seller by an appropriate adjustment at closing.
- B. <u>Rollback Taxes</u>: If Seller changes the use of the Property before closing or if a denial of a special valuation on the Property claimed by Seller results in the assessment of additional taxes, penalties, or interest (assessments) for periods before closing, the assessments will be the obligation of the Seller. If this sale or Buyer's use of the Property after closing results in additional assessments for periods before closing, the assessments will be the obligation of Buyer. This Paragraph 14B survives closing.
- C. Rent and Security Deposits: At closing, Seller will tender to Buyer all security deposits and the following advance payments received by Seller for periods after closing: prepaid expenses, advance rental payments, and other advance payments paid by tenants. Rents prorated to one party but received by the other party will be remitted by the recipient to the party to whom it was prorated within 5 days after the rent is received. This Paragraph 14C survives closing.

### 15. DEFAULT:

- A. If Buyer fails to comply with this contract, Buyer is in default and Seller may:
  - terminate this contract and receive the earnest money as liquidated damages, thereby releasing the parties from this contract; or
  - (2) enforce specific performance, or seek other relief as may be provided by law, or both.

(TAR-1802) 10-18-05	Initialed for Identification by Buyer 0, and Seller 2.2.	Page 8 of 12
---------------------	--	--------------

Commercial Contract - Unimproved Property Concerning						
	В.	If, without fault, Seller is commitment, Buyer may: (1) terminate this contrac Paragraph 7B(1), as to (2) extend the time for pe	t and receive the earne ne sole remedy; or	st money, less an	y independent conside	eration under
	C.	Except as provided in Par Buyer may:     (1) terminate this contrac Paragraph 7B(1), as li     (2) enforce specific perfor	t and receive the earne	st money, less an	y independent consideraties from this contrac	eration under t; or
1.6		ONDEMNATION: If before roperty, Buyer may:	closing, condemnation	proceedings are c	ommenced against an	y part of the
	A.	terminate this contract by condemnation proceeding Paragraph 7B(1), will be re-	is and the earnest mor	to Seller within 15 ley, less any inde	i days after Buyer is ac ependent consideration	dvised of the paid under
	B.	appear and defend in the (1) Seller and the sales pr (2) Buyer and the sales pr	ice will be reduced by th	gs and any award e same amount; o	will, at Buyer's election r	i, belong to:
17	pro	TTORNEY'S FEES: If Buye occeeding brought under or v om the non-prevailing partie of survives termination of this	vith relation to this contra s all costs of such proce	ct or this transacti	ion, such party is entitle	d to recover
18	.ES	SCROW:				
	Α.	At closing, the earnest me costs, and any excess will		to any cash dow	n payment, then to Bu	yer's closing
	В.	If both parties make writt unpaid expenses incurred all parties.	en demand for the ear on behalf of the parties	nest money, escre and a written relea	ow agent may require ase of liability of escrov	payment of v agent from
	C.	if one party makes written by providing to the other p to the demand from the of other party, escrow agent amount of unpaid expens agent may pay the same t	arty a copy of the dema ther party within 15 days may disburse the earnes es incurred on behalf o	nd, If escrow agen after the date es t money to the par	t does not receive writt crow agent sent the de rty making demand, rec	en objection mand to the luced by the
	D.	Escrow agent will deduct a	any independent considend will pay the independent	eration under Para ent consideration to	igraph 7B(1) before dis o Seller.	bursing any
	E.	If escrow agent complies claims related to the disbu			oy releases escrow ag	ent from all
	F.	Notices under this Paragr escrow agent are effective	aph 18 must be sent burner upon receipt by escrow	y certified mail, re agent.	turn receipt requested	Notices to
19.	MA	ATERIAL FACTS: To the be	st of Seller's knowledge	and belief: (Check	conly one box.)	
	A.	Seller is not aware of any Condition Statement.				ed Property
(TA	R-18	302) 10-18-05 Initialed 1	or Identification by Buyer.	) _ , and Seller_	Z.R.	Page 9 of 12

Commercial Contract - Unimproved Property Concerning
B. Except as otherwise provided in this contract, Seller is not aware of:  (1) any subsurface: structures, pits, waste, springs, or improvements; (2) any pending or threatened litigation, condemnation, or assessment affecting the Property; (3) any environmental hazards or conditions that materially affect the Property; (4) whether the Property is or has been used for the storage or disposal of hazardous materials or toxic waste, a dump site or landfill, or any underground tanks or containers; (5) whether radon, asbestos containing materials, urea-formaldehyde foam insulation, lead-based paint, toxic mold (to the extent that it adversely affects the health of ordinary occupants), or other pollutants or contaminants of any nature now exist or ever existed on the Property; (6) any wetlands, as defined by federal or state law or regulation, on the Property; (7) any threatened or endangered species or their habitat on the Property; (8) any present or past infestation of wood-destroying insects in the Property's improvements; (9) any contemplated material changes to the Property or surrounding area that would materially and detrimentally affect the ordinary use of the Property; (10) any condition on the Property that violates any law or ordinance.
(Describe any exceptions to (1)-(10) in Paragraph 12 or an addendum.)
<ul> <li>20. NOTICES: All notices between the parties under this contract must be in writing and are effective when hand-delivered, mailed by certified mail return receipt requested, or sent by facsimile transmission to the parties addresses or facsimile numbers stated in Paragraph 1. The parties will send copies of any notices to the broker representing the party to whom the notices are sent.</li> <li>A. Seller also consents to receive any notices by e-mail at Seller's e-mail address stated in Paragraph 1.</li> <li>B. Buyer also consents to receive any notices by e-mail at Buyer's e-mail address stated in Paragraph 1.</li> </ul>
21. DISPUTE RESOLUTION: The parties agree to negotiate in good faith in an effort to resolve any dispute related to this contract that may arise. If the dispute cannot be resolved by negotiation, the parties will submit the dispute to mediation before resorting to arbitration or litigation and will equally share the costs of a mutually acceptable mediator. This paragraph survives termination of this contract. This paragraph does not preclude a party from seeking equitable relief from a court of competent jurisdiction.
22. AGREEMENT OF THE PARTIES:
<ul> <li>A. This contract is binding on the parties, their heirs, executors, representatives, successors, and permitted assigns.</li> </ul>
B. This contract is to be construed in accordance with the laws of the State of Texas.
C. This contract contains the entire agreement of the parties and may not be changed except in writing.
D. If this contract is executed in a number of identical counterparts, each counterpart is an original and all counterparts, collectively, constitute one agreement.
E. Addenda which are part of this contract are: (Check all that apply.)  (1) Property Description Exhibit identified in Paragraph 2; (2) Commercial Contract Financing Addendum; (3) Commercial Property Condition Statement; (4) Notice to Purchaser of Real Property in a Water District (MUD); (5) Addendum for Coastal Area Property; (6) Addendum for Property Located Seaward of the Gulf Intracoastal Waterway, and (7)
(Note: Gounsel for the Texas Association of REALJORS® (TAR) has determined that any of the foregoing addenda which are promulgated by the Texas Real Estate Commission (TREC) or published by TAR are appropriate for use with this form.)
(TAR-1802) 10-18-05 Initialed for Identification by Buyer 0 and Seller 8.18, Page 10 of 12
Produced with ZipForm™ by RE FormsNet, LLC 18070 Fifteen Mile Road, Fraser, Michigan 48026 www.zipform.com Leander 12:3 a

Commercial Contract - Unimproved Property Concerning	9	The second secon
--	---	--

- F. Buyer may may may may not assign this contract. If Buyer assigns this contract, Buyer will be relieved of any future liability under this contract only if the assignee assumes, in writing, all obligations and liability of Buyer under this contract.
- 23. TIME: Time is of the essence in this contract. The parties require strict compliance with the times for performance, if the last day to perform under a provision of this contract falls on a Saturday, Sunday, or legal holiday, the time for performance is extended until the end of the next day which is not a Saturday, Sunday, or legal holiday.
- 24. EFFECTIVE DATE: The effective date of this contract for the purpose of performance of all obligations is the date the escrow agent receipts this contract after all parties execute this contract.

### 25. ADDITIONAL NOTICES:

- A. Buyer should have an abstract covering the Property examined by an attorney of Buyer's selection, or Buyer should be furnished with or obtain a title policy.
- B. If the Property is situated in a utility or other statutorily created district providing water, sewer, drainage, or flood control facilities and services, Chapter 49, Texas Water Code, requires Seller to deliver and Buyer to sign the statutory notice relating to the tax rate, bonded indebtedness, or standby fees of the district before final execution of this contract.
- C. Notice Required by §13.257, Water Code: "The real property, described below, that you are about to purchase may be located in a certificated water or sewer service area, which is authorized by law to provide water or sewer service to the properties in the certificated area. If your property is located in a certificated area there may be special costs or charges that you will be required to pay before you can receive water or sewer service. There may be a period required to construct lines or other facilities necessary to provide water or sewer service to your property. You are advised to determine if the property is in a certificated area and contact the utility service provider to determine the cost that you will be required to pay and the period, if any, that is required to provide water or sewer service to your property. The undersigned purchaser hereby acknowledges receipt of the foregoing notice at or before the execution of a binding contract for the purchase of the real property described in the notice or at closing of purchase of the real property." The real property is described in Paragraph 2 of this contract.
- D. If the Property adjoins or shares a common boundary with the tidally influenced submerged lands of the state, §33.135 of the Texas Natural Resources Code requires a notice regarding coastal area property to be included as part of this contract.
- E: If the Property is located seaward of the Gulf Intracoastal Waterway, §61.025, Texas Natural Resources Code, requires a notice regarding the seaward location of the Property to be included as part of this contract.
- F. If the Property is located outside the limits of a municipality, the Property may now or later be included in the extra-territorial jurisdiction (ETJ) of a municipality and may now or later be subject to annexation by the municipality. Each municipality maintains a map that depicts its boundaries and ETJ. To determine if the Property is located within a municipality's ETJ, Buyer should contact all municipalities located in the general proximity of the Property for further information.
- G. Brokers are not qualified to perform property inspections, surveys, engineering studies, environmental assessments, or inspections to determine compliance with zoning, governmental regulations, or laws. Buyer should seek experts to perform such services. Selection of inspectors and repairmen is the responsibility of Buyer and not the brokers.

26.	CONTRACT	AS OFFER: The	execution of this	contract by the	ie first party	constitutes an	offer to b	buy or sell
	the Property.	Unless the other	party accepts the	e offer by 5:00	p.m., in the	time zone in w	hich the F	Property is
		January 8,						

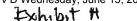
(TAR-1802) 10-18-05

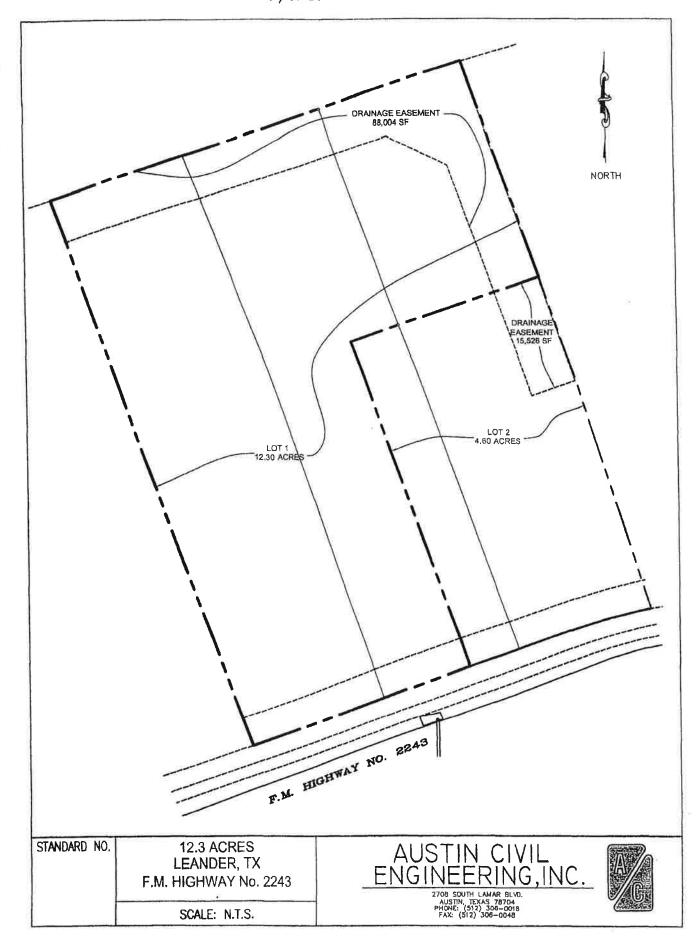
Initialed for Identification by Buyer , and Seller ...

Commercial Contract - Unimproved Property Concerning		
READ THIS CONTRACT CAREFULLY. The recommendation as to the legal sufficiency, le transaction. CONSULT your attorney BEFORE si	brokers and agents make no representation or egal effect, or tax consequences of this document or going.	
Buyer And Belmont, Ltd.	Seller: Loandes 2843 Investment, 125	
By:		
Printed Name: Colby Denison	Printed Name; Blake Rue	
This: Freezewat Authorized Representative,	Title: Managing Member	
Buyer	8.L. Seller	
	By	
Printed Name:	Printed Name	
Title:	Title:	
	BETWEEN BROKERS	
CARRON AND INTOXY		
fee of \$or	(Cooperating Broker) a% of the sales price when the Principal Broker's fee is	
received. Escrow agent is authorized and directed	to pay Cooperating Broker from Principal Broker's fee at sedes any prior offers and agreements for compensation	
Cooperating Broker	Principal Broker	
Ву	Ву	
ATI	TORNEYS	
Buyer's attorney is:	Seller's attorney is:	
Namo:		
Address:		
Phone & Fax:		
E-mail:	E-mail;	
Buyer's attorney requests copies of documents, notices, and other information:	Seller's attorney requests copies of documents, notices, and other information:	
☐ the title company sends to Buyer. ☐ the title company sends to Seller. ☐ Buyer sends to Seller.		
Ecop	OW RECEIPT	
Escrow agent acknowledges receipt of:	W RECEIF !	
A. the contract on this day		
B. eamest money in the amount of \$     on	in the form of	
Escrow Agent: Beritage Title Company	Address: 401 Congress, Suite 1500	
	Aurita, Tx 78701 Phone & Fax:	
Ву:		
	E-mail:	
(TAR-1802) 10-18-05	Page 12 of 12	

Leander 12.3 a

Produced with ZipForm™ by RE FormsNet, U.C 1807D Fifteen Wife Road, Fraser, Michigan, 48025 <u>Wayw, 200cm, com</u>





10040



# Texas Association of Realtors® COMMERCIAL CONTRACT - UNIMPROVED PROPERTY

USE OF THIS FORM BY PERSONS WHO ARE NOT MEMBERS OF THE TEXAS ASSOCIATION OF REALTORS® IS NOT AUTHORIZED.

©Taxas Association of REAL TORS®, Inc., 2005

		©Texas Association of REALTORS®, Inc. 2005
1,	PAR to bu	TIES: Seller agrees to sell and convey to Buyer the Property described in Paragraph 2. Buyer agrees uy the Property from Seller for the sales price stated in Paragraph 3. The parties to this contract are:
		Seller: Oryx Development, LLC
		Address: P.O.Box 302663, Austin, Tx 78703
		Phone: (512) 294-4017 Fax:
		E-mail: blake@rueinvestments.com
		Buyer: Denison Construction, Inc.
		Address: 3701 N. Lamar, Suite 206, Austin, Tx 78705
		Phone: (512) 732-1226 Fax:
		E-mail: colby@denisondevelopment.com
2.	PRO	PERTY:
	A.	"Property" means that real property situated in County, Texas at
		10.629 Acres on Borgfeld Rd., Schertz, Texas 78154
		(address) and that is legally described on the attached Exhibit or as follows
		See attached Exhibit "A"
	B.	Seller will sell and convey the Property together with:  (1) all rights, privileges, and appurtenances pertaining to the Property, including Seller's right, title, and interest in any minerals, utilities, adjacent streets, alleys, strips, gores, and rights-of-way;  (2) Seller's interest in all leases, rents, and security deposits for all or part of the Property; and  (3) Seller's interest in all licenses and permits related to the Property.
	(Des	cribe any exceptions, reservations, or restrictions in Paragraph 12 or an addendum.)
3.		ES PRICE:
	A.	At or before closing, Buyer will pay the following sales price for the Property:
		(1) Cash portion payable by Buyer at closing
		(2) Sum of all financing described in Paragraph 4\$
		(3) Sales price (sum of 3A(1) and 3A(2))
		$\mathcal{D}_{\sim}$
(TAF	₹-1802	) 10-18-05 Initialed for Identification by Buyer and Seller Page 1 of 12
	ropertie: 512.636	s 2403 Rockmoor Austin, TX 78703 5,6076 Fax: , Britt Benton Schertz Oryx t
HOHE.	, 212,030	Produced with ZipForm® by zipLogix 18070 Fifteen Mile Road, Fraser, Michigan 48026 www.zipLogix.com

Commercial Contract - Unimproved Property Concerning
B. Adjustment to Sales Price: (Check (1) or (2) only.)
☑ (1) The sales price will not be adjusted based on a survey.
(2) The sales price will be adjusted based on the latest survey obtained under Paragraph 6B.
<ul> <li>(a) The sales price is calculated on the basis of \$ per:</li> <li>□ (i) square foot of □ total area □ net area.</li> <li>□ (ii) acre of □ total area □ net area.</li> </ul>
<ul> <li>(b) "Total area" means all land area within the perimeter boundaries of the Property. "Net area means total area less any area of the Property within:</li> <li>(i) public roadways;</li> <li>(ii) rights-of-way and easements other than those that directly provide utility services to the Property; and</li> </ul>
□ (iii)
(c) If the sales price is adjusted by more than % of the stated sales price, either party may terminate this contract by providing written notice to the other party within days after the terminating party receives the survey. If neither party terminates this contract or if the variance is less than the stated percentage, the adjustment to the sales price will be made to the cash portion of the sales price payable by Buyer.
4. FINANCING: Buyer will finance the portion of the sales price under Paragraph 3A(2) as follows:
A. <u>Third Party Financing</u> : One or more third party loans in the total amount of \$  This contract:
<ul> <li>(1) is not contingent upon Buyer obtaining third party financing.</li> <li>(2) is contingent upon Buyer obtaining third party financing in accordance with the attached Commercial Contract Financing Addendum.</li> </ul>
B. <u>Assumption</u> : In accordance with the attached Commercial Contract Financing Addendum, Buyer will assume the existing promissory note secured by the Property, which balance at closing will be \$
C. <u>Seller Financing</u> : The delivery of a promissory note and deed of trust from Buyer to Seller under the terms of the attached Commercial Contract Financing Addendum in the amount of \$
5. EARNEST MONEY:
A. Not later than 3 days after the effective date, Buyer must deposit \$ 10,000.00 as earnest money with Heritage Title Company Attn: Brenda Hindsman (escrow agent) at 401 Congress Ave, Austin, Tx 78701
(address). If Buyer fails to timely deposit the earnest money Seller may terminate this contract by providing written notice to Buyer before Buyer deposits the earnest money and may exercise Seller's remedies under Paragraph 15.
B. Buyer will deposit an additional amount of \$ 10,000.00 with the escrow agent to be made part of the earnest money on or before:  (i) days after Buyer's right to terminate under Paragraph 7B expires; or (ii) April 15, 2010  Buyer will be in default if Buyer fails to deposit the additional amount required by this Paragraph 5B within 3 days after Seller notifies Buyer that Buyer has not timely deposited the additional amount.
C. Buyer may instruct the escrow agent to deposit the earnest money in an interest-bearing account at a federally insured financial institution and to credit any interest to Buyer.
(TAR-1802) 10-18-05 Initialed for Identification by Buyer and Seller Page 2 of 12

Con	nmercial	Contract - Unimproved Property Concerning		
6.	TITLE POLICY AND SURVEY:			
	A. <u>Tit</u>	le Policy:		
	(1)	Seller, at Seller's expense, will furnish Buyer an Owner's Policy of Title Insurance (the title policy) issued by		
		The standard printed exception as to discrepancies, conflicts, or shortages in area and boundary lines, or any encroachments or protrusions, or any overlapping improvements:  (a) will not be amended or deleted from the title policy.  (b) will be amended to read "shortages in areas" at the expense of 🖾 Buyer 🗅 Seller.		
	(3)	Buyer may object to any restrictive covenants on the Property within the time required under Paragraph 6C.		
	(4)	Within 20 days after the effective date, Seller will furnish Buyer a commitment for title insurance (the commitment) including legible copies of recorded documents evidencing title exceptions. Seller authorizes the title company to deliver the commitment and related documents to Buyer at Buyer's address.		
	B. <u>Su</u>	rvey: Within 225 days after the effective date:		
	図 (1)	Buyer will obtain a survey of the Property at Buyer's expense and deliver a copy of the survey to Seller. The survey must be made in accordance with the Texas Society of Professional Surveyors' standards for a Category 1A survey under the appropriate condition.		
	<b>(</b> 2)	Seller, at Seller's expense, will furnish Buyer a survey of the Property dated after the effective date. The survey must be made in accordance with the Texas Society of Professional Surveyors' standards for a Category 1A survey under the appropriate condition.		
	□ (3)	Seller will deliver to Buyer and the title company a true and correct copy of Seller's existing survey of the Property dated along with an affidavit required by the title company for approval of the survey. If the survey is not acceptable to the title company, Seller, at Seller's expense, will obtain a survey acceptable to the title company and deliver the acceptable survey to the Buyer and the title company within 15 days after Seller receives notice that the existing survey is not acceptable to the title company. The closing date will be extended daily up to 15 days if necessary for Seller to deliver an acceptable survey within the time required.		
	C. <u>Bu</u>	yer's Objections to the Commitment and Survey:		
	(1) Within 30 days after Buyer receives the commitment, copies of the documents evidencing the title exceptions, and any required survey, Buyer may object in writing to matters disclosed in the items if: (a) the matters disclosed constitute a defect or encumbrance to title other than those permitted by this contract or liens that Seller will satisfy at closing or Buyer will assume at closing; or (b) the items show that any part of the Property lies in a special flood hazard area (an "A" or "V" zone as defined by FEMA). If Paragraph 6B(1) applies, Buyer is deemed to receive the survey on the earlier of: (i) the date of Buyer's actual receipt of the survey; or (ii) of the deadline specified in Paragraph 6B.			
(TAF	R-18 <b>02</b> )	10-18-05 Initialed for Identification by Buyer and Seller Page 3 of 12		

Cor	nmercia	al Contract - Unimproved Property Concerning
	(2	2) Seller may, but is not obligated to, cure Buyer's timely objections within 15 days after Seller receives the objections. The closing date will be extended as necessary to provide such time to cure the objections. If Seller fails to cure the objections by the time required, Buyer may terminate this contract by providing written notice to Seller within 5 days after the time by which Seller must cure the objections. If Buyer terminates, the earnest money, less any independent consideration under Paragraph 7B(1), will be refunded to Buyer.
	(3	B) Buyer's failure to timely object or terminate under this Paragraph 6C is a waiver of Buyer's right to object except that Buyer will not waive the requirements in Schedule C of the commitment.
7.	PRO	PERTY CONDITION:
	A. <u>P</u>	resent Condition: Buyer accepts the Property in its present condition except that Seller, at Seller's kpense, will complete the following before closing:
	_	
	_	and the second s
	B. <u>Fe</u>	easibility Period: Buyer may terminate this contract for any reason within25 days after the fective date (feasibility period) by providing Seller written notice of termination. (Check only one box.)
	⊠ (1	) If Buyer terminates under this Paragraph 7B, the earnest money will be refunded to Buyer less \$ 10,000.00 that Seller will retain as independent consideration for Buyer's unrestricted right to terminate. Buyer has tendered the independent consideration to Seller upon payment of the amount specified in Paragraph 5A to the escrow agent. The independent consideration is to be credited to the sales price only upon closing of the sale. If no dollar amount is stated in this Paragraph 7B(1) or if Buyer fails to timely deposit the earnest money, Buyer will not have the right to terminate under this Paragraph 7B.
	<b>□</b> (2	) Not later than 3 days after the effective date, Buyer must pay Seller \$as independent consideration for Buyer's right to terminate by tendering such amount to Seller or Seller's agent. If Buyer terminates under this Paragraph 7B, the earnest money will be refunded to Buyer and Seller will retain the independent consideration. The independent consideration will be credited to the sales price only upon closing of the sale. If no dollar amount is stated in this Paragraph 7B(2) or if Buyer fails to timely pay the independent consideration, Buyer will not have the right to terminate under this Paragraph 7B.
	C. <u>In</u>	spections, Studies, or Assessments:
	(1	) During the feasibility period, Buyer, at Buyer's expense, may complete or cause to be completed any and all inspections, studies, or assessments of the Property (including all improvements and fixtures) desired by Buyer.
	(2)	<ul> <li>(a) employ only trained and qualified inspectors and assessors;</li> <li>(b) notify Seller, in advance, of when the inspectors or assessors will be on the Property;</li> <li>(c) abide by any reasonable entry rules or requirements of Seller;</li> <li>(d) not interfere with existing operations or occupants of the Property; and</li> <li>(e) restore the Property to its original condition if altered due to inspections, studies, or assessments that Buyer completes or causes to be completed.</li> </ul>
	(3)	Except for those matters that arise from the negligence of Seller or Seller's agents, Buyer is responsible for any claim, liability, encumbrance, cause of action, and expense resulting from
ΓAF	-1802)	10-18-05 Initialed for Identification by Buyer and Seller Page 4 of 12

(TAR-1802) 10-18-05

Commercial Contract - Unimproved Property Concerning
Buyer's inspections, studies, or assessments, including any property damage or personal injury. Buyer will indemnify, hold harmless, and defend Seller and Seller's agents against any claim involving a matter for which Buyer is responsible under this paragraph. This paragraph survives termination of this contract.
D. Property Information:
(1) <u>Delivery of Property Information</u> : Within <u>30</u> days after the effective date, Seller will deliver to
Buyer:  (a) copies of all current leases pertaining to the Property, including any modifications, supplements,
or amendments to the leases;  (b) copies of all notes and deeds of trust against the Property that Buyer will assume or that Seller
will not pay in full on or before closing;  (c) copies of all previous environmental assessments, geotechnical reports, studies, or analyses
made on or relating to the Property;  (d) copies property tax statements for the Property for the previous 2 calendar years;
図 (e) plats of the Property; □ (f) copies of current utility capacity letters from the Property's water and sewer service provider; and
□ (g)
(2) <u>Return of Property Information</u> : If this contract terminates for any reason, Buyer will, not later than 10 days after the termination date: (a) return to Seller all those items described in Paragraph 7D(1) that Seller delivered to Buyer and all copies that Buyer made of those items; and (b) deliver copies of all inspection and assessment reports related to the Property that Buyer completed or caused to be completed. This Paragraph 7D(2) survives termination of this contract.
E. Contracts Affecting Operations: Until closing, Seller: (1) will operate the Property in the same manner as on the effective date under reasonably prudent business standards; and (2) will not transfer or dispose of any part of the Property, any interest or right in the Property, or any of the personal property or other items described in Paragraph 2B or sold under this contract. After the feasibility period ends, Seller may not enter into, amend, or terminate any other contract that affects the operations of the Property without Buyer's written approval.
8. LEASES:
A. Each written lease Seller is to assign to Buyer under this contract must be in full force and effect according to its terms. Seller may not enter into any new lease, fail to comply with any existing lease, or make any amendment or modification to any existing lease without Buyer's written consent. Seller must disclose, in writing, if any of the following exist at the time Seller provides the leases to the Buyer or subsequently occur before closing:
<ul> <li>(1) any failure by Seller to comply with Seller's obligations under the leases;</li> <li>(2) any circumstances under any lease that entitle the tenant to terminate the lease or seek any offsets or damages;</li> </ul>
<ul> <li>(3) any advance sums paid by a tenant under any lease;</li> <li>(4) any concessions, bonuses, free rents, rebates, brokerage commissions, or other matters that affect any lease; and</li> </ul>
(5) any amounts payable under the leases that have been assigned or encumbered, except as security for loan(s) assumed or taken subject to under this contract.
B. <u>Estoppel Certificates</u> : Within <u>N/A</u> days after the effective date, Seller will deliver to Buyer estoppel certificates signed not earlier than by each tenant that leases space in the Property. The estoppel certificates must state:
(TAR-1802) 10-18-05 Initialed for Identification by Buyer and Seller Page 5 of 12

Con	nme	10 . 629 erclal Contract - Unimproved Property Concerning	Acres on Borgfeld Rd., Schertz, Texas 78154
		is signed; (2) the amount of the scheduled rents to be paid the that have been paid in advance; (3) the amount of any security deposit; (4) the amount of any offsets tenant is entitled again (5) the expiration date of the lease; (6) a description of any renewal options; and (7)	
9.	BR	OKERS:	
	A.	The brokers to this sale are:	
			Oryx Commercial Properties, LLC Principal Broker 0437687 License No.
		50 Briar Hollow Ln, Ste 490E Address	2403 Rockmoor Ave. Address
		Houston, Texas 77027	Ausitn, Texas 78703
		(713) 552-1920 Phone Fax	(512) 636-6076 Phone Fax
		E-mail:	
		Cooperating Broker represents buyer.	Principal Broker: (Check only one box.)  ☐ represents Seller only. ☐ represents Buyer only. ☐ is an intermediary between Seller and Buyer.
ì	В.	Fees. (Check only one box.)	
(	<b></b>		cified by separate written commission agreement Broker will pay Cooperating Broker the fee specified the parties' signatures to this contract.
Ę	X	(2) At the closing of this sale, Seller will pay:	
		Cooperating Broker a total cash fee of:  ☐ % of the sales price. ☐	☑
			vis County, Texas. Seller authorizes
		NOTICE: Chapter 62, Texas Property Code, au with a lien against the Property.	thorizes a broker to secure an earned commission
(	Э.	The parties may not amend this Paragraph 9 without amendment.	ut the written consent of the brokers affected by the
10. 0	CLC	OSING:	
ļ	٩.	The closing of the sale will be on or before	
		objections made under Paragraph 6C have been codate).	or within 7 days after ured or waived, whichever date is later (the closing
E	3.	If either party fails to close by the closing date, the Paragraph 15.	
(TAF	₹-18	102) 10-18-05 Initialed for Identification by Buyer	and Seller Begge 6 of 12

	10.629	Acres	on	Borgfeld Rd.	, Schertz,	Texas
Commercial Contract - Unimproved Property Concerning _				78154		
•••••••••••••••••••••••••••••••••••••••						

C. At closing, Seller will execute and deliver, at Seller's expense, a general special warranty deed. The deed must include a vendor's lien if any part of the sales price is financed. The deed must convey good and indefeasible title to the Property and show no exceptions other than those permitted under Paragraph 6 or other provisions of this contract. Seller must convey the Property:

(1) with no liens, assessments, or other security interests against the Property which will not be satisfied out of the sales price, unless securing loans Buyer assumes;

- (2) without any assumed loans in default; and
- (3) with no persons in possession of any part of the Property as lessees, tenants at sufferance, or trespassers except tenants under the written leases assigned to Buyer under this contract.
- D. At closing, Seller, at Seller's expense, will also deliver to Buyer:
  - (1) tax statements showing no delinquent taxes on the Property;
  - (2) an assignment of all leases to or on the Property;
  - (3) to the extent assignable, an assignment to Buyer of any licenses and permits related to the Property;
  - (4) evidence that the person executing this contract is legally capable and authorized to bind Seller;
  - (5) an affidavit acceptable to the escrow agent stating that Seller is not a foreign person or, if Seller is a foreign person, a written authorization for the escrow agent to: (i) withhold from Seller's proceeds an amount sufficient to comply applicable tax law; and (ii) deliver the amount to the Internal Revenue Service (IRS) together with appropriate tax forms; and
  - (6) any notices, statements, certificates, affidavits, releases, and other documents required by this contract, the commitment, or law necessary for the closing of the sale and issuance of the title policy, all of which must be completed by Seller as necessary.
- E. At closing, Buyer will:
  - (1) pay the sales price in good funds acceptable to the escrow agent;
  - (2) deliver evidence that the person executing this contract is legally capable and authorized to bind Buyer:
  - (3) sign and send to each tenant in a lease for any part of the Property a written statement that:

    (a) acknowledges Buyer has received and is responsible for the tenant's security deposit; and
    (b) specifies the exact dollar amount of the security deposit;
  - (4) sign an assumption of all leases then in effect; and
  - (5) execute and deliver any notices, statements, certificates, or other documents required by this contract or law necessary to close the sale.
- F. Unless the parties agree otherwise, the closing documents will be as found in the basic forms in the current edition of the State Bar of Texas Real Estate Forms Manual without any additional clauses.
- 11. POSSESSION: Seller will deliver possession of the Property to Buyer upon closing and funding of this sale in its present condition with any repairs Seller is obligated to complete, ordinary wear and tear excepted. Any possession by Buyer before closing or by Seller after closing that is not authorized by a separate written lease agreement is a landlord-tenant at sufferance relationship between the parties.
- 12. SPECIAL PROVISIONS: (Identify exhibit if special provisions are contained in an attachment.)

(TAR-1802) 10-18-05 Initialed for Identification by Buyer, \_\_\_\_\_and Seller

	10.629	Acres	on	Borgfeld	Rd.,	Schertz,	Texas
cerning				78154			

Commercial Contract - Unimproved Property Concerning \_

### 13. SALES EXPENSES:

- A. Seller's Expenses: Seller will pay for the following at or before closing:
  - (1) releases of existing liens, other than those liens assumed by Buyer, including prepayment penalties and recording fees;
  - (2) release of Seller's loan liability, if applicable;
  - (3) tax statements or certificates;
  - (4) preparation of the deed;
  - (5) one-half of any escrow fee;
  - (6) costs to record any documents to cure title objections that Seller must cure; and
  - (7) other expenses that Seller will pay under other provisions of this contract.
- B. Buyer's Expenses: Buyer will pay for the following at or before closing:
  - (1) all loan expenses and fees;
  - (2) preparation of any deed of trust;
  - (3) recording fees for the deed and any deed of trust;
  - (4) premiums for flood insurance as may be required by Buyer's lender;
  - (5) one-half of any escrow fee;
  - (6) other expenses that Buyer will pay under other provisions of this contract.

### 14. PRORATIONS:

## A. Prorations:

- (1) Interest on any assumed loan, taxes, rents, and any expense reimbursements from tenants will be prorated through the closing date.
- (2) If the amount of ad valorem taxes for the year in which the sale closes is not available on the closing date, taxes will be prorated on the basis of taxes assessed in the previous year. If the taxes for the year in which the sale closes vary from the amount prorated at closing, the parties will adjust the prorations when the tax statements for the year in which the sale closes become available. This Paragraph 14A(2) survives closing.
- (3) If Buyer assumes a loan or is taking the Property subject to an existing lien, Seller will transfer all reserve deposits held by the lender for the payment of taxes, insurance premiums, and other charges to Buyer at closing and Buyer will reimburse such amounts to Seller by an appropriate adjustment at closing.
- B. <u>Rollback Taxes</u>: If Seller changes the use of the Property before closing or if a denial of a special valuation on the Property claimed by Seller results in the assessment of additional taxes, penalties, or interest (assessments) for periods before closing, the assessments will be the obligation of the Seller. If this sale or Buyer's use of the Property after closing results in additional assessments for periods before closing, the assessments will be the obligation of Buyer. This Paragraph 14B survives closing.
- C. Rent and Security Deposits: At closing, Seller will tender to Buyer all security deposits and the following advance payments received by Seller for periods after closing: prepaid expenses, advance rental payments, and other advance payments paid by tenants. Rents prorated to one party but received by the other party will be remitted by the recipient to the party to whom it was prorated within 5 days after the rent is received. This Paragraph 14C survives closing.

# 15. DEFAULT:

A. If Buyer fails to comply with this contract, Buyer is in default and Seller may:

(1) terminate this contract and receive the earnest money as liquidated damages, thereby releasing the parties from this contract; or

(2) enforce specific performance, or seek other relief as may be provided by law, or both.

(TAR-1802) 10-18-05

Initialed for Identification by Buyer \_\_\_\_\_a

and Seller

Page 8 of 12

Co	mme	ercial Contract - Unimpr	oved Property Concerning		on Borgfeld 78154	Rd., Schertz,	, Texas
	В.	commitment, Buy (1) terminate this Paragraph 7B	eller is unable within er may: contract and receive (1), as the sole remedy e for performance up t	the earnest mone r; or	y, less any indep	endent considera	ation under
	C.	Buyer may: (1) terminate this Paragraph 7B	d in Paragraph 15B, if contract and receive (1), as liquidated dama ic performance, or see	the earnest mone ges, thereby relea	y, less any indep ising the parties fr	endent considera om this contract;	ation under or
16		ONDEMNATION: If operty, Buyer may:	before closing, conde	emnation proceedi	ngs are commen	ced against any	part of the
	A.	condemnation pro	tract by providing writt oceedings and the ea will be refunded to Buy	rnest money, less			
	B.	(1) Seller and the	d in the condemnation sales price will be redu sales price will not be	iced by the same		Buyer's election,	belong to:
17	pro fro	oceeding brought u	of If Buyer, Seller, any order or with relation to g parties all costs of some of this contract.	this contract or thi	s transaction, suc	h party is entitled	to recover
18	. ES	SCROW:					
	A.		rnest money will be ap cess will be refunded to		cash down paym	ent, then to Buye	r's closing
	В.		ake written demand foncurred on behalf of the				
	C.	by providing to the to the demand fro other party, escrot amount of unpaid	s written demand for the other party a copy of m the other party within agent may disburse to expenses incurred or a same to the creditors.	the demand. If es n 15 days after th he earnest money n behalf of the pa	crow agent does r e date escrow ag r to the party maki	not receive writter jent sent the dem ing demand, redu	n objection and to the ced by the
	D.	Escrow agent will earnest money to	deduct any independe Buyer and will pay the	nt consideration ι independent cons	inder Paragraph 7 ideration to Seller	7B(1) before disb	ursing any
	E.		omplies with this Para ne disbursal of the earr		earty hereby relea	ases escrow age	nt from all
	F.		Paragraph 18 must beffective upon receipt b		ed mail, return re	ceipt requested.	Notices to
19.	MA	ATERIAL FACTS:	o the best of Seller's k	nowledge and bel	ief: (Check only o	ne box.)	
	A.	Seller is not awar Condition Stateme	e of any material defe nt.	cts to the Propert	y except as state	ed in the attached	d Property
(TA	R-18	302) 10-18-05	Initialed for Identification b	y Buyer ,	and Seller		Page 9 of 12

Coi	mme	10.629 Acres on Borgfeld Rd., Schertz, Texas ercial Contract - Unimproved Property Concerning
		<ul> <li>Except as otherwise provided in this contract, Seller is not aware of:</li> <li>(1) any subsurface: structures, pits, waste, springs, or improvements;</li> <li>(2) any pending or threatened litigation, condemnation, or assessment affecting the Property;</li> <li>(3) any environmental hazards or conditions that materially affect the Property;</li> <li>(4) whether the Property is or has been used for the storage or disposal of hazardous materials or toxic waste, a dump site or landfill, or any underground tanks or containers;</li> <li>(5) whether radon, asbestos containing materials, urea-formaldehyde foam insulation, lead-based paint, toxic mold (to the extent that it adversely affects the health of ordinary occupants), or other pollutants or contaminants of any nature now exist or ever existed on the Property;</li> <li>(6) any wetlands, as defined by federal or state law or regulation, on the Property;</li> <li>(7) any threatened or endangered species or their habitat on the Property;</li> <li>(8) any present or past infestation of wood-destroying insects in the Property's improvements;</li> <li>(9) any contemplated material changes to the Property or surrounding area that would materially and detrimentally affect the ordinary use of the Property;</li> <li>(10) any condition on the Property that violates any law or ordinance.</li> </ul>
		(Describe any exceptions to (1)-(10) in Paragraph 12 or an addendum.)
<b>X</b> )	ha pa to A.	OTICES: All notices between the parties under this contract must be in writing and are effective when nd-delivered, mailed by certified mail return receipt requested, or sent by facsimile transmission to the rties addresses or facsimile numbers stated in Paragraph 1. The parties will send copies of any notices the broker representing the party to whom the notices are sent.  Seller also consents to receive any notices by e-mail at Seller's e-mail address stated in Paragraph 1.  Buyer also consents to receive any notices by e-mail at Buyer's e-mail address stated in Paragraph 1.
21.	rela sul m	SPUTE RESOLUTION: The parties agree to negotiate in good faith in an effort to resolve any dispute ated to this contract that may arise. If the dispute cannot be resolved by negotiation, the parties will omit the dispute to mediation before resorting to arbitration or litigation and will equally share the costs of utually acceptable mediator. This paragraph survives termination of this contract. This paragraph does to preclude a party from seeking equitable relief from a court of competent jurisdiction.
22.	AG	REEMENT OF THE PARTIES:
	A.	This contract is binding on the parties, their heirs, executors, representatives, successors, and permitted assigns.
	B.	This contract is to be construed in accordance with the laws of the State of Texas.
	C.	This contract contains the entire agreement of the parties and may not be changed except in writing.
	D.	If this contract is executed in a number of identical counterparts, each counterpart is an original and all counterparts, collectively, constitute one agreement.
		Addenda which are part of this contract are: (Check all that apply.)  (1) Property Description Exhibit identified in Paragraph 2;  (2) Commercial Contract Financing Addendum;  (3) Commercial Property Condition Statement;  (4) Notice to Purchaser of Real Property in a Water District (MUD);  (5) Addendum for Coastal Area Property;  (6) Addendum for Property Located Seaward of the Gulf Intracoastal Waterway; and  (7)
		(Note: Counsel for the Texas Association of REALTORS® (TAR) has determined that any of the foregoing addenda which are promulgated by the Texas Real Estate Commission (TREC) or published by TAR are appropriate for use with this form.)
TAT	₹-18	02) 10-18-05 Initialed for Identification by Buyer, and Seller Page 10 of 12

	10.62	Acres	on	Borgfeld	Rd.,	Schertz,	Texas
Commercial Contract - Unimproved Property Concerning _			_	78154			

- F. Buyer 🖾 may 🗆 may not assign this contract. If Buyer assigns this contract, Buyer will be relieved of any future liability under this contract only if the assignee assumes, in writing, all obligations and liability of Buyer under this contract.
- 23. TIME: Time is of the essence in this contract. The parties require strict compliance with the times for performance. If the last day to perform under a provision of this contract falls on a Saturday, Sunday, or legal holiday, the time for performance is extended until the end of the next day which is not a Saturday, Sunday, or legal holiday.
- **24. EFFECTIVE DATE:** The effective date of this contract for the purpose of performance of all obligations is the date the escrow agent receipts this contract after all parties execute this contract.

### 25. ADDITIONAL NOTICES:

- A. Buyer should have an abstract covering the Property examined by an attorney of Buyer's selection, or Buyer should be furnished with or obtain a title policy.
- B. If the Property is situated in a utility or other statutorily created district providing water, sewer, drainage, or flood control facilities and services, Chapter 49, Texas Water Code, requires Seller to deliver and Buyer to sign the statutory notice relating to the tax rate, bonded indebtedness, or standby fees of the district before final execution of this contract.
- C. Notice Required by §13.257, Water Code: "The real property, described below, that you are about to purchase may be located in a certificated water or sewer service area, which is authorized by law to provide water or sewer service to the properties in the certificated area. If your property is located in a certificated area there may be special costs or charges that you will be required to pay before you can receive water or sewer service. There may be a period required to construct lines or other facilities necessary to provide water or sewer service to your property. You are advised to determine if the property is in a certificated area and contact the utility service provider to determine the cost that you will be required to pay and the period, if any, that is required to provide water or sewer service to your property. The undersigned purchaser hereby acknowledges receipt of the foregoing notice at or before the execution of a binding contract for the purchase of the real property described in the notice or at closing of purchase of the real property." The real property is described in Paragraph 2 of this contract.
- D. If the Property adjoins or shares a common boundary with the tidally influenced submerged lands of the state, §33.135 of the Texas Natural Resources Code requires a notice regarding coastal area property to be included as part of this contract.
- E. If the Property is located seaward of the Gulf Intracoastal Waterway, §61.025, Texas Natural Resources Code, requires a notice regarding the seaward location of the Property to be included as part of this contract.
- F. If the Property is located outside the limits of a municipality, the Property may now or later be included in the extra-territorial jurisdiction (ETJ) of a municipality and may now or later be subject to annexation by the municipality. Each municipality maintains a map that depicts its boundaries and ETJ. To determine if the Property is located within a municipality's ETJ, Buyer should contact all municipalities located in the general proximity of the Property for further information.
- G. Brokers are not qualified to perform property inspections, surveys, engineering studies, environmental assessments, or inspections to determine compliance with zoning, governmental regulations, or laws. Buyer should seek experts to perform such services. Selection of inspectors and repairmen is the responsibility of Buyer and not the brokers.

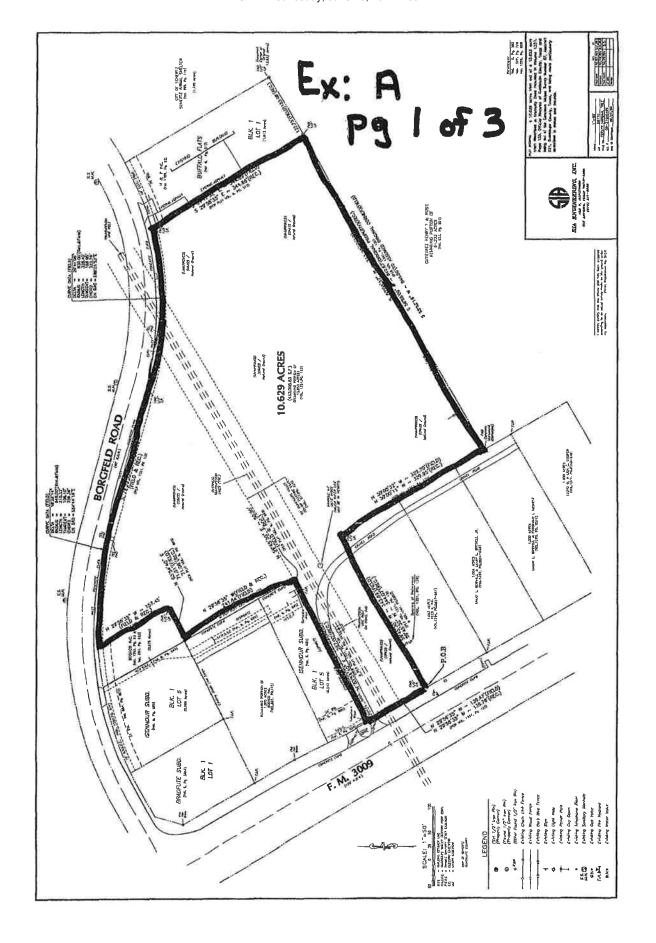
26.	CONTRACT	AS OFFER:	The exec	ution of this	contract by	the firs	t party	constitute	s an offer to	buy or se	اا
	the Property.	Unless the o	ther party	accepts the	offer by 5:0	00 p.m.,	in the t	ime zone	in which the	Property is	s
	located, on _	January	8, 201	), the c	offer will laps	se and b	ecome	null and v	oid.		

(TAR-1802) 10-18-05

Initialed for Identification by Buyer, and Seller

Page 11 of 12

Commercial Contract - Unimproved Property Concerning	78154
	okers and agents make no representation or leffect, or tax consequences of this document or ng.
Buyer Mentison Construction, Inc.	Seller: Oryx Development, LLC
By:	X B P.
by	by.
Printed Name: Colby Denison	Printed Name: Blake A. Rue
Title: President	Title: Managing Member
Buyer:	Seller:
Ву:	By:
Printed Name:	Printed Name:
Title:	Title:
AGREEMENT BET	WEEN BROKERS
Principal Broker agrees to pay	(Cooperating Broker) a
fee of \$ or	(Cooperating Broker) a % of the sales price when the Principal Broker's fee is
received. Escrow agent is authorized and directed to closing. This Agreement Between Brokers supersede between brokers.	pay Cooperating Broker from Principal Broker's fee at es any prior offers and agreements for compensation
Cooperating Broker	Principal Broker
Ву:	Ву:
ATTOR	
Buyer's attorney is:	Seller's attorney is:
Name:	Name:
Address:	Address:
Phone & Fax:	
E-mail:	E-mail:
Buyer's attorney requests copies of documents,	Seller's attorney requests copies of decuments
notices, and other information:	notices, and other information: Heritage Title Company
the title company sends to Buyer.	of Austin, Inc.
Seller sends to Buyer.	Buyer sends to Seller. 401 Congress Avenue, Suite 1500
ESCROW	Austin, Texas 78701 512.505.5000 • 512.505.5024 fax
Escrow agent acknowledges receipt of:	www.heritagetitleofaustin.com
A. the contract on this day	in the form of business check no. 4/4 2
D. B. earnest money in the amount of \$ 10,600000 on るのとなって、5,2010 .	III the form of pushings threet no. 117 o
	Address: 401 Congress Ave
Escrow Agent: Heritage Title Company	Austin, Tx 78701
1 1 1 1 1 1 1	Phone & Fax:
By: Windsmands	
Attr: Brenda Hindsman Elective Vice Preside	==mail: bhindsman Cheritage- Fitte, com
CEAR 4000 ARMIGEUNIULIUNG GUNTAINEU	Dane 12 of 12



# FIELD NOTES, For

A 10.629 Acres tract (463,008.83 square feet) tract of Land, more or less, being the remaining portion of a 13.653 Acres tract out of the Genobera Malpaz Survey No. 67, Abstract No. 221, recorded in Volume 1351, Page 135 of the Deed Records of Guadalupe County, Texas, and being more particularly described by metes and bounds as follows:

BEGINNING from a 1/2-inch iron pin found in the northeast Right-of-Way line of F.M. 3009, said point being the most westerly corner of a 1.067 acres tract, recorded in Volume 1264, Page 0857 of said Guadalupe County Deed Records, and being the most westerly southwest corner of said 13.653 Acres tract, and of this tract;

THENCE, N 29° 56' 35" W, with and along the northeast Right-of-Way line of said F.M. 3009, a distance of 139.47 feet, to a 1/2-inch iron pin set on the most southerly corner of Lot 5, Block 1, ISENHOUR Subdivision, recorded in Volume 6, Page 669 of the Plat Records of Guadalupe County, Texas, for the most westerly northwest corner of this tract;

THENCE, N 63° 54′ 40″ W, departing from the northeast Right-of-Way line of said F.M. 3009, and following with and along the southeast line of said Lot 5, a distance of 267.02 feet, to a 1/2-inch iron pin set, for an angle point;

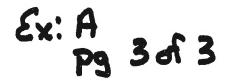
THENCE, N 59° 45' 30" E, with and along the southeast line of said Lot 5, pass a 1/2-inch iron pin found at 30.00 feet, for a total distance of 50.90 feet, to a 1/2-inch iron pin set at the most easterly corner of said Lot 5, for an angle point of this tract;

THENCE, N 29° 56′ 35″ W, with and along the northeast line of said ISENHOUR Subdivision, a distance of 241.84 feet, to a 1/2-inch iron pin set on the northeast line of Lot 6, said point also being the most southerly corner of a 0.275 acre tract recorded in Volume 1592, Page 93 of said Deed Records, for an angle point of this tract:

THENCE, N 63° 54' 40" E, with and along the southeast line of said 0.275 acre tract, a distance of 71.01 feet, to a 1/2-inch iron pin found at the most easterly corner of said 0.275 acre tract, for an angle point of this tract;

THENCE, N 29° 56′ 35″ W, with and along the northeast line of said 0.275 acre tract, a distance of 157.45 feet, to a 1/2-inch iron pin set on the south Right-of-Way line of BORGFELD ROAD, on the line of a curve to the right, for the most northerly corner of said 0.275 acre tract, and also of this tract;

THENCE, continuing with and along the south Right-of-Way line of said BORGFELD ROAD, with said curve to the right, having a radius of 646.00 feet, an interior angle of 18° 39' 14", a tangent of 106.10 feet, an arc length of 210.32



feet, a chord bearing of S 84° 44′ 16″ E, and a chord distance of 209.39 feet to a 1/2-inch iron pin set, for a corner;

THENCE, S 74° 56' 35" W, continuing with and along the south Right-of-Way line of said BORGFELD ROAD, a distance of 302.28 feet, to a 1/2-inch iron pin found at the point of curvature of a curve to the left,

THENCE, continuing with and along the south Right-of-Way line of said BORGFELD ROAD, with said curve to the left, having a radius of 630.00 feet, an interior angle of 29° 41' 06", a tangent of 166.95 feet, an arc length of 326.40 feet, a chord bearing of S 89° 01' 52" E, and a chord distance of 322.76 feet to a 1/2-inch iron pin found at the northwest corner of Lot 1, Block 1, BUFFALO FLATS Subdivision, recorded in Volume 6, Page 513 of said Plat Records of Guadalupe County, Texas, for the most northeasterly corner of this tract;

THENCE, S 31° 17′ 32″ E, departing from the south Right-of-Way line of said BORGFELD ROAD, and following with and along the southwest line of said Lot 1, a distance of 344.69 feet, to a 1/2-inch iron pin found at the south corner of said Lot 1, for the most easterly corner of this tract;

THENCE, S 60° 06' 37" W, with and along the northerly line of the remaining portion of a 61.222 acres tract recorded in Volume 653, Page 801 of said Deed Records, to a found concrete monument (damaged), for the most southerly corner of this tract;

THENCE, N 30° 05' 32" W, a distance of 329.70 feet, to a 1/2-inch iron pin found at the most northerly corner of said 1.067 acres tract, for an angle point of this tract;

THENCE, S 59° 45′ 30″ W (Bearing of Reference), with and along the north line of said 1.067 acres tract, a distance of 343.89 feet, to the POINT OF BEGINNING.

Note: See attached Survey Plat.

Job: #06170

MF RCV'D Mon 6/27/2011 9:30 AM



100 Congress, Suite 300 Austin, TX 78701 Telephone: 512-305-4700 Fax: 512-305-4800 www.lockelord.com

Cynthia L. Bast Direct Telephone: 512-305-4707 Direct Fax: 512-391-4707 cbast@lockelord.com

June 27, 2011

Ms. Raquel Morales Texas Department of Housing and Community Affairs 221 West 11<sup>th</sup> Street Austin, Texas 78701

Re: Merritt Bryan Station Senior Village (Bryan)

TDHCA No. 11169

## Dear Raquel:

We represent DDC Bryan TC, Ltd. (our "Client"), which is the Applicant for tax credits for Merritt Bryan Station Senior Village in Bryan (the "Development"), bearing application number 11169. Our Client is responding to a letter dated June 15, 2011 from a competitor, MGroup, with respect to scoring of its Application (the "Challenge").

The Challenge alleges that the Development does not qualify for points for quantifiable community participation under Section 49.9(a)(2) of the Qualified Allocation Plan (the "QAP")<sup>1</sup> based on the suggestion that the individuals who formed the neighborhood organization are agents of the Applicant.

Our Client acknowledges that Mr. Benton and Mr. Rue are two of the principals of the land seller. In the interests of selling the land for the Development. Messrs. Benton and Rue did facilitate the creation of the Old Reliance Neighborhood Association (the "**Organization**"). The members of the Organization include the land seller and seven homeowners<sup>2</sup>, each of which is entitled to one vote for each parcel owned, in matters submitted to the members of the Organization for a vote.<sup>3</sup>

In Texas, the formation of a non-profit corporation like the Organization requires at least three people to get together and serve as the initial directors and officers so that the appropriate paperwork can be filed with the Secretary of State. Once the corporation is formed and has Bylaws, it proceeds to do business consistent with its purpose. Messrs. Benton and Rue took the initiative to take care of this paperwork on behalf of the neighbors. Once the paperwork part was complete, the members met to elect officers and directors for the Organization going forward, choosing two of the homeowners to replace Mrs. Rue and Mr. Benton as members of the board of directors.

<sup>&</sup>lt;sup>1</sup> Capitalized terms used but not defined in this letter will have the meanings given them in the QAP.

<sup>&</sup>lt;sup>2</sup> Based on the membership list provided by the Organization to TDHCA.

<sup>&</sup>lt;sup>3</sup> Based upon a review of the Organization's Bylaws.

Ms. Raquel Morales June 27, 2011 Page 2

These directors also elected one of the homeowners as the Chairman of the Organization. This sequence of events indicates that the Organization is acting in a manner typical of newly organized non-profit associations. The organizers who facilitated the paperwork are stepping aside for the active members to run the show.

After three different meeting opportunities, the members of the Organization met to discuss various items, including potential support for the Development. The minutes of the meeting clearly show that six of the seven homeowners submitted votes to support the Development, in accordance with the Organization's Bylaws. Obviously, the Organization is not being run by Mr. Rue or Mr. Benton. The homeowners are participating in the process, as TDHCA intends.

It cannot be said that Mr. Benton and Mr. Rue are agents of our Client, merely because they took steps to form the Organization and the Organization subsequently chose to support the Development. Nor are Messrs. Benton and Rue agents of our Client because they have assisted with the formation of neighborhood organizations in other circumstances in the past.

The legal definition of agency requires that one person give another person authority to act on his or her behalf. According to Black's Law Dictionary, this "means more than tacit permission, and involves request, instruction, or command." It includes a "consensual relation existing between two persons, by virtue of which one is subject to other's control." Our Client has not given any such authority to Mr. Benton, Mr. Rue, or the land seller and does not control their activities. Our Client did not instruct such parties to form the Organization or to support the Development. Messrs. Benton and Rue are smart real estate investors who understand that they have a better chance to sell land to a tax credit developer when there is neighborhood support for the developer's application. They are pursuing their own interests as land sellers. Moreover, Mr. Rue is an attorney who clearly has the background to understand the rules of the QAP and the laws of agency. Mr. Rue has confirmed in a letter, dated June 21, 2011, that neither he nor Mr. Benton is an agent of our Client.

We trust that this response provides adequate information to show that the allegation in the Challenge is without merit and the points that have been awarded to the Application should remain. However, if you need additional information, please feel free to contact me or our Client.

Thank you very much.

Sincerely,

Cynthia L. Bast

cc: Colby Denison

From: Gary Welch

**To:** liz.cline@tdhca.state.tx.us;

**Subject:** Fwd: #11169 Merritt Bryan Station Senior Village-Challenge

**Date:** Monday, June 20, 2011 5:20:17 PM

----- Forwarded message ------

From: **Gary Welch** < <a href="mailto:garywelchconstruction@gmail.com">garywelchconstruction@gmail.com</a>>

Date: Mon, Jun 20, 2011 at 5:14 PM

Subject: Fwd: #11169 Merritt Bryan Station Senior Village-Challenge

To: blake@rueinvestments.com

# Ms. Kline:

I believe that as a property owner in this area, Blake Rue qualifies to be a member of the Old Reliance Neighborhood Association. I believe he and Bitt Benton are simply exercising their right to conduct free enterprise transactions with Mr. Denison and are not acting as his agents. I am a construction contracting business owner and do repeated work for several businesses and individuals, yet I do not consider myself their agent in any other matters.

No proof has been presented to me that they are acting as Mr. Denison's agent. Only allegations in a newspaper article.

I believe their project should be awarded the points for neighborhood support. The three men mentionede above are honest, straightforward and thorough. They are the kind of people I want doing business in my area.

I hope this fulfills my challenge response. If not please call me at (979) 777-2456 or email.

Gary A. Welch

On Mon, Jun 20, 2011 at 1:09 PM, Liz Cline < <a href="mailto:liz.cline@tdhca.state.tx.us">liz.cline@tdhca.state.tx.us</a> wrote:

The attached challenge has been received by the Department

and is being forwarded to you for a response pursuant to §49.10(e) of the 2011 QAP. You have 7 business days to respond to the attached challenge and provide that response to the Department. At issue is a factual question as to whether your organization, at the time it provided its QCP letter, met the statutory requirements to be treated as a neighborhood organization. The applicant of the subject application has been copied on this email and may assist you in understanding the technical requirements presented but the response needs to be from you and to be based on facts established by you. If you contend that you did meet the requirements, the challenge will still need to be addressed. If you determine that you did not, in fact, meet the requirements, the scoring will be revised accordingly. there are any factual representations that were inaccurate or misleading this would be the time to correct them.

I will send two email with PDF files attached because the files are too large to send in one email. Please confirm receipt of this email. Please contact me with any questions.

Thank you

#### Liz Cline

Multifamily Finance Housing Specialist

Texas Department of Housing and Community Affairs

221 E. 11th Street | Austin, TX 78701

Office: 512.475.3227

Fax: <u>512.475.1895</u>



### **About TDHCA**

The Texas Department of Housing and Community Affairs is the state agency responsible for affordable housing, community services, energy assistance, colonia housing programs, and disaster recovery housing programs. It currently administers over \$3 billion through for-profit, nonprofit, and local government partnerships to deliver local housing and community-based opportunities and assistance to Texans in need. For more information please visit www.tdhca.state.tx.us.

June 21, 2011

Liz Cline
Multifamily Finance Housing Specialist
Texas Department of Housing and Community Affairs
221 E. 11th Street
Austin, TX 78701

RE: TDHCA #11169 – Merritt Bryan Station Senior Village Challenge to Quantifiable Community Participation Points

Dear Ms. Cline,

Mr. Gary Welch, Chair of the Old Reliance Neighborhood Association, forwarded to me the challenge to the Quantifiable Community Participation Points awarded to the Merritt Bryan Station Senior Village made by Mark Musemeche. I would like to provide you with additional information regarding Mr. Musemeche's claims.

Mr. Musemeche claims Mr. Britt Benton and I are agents of Mr. Colby Denison and therefore the certification provided in the Old Reliance Neighborhood Association's support letter certifying "the organization was not formed by the applicant or any employee or agent of the applicant" is not correct. Mr. Musemeche's claim is inaccurate and fails for a number of reasons.

Although I did not find a definition for "agent" on TDHCA's website, a common legal definition in Texas for an "agent" is:

a fiduciary relationship which results from the manifestation of consent by one party to another that the other shall act on his/her behalf and subject to his/her control, and consent.

Additionally, TDHCA's website defines "affiliate" as:

an individual, corporation, partnership, joint venture, limited liability company, trust, estate, association, cooperative or other organization or entity of any nature whatsoever that directly, or indirectly through one or more intermediaries, controls, is controlled by, or is under common control with any other person or principal. All entities that share a Principal are Affiliates.

Mr. Benton, myself and a third principal, Mr. David Middleton, own, control and manage 100% of DBB Old Reliance, LLC which owns approximately 25 acres on Old Reliance Road in Bryan, Texas. DBB Old Reliance has contracted with Denison Construction, Inc. to sell approximately 9 acres. There are no other agreements between the parties.

Neither Mr. Benton, Mr. Middleton, myself or DBB Old Reliance, LLC share a fiduciary relationship, business interest, or ownership interest of any kind with Mr. Denison and/or his business

# Page 2 of 2

interests. Mr. Denison further has no right, legal or otherwise, to assert control directly or indirectly over Mr. Benton, Mr. Middleton, myself or DBB Old Reliance, LLC. Nor do Mr. Benton, Mr. Middleton, myself or DBB Old Reliance, LLC have any obligation, duty, or agreement to act on Mr. Denison's behalf through an employment agreement, agency agreement or otherwise. Mr. Benton's, Mr. Middleton's, DBB Old Reliance, LLC's and my relationship with Mr. Denison is simply that of a land seller and a land buyer. Mr. Musemeche presents no facts that state otherwise.

Mr. Musmeche claims that by previously selling a property or multiple properties to the same buyer an "agency" relationship has been created between Mr. Benton, myself and Mr. Denison. Texas agency law is clear as are the definitions on TDCHA's website. Previously selling a property or multiple properties to the same buyer does not, in and of itself, create an "agency" or an "affiliate" relationship. Agency and affiliate relationships require elements such as a fiduciary relationship, control, or shared ownership of which none exist between Mr. Benton, Mr. Middleton, myself, DBB Old Reliance, LLC and Mr. Denison. As a result Mr. Musemeche's agency claim fails.

In section 6 of Mr. Musemeche's challenge, Mr. Musemeche questions whether Karen Melvin and Becky Simmons, who were in attendance at the February 25 meeting of the members, are members of the Old Reliance Neighborhood Association.

Ms. Simmons and Ms. Melvin are members of the Old Reliance Neighborhood Association and are listed on the Old Reliance Property owner list previously submitted to TDHCA. As evidenced in the minutes of the February 25 meeting and associated written proxy's previously submitted to TDHCA, Ms. Simmons, Ms. Melvin and other residential members of the Association voted to authorize the newly elected directors (Mr. Gary Welch, Mr. Robert Holtzweiss and Mr. Blake Rue) to write a letter of support for the application for tax credits TDHCA #11169 – Merritt Bryan Station Senior Village.

Because no "agency" or "affiliate" relationship exists between Mr. Benton, Mr. Middleton, myself, DBB Old Reliance, LLC and Mr. Denison the support of the residential property owners who reside inside the boundaries of the Association and are members of the Old Reliance Neighborhood Association should be heard and counted by maintaining the award of 24 points to TDHCA #11169 – Merritt Bryan Station for Quantifiable Community Participation.

I appreciate the opportunity to present this information. Should I be able to provide any additional information, please contact me at Blake@rueinvestments or 512-294-4017.

Sincerely.

Blake A. Rue

Director

Old Reliance Neighborhood Association

## LL&C PROPERTIES, INC.

June 14, 2011

Mrs. Robbye Meyer
Texas Department of Housing and Community Affairs
221 East 11th Street
Austin, Texas 78701-2410

Re: Application Challenge- The Overlook at Plum Creek # 11217

Dear Mrs. Meyer:

It appears that the above referenced application has claimed, and based upon the latest scoring logs has received, three points for a development located within an area covered by a Community Revitalization Plan. Included with the application was a letter from the City of Kyle verifying that the proposed development site was located within the area covered by the City of Kyle's community revitalization plan, known as the City of Kyle's Comprehensive Plan. The letter further states that "The plan encompasses the entirety of the City of Kyle and includes goals to revitalize downtown Kyle".

Had the applicant provided the entire City of Kyle Comprehensive Plan, it would have been evident that the proposed location for the Overlook at Plum Creek is NOT in the targeted Downtown area, but rather is located within the Ranch North District, a district that is in the new development corridor and the future growth area of the city and not in the older and established Town Center District where downtown is located. There is no indication or any discussion of "revitalization" whatsoever in the Ranch North District.

Comprehensive plans are very general in nature and cover a wide range of visionary planning and growth objectives including future land use and thoroughfare plans so that the timing of these growth objectives can be matched with a community's "vision of the future". For Kyle, the Comprehensive Plan was intended to provide "guidance for increasing ad valorem tax revenues to fund service provision, protecting sensitive cultural and natural features in key locations to create nodal destinations, and ensuring a high quality of form and design in new development." The plan projected a horizon of 30 years. Conversely, a Revitalization Plan is a plan that targets a very specific area for revitalization and redevelopment and typically has incentives to develop within such targeted area.

Mrs. Robbye Meyer June 14, 2011 Page 2

As confirmed by the letter from the City, the only area targeted within the entire city for any revitalization is the downtown core area and this area is specifically identified in the Comprehensive Plan as "The Downtown Revitalization Plan". It is far reaching and improper to then assert that the Overlook at Plum Creek somehow qualifies for Community Revitalization points simply because a very small area of a city is targeted for revitalization therefore any site located anywhere else in the city must also qualify for revitalization, regardless if the comprehensive plan in its entirety is called a "Revitalization Plan" for the convenience of an application scoring letter. Indeed, to "revitalize" is "to give new life or vigor to" (Mirriam-Webster). A simple review of the City's growth patterns annexations, land use and history would show that the location of the proposed Overlook is not in need of "new life" but actually continues to grow and prosper naturally as a result of its location in the growth path of Kyle.

We respectfully request that staff reconsider the awarded points for Community Revitalization for this application. We have included under separate cover the complete City of Kyle Comprehensive Plan for review but due to its large size, we have only attached to this letter the relevant sections and maps that pertain to this challenge.

Sincerely,

LL&C Properties, Inc.

Kenneth Lewis

President

## LL&CPROPERTIES, INC.

June 15, 2011

Mrs. Robbye Meyer Texas Department of Housing and Community Affairs 221 East 11<sup>th</sup> Street Austin, Texas 78701-2410

RE: Supplement to Application Challenge – The Overlook at Plum Creek, #11217

Dear Mrs. Meyer,

Please accept this letter as a supplement to the original Application Challenge submission sent to your office via Federal Express on June 14, 2011. We represent the housing tax credit applicant for Allegre Point, TDHCA No. 11123 in Urban Region 7.

Please note the following contact information should you require additional information in regards to the above-mentioned Application Challenge:

Kenneth Lewis 2211 Norfolk Suite 1030 Houston, Texas 77098 (713) 403-2000 office (713) 403-2009 fax kil@alumni.utexas.net

Sincerely,

LL&C Properties, Inc.

Kenneth Lewis

President



# CITY OF KYLE

100 W. Center • P.O. Box 40 • Kyle, Texas 78640 • (512) 262-1010 • FAX (512) 262-3800

February 8, 2011

Ms. Robbye Meyer
Director of Multifamily Programs
Texas Department of Housing and Community Affairs
221 East 11<sup>th</sup> Street
Austin, TX 78701-2410

RE: The Overlook at Plum Creek Housing Tax Credit Application Kyle, Texas 78640

Dear Ms. Meyer,

Please consider this letter verification that *The Overlook at Plum Creek* development site is located within the area covered by the City of Kyle's community revitalization plan, known as the City of Kyle Comprehensive Plan. The City of Kyle Comprehensive Plan is the plan that establishes the vision for Kyle's future and provides a guide for the city's future development, economic vitality, transportation and mobility, and community identity. The plan was approved by the Kyle City Council in July 2010. The plan encompasses the entirety of the City of Kyle and includes goals to revitalize downtown Kyle and to promote residential development that supports neighborhood identity and social interaction.

Attached are the approved Kyle Regular Council Meeting Minutes from the City Council Meeting on July 6th, 2010. This document confirms the City of Kyle Comprehensive Plan, Kyle's community revitalization plan, was adopted on this date.

Sincerely

Mayor, City of Kyle

# TABLE OF CONTENTS

# Introduction to the Comprehensive Plan

A	SSESSMENTS	
	Introduction to Assessments	00
	Regulatory Profile	00
	Population, Demographics, and Market Analysis	01
	Tax Gap Analysis	02
*	Development Trends	03
	Infrastructure Profile	03
	Circulation Analysis	049
	Natural Systems	
	Form Analysis	
	Workshop #1 Summary	
Vi	ISIONING	
	Visioning: A Framework for the Plan	105
	Workshop #2 Summary	
PL	AN ELEMENTS	
	Future Land Use Plan	121
	Open Space Plan.	165
	Public Facilities Plan	183
	Transportation Plan Update	193
	Urban Design Plan.	211
>	Downtown Revitalization Plan	239
*	Workshop #3 Summary	255
D.	ANI TARRESTATION	
FL	AN IMPLEMENTATION	
	Economic Development Strategy	
	Plan Implementation	271
	una di esta di esta de la compania	
AP	PPENDIX A	
	Summary of Plan Recommendations	277
AP	PENDIX B	
	Zoning Application Reference Table	289
	0 11	SCHOOL COCCURRED IN

# Introduction to the Comprehensive Plan

#### The Importance of Planning

A Comprehensive Plan provides a clear record of the community's goals and visions and supplies guidance for future municipal decisions. A Comprehensive Plan is firmly grounded in assessments of the existing natural, physical, social, and economic conditions of the community. Public input, comments, and support are gathered at each stage of the planning process, in order to educate the public, foster local leadership, and ensure that the Plan is representative of the will of the people. Individual plan elements reflect these inputs and are synchronized to create coordinated directives for desired development in the future. Finally, an implementation strategy is prepared to guide realization of the Comprehensive Plan and of the community's vision. A Comprehensive Plan prepared with these methods and components will be a record of publicly derived vision that directs decision-making and actions by elected officials and City staff in matters of all scales.

#### What the Plan does for Kyle

Kyle is experiencing rapid growth that applies a great deal of pressure on all systems within the City, including transportation systems, provision of utilities, and access to goods and services. Additionally, residents of Kyle express a desire for increasing the sense of community, connectivity, and civic institutions within the City. In order to ensure adequate provision of basic services and needs, while also fostering a high quality of life and preserving Kyle's unique community, it is necessary for the City to be proactive in planning for the future. This Comprehensive Plan for the City of Kyle provides guidance for increasing ad valorem tax revenues to fund service provision, protecting sensitive cultural and natural features representative of Kyle's history and character, directing growth in key locations to create nodal destinations, and ensuring a high quality of form and design in new development. The planning horizon of this Comprehensive Plan is 2040, when it is projected that approximately 90,000 residents will live in Kyle. The directives of this Plan will provide for these future residents within a framework that will make Kyle self-sufficient and prosperous.

#### The Structure of the Plan

The Kyle Comprehensive Plan is divided into four main sections: Assessments, Visioning, Plan Elements, and Plan

Implementation. Each of these sections is described in greater detail below.

Assessments. This section provides context for the Comprehensive Plan by describing existing conditions in Kyle and evaluating how these conditions will impact future growth and development in the City. Assessments contain the following components: Regulatory Profile; Population, Demographics, and Market Analysis; Tax Gap Analysis; Development Trends; Infrastructure Profile; Circulation Analysis; Natural Systems; Form Analysis; and Workshop #1 Summary.

Visioning. The Visioning process creates a Planning Framework, based on Assessment data and public input, which will guide the Plan elements. Visioning contains the following components: compilation of community goals from Workshop #1; matrix analysis of goals to determine the most strategic goals; design of the highly graphical planning framework; and Workshop #2 summary.

Plan Elements. The Plan Elements identified for the Kyle Comprehensive Plan direct and facilitate future development that is in keeping with the vision manifest in the Planning Framework. The Plan Elements are: Future Land Use Plan; Open Space Plan; Public Facilities Plan; Transportation Plan Update; Urban Design Plan; and Downtown Revitalization Plan. This section also contains a summary of Workshop #3.

Plan Implementation. This section makes recommendations and details strategies that will foster realization of the individual Plan Elements. Components included in this section are: Economic Development Strategy and Plan Implementation.

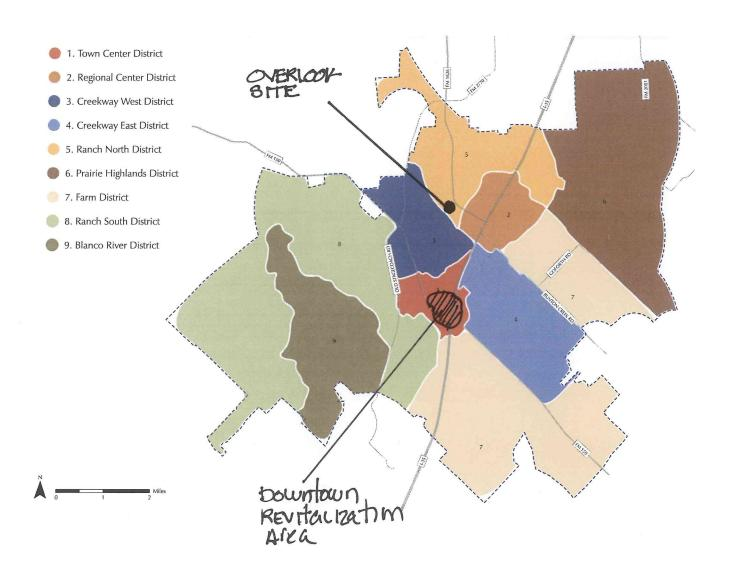
Additionally, Appendices are included that provide a quick reference to some of the main components of the Comprehensive Plan, including a compilation of all key recommendations from each Plan Element and a zoning application table that details which zoning categories are appropriate in each Land Use District.

#### FORM ANALYSIS

As the summation of the Assessments phase for the Kyle Comprehensive Plan, a Form Analysis is performed. Based on the history, current use, natural features, character, and feel of Kyle, the Form Analysis separates the City into nine distinct districts. Each district is described in the following pages as a way to explain the essence of Kyle and connect to the residents in each area. The nine Form Districts are as follows:

- Farm District: an agricultural and rural landscape that is being altered by residential development
- Creekway East District: flat land surrounding Plum Creek to the east of I-35
- Prairie Highlands District: rolling hills and lakes in the north-eastern portion of Kyle's ETJ

- Regional Center District: area of retail and healthcare services development at I-35 and FM 1626
- Ranch North District: rolling hills in the north of Kyle that is poised for development from the north
- Creekway West District: residential development nestled around Plum Creek to the west of I-35
- Ranch South District: tree-covered, rolling hills in the uplands surrounding the Blanco River in the south-west portion of Kyle's ETJ
- Town Center District: the historic downtown core of Kyle, located around the intersection of Center Street with I-35
- Blanco River District: alluvial bottomlands used for farming surrounding the Blanco River



# RANCH NORTH

The Ranch North District is located along both sides of FM 1626. It is primarily undeveloped land north of the Plum Creek subdivision and west of the Prairie Highlands District, excluding the area of the Regional Center District. This District is characterized by rolling hills, with groves of trees scattered throughout the landscape and shallow drainage ways running generally south-southeast. A large cement factory can be seen in the distance, in contrast to the rural feel of the surrounding undeveloped prairie.

#### **OBSERVATIONS**

FM 1626 is the only major arterial extending south from key growth areas in Buda and south Austin. Property owners in the Ranch North District recognize the likelihood of market-driven growth moving south out of Buda and Austin and have already attained entitlements for various commercial and retail developments (as evidenced by signs for such projects that line FM 1626 within Kyle). This growth is part of the expanding urban sphere of Austin and will endeavor to cling to the roadways and arterials that are part of that expansion. Therefore...create a land use plan that effectively integrates regional and local scale development.

As new development extends along FM 1626 and Kohler's Crossing, it will become important to establish a policy for land use transition, to avoid conflict between historic and future uses. Such transitions would encourage complementary, rather than conflicting adjacency conditions, thereby preserving land value and inviting desirable development. Therefore...the land use plan should define appropriate transitions between the various categories of use in the Ranch North District.

This District is poised to become a high value/high growth corridor between Kyle and Buda, at it provides connection to the Seton Hospital complex. The extension of FM 1626 has energized development in the area and in anticipation of retail activity moving along the corridor toward Buda, the City has already constructed streets with large rights of way, enhanced intersections, and large lane capacities. Therefore...the land use plan should avoid "under-development" and protect the taxpayer's infrastructure investment.





Signs along FM 1626 and Kohler's Crossing reveal the high level of mixed-use employment development planned for this area. This level of commercial development will stimulate residential growth and provide Kyle with greater residential options. This diversity of housing options is essential for Kyle and will help the City expand its residential base beyond the current dominance of price point and unit type. Key among these housing options should be various forms of higher density living, including town houses and high-end rental units. The

# RANCH NORTH

presence of higher density forms of housing will enhance the potential for mixed-use development and creation of sub-districts within Kyle that enrich the City's quality of life. Higher density projects in the vicinity of employment centers will also reduce vehicular trips. Trip reduction and closer proximity between home and work is important because of Kyle's constrained internal movement as a result of limited I-35 crossings and limited railroad crossings. Therefore...encourage higher density housing in proximity to employment.

FM 1626 as it is currently laid out has little relevance to the operations of Kyle. It is instead a link to the north and a major structural element of the Ranch North District, which could make the District more a part of Buda and South Austin than a part of Kyle. Commercial and retail projects already developed along FM 1626 are regional in their form and visual character (similar to what is seen in other regional corridors of Austin). FM 1626 also flows to the new medical center, making this area more connected to the regional roadways than to the local system. In order for development along regional roadways from the north to benefit Kyle and enhance the economic value of the City fabric, those regional roadways must engage the local road system in ways that energize the City. The economic power of FM 1626 should energize Kyle's historic downtown core, as well as the hospital and the Regional Center District within which it resides. If FM 1626 terminates at the hospital, it will be difficult for Kyle to realize significant economic development in other areas. Therefore...permit the influence of FM 1626 to extend to other cross-town movement routes to alleviate future traffic pressure.

Currently, the hierarchy of street types in Kyle is fairly limited. In areas of the Ranch North District where residential subdivisions are large, greater street differentiation is important. It aids not only with traffic management, but with way-finding and place-making. Therefore...a hierarchy of street types should be defined for Kyle to aid in traffic management, way-finding, and placemaking.

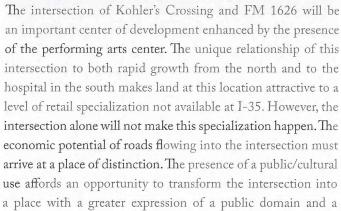
Future east-to-west movement will be constrained by the presence of the railroad, as a result of the limited number of rail crossings. Future crossings (in addition to the present crossings) will require agreement from the railroad or future commuter rail company. Failure to get a significant number of new crossings will necessitate road overpasses. Both of these options will inhibit and shape east-to-west movement and place greater traffic pressure on Kohler's Crossing and FM 1626 to I-35. All growth within this area will flow to these two streets, possibly creating traffic problems, unless other way to disperse trip volumes can be found. Therefore...address the effect of limited railroad crossings on east-to-west movement

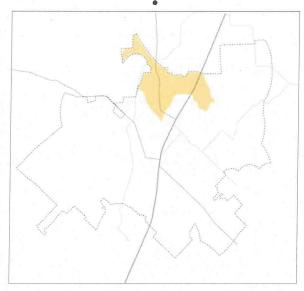
The Ranch North District will likely experience larger developments than other areas of Kyle and realize the potential for attracting a higher price point. Such likelihoods are a result of the District's relationship to Austin growth and the rich natural landscape within which this growth will occur. However, the landscape vistas that make this district unique are experienced from the roadways, such as FM 1626 and Kohler's Crossing. As that roadscape fills in with the conventional form of regional development, this presentation of natural fabric could be lost to the ubiquitous appearance of Austin's outward expansion. The demand for larger projects and a higher price point is an opportunity to create a distinctive built product within the Ranch North District.

The rolling topography and drifts of native trees create a pastoral landscape that is truly unique and should be preserved as development moves forward. The design of neighborhoods and projects should express these natural qualities, such as with streets that engage landscape vistas instead of being totally defined by lot or building development.

Also, future development should not forget the ranch landscape that is part of the history of Kyle. Preservation of the ranch landscape includes preservation of artifacts and landscape forms remaining from the earlier ranch use. The challenge to growth will be to preserve the rural aspects of Kyle within the roadscape and development design. Therefore...encourage growth that expresses qualities that are uniquely Kyle.







supporting street network that will expand the capacity of the intersection to accommodate development. The present isolation of the performing arts center (off the road in an expanse of parking) in a suburban setting hinders the ability of this facility to contribute to the emergence of specialization. All the corners of the FM 1626 and Kohler's Crossing intersection should be brought into a single vision that includes the performing arts center and levels of specialization (in retail and residential development) that are possible for this location. Therefore...encourage specialization at FM 1626 and Kohler's Crossing

## TOWN CENTER

The Town Center District comprises the historic downtown core of Kyle, the surrounding small residential blocks, early highway frontage along Old Highway 81 (south of Plum Creek), and the blocks fronting West Center Street (out to Old Stagecoach Road). The District extends to the north along North Burleson Road to its intersection with I-35. The Town Center District also includes the extension of Center Street east across I-35 to its intersection with FM 150.

#### **OBSERVATIONS**

Downtown Kyle is comprised primarily of one story buildings, with the key exception of the new City Hall, and building plates are relatively small by the present day norms of retail construction. As a result, revitalization of downtown Kyle that includes preservation of its current physical fabric will require a high degree of retail specialization (e.g. the Texas Pie Company). A largely one story/small plate downtown fabric makes the economic future of downtown dependent on limited land use diversity. This means that any strategy for revitalization must be careful to put in place those physical features/ qualities that retail specialization will find attractive. Therefore...support retail specialization within the downtown core

Among these attractors would be the potential location of a commuter rail station within the Kyle downtown core. Such an asset will be most influential in this location because the forms of historic development are more supportive of an appropriate development response. Other areas of Kyle have not prepared for the station with commercial/mixed use aggregation, but instead have allowed low FAR's and auto-dominated commercial forms to proliferate. As a result, pedestrian use of the station in these areas would be difficult, as the economic benefit of a station is derived from the people that flow to and from the facility through retail/commercial spaces. Therefore... consider locating a ASA rail station in Downtown Kyle.

A mixture of land uses is present within the District, including commercial, institutional, civic, residential, and, to some extent, agricultural. These diverse uses are not present in distinctive clusters, but instead are intermingled.

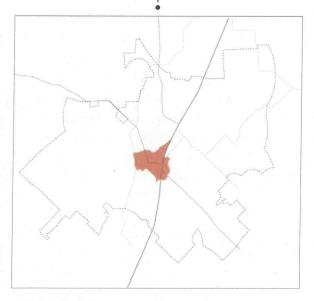




This mixing is visually reinforced by the presence of commercial uses that are established in converted residential buildings. In this way, the distinction between residential and commercial uses is blurred, both by adjacent locations and by similar form. Some vacant lots are present in this District, and evidence of a gradual and continual pattern of development is found in the wide range of building dates, from the late 1800s to the present. Therefore...as development and redevelopment occur within the Town Center District, attention should be paid to preserving the unique mixture of land uses.



The Town Center District's connection to I-35 is hampered by the rail line that runs parallel to I-35 to the west. The rail line inhibits an economically beneficial relationship between downtown and the I-35 corridor. Attempts have been made to expand the Town Center District to the east of I-35 by extending Center Street across the Interstate. However, current land uses and transportation patterns on the eastern end of Center Street are quite different from the character of West Center Street. Therefore...build communication between West Center Street and the portion of Center Street on either side



of I-35 through common thematic elements to increase the economic potential along I-35 and attract visitors to downtown Kyle.

The core of the Town Center District is defined by a generally uniform street grid with Center Street as the main east-west corridor. Moving east along Center Street from Old Stagecoach Road, there are elements of an approach sequence, cues that signal arrival and reinforce the primacy of Kyle's downtown as the center of the City. However, this sense of approach and arrival is not found on the other key roadways leading to the Town Center District, especially North Burleson Street and Old Highway 81. Therefore... elements to signal arrival in Kyle, such as banners, sidewalks, distinctive paving, lighting, signage, and land uses that engage with the street, should be promoted along North Burleson Street and Old Highway 81.

There are two intersections along Center Street in the Town Center District that compete with each other for significance. One is at the intersection of Old Highway 81 and Center Street, which is the historical center of commercial activity in Kyle due to the adjacent railroad track and former station stop around which Kyle grew. The second is the intersection of Main Street and Center Street, which

# TOWN CENTER

has recently been given prominence by the location of the new City Hall and Visitor Center. However, Main Street makes no meaningful connections to either the north or south, weakening this location as a point of confluence. Additionally, neither of these intersections are adjacent to Kyle's City Square Park, diminishing the Park's ability to act as a point of significance for the City. Therefore...establish points of significance within the Town Center District that do not compete with each other and that communicate with traffic patterns, land uses, and historical features in a meaningful way.

Due to the mixture of land uses throughout the Town Center District, definition of the District is communicated through the street pattern, rather than by clusters of uses. The street pattern in the District is an approximately 200 foot by 200 foot block grid, which is quite urban in size and form. However, the road sections are quite rural in form, with open ditches for drainage and either flat concrete curbs or no curbs. This minimal demarcation at the roadway edges results in the road plane flowing seamlessly into the yard plane of the properties along the roadways. In this rural pattern, yard landscaping plays a large role in defining the street space. As the existing landscaping in the Town Center District is highly diversified and unresponsive to the roadway corridor, the streetscape has a disjointed character that is defined by the adjoining uses. The tension between the urban block pattern and the rural street edges and landscaping is reinforced by the irregularity of the built structures within the uniform blocks. Incremental growth that has occurred on a lot-by-lot basis rather than on a project basis has created a visual tension from the disparate building styles and lot placement imposed on the uniform grid. Overall, this situation reinforces the porosity of downtown Kyle, where the thin demarcation between what is urban and what is rural is an essential aspect of the form of the Town Center District. Therefore...definition of the Town Center District must respect this historical blurring between urban and rural forms to retain the unique character of Kyle.

Visibility within the ground plane of the Town Center District is unencumbered by opaque fences or other disruptions, creating a sense of open space and lower density within the development of the District. This open ground plane is a distinctive spatial condition that contributes to the unique character of Kyle. The sense of an open ground plane is contributed to by the significant amount of vacant land that is currently present in the Town Center District and that appears to have been a prevailing condition throughout much of Kyle's history. Growth pressures may soon cause infill development that, as it fills these vacant spaces, could urbanize the more rural character of the District. Therefore...infill and redevelopment within the Town Center District must be designed to preserve the current and historical appearance, form, and ground plane emblematic of Kyle.

Lack of a strong defining street wall within the heart of downtown blurs the distinction of residential and commercial, making downtown Main Street a distinctive combination of commercial and residential buildings. The clear mixture of residential and commercial structures prevents the downtown from attaining a clear definition. Definition of the downtown Kyle area is communicated through the street pattern rather than the structures. This pattern is a distinctly urban block grid that stands in stark contrast to the rest of Kyle, which is spread out over rural roadways and curvilinear subdivision streets. This grid is an important attribute of the Town Center District, which must be preserved and used to define a public domain that could be extremely appropriate for pedestrian use.

The urban-ness of the grid is challenged by the voids within the built form it hosts. The amount of vacant land that-populates the fabric of Kyle's Town Center District has been a prevailing condition throughout Kyle's history and therefore is a spatial aspect of its image and identity. Town Center growth that fills the voids of this fabric would begin to alter the historically rural appearance. However, growth pressures and increasing value will logically precipitate fabric infill, and care should be taken that this type of infill development is performed with sensitivity. Also, within the downtown block grid is a mixture

of land uses that do not reside in distinctive clusters. Therefore...preserve the distinct spatial character of downtown Kyle.

One of the key spatial challenges of the downtown core is the lack of spatial focus. The City Square and the potential railroad station are not at the center of downtown activity. As a result, more common comprehensions of a downtown and how it is structured are not (and will not) be affirmed. This is especially true as downtown reaches across I-35 and north toward the Regional Center. This potential direction of growth means that the present downtown may actually be on the edge of a more commercial core. However, the train station would end up more centrally located. Historically, downtown Kyle grew from the railroad and the City Square never attained the form-giving influence normally associated with such spaces. For this reason, part of the Square frontage is residential.

Movement of the commercial core of downtown also addresses problems associated with downtown's relationship to I-35. The economic potential of this association has been largely nullified by the rail barrier that inhibits any economically meaningful connection to the I-35 corridor. The result has been an isolation of downtown from the new commercial areas emerging within the I-35 corridor. However, while there are economic benefits associated with shifting the commercial center toward the rail and freeway, a challenge for the historic downtown fabric is imposed. The key to overcoming this challenge is the design and significance of West Center Street and its place in the overall thoroughfare plan of the City. If downtown establishes and maintains a significance in the movement patterns of the City then the historic areas of the existing downtown core will not fall into further isolation. Therefore...keep the historic downtown central to Kyle.

The City Square Park and former City Hall site has an unusual relationship to downtown, as it is surrounded

by both residential and commercial structures. This mixture of adjacent uses and the informal form of the space itself are more evocative of a park rather than a traditional town square. However, it is an important public space and point of significance for the Town Center District that should be utilized for events and activities that celebrate Kyle. Therefore... future plans for the City Square Park should seek to activate the space without altering its historic form and relationship to the City's fabric.

The majority of the buildings within the core of the Town Center District are only one story tall and lot sizes are small and somewhat irregular. These conditions may pose limitations to future economic development in the District. Therefore... creative land aggregation and redevelopment should be pursued to maximize economic development potential without drastically altering the historic fabric and form of the Town Center District.





# DOWNTOWN REVITALIZATION PLAN

Downtown Kyle is the oldest part of the City, with historic built fabric and local character, and also one of the keys to the future vision of Kyle established by its citizens in the comprehensive planning process. Downtown's street grid, the historic commercial buildings, and residences set it apart from the rest of today's growing City, which is predominantly residential in character with areas of commercial concentration. While the heritage character of Downtown is unique today, the district must address existing challenges in order to ensure that new public and private development reinforce and strengthen the character, even as the district is reborn to serve as a thriving commercial and civic center of the City of Kyle.

The intent of the Downtown Revitalization Plan is to identify and document critical issues facing Downtown today, present strategies and initiatives that will address those issues, and to assemble a toolkit approaches. implementation Downtown Kyle presents a remarkable opportunity to establish a district of civic identity that citizens of Kyle and visitors will reference to define the City and its culture.

#### HISTORY

Kyle was founded in 1880 on 200 acres of land donated to the International-Great Northern Railroad by local landowners Fergus Kyle and David Moore. The local economy was dominated by agriculture, and the new railroad opened up new markets for goods produced in and around Kyle. The original town plat contained eighteen blocks, which were auctioned off under the Kyle Auction Oak, which still stands on Sledge Street. Commercial and residential lots were sold, and the first business opened soon after on the public square.

While new commercial development was made possible by the arrival of the railroad, the economic engine of Kyle remained agriculturally-oriented. As an agricultural community, Kyle's downtown served the needs of the City's population and the infrastructural demands of the goods and services exchanged there. Given this level of economic exchange, Downtown developed to serve Kyle's population of several hundred to a few thousand people and to direct their goods to market via rail connections to regional cities. Rural residential housing types dominated, with a few local businesses present. This Downtown character continues to the present time, with some additions to the built fabric placed on the same street grid and infrastructural base that has been in place since Kyle was founded.

The advent of the automobile influenced a new spatial reality for urban development, with new road widths, turning radii, demands for parking spaces, and traffic control measures necessary to direct the flow of automobiles. With the new built environment also came new patterns of accompanying economic development, with new commercial forms oriented to sites along high-volume roadways. Interstate 35 was completed in Central Texas in the 1960s, which brought higher speed travel and new volumes of automobile traffic to the alignment formerly occupied by the old U.S. 81 corridor that passed directly adjacent to Downtown Kyle. New commercial development in Downtown did not accompany the arrival of I-35 to a significant degree, due to the small population of Kyle and the lack of developable land to be easily and cheaply assembled for commercial development scaled to the demands of the age of the automobile. The historic residential fabric and limited commercial uses of Downtown Kyle therefore remained essentially unchanged.

Despite limited new development, Downtown Kyle continues to play an important role in the civic and cultural functions of the City. Kyle's City Hall, constructed within the downtown area, is evidence of this sustained meaning. However, the core area's unique spatial conditions, coupled with the dominance of a single traffic spine, hinder economic development efforts aimed at attracting conventional development investment. Downtown's special and historic qualities and the desire to preserve them make it increasingly difficult for the downtown area to compete with areas offering greater visibility, access, and traffic movement convenience. Therefore, downtown Kyle must attract a more specialized form of investment by encouraging a more specialized form of retail. However, even this investment requires resolution of certain hindrances to development. These include the barrier presented by the rail line, congestion along Center Street, and awkward parcel configuration in land adjacent to Interstate 35. Recommendations for revitalization of downtown Kyle must set out a series of physical initiatives, programmatic endeavors, and implementation strategies that preserve the best of what history has provided and remove key impediments that restrain downtown's ability to attract investment.

The built fabric of the town as drawn in the original plat largely remains, and even today the Auction Oak, public square, and historic residential and commercial buildings are present in Downtown Kyle. The qualitative feel of the City is of a rural residential township, where single family houses are the dominant land use, along with a small commercial strip.

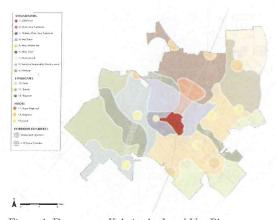


Figure 1. Downtown Kyle in the Land Use Plan.

#### FUTURE ROLE

The vision for downtown Kyle is rooted in the Goals that grew out of the community's input and participation in three Comprehensive Plan Workshops. Downtown is a living reference to the past, a district central to Kyle's present, and a keystone district for the future growth and development of the City. This essential centrality is evidenced in the breadth of Goals that address issues related to downtown Kyle. Many of the Goals also relate to the entire City and the role to be played by Downtown Kyle in the future of Kyle.

The Planning Framework calls for articulation of the Downtown as an anchor to the commercial and community core of Kyle, while reinforcing its historic significance. The convergence of the transportation network within Downtown adds an additional element of complexity to this area.

Interstate 35 delivers value to Downtown in the form of automobile traffic and the consumer demand and spending power associated with that flow. The Framework references the need for a roadway system to connect these regional flows with local traffic, distributing the value throughout Kyle and not limiting the potential for economic value capture to the interstate frontage. A loop road system is present, connecting Downtown Kyle with other regional and local nodes in the City. Pedestrian movement, which is vital to a thriving Downtown, is enhanced via a network of pedestrian routes that converge in Downtown Kyle.



Downtown Kyle in the Planning Framework graphic.

- Goal 3. Connect Downtown Kyle to surrounding neighborhoods.
- Goal 8. Create integrated and inter-connected mixed use districts.
- Goal 20. Encourage regional centers that include public facilities.
- Goal 23. Encourage trail system connections to the Downtown and other commercial centers.
- Goal 45. Improve accessibility for residents to local goods and services.
- Goal 46. Establish commercial centers that provide transition between commercial and residential use.
- Goal 58. Preserve the uses and character of Downtown Kyle.
- Goal 72. Provide linkages between Downtown and new commercial centers.
- Goal 74. Reduce current traffic congestion and promote a street identity that remembers the rural heritage of Kyle.
- Goal 76. Reduce congestion in the Downtown area by providing alternate routes and improving linkages to other commercial areas.
- Goal 83. Utilize sidewalks to connect residential areas to commercial areas and other destinations.

Figure 2. Strategic Community Goals related to downtown revitalization.

#### **EXISTING CONDITIONS**

Downtown Kyle is a representation of the historic fabric of the original settlement of the City, including single-family residential fabric and a small strip of commercial uses. This positions Downtown as a point of interest in Kyle, but does not promote Downtown's emergence as a destination. Downtown should not seek to compete with the regional node that includes Seton Hospital but should seek to define itself as an integrated community with destination significance.

Other challenges imposed by the existing urban form relate to its isolation from other districts of the City and surrounding regional centers. Downtown lacks a convenient connection to I-35, which impedes the ability to benefit from proximity to the interstate. It also heightens traffic congestion along Center Street and cuts Downtown off from many other areas of Kyle. In addition to isolation, Downtown offers few true amenities for patrons and lacks critical commercial mass to successfully serve as a commercial destination. The number of vacant lots, the lack of visual continuity, the lack of clear

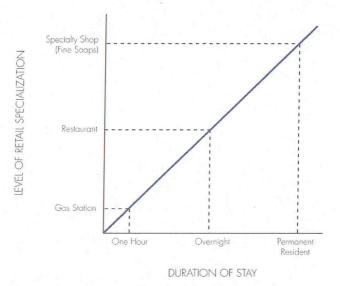


Figure 3. Duration of stay influences the level of retail specialization.

edges, and the dissipation of commercial land uses around the railroad track all detract from its destination potential. Without place-making characteristics such as edges, portals, landmarks, nodes, and paths to stitch the interesting pieces of Downtown Kyle together into a destination and specialized commercial center, the district has little opportunity to fulfill the need for a unique place in Kyle.

Another area of concern relates to the voids in the urban fabric and divisions inserted by the railroad line and I-35. Each of these transportation corridors divides the Downtown, creates irregular land parcels, and exacerbates the lack of cohesion and traffic problems in the district. The lack of a coherent street hierarchy and a street grid uninterrupted by transportation corridors of a larger size, along with their associated irregular parcels, makes land assembly for development difficult and creates a challenge to economic value capture and commercial viability in Downtown Kyle. Therefore, a unique form must be defined for downtown, requiring a more specialized type of commercial/retail investment.

Only specialized forms of development will find a place in Downtown, and the future success of Downtown Kyle will be found in higher degrees of specialization. Figures 3 and 4 illustrate the relationship of specialized uses and determined duration of stay. Figure 4, in particular, shows how components of the Downtown Plan relate directly to duration of stay.

#### **Downtown Plan Components**

Duration of Stay	Connections	Plaza	Thematic Streets	Use Clustered Sub Districts	Events, Festivals	Local Scale Retail
four hours overnight						
housing						

Figure 4. Elements of downtown revitalization that impact duration of stay.

In order to create a Downtown that is a cohesive point of interest functioning as a commercial and civic node, the following issues must be addressed:

- Locational disadvantage causing lack of significance and character within the City
- Cognitive isolation from other districts in the City
- Low levels of service
- Lack of nodal intersection
- Lack of destination due to voids in urban fabric









#### **APPROACH**

In order to address the various challenges facing Downtown Kyle, it is necessary to formulate a body of strategic objectives which in turn will serve to further organize and direct the Downtown Revitalization Plan towards assembly of a toolbox of implementation approaches to ensure success. While numerous impediments to commercial development and economic value capture currently confront Kyle, the character of the impediments is largely similar and interrelated. Correspondingly, a family of related strategic objectives will address the impediments and establish Downtown Kyle as a specialized commercial node with significant civic presence and cultural identity for the City.

Improving Downtown's locational advantage and significance as a commercial and civic destination is a primary objective, and can be addressed by connecting Downtown streets to each other and a larger grid of transportation corridors such as I-35 and its access ramps. Redefining and extending the existing Downtown street grid to the edge of I-35 and across to the eastern side of the interstate would provide additional connectivity, as well as additional reliever routes to mitigate traffic congestion. This approach would also activate and enliven what are now second-tier streets in relation to Center Street, which would help the district and its commercial viability as a whole. A connection from Center Street that

bridges I-35 and flows into a regional road network on the east side of I-35 allows for greater potential value capture.

The void in Kyle's urban fabric caused by the railroad line and I-35 can be bridged through the creation of a rail plaza, in which the existing Center Street crossing is reconfigured to create a large public space, streetscape, and pedestrian trail within one unified ground plane. This is represented by the green area in Figure 6. The rail plaza addresses the void and allows for the spatial relationship between City Hall and the traffic flows of Center Street and the rail line to co-exist within a new organizing feature that is accessible to pedestrians as well. The plaza would be an identifiable and iconic place that supports the goals of the Comprehensive Plan process and knits together Downtown's disparate urban forms and uses. Such a crossroads creates a destination for people and commerce and resolves conflicts between Downtown and the railroad by making the present under-utilized space a meaningful centerpiece for future development.

Additional public spaces in Kyle, both existing and newly proposed, must be incorporated into the central identity of Kyle as well. Public open spaces at the center and termini of the Downtown spine of Center Street would work in conjunction with an improved streetscape experience and

Issue	Resolution	Outcome		
Lack of destination due to voids in urban fabric	Create identifiable plaza at major intersection: place along rail corridor and Center Street maintain unified ground plane	Creates spatial relationship between existing buildings, streets and rail line Becomes destination for future development Knits together urban forms and uses		
Locational disadvantage causing lack of significance and character within the City	Create public spaces and provide enhanced streetscapes: place along major spine (Center Street) as center and termini use special monumentation, signage, paving and landscaping	Creates unique sense of place one can identify		
Lack of nodal Intersection	Connect downtown street grid across interstate: allow secondary streets in relation to Center Street to connect to east side of I-35	Allows for greater potential value capture in the Downtown district as a whole Creates energy and critical mass		
Low levels of service	Connect downtown street grid to larger grid of transportation : join grid to service roads extend grid to east side of I-35	Creates easier access in and out of Downtown Aleviates traffic congestion Connects to regional districts		
Cognitive isolation from other districts in the City	Connect downtown development and civic presence: create pedestrian connections create public spaces	Knits together urban forms and uses of the Downtown district to regional districts		

Figure 5. Top Five Issues, Resolutions and Outcomes, Downtown Kyle.

defined district identity to knit the whole of Downtown together. As Downtown is currently contained by residential fabric on its western edge, in order to grow it must expand to the east. A new public space to the east of I-35, along with an improved historic City Square, would form termini to the central spine of Downtown. Each of these two could be marked by entry monumentation. The five major issues, resolutions and outcomes are described in Figure 5.

The identity of Downtown and its character must also relate to the rest of the City of Kyle and surrounding context. Along with the new rail plaza and open spaces, a pedestrian trail that connects to a wider network would move through Downtown along the rail right-of-way. Even as Downtown connects to the City through improved vehicular and pedestrian corridors, the district must maintain its distinct identity and level of commercial specialization. Downtown must function in relation to the regional node at Seton Hospital so that these two endpoints define a district in between oriented to complementary economic value capture from I-35. Figure 6 breaks down the intended organizing structure using existing corridors in Downtown Kyle while Figure 7 shows the suggested sub-districts as they relate to the proposed organizing structure. Economic energy is predicted to increase and plateau in the core of downtown where civic and commercial sub-districts merge along the primary connection. As the secondary connections expand to other sub-districts, the economic energy subsides as the commercial sub-districts fade into the residential subdistricts.

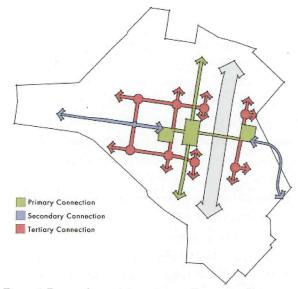


Figure 6. Proposed organizing structure, Downtown Kyle.

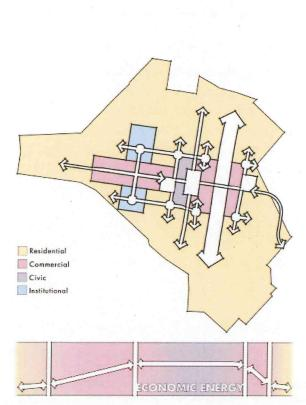


Figure 7. Proposed sub-districts and level of economic energy, Downtown Kyle.



Figure 9. Enhanced Downtown streetscape, Primary Section.

Located in the core of Downtown, this enhanced streetscape unifies historic and future downtown. There is expected heavy pedestrian and vehicular use due to its proximity to the interstate. Enhancements include large sidewalks to encourage pedestrian movement and cafe seating, pedestrian scale lighting and signage, and charming use of landscape plants.



Figure 10. Enhanced Downtown streetscape, Secondary Section.

This enhanced Downtown streetscape serves as the spine linking the primary connections to districts beyond the Downtown district. With commercial and civic uses lining these corridors, there is expected heavy pedestrian and vehicular use. Enhancements include large sidewalks with buffering vegetation to separate pedestrian use from vehicular use, large scale lighting, and pedestrian scale signage.



Figure 11. Enhanced Downtown streetscape, Tertiary Section.

This enhanced Downtown streetscape occurs throughout the downtown grid to connect urban uses and create opportunity for economic development. There is expected medium pedestrian and vehicular use. Enhancements include neighborhood sidewalks, street trees, and pedestrian scale lighting.

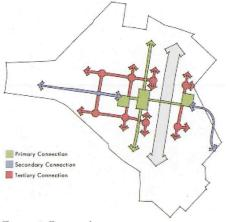


Figure 8. Proposed organizing structure and section reference.

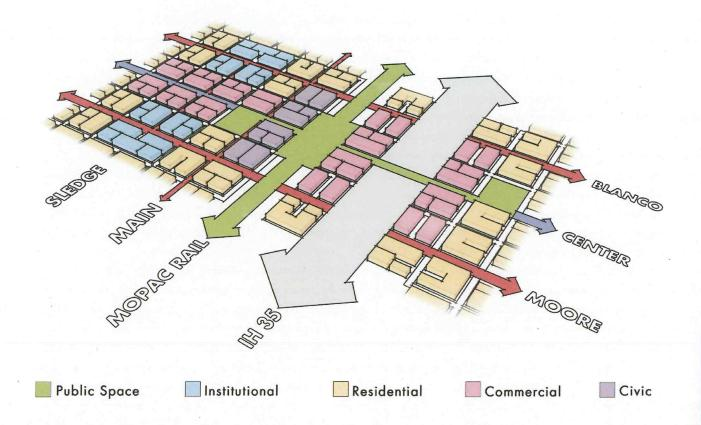


Figure 12. Proposed structure and sub-districts composite.

Figure 12 demonstrates how the enhanced Downtown streetscapes influence the use that abuts it. The primary connection shown in green joins the east and west sides of downtown and reaches to regional districts through a suggest greenway along side the Mopac Rail Line. The tertiary connections extend over I-35 to employ the existing street grid further unifying Downtown urban uses. Infill allows for the correction of void and encourages economic development and growth thus creating an identifiable downtown node within the City of Kyle.

### PUBLIC PLAZA

The void in Kyle's Downtown fabric caused by the railroad line and I-35 can be bridged through the creation of a rail plaza, in which the existing Center Street crossing is reconfigured to create a large public space, streetscape, and pedestrian trail within one unified ground plane. The plaza would be an identifiable and iconic place that supports the goals of the Comprehensive Plan process and knits together Downtown's disparate urban forms and uses. The rail plaza addresses the void and allows for the spatial relationship between City Hall and the traffic flows of Center Street and the rail line to co-exist within a new organizing feature that is accessible to pedestrians as well.



Figure 13. Proposed Rail Plaza, Downtown Kyle.

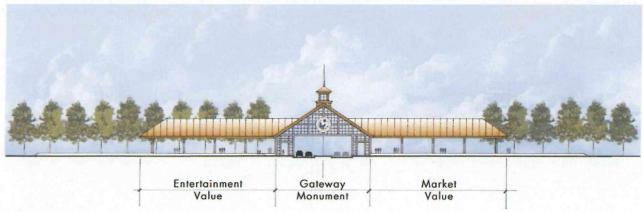


Figure 14. Proposed elevation, Rail Plaza.

#### **DISTRICTS**

By creating District Designations within Downtown Kyle, a policy framework can be established that is compatible within the City's larger municipal planning efforts. Policy parameters, appropriate development activity, and funding mechanisms are important considerations in district designations. In this report, eight special districts will be considered, with an included description of their opportunities and constraints. A comparative table of district application in Kyle and a recommendation regarding the most suitable district designations will be included in this section. The districts summarized here include:

- Targeted Planning Zones (Sub-area Plans)
- Design Overlay District
- · Historic Districts
- · Municipal Management District
- Tax Increment Finance District
- Capital Improvement District
- Public Improvement District
- Business Improvement District
- Planned Development District

#### TARGETED PLANNING ZONES

Targeted Planning Zones are designated when a particular area requires a greater level of detail than can be obtained through a City's Comprehensive Plan or when unique actions are necessary in the area. A Sub-area Plan would remain consistent with the City's Comprehensive Plan and would include tools and mechanisms tailored directly to the targeted area. By designating the area a Targeted Planning Zone, an additional level of public participation, review, and input can be incorporated into the design of the area. After the Targeted Planning Zone is defined, the plan is adopted, implemented, and overseen by the Planning Commission and the City Council. A Targeted Planning Zone could be eligible for Community Development Block Grant funds for activities related to the removal of blight and the provision of low-income housing in the zone.

Description of Functions

- Design review procedures
- · Zoning regulations
- · Streetscape element standards
- · Character and design guidelines
- Development strategies
- · Creation of incentives
- Public review and input

#### SUB-DISTRICTS

The creation of Sub-Districts within Downtown Kyle allows for the formulation of a more detailed level of proposed policy and design initiatives that respond to and build upon the existing fabric of Downtown. Areas of commercial, civic, and institutional concentration are present, with residential uses continuing to account for the a significant portion of the Downtown area.

- Residential Sub-District
- Commercial Sub-District
- Civic Sub-District
- Institutional Sub-District

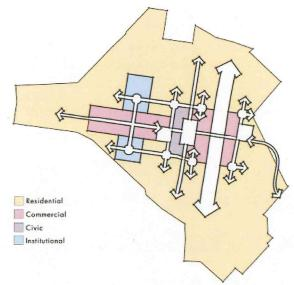


Figure 16. Proposed sub-districts, Downtown Kyle.

#### **DESIGN OVERLAY DISTRICT**

Design Overlay Districts do not change existing, underlying zoning categories, but rather provide requirements and incentives to preserve a defined district form or character and to encourage development of a certain quality. They provide guidance for private entities (developers, designers, and investors) as they embark upon projects in the designated district. It also provides standards for the visual form and appearance to which property owners and occupants must comply, in order to preserve the visual form and overall appearance within the District. Overlay Districts can also be established so as to provide effective land use planning and facilitate traffic flow. Guidelines typically articulated in a Design Overlay District would address such components as:

Typical Elements Defined and Regulated through Design Overlay Districts:

- Landscaping
- Architecture
- Lighting
- Signage
- · Parking lots
- Transportation elements (intersections, trails, transit stops)

#### CAPITAL IMPROVEMENT DISTRICT

The creation of a Capital Improvement District allows cities and counties to provide new public facilities and expand existing facilities in order to accommodate existing and anticipated growth. Funding for these Districts typically stems from capital improvement revenue funds, state and federal sources, grants, development exactions and impact fees, dedications of land, taxes, assessments, and charges. Physical, environmental, and topographical constraints must be considered when designating areas for the expansion of public facilities.

A Capital Improvement District's functions are as follows:

- Prioritize the new public facilities
- Estimate the cost of improvements or repairs
- Analyze the fiscal capacity of the city or county to finance and construct improvements
- Establish financial policies to provide for the funding of improvements
- Schedule the funding, prioritization, and construction of improvements to ensure that public facilities are provided when required based on needs identified in the Comprehensive Plan.

#### POSSIBLE DISTRICT DESIGNATIONS FOR DOWNTOWN KYLE

<b>FUNCTION</b>	Due Process	Regulatory Control	Shared Governance	Targeted Public Funding	General Public Funding	Premium Funding
	Provide public deliberation for the purpose of preventing capricious actions on part of council, while permitting specific actions within a targeted area		Establish governmental subdivisions for the purpose of executing specific tasks normally assigned to general governance	Redirect public revenues within a particular zone to a target area/set of targeted projects	to targeted	Create revenue streams in addition to normal public sources
DISTRICTS	Land Use areas (entertainment, school, hospital, etc.)	Design Overlay Districts	Municipal Management Districts	Company of the Compan		Public Improvement District
		Planned Development Districts	Legislated Districts			Business Improvement District
		Historic Districts				
	and the same of th	Code Enforcement Districts				

Figure 17. Possible District Designations, Kyle, Texas

Recommended for Downtown Kyle

#### HISTORIC DISTRICTS

The creation of Historic Districts is a way to target the preservation of historic buildings, streets, features, and the fabric of an area. The National Parks Service maintains the National Register of Historic Places, which recognizes districts, sites, buildings, structures, and objects that are significant to American history, architecture, archeology, engineering, and culture. The process of obtaining National Register designation can be lengthy and requires extensive documentation of a site's merits.

The Texas Historical Commission administers the Certified Local Government (CLG) program, which provides support to cities in creating Historic Districts. In order to qualify as a CLG, a city must:

- 1. Enforce state or local legislation that protects historic properties
- 2. Establish a qualified review commission composed of professional and lay members
- 3. Maintain a system for surveying and inventorying historic properties
- 4. Provide for public participation in the historic preservation process, including recommending properties to the National Register of Historic Places.

Once certified, a CLG becomes eligible for grant funds to support:

- Training for local preservation commissions
- · Completing or updating surveys of historic resources
- Producing historical walking or driving tour brochures, videos or other educational materials
- · Preparing preservation plans
- Preparing National Register of Historic Places nominations

#### MUNICIPAL MANAGEMENT DISTRICT

Municipal Management Districts, also referred to as Downtown Management Districts, can be created within an existing commercial area to finance facilities, infrastructure, and services beyond those already provided by individual property owners, or by the municipality. Municipal Management Districts are created to supplement, not supplant, the municipal services in the designated district. A Municipal Management District actually functions under dual provisions of rights, powers, privileges, authority, and functions. It functions as both a conservation and reclamation district, and as a road and road utility district.

Projects and services approved for Municipal Management Districts:

- Landscaping
- Streets/Sidewalks/Signage
- Marinas
- · drainage improvements
- pedestrian malls
- solid waste/water/sewer/power facilities
- parks and plazas
- · lakes, rivers, ponds, bayous
- · recreation/scenic areas
- · historic areas
- · fountains/art
- · off-street parking
- · bus terminals, heliports, and mass transit systems
- demolition costs associated with designated improvements
- property acquisition in connection with an improvement project
- supplemental services for improvement projects (advertising, economic development, health and sanitation, security, etc.)
- · administrative expenses incurred in district management

Funding options provided through Municipal Management Districts include:

- Self-imposed property taxes
- · Special assessments
- Impact Fees
- Other charges to property owners

### TAX INCREMENT FINANCE DISTRICT (TIF)

Tax Increment Finance Districts are useful primarily in the funding of structural and infrastructural improvements within a designated Reinvestment Zone.

#### Approved Appropriations of Funds

The governing body/board of directors may regulate/ restrict the use of land by imposing conditions, restrictions, or covenants that run with the land. In a Tax Increment Financing District, the "increment" of increased tax value created by new development (increase over present value) is directed toward approved projects documented in a TIF Plan. These funds are administered by a TIF Board. TIF Districts are set up by City Ordinance and typically last 10 to 20 years.

The governing body/board of directors may use funds for project costs that benefit the reinvestment zone, including those relating to:

- railroad or transit facilities
- affordable housing
- the remediation of conditions that contaminate public or private land or buildings
- the preservation of the facade of a private or public building
- the demolition of public or private buildings
- providing affordable housing or areas of public assembly in or out of the zone
- paying a neighborhood enterprise association for providing services or carrying out authorized projects in the zone
- activities that benefit the zone and stimulate business and commercial activity in the zone

## PUBLIC IMPROVEMENT DISTRICT (PID)

Public Improvement Districts offer cities and counties a means for improving their infrastructure to promote economic growth in a designated area, by levying and collecting special assessments on properties within the city or its ETJ. Public improvements typically funded through use of a PID include improvements in areas such as infrastructure, civic space, and business-related services.

Authorized Improvement Projects

- landscaping
- erection of fountains, distinctive lighting, and signs
- acquiring, constructing, improving, widening, narrowing, closing, or rerouting of sidewalks or of streets, any other roadways, or their rights-of-way
- construction or improvement of pedestrian malls
- acquisition and installation of pieces of art
- acquisition, construction, or improvement of libraries
- acquisition, construction, or improvement of off-street parking facilities
- acquisition, construction, improvement, or rerouting of mass transportation facilities
- acquisition, construction, or improvement of water, wastewater, or drainage facilities or improvements
- the establishment or improvement of parks
- acquisition, by purchase or otherwise, of real property in connection with an authorized improvement
- special supplemental services for improvement and promotion of the district, including services relating to advertising, promotion, health and sanitation, water and wastewater, public safety, security, business recruitment, development, recreation, and cultural enhancement
- payment of expenses incurred in the establishment, administration, and operation of the district

### BUSINESS IMPROVEMENT DISTRICT (BID)

A Business Improvement District (BID) is an organizing and financing mechanism used by property owners and merchants to determine the future of their retail, commercial and industrial areas. The BID is based on state and local law, which permits property owners and merchants to band together to use the city's tax collection powers to assess properties, thereby creating a reliable, multi-year source of funds for economic development. These funds are collected by the city and returned in their entirety to the BID and are used for supplemental services (maintenance, sanitation, security, promotions and special events) and capital improvements (street furniture, trees, signage, special lighting) beyond those services and improvements provided by the municipal government. In essence, the program is one of self-help through self-assessment and business-led management. In the BID era, business leaders assume that by acting collectively they themselves can correct as many of the problems that affect their economic self-interest as they can afford. There are 1,200 BIDs in North America in central business districts and other commercial areas of all sizes, from tiny Hampton, Virginia, to Times Square in New York City.

#### BIDs typically serve 10 functions:

- Maintenance. Collecting rubbish, removing litter and graffiti, washing sidewalks, shoveling snow, cutting grass, trimming trees, planting flowers in public places.
- 2. Security and hospitality. Hiring uniformed security and street "guides" or "ambassadors"; buying and installing electronic security equipment or special police equipment, staffing sidewalk tourism kiosks.
- Consumer marketing. Producing festivals and events; coordinating sales promotions, producing maps and newsletters; launching image enhancement and advertising campaigns; erecting directional signage.
- Business recruitment and retention. Conducting market research; producing data-oriented reports; offering financial incentives for new and expanding businesses; marketing to investors.
- 5. Public space regulation. Managing sidewalk vending, street performances, street furniture, code compliance.
- 6. Parking and transportation management. Managing the public parking system; maintaining transit shelters;

- operating ridesharing programs.
- 7. Urban design. Developing urban design guidelines; managing facade improvement programs.
- 8. Social services. Creating or aiding help-the-homeless, job training, and youth services programs.
- 9. Visioning. Developing a vision or strategic plan.
- 10. Capital improvements. Installing pedestrian-scale lighting and street furniture; planting and maintaining trees and flowers.

#### A STRATEGY FOR DOWNTOWN REVITALIZATION

Relationships describe the interconnection of the internal and external organizational structures that act upon the implementation strategy. Acts (or actions) necessary to implementation include funding, implementation/ construction, and maintenance. Gathering/generating funds, expending funds to create value, and maintaining that value is a broad set of relationships that define the interconnecting relationships between those agencies, boards, commissions, committees, associations, and tasks forces associated within the implementation strategy. To make the collective body of organizations (such as those specified above) functional, it is necessary to set them in a hierarchical association which ultimately defines a community under the leadership of elected officials (the City Council). In this way the operations of the implementation strategy maintain public accountability and respect the rights of public due process and uniform/non-capricious application of laws/policies/ procedures.

The following is a sequence of actions recommended for Downtown Revitalization in Kyle. These actions integrate both public and private actions, involving policy, regulatory, and form-based mechanisms. There are five recommendations in total.

- Adopt the Kyle Downtown Revitalization Plan
- Create special districts
- Create district committees and boards
- Craft guidelines and pass ordinances that codify the guidelines
- Begin detailed design work on the downtown design projects (see Figure 18 below):
  - a. Create identifiable plaza at major intersection. Place along rail corridor and Center Street and maintain unified ground plane.
  - b. Create public spaces and provide enhanced streetscapes. Place along major spine (Center Street) as center and termini and use special monumentation, signage, paving and landscaping.
  - c. Connect downtown street grid across interstate. Allow secondary streets in relation to Center Street to connect to east side of I-35.
  - d. Connect downtown street grid to larger grid of transportation. Join grid to service roads and extend grid to east side of I-35.
  - e. Connect downtown development and civic presence. Create pedestrian connections and public spaces.

Issue	Resolution	Outcome	
Lack of destination due to voids in urban fabric	Create identifiable plaza at major intersection: place along rail corridor and Center Street maintain unified ground plane	Creates spatial relationship between existing buildings, streets and rail line Becomes destination for future development Knits together urban forms and uses	
Locational disadvantage causing lack of significance and character within the City	Create public spaces and provide enhanced streetscapes: place along major spine (Center Street) as center and termini use special monumentation, signage, paving and landscaping	Creates unique sense of place one can identify	
Lack of nodal Intersection	Connect downtown street grid across interstate: allow secondary streets in relation to Center Street to connect to east side of I-35	Allows for greater potential value capture in the Downtown district as a whole Creates energy and critical mass	
Low levels of service	Connect downtown street grid to larger grid of transportation : join grid to service roads extend grid to east side of I-35	Creates easier access in and out of Downtown Aleviates traffic congestion Connects to regional districts	
Cognitive isolation from other districts in the City	Connect downtown development and civic presence: create pedestrian connections create public spaces	Knits together urban forms and uses of the Downtown district to regional districts	

Figure 18. Top Five Issues, Resolutions and Outcomes, Downtown Kyle.



June 20, 2011

VIA E-Mail

Ms. Liz Cline Texas Department of Housing and Community Affairs 221 E. 11th Street Austin, TX 78701

Re:

Response to Challenge by Kenneth Lewis regarding The Overlook at Plum Creek, Kyle, Hays County, Texas TDHCA #11217

Dear Ms. Cline:

This letter responds to the challenge submitted by Kenneth Lewis to our application #11217, The Overlook at Plum Creek in Kyle.

Mr. Lewis contends that the site for The Overlook at Plum Creek is not within the downtown area and therefore is not covered by the City of Kyle community revitalization plan, known as the City of Kyle's Comprehensive Plan. He has several misstatements in his challenge which I will address, but first and foremost, the information presented in our application accurately represents the location of our site in a targeted area and correctly conforms with §49.9(a) (13) of the 2011 Qualified Allocation Plan for the following reason:

The Comprehensive Plan of the City of Kyle, which encompasses the entire City of Kyle including our site, meets the definition of a Community Revitalization Plan as defined by TDHCA in the Consolidated **Definitions.** The Definition reads: A community revitalization plan is "a published document under any name, approved and adopted by the local Governing Board ... that targets specific geographic areas for revitalization and development of residential developments."

In a letter dated February 8, 2011, the Mayor of the City of Kyle specifically states that "The Overlook at Plum Creek development site is located within the area covered by the City of Kyle's community revitalization plan, known as the City of Kyle Comprehensive Plan." Mayor Johnson further states that the plan "encompasses the entirety of the City of Kyle (emphasis added) and includes goals to revitalize downtown Kyle and to promote residential development that supports neighborhood identity and social interaction (emphasis added)."

It is also important to note here that another challenger (to application #11077) made the same argument about a Comprehensive Plan not counting as a Community Revitalization Plan, and following review, the Department staff denied the challenge.

While the City of Kyle has clearly indicated that their Comprehensive Plan is a community revitalization plan, the challenger has taken it upon himself to "pick and choose" pieces of the Plan to support his challenge and to offer up definitions of "revitalization" that are outside the QAP definition and outside the City of Kyle's Plan. I do not believe that the QAP language intended that an accurate statement by a Local Government could be challenged.

The challenger alleges that the plan ONLY targets the downtown area for revitalization. In one instance, the Challenger highlights only a phrase from the letter from the Mayor of Kyle and in another, the challenger misrepresents that "as confirmed by the letter from the City, the only area targeted within the entire city for any revitalization is the downtown core area and this area is specifically identified in the Comprehensive Plan as "The Downtown Revitalization Plan." This is blatantly false. This idea that "revitalization" only applies to the downtown area is contrary to the letter from the Mayor and contrary to the report itself. The plan has six elements of which downtown revitalization is but one. The challenger himself highlights the Planning Framework outlined in the Comprehensive Plan which includes not only downtown revitalization, but also Future Land Use Plan, Open Space Plan, Public Facilities Plan, Transportation Plan, Urban Design Plan, etc. (See Table of Contents, page vii.) These other aspects of the plan affect the entire City of Kyle. A "downtown revitalization plan" and a "community revitalization plan" are not mutually exclusive concepts. In this case, the "downtown revitalization" plan is just one component of a broader "community revitalization plan."

4101 PARKSTONE HEIGHTS DRIVE, SUITE 310 AUSTIN, TEXAS 78746

TEL: 512.328.3232 WWW.MCIVER.COM FAX: 512.328.4584 Ms. Liz Cline Page 2 June 20, 2011

The City of Kyle Plan clearly provides for revitalization and development of residential developments as evidenced by the sections of the plan that the challenger himself highlighted. Specifically, "This Comprehensive Plan for the City of Kyle provides guidance for . . . directing growth in key locations to create nodal destinations, and ensuring a high quality of form and design in new development." (See page 1). This language is directly on point and provides sufficient justification for the Comprehensive Plan to count as a Community Revitalization Plan.

Furthermore, the Comprehensive Plan targets specific geographic areas for revitalization as the challenger points out. Not only is the downtown area targeted for revitalization, but so are 8 other areas, including Ranch North District which contains The Overlook site. (See pages 71, 83, 84.) Based on the language regarding desired development, including the desired residential development, in the Ranch North District (See pages 83, 84), it is beyond doubt that this area of Kyle is "targeted for revitalization and development of residential developments," as required in the Consolidated Definitions.

- 2. The challenger opines that "comprehensive plans are very general in nature" and that "a Revitalization Plan is a plan that targets a very specific area for revitalization and redevelopment and typically has incentives to develop within such targeted area." While the challenger is entitled to have an opinion on this, the QAP already provides the definition upon which applicants rely. And the City of Kyle, like other cities in the State of Texas, may determine for itself what a community revitalization plan is.
- 3. The challenger also opines regarding the meaning of the word "revitalization." According to the challenger, "to 'revitalize' is 'to give new life or vigor to' (Mirriam(sic)-Webster)" and alleges that "Overlook is not in need of 'new life'..." While the challenger is entitled to look to the dictionary for direction on the meaning of "revitalization," "community revitalization" is a much broader concept than the mere word "revitalize." The QAP is very clear in its definition of a community revitalization plan.

Not only does the City of Kyle recognize The Overlook at Plum Creek as part of its community revitalization plan, the City Council unanimously endorsed the development of this senior community in February 2011, as did the long-standing Homeowners Association and two active senior groups.

In closing, we believe that the City of Kyle has clearly and appropriately included The Overlook at Plum Creek within their community revitalization plan. The entire plan is available at the following link (<a href="http://www.cityofkyle.com/planning/comprehensive-plan">http://www.cityofkyle.com/planning/comprehensive-plan</a>), as it is too large to attach here. Fortunately, the challenger includes all the appropriate pages that support our positions. We have attached those here, but highlighted the relevant areas again.

Please let me know if you require further information. Thank you for your consideration.

Sincerely,

DMA DEVELOPMENT COMPANY, LLC

Diana McIver President

Enclosures



# CITY OF KYLE

100 W. Center • P.O. Box 40 • Kyle, Texas 78640 • (512) 262-1010 • FAX (512) 262-3800

February 8, 2011

Ms. Robbye Meyer
Director of Multifamily Programs
Texas Department of Housing and Community Affairs
221 East 11<sup>th</sup> Street
Austin, TX 78701-2410

RE: The Overlook at Plum Creek Housing Tax Credit Application Kyle, Texas 78640

Dear Ms. Meyer,

Please consider this letter verification that *The Overlook at Plum Creek* development site is located within the area covered by the City of Kyle's community revitalization plan, known as the City of Kyle Comprehensive Plan. The City of Kyle Comprehensive Plan is the plan that establishes the vision for Kyle's future and provides a guide for the city's future development, economic vitality, transportation and mobility, and community identity. The plan was approved by the Kyle City Council in July 2010. The plan encompasses the entirety of the City of Kyle and includes goals to revitalize downtown Kyle and to promote residential development that supports neighborhood identity and social interaction.

Attached are the approved Kyle Regular Council Meeting Minutes from the City Council Meeting on July 6th, 2010. This document confirms the City of Kyle Comprehensive Plan, Kyle's community revitalization plan, was adopted on this date.

Sincerely

Mayor, City of Kyle

# TABLE OF CONTENTS

## INTRODUCTION TO THE COMPREHENSIVE PLAN

Assessments	
Introduction to Assessments	
Regulatory Profile	
Population, Demographics, and Market Analysis015	
Tax Gap Analysis	
Development Trends	
Infrastructure Profile	
Circulation Analysis049	
Natural Systems	
Form Analysis	
Workshop #1 Summary101	
Visioning	
Visioning: A Framework for the Plan	
Workshop #2 Summary	
PLAN ELEMENTS  Future Land Use Plan	
Downtown Revitalization Plan	
Workshop #3 Summary	
PLAN IMPLEMENTATION	
Economic Development Strategy	
Plan Implementation	
APPENDIX A	
Summary of Plan Recommendations277	
APPENDIX B	
Zoning Application Reference Table289	

# Introduction to the Comprehensive Plan

#### The Importance of Planning

A Comprehensive Plan provides a clear record of the community's goals and visions and supplies guidance for future municipal decisions. A Comprehensive Plan is firmly grounded in assessments of the existing natural, physical, social, and economic conditions of the community. Public input, comments, and support are gathered at each stage of the planning process, in order to educate the public, foster local leadership, and ensure that the Plan is representative of the will of the people. Individual plan elements reflect these inputs and are synchronized to create coordinated directives for desired development in the future. Finally, an implementation strategy is prepared to guide realization of the Comprehensive Plan and of the community's vision. A Comprehensive Plan prepared with these methods and components will be a record of publicly derived vision that directs decision-making and actions by elected officials and City staff in matters of all scales.

#### What the Plan does for Kyle

Kyle is experiencing rapid growth that applies a great deal of pressure on all systems within the City, including transportation systems, provision of utilities, and access to goods and services. Additionally, residents of Kyle express a desire for increasing the sense of community, connectivity, and civic institutions within the City. In order to ensure adequate provision of basic services and needs, while also fostering a high quality of life and preserving Kyle's unique community, it is necessary for the City to be proactive in planning for the future. This Comprehensive Plan for the City of Kyle provides guidance for increasing ad valorem tax revenues to fund service provision, protecting sensitive cultural and natural features representative of Kyle's history and character, directing growth in key locations to create nodal destinations, and ensuring a high quality of form and design in new development. The planning horizon of this Comprehensive Plan is 2040, when it is projected that approximately 90,000 residents will live in Kyle. The directives of this Plan will provide for these future residents within a framework that will make Kyle self-sufficient and prosperous.

#### The Structure of the Plan

The Kyle Comprehensive Plan is divided into four main sections: Assessments, Visioning, Plan Elements, and Plan

Implementation. Each of these sections is described in greater detail below.

Assessments. This section provides context for the Comprehensive Plan by describing existing conditions in Kyle and evaluating how these conditions will impact future growth and development in the City. Assessments contain the following components: Regulatory Profile; Population, Demographics, and Market Analysis; Tax Gap Analysis; Development Trends; Infrastructure Profile; Circulation Analysis; Natural Systems; Form Analysis; and Workshop #1 Summary.

Visioning. The Visioning process creates a Planning Framework, based on Assessment data and public input, which will guide the Plan elements. Visioning contains the following components: compilation of community goals from Workshop #1; matrix analysis of goals to determine the most strategic goals; design of the highly graphical planning framework; and Workshop #2 summary.

Plan Elements. The Plan Elements identified for the Kyle Comprehensive Plan direct and facilitate future development that is in keeping with the vision manifest in the Planning Framework. The Plan Elements are: Future Land Use Plan; Open Space Plan; Public Facilities Plan; Transportation Plan Update; Urban Design Plan and Downtown Revitalization Plan. This section also contains a summary of Workshop #3.

Plan Implementation. This section makes recommendations and details strategies that will foster realization of the individual Plan Elements. Components included in this section are: Economic Development Strategy and Plan Implementation.

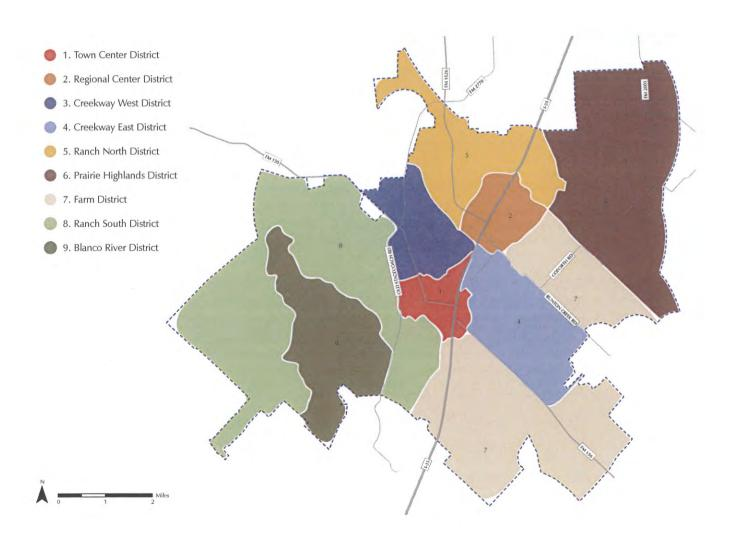
Additionally, Appendices are included that provide a quick reference to some of the main components of the Comprehensive Plan, including a compilation of all key recommendations from each Plan Element and a zoning application table that details which zoning categories are appropriate in each Land Use District.

#### FORM ANALYSIS

As the summation of the Assessments phase for the Kyle Comprehensive Plan, a Form Analysis is performed. Based on the history, current use, natural features, character, and feel of Kyle, the Form Analysis separates the City into nine distinct districts. Each district is described in the following pages as a way to explain the essence of Kyle and connect to the residents in each area. The nine Form Districts are as follows:

- Farm District: an agricultural and rural landscape that is being altered by residential development
- Creekway East District: flat land surrounding Plum Creek to the east of I-35
- Prairie Highlands District: rolling hills and lakes in the north-eastern portion of Kyle's ETJ

- Regional Center District: area of retail and healthcare services development at I-35 and FM 1626
- Ranch North District: rolling hills in the north of Kyle that is poised for development from the north
- Creekway West District: residential development nestled around Plum Creek to the west of I-35
- Ranch South District: tree-covered, rolling hills in the uplands surrounding the Blanco River in the south-west portion of Kyle's ETJ
- Town Center District: the historic downtown core of Kyle, located around the intersection of Center Street with I-35
- Blanco River District: alluvial bottomlands used for farming surrounding the Blanco River



#### MF RCV'D Mon 6/20/2011 11:22 AM-LC MF RCV'D 6/15/11 12:42 PM

## RANCH NORTH

The Ranch North District is located along both sides of FM 1626. It is primarily undeveloped land north of the Plum Creek subdivision and west of the Prairie Highlands District, excluding the area of the Regional Center District. This District is characterized by rolling hills, with groves of trees scattered throughout the landscape and shallow drainage ways running generally south-southeast. A large cement factory can be seen in the distance, in contrast to the rural feel of the surrounding undeveloped prairie.

#### **OBSERVATIONS**

FM 1626 is the only major arterial extending south from key growth areas in Buda and south Austin. Property owners in the Ranch North District recognize the likelihood of market-driven growth moving south out of Buda and Austin and have already attained entitlements for various commercial and retail developments (as evidenced by signs for such projects that line FM 1626 within Kyle). This growth is part of the expanding urban sphere of Austin and will endeavor to cling to the roadways and arterials that are part of that expansion. Therefore...create a land use plan that effectively integrates regional and local scale development.

As new development extends along FM 1626 and Kohler's Crossing, it will become important to establish a policy for land use transition, to avoid conflict between historic and future uses. Such transitions would encourage complementary, rather than conflicting adjacency conditions, thereby preserving land value and inviting desirable development. Therefore...the land use plan should define appropriate transitions between the various categories of use in the Ranch North District.

This District is poised to become a high value/high growth corridor between Kyle and Buda, at it provides connection to the Seton Hospital complex. The extension of FM 1626 has energized development in the area and in anticipation of retail activity moving along the corridor toward Buda, the City has already constructed streets with large rights of way, enhanced intersections, and large lane capacities. Therefore...the land use plan should avoid "under-development" and protect the taxpayer's infrastructure investment.





Signs along FM 1626 and Kohler's Crossing reveal the high level of mixed-use employment development planned for this area. This level of commercial development will stimulate residential growth and provide Kyle with greater residential options. This diversity of housing options is essential for Kyle and will help the City expand its residential base beyond the current dominance of price point and unit type. Key among these housing options should be various forms of higher density living, including town houses and high-end rental units. The

## RANCH NORTH

presence of higher density forms of housing will enhance the potential for mixed-use development and creation of sub-districts within Kyle that enrich the City's quality of life. Higher density projects in the vicinity of employment centers will also reduce vehicular trips. Trip reduction and closer proximity between home and work is important because of Kyle's constrained internal movement as a result of limited I-35 crossings and limited railroad crossings. Therefore...encourage higher density housing in proximity to employment.

FM 1626 as it is currently laid out has little relevance to the operations of Kyle. It is instead a link to the north and a major structural element of the Ranch North District, which could make the District more a part of Buda and South Austin than a part of Kyle. Commercial and retail projects already developed along FM 1626 are regional in their form and visual character (similar to what is seen in other regional corridors of Austin). FM 1626 also flows to the new medical center, making this area more connected to the regional roadways than to the local system. In order for development along regional roadways from the north to benefit Kyle and enhance the economic value of the City fabric, those regional roadways must engage the local road system in ways that energize the City. The economic power of FM 1626 should energize Kyle's historic downtown core, as well as the hospital and the Regional Center District within which it resides. If FM 1626 terminates at the hospital, it will be difficult for Kyle to realize significant economic development in other areas. Therefore...permit the influence of FM 1626 to extend to other cross-town movement routes to alleviate future traffic pressure.

Currently, the hierarchy of street types in Kyle is fairly limited. In areas of the Ranch North District where residential subdivisions are large, greater street differentiation is important. It aids not only with traffic management, but with way-finding and place-making. Therefore...a hierarchy of street types should be defined for Kyle to aid in traffic management, way-finding, and place-making.

Future east-to-west movement will be constrained by the presence of the railroad, as a result of the limited number of rail crossings. Future crossings (in addition to the present crossings) will require agreement from the railroad or future commuter rail company. Failure to get a significant number of new crossings will necessitate road overpasses. Both of these options will inhibit and shape east-to-west movement and place greater traffic pressure on Kohler's Crossing and FM 1626 to I-35. All growth within this area will flow to these two streets, possibly creating traffic problems, unless other way to disperse trip volumes can be found. Therefore...address the effect of limited railroad crossings on east-to-west movement

The Ranch North District will likely experience larger developments than other areas of Kyle and realize the potential for attracting a higher price point. Such likelihoods are a result of the District's relationship to Austin growth and the rich natural landscape within which this growth will occur. However, the landscape vistas that make this district unique are experienced from the roadways, such as FM 1626 and Kohler's Crossing. As that roadscape fills in with the conventional form of regional development, this presentation of natural fabric could be lost to the ubiquitous appearance of Austin's outward expansion. The demand for larger projects and a higher price point is an opportunity to create a distinctive built product within the Ranch North District.

The rolling topography and drifts of native trees create a pastoral landscape that is truly unique and should be preserved as development moves forward. The design of neighborhoods and projects should express these natural qualities, such as with streets that engage landscape vistas instead of being totally defined by lot or building development.

Also, future development should not forget the ranch landscape that is part of the history of Kyle. Preservation of the ranch landscape includes preservation of artifacts and landscape forms remaining from the earlier ranch use. The challenge to growth will be to preserve the rural aspects of Kyle within the roadscape and development design. Therefore...encourage growth that expresses qualities that are uniquely Kyle.



250 W. Colorado Blvd., Suite 210 Arcadia, CA 91007 Telephone, 626 294-9230 Facsimile, 626 294-9270 www.highlandcompanies.com

June 15, 2011

Ms. Robbye Meyer Texas Department of Housing and Community Affairs 221 East 11<sup>th</sup> Street Austin, Texas 78711-3941

Subject: Challenge of TDHCA Application #11227

Dolphin's Landing Apartments

Dear Ms. Meyer:

Please accept this letter as a challenge to the points applied for and awarded to TDHCA Application #11227 (Dolphin's Landing Apartments) under Sections 49.9(a)(26) Leveraging of Private, State, and Federal Resources and 49.9(a)(27) Third Party Funding Outside of Qualified Census Tracts of the 2011 Qualified Allocation Plan (Regulations). The Regulations require that in order for an applicant to be eligible for points under each of these sections the identified funding source cannot be an affiliate of the Applicant. Additionally, the Regulation sections require the Applicant to attest that the funding source is not the Applicant, Developer, Consultant, Related Party or any individual or entity acting on behalf of the proposed application. Based on information obtained from publicly-available resources, it appears the funding source reflected in the Subject's application to garner points under Sections 49.9(a)(26) & (27) is affiliated with the Applicant and Developer and is also affiliated with an individual or entity that is acting on behalf of the proposed application. Therefore, it appears the Applicant is ineligible to receive the points associated with each of these two sections of the Regulations.

#### **Arlington Capital Corporation (Funding Source)**

Please see **Exhibit A** that contains a copy of Volume 4, Tabs 26 & 27 that was included in the Subject's application to evidence the funding source represented by the Applicant to garner points under Regulation Sections 49.9(a)(26) & (27). Each of these Application Tabs reflect Arlington Capital Corporation as the committed funding source. Additionally, the commitment is executed by Mr. Tom D. McVay, President of Arlington Capital Corporation, and includes an attestation by Mr. McVay that such Company is not affiliated with the Applicant or Developer or any individual or entity acting on behalf of the proposed application.

#### **Atlantic Housing Foundation, Inc. (Member of General Partner and Developer)**

Please see **Exhibit B** that contains copies of selected documents from Volume 1, Tab 5 and Volume 3, Tab 8 of the Subject's application. Such documents reflect that Mr. Richard Whaley is a Board Member/Trustee of Atlantic Housing Foundation, Inc., which is a Member of both the General Partner and Developer of the Applicant Entity. The documents further disclose and contain a certification that Mr. Whaley is an affiliate of the Applicant and Development Team.

#### **Arlington Capital Corporation (Affiliation to Applicant)**

Please see **Exhibit** C that contains select pages from a Dun and Bradstreet report on Arlington Capital Corporation that reflect Mr. Richard Whaley as an officer and owner of Arlington Capital Corporation, along with Mr. Tom D. McVay. **Exhibit** C additionally contains select pages from a Dun and Bradstreet report on MAS Apartment Corporation dba MAS Properties, a company in which Mr. Whaley and Mr. McVay are officers, and information on such company obtained from (i) the Florida Department of State Division of Corporations, (ii) the MAS Companies website, and (iii) the Better Business Bureau website. The documents obtained on MAS Properties reflect that both Mr. Richard Whaley and Mr. Tom D. McVay are officers of MAS Properties, and that Arlington Capital Corporation is an affiliate of MAS Properties. The documents on both entities further reflect the entities share the same office space and telephone number and that there is a link between the two companies.

#### **Summary**

Due to the apparent relationship between (i) Mr. Richard Whaley, as Board Member/Trustee of the General Partner and Developer of the Applicant, and as owner/officer of Arlington Capital Corporation and/or (ii) Mr. Richard Whaley, as Board Member/Trustee of the General Partner and Developer of the Applicant, and Mr. Tom D. McVay as an officer of Arlington Capital Corporation and as a co-officer (with Mr. Whaley) of MAS Properties, we request TDHCA Staff to re-evaluate the Applicant's eligibility for points under Sections 49.9(a)(26) Leveraging of Private, State, and Federal Resources and 49.9(a)(27) Third Party Funding Outside of Qualified Census Tracts of the 2011 Qualified Allocation Plan.

Please feel free to call if I can be of any further assistance on this matter or if you desire a copy of an unabbreviated set of the documents included herein. My contact information is included on this letterhead and my email address is p.patierno@highlandcompanies.com.

Sincerely,

Paul Patierno

Encl.

cc: Raquel Morales (TDHCA)

# Exhibit A

#### Volume 4, Tab 26

#### LEVERAGING OF PRIVATE, STATE AND FEDERAL RESOURCES (§49.9(a)(26))

Complete the following information for 1 point under §49.9(a)(26) of the 2011 QAP. Applicants may submit enough sources to substantiate the point request. For example, two sources may be submitted if each is for an amount equal to 1% of the Total Housing Development Cost.

The funding must be equal to or greater than 2% of the Total Housing Development Costs, without rounding, reflected in the Volume 1, Tab 3, Part A. Development Cost Schedule. In addition, the Volume 1, Tab 2, Part B. Rent Schedule must show that at least 3% of all low-income Units are designated to serve individuals or families with incomes at or below 30% AMGI.

IMPORTANT! Funding sources used for points under  $\S49.9(a)(5)$  may be used for this point item but funding may not earn points twice. Funds committed must be enough so that both requests can be covered by the committed funds without counting any of the funds more than once.

Com <sub>]</sub>	plete one form for each score. I	Use additional pages if r	necessary.				
1.	Name of Private, State or Fede	eral Funding Entity:	Arlington Capita	1 Corporation			
2.	Funding Source. Refer to HTC	C Procedures Manual a	nd 2011 QAP for spe	cific requiremer	nts of each funding	g source. Check one box.	
	x Loan						
	Source: A	Arlington Capital Corpora	tion		\$490,000		
	Source:	nington cupital corpora			+ 12 0,000		
	Source:						
	Total Loan Amount	attributed to the Total He	ousing Development C	Costs:	\$490,000		
	Grant						
	Source:						
	Source:						
	Source:						
	Total Grant Amoun	t attributed to the Total H	ousing Development	Costs:	\$0		
	TDHCA HOME Funds TDHCA HOME funds will that NOFA.	only qualify if there is a	Notice of Funding Av	ailability (NOFA	) out for available	funds and the Applicant is e	eligible
	Total Amount attrib	outed to the Total Housing	g Development Costs:				
ļ	In-kind Contribution For in-kind contributions, e in-kind contribution.	vidence must be submitte	d from a private, state	or federal resource	ce which substantia	ates the value of the	
	Source:						
	Source:						
	Source:						
	Total Amount attrib 2011 through Placed	outed to the Total Housing d in Service date):	g Development Costs (	from August 1,	<b>\$0</b>		
	Type of in-kind con						

#### Volume 4, Tab 26

#### LEVERAGING OF PRIVATE, STATE AND FEDERAL RESOURCES (§49.9(a)(26)) (cont.)

Development Based Rental Subsidy  Development based rental subsidies from private, state or federal resource may qualify under this section if evidence of the remaining value of the contract is submitted rom the source. In this case, the value of the contract does not include past subsidies
Total Amount of Remaining Subsidy (August 1, 2011 through expiration of contract):

#### 3. Evidence of Funding. One of the following must be submitted.

X	Copy of commitment of funds. The commitment must include a statement that the provider of funds is not the Applicant, the Developer, Consultant,
	Related Party or any individual or entity acting on behalf of the proposed Application and that none of the funds committed were first provided to the
	entity by the Applicant, the Developer, Consultant, Related Party or any individual or entity acting on behalf of the proposed Application, unless the
	Applicant itself is a Unit of General Local Government or Governmental Instrumentality.

Copy of the application to the funding entity and a letter from the funding entity indicating that the application was received. The Application should include the amount and terms of the proposed funding. For in-kind contributions and development based rental subsidies, a letter from the funding entity substantiating the anticipated value must be provided.



#### REMEMBER TO SUBMIT YOUR EVIDENCE BEHIND THIS FORM

# Arlington Capital Corporation

1105 SCHROCK ROAD, SUITE 206 COLUMBUS, OHIO 43229

> COMMITMENT FOR LOAN TO YDC CORPUS CHRISTI RESERVE I, LP SUMMARY OF TERMS AND CONDITIONS February \_28\_, 2011

BORROWERI	YDC CORPUS CHRISTI RESERVE I, LP.
PRINCIPAL AMOUNT:	\$490,000 (the "Lonn").
LENDER:	Arlington Capital Corporation Inc
PROJECT:	Dolphin's Landing. The Project is located outside of a Qualified Census Tract.
TAX CREDITS:	Development of the Project will be financed, in part, with the proceeds of low-income housing tax credits ("Tax Credits") authorized under Section 42 of the Internal Revenue Code of 1986, as amended. Borrower has applied for a commitment of Tax Credits from the Texas Department of Housing and Community Affairs pursuant to its 2011 Qualified Allocation Plan [10 T.A.C. Chapter 50] (the "QAP"). This Loan allows Borrower to qualify for certain points under its Tax Credit application (the "Application") and Borrower and Lender intend this Loan to comply with the QAP.
SOURCES:	The funds used to make this Loan will not be: (1) first provided to Lender by Borrower or by the Applicant, Developer, Consultant, Related Party, or any individual or entity acting on behalf of the Application (as such terms are defined in the QAP). Lender is not the Applicant, Developer, Consultant, Related Party, or any individual or entity acting on behalf of the Application
TERMI	note (the "Note") evidencing the Loan (the "Maturity Date").
INTEREST RATE:	The annual rate of
REPAYMENT	All principal and accrued interest will be due and payable at the Maturity Date with no prepayment penalty.
GUARANTOR:	BORROWER
COLLATERAL	3RD LIEN,

This Summary of Terms and Conditions constitutes the commitment of Lender to make a loan to Borrower on the terms and conditions described above. Such commitment is conditioned upon: (1) Lender's receipt and approval of final form loan documents; (2) establishment of collateral in a manner acceptable to Lender; (3) Borrower's receipt of low-income housing tax credits for the development of the Project; (4) no material adverse change in Borrower or the Project or the circumstances surrounding Borrower's development of the Project that would, in Lender's reasonable discretion, make the Loan unacceptable to Lender; and (5) final approval of the transaction by Lender's counsel.

Agreed as of the date first written above.

LENDER:

Arlington Capital Corporation, Inc

Tom D. McVny, President

BORROWER

Authorized Representative

VDC Corpus Christi Reserve I, LP

#### Volume 4, Tab 27

# THIRD-PARTY FUNDING COMMITMENT OUTSIDE OF QUALIFIED CENSUS TRACTS (§49.9(a)(27))

Complete the following information for 1 point under §49.9(a)(27) of the 2011 QAP. Use additional pages if necessary. For all sources, submit the funding commitment behind this tab. All sources must be included in the Volume 1, Tab 4, Part A. Summary of Sources and Uses form and Volume 1, Tab 4, Part B. Financing Narrative. Funding must equal at least 2% of the Total Housing Development Costs, without rounding, reflected in the Volume 1, Tab 3, Part A. Development Cost Schedule. The Development must be located outside a qualified census tract and have at least 10% of the units in the Development serving households at 30% AMGI or below. The funding source can not be a commercial lender. Funds from the Department's HOME and Housing Trust Fund sources are not eligible for these points.

Funding Source:	Arlington Capital Corporation	
Total Amount:	\$490,000	
Percentage of Development Co	ost: 2%	

Copy of commitment of funds is attached. The commitment must include a statement that the provider of funds is not the Applicant, the Developer, Consultant, Related Party or any individual or entity acting on behalf of the proposed Application and that none of the funds committed were first provided to the entity by the Applicant, the Developer, Consultant, Related Party or any individual or entity acting on behalf of the proposed Application.



REMEMBER TO SUBMIT EVIDENCE BEHIND THIS FORM

# Arlington Capital Corporation

1105 SCHROCK ROAD, SUITE 206 COLUMBUS, OHIO 43229

> COMMITMENT FOR LOAN TO YDC CORPUS CHRISTI RESERVE I, LP SUMMARY OF TERMS AND CONDITIONS February \_28\_, 2011

BORROWERI	YDC CORPUS CHRISTI RESERVE I, LP.
PRINCIPAL AMOUNT:	\$490,000 (the "Lonn").
LENDER:	Arlington Capital Corporation Inc
PROJECT:	Dolphin's Landing. The Project is located outside of a Qualified Census Tract.
TAX CREDITS:	Development of the Project will be financed, in part, with the proceeds of low-income housing tax credits ("Tax Credits") authorized under Section 42 of the Internal Revenue Code of 1986, as amended. Borrower has applied for a commitment of Tax Credits from the Texas Department of Housing and Community Affairs pursuant to its 2011 Qualified Allocation Plan [10 T.A.C. Chapter 50] (the "QAP"). This Loan allows Borrower to qualify for certain points under its Tax Credit application (the "Application") and Borrower and Lender intend this Loan to comply with the QAP.
SOURCES:	The funds used to make this Loan will not be: (1) first provided to Lender by Borrower or by the Applicant, Developer, Consultant, Related Party, or any individual or entity acting on behalf of the Application (as such terms are defined in the QAP). Lender is not the Applicant, Developer, Consultant, Related Party, or any individual or entity acting on behalf of the Application
TERMI	note (the "Note") evidencing the Loan (the "Maturity Date").
INTEREST RATE:	The annual rate of
REPAYMENT	All principal and accrued interest will be due and payable at the Maturity Date with no prepayment penalty.
GUARANTOR:	BORROWER
COLLATERAL	3RD LIEN,

This Summary of Terms and Conditions constitutes the commitment of Lender to make a loan to Borrower on the terms and conditions described above. Such commitment is conditioned upon: (1) Lender's receipt and approval of final form loan documents; (2) establishment of collateral in a manner acceptable to Lender; (3) Borrower's receipt of low-income housing tax credits for the development of the Project; (4) no material adverse change in Borrower or the Project or the circumstances surrounding Borrower's development of the Project that would, in Lender's reasonable discretion, make the Loan unacceptable to Lender; and (5) final approval of the transaction by Lender's counsel.

Agreed as of the date first written above.

LENDER:

Arlington Capital Corporation, Inc

Tom D. McVny, President

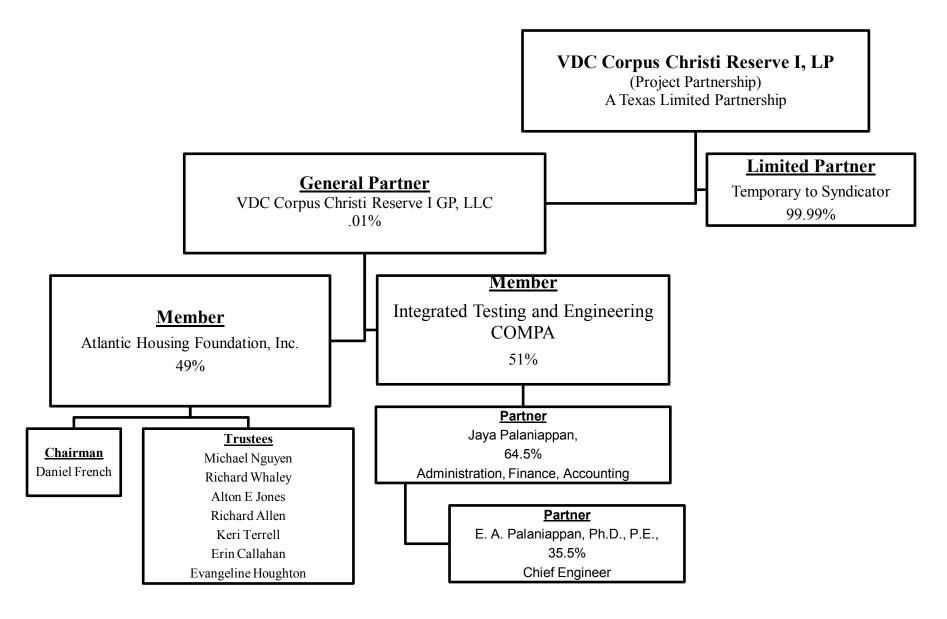
BORROWER

Authorized Representative

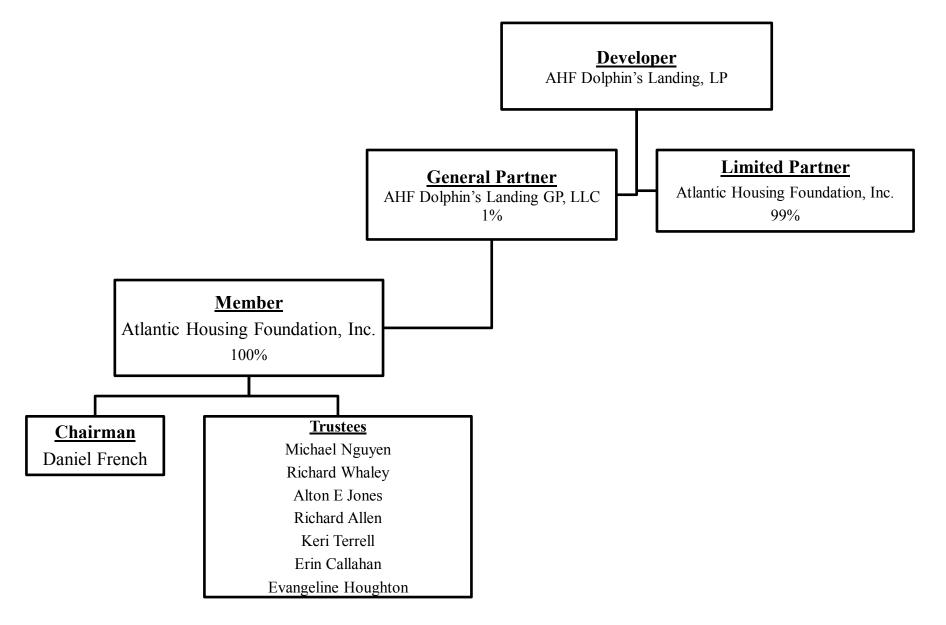
VDC Corpus Christi Reserve I, LP

# Exhibit B

# Dolphin's Landing - Owner



# Dolphin's Landing - Developer



#### **VOLUME 1, TAB 5**

# PART C. LIST OF PRINCIPALS OF ORGANIZATIONS WITH AN OWNERSHIP OR SPECIAL INTEREST IN THE APPLICANT

This form must include **all organizations and natural persons** with an ownership interest in the Development Owner, Developer, or Guarantor or that will receive more than 10% of the developer fee. This form must also include the executive directors and board members of nonprofits, corporations and government instrumentalities (even if the executives and board members own "0%" of the organization.) **Note:** you must submit *Part E. Previous Participation and Background Certification Form* for each person/entity identified as having previous participation on this form.

If the Person or entity has previous experience with TDHCA funding, then this should be noted by checking the "Yes" box. If the Person or entity has no previous experience with TDHCA funding, then this should be noted by checking the "No" box.

Organization Name	Principal Name:	Role/Title	Role/Title		Participation Funding from TI		Participation Funding from T (mark with an		Principal has Previous Participation with funding from TDHCA: (mark with an "X")	
Organization 1.1	(blank if space to left is not blank)	Development Owner	100%	22	Yes ·		· No			
organization 1/1	Principal 1	General Partner			Yes		· No			
Organization 1:2	(blank if space to left is not blank) .	General Partner	.100%		Yes .		· No			
	Principal 1	Executive Director	0%.		Yes		. No			
	Principal 2	Board Member		900	Yes .		No			
	, in the second	, 2011 711100 , , , , , ,	, V/V	0850	Yes		No			
VDC Corpus Christi				H	103		110			
Reserve I, LP		Development Owner	100%		Yes	x	No			
11000110 1, 21	VDC Corpus Christi Reserve I GP,	Development o wher	10070	H	103	Λ	110			
	LLC	General Partner	0.01%		Vos		No			
		Concrui i urtifei	0.01%		Yes Yes	X	No No			
VDC Corpus Christi					168		140			
Reserve I GP, LLC		General Partner			Yes	**	No			
Reserve F OF, ELC	Atlantic Housing Foundation, Inc.	Member	49%		Yes	X	No			
	Integrated Testing and Engineering	Wichiber	49%	H	res	X	NO			
	COMPA	Member	<b>510</b> /				NI-			
Atlantic Housing	COMPA	iviember	51%	H	Yes	Х	No			
Foundation, Inc.					37		NT			
Poulidation, file.	Board Members			H	Yes	Х	No			
	Daniel French	Chairman	00/	H	Yes		No			
		Chairman	0%		Yes	X	No			
	Michael Nguyen	Trustee	0%	L	Yes	X	No			
	Richard Whaley	Trustee	0%	L	Yes	X	No			
	Alton E. Jones	Trustee	0%		Yes	X	No			
	Richard Allen	Trustee	0%		Yes	X	No			
	Keri Terrell	Trustee	0%	L	Yes	X	No			
	Angeline Houghton	Trustee	0%		Yes	X	No			
	Erin Callahan	Trustee	0%		Yes	X	No			
					Yes		No			
					Yes		No			
Integrated Testing and										
Engineering COMPA					Yes	X	No			
	Jaya Palaniappan	Partner	64.5%		Yes	X	No			
	E. A. Palaniappan	Partner	35.5%		Yes	X	No			
					Yes		No			
					Yes		No			
					Yes		No			
					Yes		No			
					Yes		No			
					Yes		No			
					Yes		No			
					Yes		No			
					Yes		No			
					Yes		No			
				┢	Yes		No			

#### **VOLUME 1 ,TAB 5, PART C (cont.)**

Organization Name	Principal Name:	Role/Title	% Interest in the Org.	Participati est in Funding fron		ipal has Previous rticipation with ng from TDHCA: rk with an "X")		
AHF Dolphin's Landing, LP		Developer			Yes	x	No	
	AHF Dolphin's Landing GP, LLC	General Partner	1%		Yes	X	No	
	Altlantic Housing Foundation, Inc	Limited Parnter	99%	H	Yes	X	No	
			77,0	H	Yes		No	
AHF Dolphin's Landing GP,				T				
LLC		General Partner	1%		Yes	x	No	
	Atlantic Housing Foundation, Inc	Member	100%		Yes	X	No	
					Yes		No	
Atlantic Housing								
Foundation, Inc.		Limited Parnter	100%		Yes	x	No	
	Board Members				Yes	X	No	
	Daniel French	Chairman	0%		Yes	X	No	
	Michael Nguyen	Trustee	0%		Yes	X	No	
	Richard Whaley	Trustee	0%		Yes	X	No	
	Alton E. Jones	Trustee	0%		Yes	X	No	
	Richard Allen	Trustee	0%		Yes	X	No	
	Keri Terrell	Trustee	0%		Yes	X	No	
	Angeline Houghton	Trustee	0%		Yes	X	No	
	Erin Callahan	Trustee	0%		Yes	X	No	
					Yes		No	
					Yes		No	
					Yes		No	
					Yes		No	
					Yes		No	
					Yes		No	
					Yes		No	
					Yes		No	
					Yes		No	
					Yes		No	
					Yes		No	
					Yes		No	
					Yes		No	
					Yes		No	
					Yes		No	
					Yes		No	
					Yes		No	
					Yes		No	
					Yes		No	
					Yes		No	
					Yes		No	
					Yes		No	
					Yes		No	
					Yes		No	
					Yes		No	
					Yes		No	
					Yes		No	
					Yes		No	

#### RCV'D Wednesday, June 15, 2011 11:40 AM

#### **VOLUME 1, TAB 5**

#### PART E. CERTIFICATION OF PRINCIPAL or DEVELOPMENT OWNER

Development Name:	<b>Dolphin's Landing Apartments</b>	Development City:	Corpus Christi	
-------------------	-------------------------------------	-------------------	----------------	--

All defined terms used in this certification and not specifically defined herein have the meanings ascribed to them in the 2011 Qualified Allocation Plan of the Texas Department of Housing and Community Affairs (the "Department"), 10 TAC Chapter 49 (the "QAP") or the Department's Definitions for Housing Program Activities regarding multifamily applications, 10 TAC §1.1.

The undersigned, in each and all of the following capacities in which it may serve or exist -- Applicant, Development Owner, Developer, Guarantor of any obligation of the Applicant, and/or Principal of the Applicant and hereafter referred to as "Applicant," whether serving in one or more such capacities, is hereby submitting its Application to the Department for consideration of an allocation of Housing Tax

Applicant hereby represents, warrants, agrees, acknowledges and certifies to the Department and to the State of Texas that:

- 1) This Application and all materials submitted to the Department constitute records of the Department subject to Chapter 552, Texas Government Code, the Texas Public Information Act.
- 2) All representations, undertakings and commitments made by Applicant in the Application process for a Development, whether with respect to Threshold Criteria, Selection Criteria or otherwise, expressly constitute conditions to any Commitment, Determination Notice, or Carryover Allocation for such Development which the Deartment may issue or award, and the violation of any such condition shall be sufficient cause for the cancellation and rescission of such Commitment, Determination Notice, or Carryover Allocation by the Department. If any such representations, undertakings and commitments concern or relate to the ongoing features or operation of the Development, they shall each and all shall be enforceable even if not reflected in the Land Use Restriction Agreement. All such representations, undertakings and commitments are also enforceable by the Department and the tenants of the Development, including enforcement by administrative penalties for failure to perform, in accordance with the Land Use Restriction Agreement.
- 3) Applicant has not been or is not barred, suspended, or terminated from procurement in a state or federal program or listed in the List of Parties Excluded from Federal Procurement or Non-Procurement Programs.
- 4) Applicant has not been convicted of a state or federal felony crime involving fraud, bribery, theft, misrepresentation of material fact, misappropriation of funds, or other similar criminal offenses within fifteen (15) years preceding the Application deadline.
- 5) Applicant is not subject to an enforcement or disciplinary action under state or federal securities law or by the NASD; is not subject to a federal tax lien; and is not the subject of an enforcement proceeding with any Governmental Entity.
- 6) Applicant has no past due audits, has submitted all previous audits to the Department in a satisfactory format and has demonstrated fiscal, programmatic, and contractual compliance on previously awarded Department contracts or loan agreements and resolution of any previous audit findings, and has no outstanding monetary obligation to the Department.
- 7) At all times during the two-year period preceding the date the Application Round begins (or for Tax-Exempt Bond Developments any time during the two-year period preceding the date the Application is submitted to the Department), the Applicant or a Related Party is not or has not been:
  - (a) A member of the Board; or
  - (b) The Executive Director, a Deputy Executive Director, the Director of Multifamily Finance Production, the Director of Portfolio Management and Compliance, the Director of Real Estate Analysis, or a manager over Housing Tax Credits
  - (c) In violation of §2306.6733 of the Texas Government Code
- 8) The Development Owner has not contracted and will not contract for any aspect of the proposed Development with any Developer that is on the Department's debarred list, including any parts of that list that are derived from the debarred list of the United States Department of Housing and Urban Development; has not breached a contract with a public agency and failed to cure that breach; and has not misrepresented to a subcontractor the extent to which the Developer has benefited from contracts or financial assistance that has been awarded by a public agency, including the scope of the Developer's participation in contracts with the agency and the amount of financial assistance awarded to the Developer by the agency.

#### **VOLUME 1, TAB 5**

#### PART E. CERTIFICATION OF PRINCIPAL or DEVELOPMENT OWNER (cont.)

Development Name: <b>Dolphin's Land</b>	ing Apartments	Development City:	Corpus Christi
---	----------------	-------------------	----------------

- 9) All the instances in which the Developer or Principal of the Applicant has been voluntarily or involuntarily removed by the lender, equity provider, or any other owners or investors, however designated, or any combination thereof or if any litigation to effectuate such removal is instituted in the past ten years for its failure to perform its obligations under the loan documents or limited partnership agreement have been fully disclosed. Applicant understands that if the Department learns at a later date that removal did take place as described and was not disclosed, the Application will be terminated and any Allocation or Award made will be
- 10) Applicant does not employ and will not knowingly employ any undocumented worker, meaning an individual who, at the time of employment, is not lawfully admitted for permanent residence to the United States or authorized under law to be employed in that manner in the United States. If, after receiving a public subsidy, Applicant, or a branch, division, or department of Applicant is convicted of a violation under 8 U.S.C Section 1324a(f), Applicant shall repay the amount of the public subsidy with interest, at the rate and according to the other terms provided by an agreement under Tex. Gov't Code §2264.053, not later than the 120th day after the date the Department notifies Applicant of the violation.
- 11) All housing developments with which Applicant, Development owner, Developer, Guarantor and/or Principle thereof participating, are in compliance with:
  - (a) state and federal fair housing laws, including Chapter 301, Property Code, the Texas Fair Housing Act; Title VIII of the Civil Rights Act of 1968 (42 U.S.C. Section 3601 et seq.); and the Fair Housing Amendments Act of 1988 (42 U.S.C. Section 3601 et seq.),
  - (b) the Civil Rights Act of 1964 (42 U.S.C. Section 2000a et seq.),
  - (c) the Americans with Disabilities Act of 1990 (42 U.S.C. Section 12101 et seq.), and
  - (d) the Rehabilitation Act of 1973 (29 U.S.C. Section 701 et seq.).
- 12) The Department staff reviewing the Application or its Governing Board may, in its sole and reasonable discretion, request additional information and/or documentation in its evaluation of this Application.
- 13) The making of an allocation or award by the Department does not constitute a finding or determination that the Development is deemed qualified to receive such allocation or award. Applicant agrees that the Department or any of its directors, officers, employees, and agents will not be held responsible or liable for any representations made to the undersigned or its investors relating to the Housing Tax Credit Program; therefore, Applicant assumes the risk of all damages, losses, costs, and expenses related thereto and agrees to indemnify and hold harmless the Department and any of its officers, employees, and agents against any and all claims, suits, losses, damages, costs, and expenses of any kind and of any nature that the Department may hereinafter suffer, incur, or pay arising out of its decisions and actions concerning this Application for Housing Tax Credits or the use of information concerning the Housing Tax Credit Program.
- 14) No issue of ineligibility for the Applicant, the Application or the Development exists or potentially exists pursuant to §49.4 of the 2011 QAP or described above except the following (disclosure of potential ineligibility below is subject to review and consideration by the Department including timely appeal reconsideration, before a final determination of ineligibility is made):

(a)	
(b)	
(c)	
(d)	

15) Applicant, Development Owner, Developer, Guarantor or other Related Party is not subject to any criminal proceedings and if any such proceeding or any other charges which would invalidate the certifications herein occur prior to Carryover, the Applicant will immediately notify the Department. Such notification must be presented to the Board for consideration at the next available Board meeting.

#### **VOLUME 1, TAB 5**

#### PART E. CERTIFICATION OF PRINCIPAL or DEVELOPMENT OWNER (cont.)

Development Name: Dolphin's Landing Apartments Development City: Corpus Christi

#### 16) Basic Amenities

At least the minimum point threshold for amenities as further described in §49.8(5)(A) of the 2011 QAP (Common Amenities) will

#### 17) Unit Amenities

The Development will have all of the following Amerities as further described in §49.4(c)(14) of the 2011 QAP at no charge to the tenants.

- All New Construction Units must be wired with RG-6 COAX or better and CAT3 phone cable or better, wired to each bedroom, dining room, and living room
- · Laundry Connections
- Blinds or window coverings for all windows
- Screens on all operable windows
- Disposal and Energy-Star rated dishwasher (not required for TRDO-USDA Developments; SRO Developments; Rehabilitation Developments exempt from dishwasher if one was not originally in the unit)
- Energy-Star rated Refrigerator (Not required for SRO Developments)
- Oven/Range
- Exhaust/vent fans (vented to the outside) in bathrooms
- Energy-Star rated ceiling fans in living areas and bedrooms
- · Energy-Star rated lighting fixtures in all Units which may include compact florescent bulbs
- Plumbing fixtures (toilets and faucets) must meet design standards at 30 TAC §290.252
- · All Units must be air-conditioned
- Fire sprinklers in all Units where required by local code

#### 18) Minimum Unit Size

The Development will satisfy the minimum threshold for size of Units as further described in §49.8(5)(B) of the 2011 QAP.

#### 19) Texas Property Code

The Development will adhere to the Texas Property Code as further described in §49.8(5)(C) of the 2011 QAP.

#### 20) Compliance with State and Federal Laws

The Applicant is in compliance with state and federal laws as further described in §49.8(5)(D) of the 2011 QAP.

#### 21) Attempting to Ensure Involvment of Minority Owned Businesses

The Applicant will attempt to ensure that at least 30% of the construction and management businesses with which the Applicant contracts in connection with the Development are Minority Owned Businesses as further described in §49.8(5)(E) of the 2011 QAP.

#### 22) Accessibility

The Development will comply with the accessibility standards as further described in §49.8(5)(F) and §49.8(5)(G) of the 2011

#### 23) Minimum Standard Energy Saving Devices

The Development will be equipped with energy saving devices as further described in §49.8(5)(H) of the 2011 QAP.

#### 24) General Contractor Requirement (Not Applicable to HOME)

I (We) certify that the Development will be built by a General Contractor as further described in §49.8(5)(I) of the 2011 QAP.

#### 25) Reserve Account

The Development Owner agrees to establish a reserve account as further described in §49.8(5)(J) of the 2011 QAP.

#### 26) Neighborhood Organizations (Not Applicable to HOME)

The Applicant, Developer, or any employee or agent of the Applicant has not formed a Neighborhood Organization for purposes of \$49.9(a)(2) of the 2011 QAP, as further described in \$49.8(5)(K) of the 2011 QAP.

#### MODUME RUDABIS PART E. CERTIFICATION OF PRINCIPAL or DEVELOPMENT OWNER (cont.) Dovolopment City: Corpus Christi Development Name: Dolphin's Landing Apartments 27) Cooperation with Local Housing Authorities I (we) will operate in accordance with the requirements pertaining to rental assistance in \$60 of the Texas Administrative Code as further described in §49.8(5)(L) of the 2011 QAP. 28) Criminal Background Checks I (we) will contract with a Management Company through out the Compilance Period that will perform criminal background checks on all adult tenants, head and co-head of households as further described in §49.8(5)(M) of the 2011 QAP. 29) Marketing to Veterans I (Wo) will affirmatively market to veterans as further described in §49.8(5)(N) of the 2011 QAP. The individual whose name is subscribed hereto, in his or her individual capacity, on behalf of Applicant, and in all other related capacities described above, as applicable, expressly represents, warrants, and certifies that all information contained in this certification and in the Application, including any and all supplements, additions, clarifications, or other materials or information submitted to the Department in connection therewith as required or deemed necessary by the materials governing the Housing Tax Credit Program are true and correct and the Applicant has undergone sufficient investigation to affirm the validity of the statements made. Further, the Applicant hereby expressly represents, warrants, and certifies that the individual whose name is subscribed hereto has read and understands all the information contained in Part E, (this section) of the Application. By signing this document, the undersigned, in their individual capacity, on behalf of Applicant, and in all other related capacities described above, is affirming under penalty of Chapter 37 of the Texas Ponal Code titled Perjury and Other Institution and subject to original penalties as defined by the State of Texas. TEX, PENAL CODE ANN. §§37.01 et seq. (Vernon 2003 & Supp. 2007) and subject to any and all other state or federal laws regarding the making of false statements to governmental bodies or the false statements or the providing of false information in connection with the procurement of allocations or awards that the Application and all materials relating thereto constitute government documents and that the Application and all materials relating thereto are true, correct, and complete in all material respects. Check all capacities in which you are signing: Applicant/Dovelopment Owner Principal of Developer Principal of Guarantor Principal of Development Owner Richard Whaley STATE OF: COUNTY OF: I, the undersigned, a Notary Public in and for said County and State, do hereby certify il Richard Whaley name is signed to the foregoing statement, and who is known to be one in the same, has acknowledged before me on this date, that being informed of the contents of this statement, executed the same voluntarily on the date same foregoing statement bears. day of Epacinx : 2011. GIVEN UNDER MY HAND AND SEAL OF OFFICE this (Seal) Nglary Public Signature HOLLY FOSTER MY COMMISSION #EE013557 EXPIRES: OCT 30, 2014 Notary Public, State of

County of

My commission expires:

Bonded through 1st State insurance

#### **Volume 3, Tab 8 (Not Applicable to HOME)**

# PART B. LIST OF THE NONPROFIT ORGANIZATION'S BOARD MEMBERS, DIRECTORS AND OFFICERS

Develom	pent Name:	<b>Dolphin's Landing Apartm</b>	nents	Development City:	Corpus Christi
Name:	Daniel French			Title: Chairman	
Address:	412 Timberline		City: Keller	State: TX	Zip: 78248
Phone:	8174107712	Ext:	Fax:	Occupation:	Chairman
Does the	individual :				
		vidual acting in a private capace Affiliate or otherwise, w/memb		evelopment Team? <sup>3</sup>	Yes
Name:	Michael Nguyen			Title: President	& CEO
Address:	1310 N. White Chape	l Rlvd	City: Southlake	State: TX	Zip: 76092
Phone:	8174107712	Ext:	Fax: 8144107712	Occupation:	CEO of AHF
	individual :	Ext.	1 ux. 0144107/12	Occupation.	CLO of Airi
(1)	) serve as a private indi	vidual acting in a private capac Affiliate or otherwise, w/memb		evelopment Team? <sup>3</sup>	Yes
Name:	Richard Whaley			Title: Member	
Address:	1105 Schrock Rd.		City: Colombus	State: TX	Zip: 43229
Phone:	6144310722	Ext:	Fax:	Occupation:	Principal, MAS Partment Co.
	individual :	Ext.	Tax.	Оссиранон.	Timerpai, WAS Tartificit Co.
		vidual acting in a private capaci Affiliate or otherwise, w/memb		evelopment Team? 3	Yes
Name:	Alton E. Jones			Title: Senior Exc	ecutive of Ginn Companies
Address:	31 Lupi Court		City: Palm Coast	State: FL	Zip:
Phone:	7723707423	Ext:	Fax:	Occupation:	Executive, Ginn Companies
Does the	individual :				
		vidual acting in a private capaci Affiliate or otherwise, w/memb		evelopment Team? 3	Yes
Name:	Richard Allen			Title: Member	
Address:	10 Palmetto Business	Pkwy	City: Hilton Head	<del></del>	Zip: 29928
Phone:	8437853311	Ext:	Fax:	Occupation:	
Does the	individual :			<u> </u>	
		vidual acting in a private capaci Affiliate or otherwise, w/memb		evelopment Team? <sup>3</sup>	Yes
Name:	Keri Terrell			Title: member	
Address:	12365 Old Paino Rd.		City: Dallas	State: TX	Zip: 75243
Phone:	9722316904	Ext:	Fax:	Occupation:	Student SMU
	individual :				
		vidual acting in a private capaci Affiliate or otherwise, w/memb		evelopment Team? 3	Yes

<sup>&</sup>lt;sup>2</sup>An individual is considered to be acting in a private capacity if the individual is not an employee of a public body and is not being paid by a public body while performing functions in connection with the nonprofit organization. A public body is any state, city, county, town, township, village or other unit of general local government.

<sup>&</sup>lt;sup>3</sup>If "Yes" attach explanation of such relationship to this form.

# Exhibit C Arlington Capital Corporation Documents



Report Printed: April 01, 2011

## Live Report: ARLINGTON CAPITAL CORP

D-U-N-S® Number:

**Endorsement/Billing Reference:** 

D&B Address	
	/

Address 1105 Schrock Rd Ste 206 Columbus,OH - 43229

**Phone** 614 431-0722

Fax

Location Type Headquarters
Web

End	ors	em	en	t	:
-----	-----	----	----	---	---

## **Company Summary**

**Currency:** Shown in USD unless otherwise indicated

~	

S	c	٦ı	re	В	a
J	u	JI	_	$\mathbf{D}$	а

#### **PAYDEX®**

Commercial Credit Score Class

**Financial Stress Class** 

Credit Limit - D&B Conservative

D&B Rating

#### **Detailed Trade Risk Insight™**

Days Beyond Terms Past 3 Months There is not sufficient reporting trading activity to generate 3 months Days Beyond Terms (a minimum of 3 trade experiences from at least 2 suppliers

Recent D	erogatory	Events
----------	-----------	--------

**Placed for Collection** 

**Bad Debt Written Off** 

# Company News

# Today: Friday, April 01, 2011

This company is not currently tracked for Company News.

Powered by FirstRain

#### **Public Filings**

The following data includes both open and closed filings found in D&B's database on this company.

Record Type	Number of Records	Most Recent Filing Date
Bankruptcies	0	-
Judgments	0	-
Liens	0	-
Suits	0	-
UCCs	0	-

The public record items contained herein may have been paid, terminated, vacated or released prior to todays date.

### **D&B Company Overview**

#### This is a headquarters location Branch(es) or Division(s)

exist

Chief Executive TOM D MC VAY, PRESIDENT

Year Started 1986

Employees 12 (2 Here)

#### **Predictive Scores**

	Currency: Shown in USD unless otherwise indicated
Credit Capacity Sun	nmary
This credit rating was a D&B Rating Key	assigned because of D&Bs assessment of the companys creditworthiness. For more information, see the
D&B Rating :	Number of employees: Composite credit appraisal:

The 1R and 2R ratings categories reflect company size based on the total number of employees for the business. They are assigned to business files that do not contain a current financial statement. In 1R and 2R Ratings, the 2, 3, or 4 creditworthiness indicator is based on analysis by D&B of public filings, trade payments, business age and other important factors. 2 is the highest Composite Credit Appraisal a company not supplying D&B with current financial information can receive.

Below is an overview of the companys rating history since 01-05-1991

Number of Employees Total:

12 (2 here)

D&B Rating	Date Applied
------------	--------------

**Payment Activity:** 

Average High Credit:

**Highest Credit:** 

**Total Highest Credit:** 

#### **D&B Credit Limit Recommendation**

**Conservative credit Limit** 

Aggressive credit Limit:

#### Risk category for this business:

This recommended Credit Limit is based on the company profile and on profiles of other companies with similarities in size, industry, and credit usage.

Risk is assessed using D&Bs scoring methodology and is one factor used to create the recommended limits. See Help for details.

#### **Financial Stress Class Summary**

The Financial Stress Score predicts the likelihood of a firm ceasing business without paying all creditors in full, or reorganization or obtaining relief from creditors under state/federal law over the next 12 months. Scores were calculated using a statistically valid model derived from D&Bs extensive data files.

A check of D&B's public records database indicates that no filings were found for ARLINGTON CAPITAL CORP at 1105 Schrock Rd Ste 206, Columbus OH.

D&B's extensive database of public record information is updated daily to ensure timely reporting of changes and additions. It includes business-related suits, liens, judgments, bankruptcies, UCC financing statements and business registrations from every state and the District of Columbia, as well as select filing types from Puerto Rico and the U.S. Virgin Islands.

D&B collects public records through a combination of court reporters, third parties and direct electronic links with federal and local authorities. Its database of U.S. business-related filings is now the largest of its kind.

### **History & Operations**

Currency: Shown in USD unless otherwise indicated

Company Overview

Company Name:

ARLINGTON CAPITAL CORP

Street Address:

1105 Schrock Rd Ste 206
Columbus, OH 43229

614 431-0722 Note: same phone number as MAS Properties

History Is clear

Present management control 25 years

History

Phone:

The following information was reported: 03/02/2011

Officer(s): TOM D MC VAY, PRESIDENT

DIRECTOR(S): THE OFFICER(S)

Business started Apr 1986 by Tom D Mc Vay and Richard J Whaley. 100% of capital stock is owned by Mc Vay and Whaley. TOM D MC VAY. Work history unknown.

Affiliates :

The following are related through common ownership and/or financial interest.

Tom Mc Vay & Company, Inc, Columbus, OH, started 1977. Operates as real estate mortgage brokers and appraisers. Intercompany relations:

Consist of shared facility.

M.A.S. One Ltd, Columbus, OH, started 1986. DUNS # relation:

Operates as non residential building operator. Intercompany

Consist of shared facility.

#### **Business Registration**

CORPORATE AND BUSINESS REGISTRATIONS REPORTED BY THE SECRETARY OF STATE OR OTHER OFFICIAL SOURCE AS OF Mar 25 2011

Registered Name: ARLINGTON CAPITAL CORP.

Business type: CORPORATION

Corporation type: PROFIT

Date incorporated: Apr 14 1986

State of incorporation: OHIO

Filing date: Apr 14 1986

Registration ID: 675562

Status: ACTIVE

Where filed: SECRETARY OF STATE/CORPORATIONS DIVISION, COLUMBUS,

ОН

TOM D MCVAY, 1105 SCHROCK RD SUITE 206, COLUMBUS, OH,

Registered agent: 432290000

Agent appointed: Apr 13 1998

7

AgentStatus: ACTIVE

RCV'D Wednesday, June 15, 2011 11:40 AM

**Principals:** 

TOM D MCVAY, INCORPORATOR

Common stock:

Authorized shares: 500

Par value: **\$NO PAR VALUE** 

#### **Operations**

03/02/2011

Loan agents, arranging commercial real estate loans, real estate development and joint venture of commercial

properties, and real estate consulting (100%).

**Description:** 

Operates on a fee and commission basis. Sells to commercial accounts. Territory: Local.

Nonseasonal.

**Employees:** 

12 which includes officer(s). 2 employed here.

Facilities:

Rents 2,000 sq. ft. on second floor of an eight story brick building.

**Branches:** 

Branches are located at: 600 Cleveland St Ste 900, Clearwater, FL DUNS:

#### SIC & NAICS

#### SIC:

Based on information in our file, D&B has assigned this company an extended 8-digit SIC. D&B's use of 8-digit SICs enables us to be more specific about a company's operations than if we use the standard 4-digit code.

The 4-digit SIC numbers link to the description on the Occupational Safety & Health Administration (OSHA) Web site. Links open in a new browser window.

6163 9903 Loan agents

6163 9904 Mortgage brokers arranging for loans, using money of others

9901 Land subdividers and developers, commercial 6552

NAICS:

522310 Mortgage and Nonmortagae Loan Brokers

522310 Mortgage and Nonmortagae Loan Brokers

237210 Land Subdivision

#### Banking

09/10 Loans granted to medium 5 figures. Now owing nothing.

#### **Financials**

Currency: Shown in USD unless otherwise indicated



Company Financials: D&B

D&B currently has no financial information on file for this company.

You can ask D&B to make a personalized request to this company on your behalf to obtain its latest financial information by clicking the Request Financial Statements button below.

#### **Additional Financial Data**

The name and address of this business have been confirmed by D & B using available sources.

RCV'D Wednesday, June 15, 2011 11:40 AM

PowerProfiles.com Sign Up Login

Is this your business?

**Submit Query** 

Own Your Practice Leverage our platform featuring JP Morgan Clearing Corp. www.joinwestern.com Auto Insurance Find Out If You're Eligible To Save Up To \$312/Year On Auto Insurance MetLife.com CFP Certificate at LMU Become Certified Financial Planner Loyola Marymount University, LA extension.Imu.edu/cfp

AdChoices D

▶ lome » Ohio » Columbus » Non-depository Credit Institutions » Loan brokers » Loan agents »

#### **ARLINGTON CAPITAL CORP**

Address:

1105 SCHROCK RD STE 206 Columbus, Ohio 43229 USA

Phone: (614) 431-0722

Website: No information provided.

Classification: Land Subdivision

Mortgage and Nonmortgage Loan Brokers

TOM D MC VAY, PRESIDENT Contact:

RICHARD J WHALEY Contact 2:

State of Incorporation: OH Est. Total Employees: 12 Est. Employees Here: 2 Est. Years in Business:

Send an email message to ARLINGTON

CAPITAL CORP.

ARLINGTON CAPITAL CORP is a Land Subdivision company located in Columbus, Ohio.





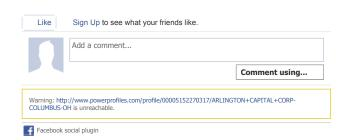
Map of ARLINGTON CAPITAL CORP

**View Larger Map** 

Find companies nearby this location

Search companies in the same industry

Support the ASPCA by downloading the **ASPCA Reminder**!





People interested in this business were also interested in:

**PURPOSE MONEY** APU OF OHIO LLC **CENTRAL OHIO MORTGAGE** GLOBAL SERVICES OF OHIO INC **GLOBAL SERVICES AMERIBUCKS** CASHLAND FINANCIAL SERVICES INC. **RECASA FINANCIAL GROUP** CNAC

Add My PowerLink Here | What is this?

AdChoices ▷

**Small Business** Shop Dell for All **Business Software** Browse Online Now! Official Site. Dell-Computers.net

Residential Insurance Help Protect Your Rental Property. Get A Policy **Today From State** Farm! www.StateFarm.com

**First Time Business Loans** We Are the Nation's #1 Resource For Startup Loans Apply Now & See www.lendio.com/start..

**Mortgage** 

Lenders We Offer 10, 15, 20, 25, & 30 Year Loans. Call Today (877) 748-8668. www.ihldirect.com

# Exhibit C MAS Properties Documents



Report Printed:June 03, 2011

# Live Report : MAS APARTMENT CORPORATION

D-U-N-S® Number:

Trade Names: MAS PROPERTIES Endorsement/Billing Reference:

D&B Address	
Address 1105 Schrock Rd Ste 206 Columbus,OH - 43229	Location Type Headquarters
Phone 614 431-0722	Web
Fax	

Endorsemen	nt :		

## **Company Summary**

Currency: Shown in USD unless otherwise indicated

ł	

Score E	3a
Score E	sa

#### **PAYDEX®**

Commercial Credit Score Class

**Financial Stress Class** 

Credit Limit - D&B Conservative

**D&B** Rating

#### **Detailed Trade Risk Insight™**

Days Beyond Terms Past 3 Months There is not sufficient reporting trading activity to generate 3 months Days Beyond Terms (a minimum of 3 trade experiences from at least 2 suppliers

#### **Recent Derogatory Events**

Placed for Collection

**Bad Debt Written Off** 

#### **D&B Company Overview**

#### This is a headquarters location Branch(es) or Division(s) Y exist

Chief Executive	RICHARD WHALEY, PRES
Year Started	1986

#### **Company News**

## Today: Friday, June 03, 2011

This company is not currently tracked for Company News.

Powered by FirstRain

#### **Public Filings**

The following data includes both open and closed filings found in D&B's database on this company.

Record Type	Number of Records	Most Recent Filing Date
Bankruptcies		
Judgments		
Liens		
Suits		
UCCs	_	

The public record items contained herein may have been paid, terminated, vacated or released prior to todays date.

Management Control	1992	
Employees	13 (10 Here)	
Financing	SECURED	
SIC	6512 , 8742	
Line of business	Nonresidential building operator, management consulting services	
NAICS	531120	
History Status	CLEAR	

## **Corporate Linkage**

#### **Branches (Domestic)**

Company	City , State	D-U-N-S® NUMBER
MAS APARTMENT CORPORATION	CLEARWATER, Florida	
MAS APARTMENT CORPORATION	CLEARWATER, Florida	

#### **Predictive Scores**

Currency: Shown in USD unless otherwise indicated

#### **Credit Capacity Summary**

This credit rating was assigned because of D&Bs assessment of the companys creditworthiness. For more information, see the **D&B** Rating Key

**D&B** Rating:

The 1R and 2R ratings categories reflect company size based on the total number of employees for the business. They are assigned to business files that do not contain a current financial statement. In 1R and 2R Ratings, the 2, 3, or 4 creditworthiness indicator is based on analysis by D&B of public filings, trade payments, business age and other important factors. 2 is the highest Composite Credit Appraisal a company not supplying D&B with current financial information can receive.

Below is an overview of the companys rating history since 01-01-1991

Sales:

**D&B** Rating

**Date Applied** 

**Number of Employees** 

Total:

**Payment Activity:** 

**Average High Credit:** 

**Highest Credit:** 

**Total Highest Credit:** 

## **History & Operations**

Currency: Shown in USD unless otherwise indicated

#### **Company Overview**

MAS APARTMENT CORPORATION **Company Name:** 

Doing Business As: MAS PROPERTIES

**Street Address:** 1105 Schrock Rd Ste 206

Columbus, OH 43229

Phone: 614 431-0722 Note: same phone number as Arlington Capital

History Is clear **Present management control** 19 years

**Annual Sales** 

History

The following information was reported: 08/30/2007

Officer(s):

RICHARD WHALEY, PRES DENNIS E DEAN, V PRES

## **DIRECTOR(S):**

THE OFFICER(S)

Incorporated in Florida in 1992.

Business started 1986 by Tom Mc Vay. 100% of capital stock is owned by the officers.

RICHARD WHALEY born 1947. 1986-present active here.

DENNIS E DEAN born 1947. 1986-present active here.

MIDLAND MUTUAL LIFE INSURANCE COMPANY, business started in 1905, it was incorporated in Ohio on Sep 30 1905. Operates as a mutual life insurance company. They are located 250 E Broad Street, Columbus, OH. There are no intercompany relations

M.A.S. ONE GENERALS, business started in 1986. Operates as a general partner in subject.

#### Affiliates:

The following are related through common ownership and/or financial interest.

Tom Mc Vay and Company, Columbus, OH, started 1967. Real estate mortgage brokers and appraisers. Intercompany relations consist of shared facilities.

Arlington Capital Corp, Columbus, OH, started 1986. DUNS #-. Operates as a loan agent, mortage broker and real estate consultant. Intercompany relations:

Consist of shared facility.

## Operations

08/30/2007

Operates nonresidential buildings (100%). Provides management consulting services, specializing in real estate.

**Description:** Terms are cash, check or credit card. Sells to general public. Territory: Local.

Nonseasonal.

**Employees:** 13 which includes officer(s) and 1 part-time. 10 employed here.

**Facilities:** Rents 2,500 sq. ft. on second floor of an eight story concrete block building.

Suburban business section on well traveled street. Location: **Branches:** Maintains branch locations at ClearWater, FL.

## SIC & NAICS

## SIC:

Based on information in our file, D&B has assigned this company an extended 8-digit SIC. D&B's use of 8-digit SICs enables us to be more specific about a company's operations than if we use the standard 4-digit code.

The 4-digit SIC numbers link to the description on the Occupational Safety & Health Administration (OSHA) Web site. Links open in a new browser window.

6512 0000 Nonresidential building operators

8742 0406 Real estate consultant

NAICS:

531120 Lessors of Nonresidential Buildings (except Miniwarehouses)

541611 Administrative Management and General Management Consulting Services

# Banking

05/11

# **Financials**

Currency: Shown in USD unless otherwise indicated

Company Financials: D&B

D&B currently has no financial information on file for this company.

You can ask D&B to make a personalized request to this company on your behalf to obtain its latest financial information by clicking the Request Financial Statements button below.



# **Detail by Entity Name**

# Florida Profit Corporation

MAS APARTMENT CORPORATION

# **Filing Information**

Document Number FEI/EIN Number

**Date Filed** 10/23/1992

State FL Status ACTIVE

# **Principal Address**

1105 SCHROCK ROAD SUITE 206 COLUMBUS OH 43229 US

Changed 05/01/2003

# Mailing Address

1105 SCHROCK ROAD SUITE 206 COLUMBUS OH 43229 US

Changed 04/24/2007

# **Registered Agent Name & Address**

WINTERS, ELISE K 1006 DREW STREET CLEARWATER FL 33755 US

Name Changed: 05/01/1995 Address Changed: 04/03/2006

# Officer/Director Detail

#### Name & Address

Title VPAS

MCVAY, TOM D 601 CLEVELAND STREET STE 360 CLEARWATER FL 33755 Title VPS

DEAN, DENNIS E 601 CLEVELAND STREET SUITE 360 CLEARWATER FL 33755

Title PT

WHALEY, RICHARD J 1105 SCHROCK RD., #206 COLUMBUS OH 43229

# **Annual Reports**

#### **Report Year Filed Date**

2009 04/07/20092010 04/23/20102011 04/19/2011

# **Document Images**

04/19/2011 ANNUAL REPORT	View image in PDF format		
04/23/2010 ANNUAL REPORT	View image in PDF format		
04/07/2009 ANNUAL REPORT	View image in PDF format		
04/16/2008 ANNUAL REPORT	View image in PDF format		
04/24/2007 ANNUAL REPORT	View image in PDF format		
04/03/2006 ANNUAL REPORT	View image in PDF format		
04/22/2005 ANNUAL REPORT	View image in PDF format		
04/23/2004 ANNUAL REPORT	View image in PDF format		
05/01/2003 ANNUAL REPORT	View image in PDF format		
01/07/2003 Reg. Agent Change	View image in PDF format		
05/20/2002 ANNUAL REPORT	View image in PDF format		
05/04/2001 ANNUAL REPORT	View image in PDF format		
04/13/2000 ANNUAL REPORT	View image in PDF format		
04/19/1999 ANNUAL REPORT	View image in PDF format		
04/22/1998 ANNUAL REPORT	View image in PDF format		
04/14/1997 ANNUAL REPORT	View image in PDF format		
06/05/1996 ANNUAL REPORT	View image in PDF format		
05/09/1996 ANNUAL REPORT	View image in PDF format		
05/01/1995 ANNUAL REPORT	View image in PDF format		
Note: This is not official record. See documents if question or conflict.			

Note: This is not official record. See documents if question or conflict.

Previous on List Next on List Return To List

**Entity Name Search** 

No Events	No Name History	Submit
Home   Contact us   Document Searches   E-Filing Services   Forms   Help		
Copyright © and Privacy Policies State of Florida, Department of State		

## 2011 FOR PROFIT CORPORATION ANNUAL REPORT

RCV'D Wednesday, June 15, 2011 11:40 AM

FILED Apr 19, 2011 Secretary of State

Entity Name: MAS APARTMENT CORPORATION

Current Principal Place of Business: New Principal Place of Business:

1105 SCHROCK ROAD SUITE 206 COLUMBUS, OH 43229 US

DOCUMENT# V74167

Current Mailing Address: New Mailing Address:

1105 SCHROCK ROAD SUITE 206

COLUMBUS, OH 43229 US

FEI Number: FEI Number Applied For ( ) FEI Number Not Applicable ( ) Certificate of Status Desired ( )

Name and Address of Current Registered Agent: Name and Address of New Registered Agent:

WINTERS, ELISE K 1006 DREW STREET

CLEARWATER, FL 33755 US

The above named entity submits this statement for the purpose of changing its registered office or registered agent, or both, in the State of Florida.

SIGNATURE:

Electronic Signature of Registered Agent Date

#### **OFFICERS AND DIRECTORS:**

Title: VPAS

Name: MCVAY, TOM D

Address: 601 CLEVELAND STREET STE 360

City-St-Zip: CLEARWATER, FL 33755

Title: VPS

Name: DEAN, DENNIS E

Address: 601 CLEVELAND STREET SUITE 360

City-St-Zip: CLEARWATER, FL 33755

Title: PT

Name: WHALEY, RICHARD J Address: 1105 SCHROCK RD., #206 City-St-Zip: COLUMBUS, OH 43229

I hereby certify that the information indicated on this report or supplemental report is true and accurate and that my electronic signature shall have the same legal effect as if made under oath; that I am an officer or director of the corporation or the receiver or trustee empowered to execute this report as required by Chapter 607, Florida Statutes; and that my name appears above, or on an attachment with all other like empowered.

SIGNATURE: RICHARD J WHALEY P 04/19/2011

# Staff biographies

Introduction

**Projects** 

Experience

Bios

Clientele

Four Star Construction

2008
Outstanding
Development
Award from
the NAIOP
Central
Florida
Chapter



The experienced team at MAS Companies knows what it takes to turn a piece of property into a valuable and successful venture. The company's rigorous market research, analytical site selection and strong fiscal background have been the foundation for their developments. Quality construction, distinct architectural design, and extensive site planning have added to the company's reputation for results-oriented project involvement.



Richard J. Whaley Chairman, CEO MAS Companies

Mr. Whaley has more than 40 years experience developing or acquiring real estate throughout most regions of the United States . During his career, Mr. Whaley has successfully overseen as Chairman or General Partner more than 80 developments, totaling more than \$150 million of residential real estate in addition to office and industrial. His strong relationships with European investors have additionally led to success for the firm.

As Chairman of MAS Companies, Mr. Whaley's responsibilities include identifying and maintaining all equity relationships and spearheading new product development. With a strong focus on research integration and market trends, he devises corporate strategies and structure as well as allocates company resources.

Mr. Whaley has been or is currently involved in a number of professional and civic associations, including Founding Trustee, Dalhberg Center; Founding Member, Ohio State Advocates; Former Director, Affordable Housing Tax Credit Coalition, Former Board of Directors, National Housing and Rehabilitation Association, Board of Trustee, Nightingale Home Care, Inc., member of the NAIOP—National Association of Industrial and Office Properties Central Florida Chapter, member of FIABCI—The International Real Estate Federation. As a Founding Trustee, Mr. Whaley also is passionately involved with Atlantic Housing Foundation, holding an expanded role by assisting with the foundation's \$750 million refinance.



Tom D. McVay

Principal

President, Arlington Capital
Corporation

Mr. McVay has had an active role in owning, developing and financing real estate for over three decades in a broad spectrum of projects ranging from multi-family housing, industrial and commercial

developments. During that time he has had experience financing through some of the nation's most prestigious financial institutions including Met Life, Prudential, Bank of America, US Bank and BB&T. He also has the privilege of working with highly respected international financial institutions including SwissRe.

As Chief Financial Officer of MAS Companies, Mr. McVay is responsible for overseeing all financial activity including the supervision of corporate lines of credit and the development of banking and lender relationships. During recent years Mr. McVay has been responsible for securing more than \$250 million of construction loans, has managed the financing for more than \$300 million in MAS real estate developments and has handled more than \$600 million in third party financing.

Mr. McVay is currently a member of <u>National Association of Review Appraisers and Mortgage Underwriters</u> and is a Registered Mortgage <u>Underwriter (RMU)</u> and a Certified Review Appraiser – Administrative (CRA).



Dennis E. Dean
Principal
President, Four Star
Construction Co. - A MAS
Company

Mr. Dean has been actively involved in the construction and development of residential and commercial real estate for more than 30 years. During his career, he has supervised more than 3 million square feet of real estate with a value totaling over \$1 billion.

Through detailed, hands-on supervision of the construction process, he upholds MAS's reputation for completing projects on time and on budget. During that process, Mr. Dean coordinates multi-disciplines of construction professionals including architects, engineers (civil, MEP, structural, Geo-tech), contractors and government building agencies (code, zoning, environmental).

Mr. Dean's diverse experience includes design work with U.S. Steel Corporation and construction supervision on facilities at Disney World, multi-family housing, industrial and mini-warehouses, tenant build-outs and Class-A office towers.

Mr. Dean is a licensed CPM, a licensed contractor and a registered engineer. He has long been recognized for his timeliness in delivery, construction efficiencies and high-quality products.



Robert W. McLaughlin

Executive Vice President, COO

MAS Companies

Mr. McLaughlin has 23 years of experience in real estate and banking. He has a broad background in finance and development in both the private as well as the public sectors. During his career Mr. McLaughlin has served as a Regional President for U.S. Bank, as Senior Vice President and Commercial Real Estate Lending Manager for Huntington National Bank, and as head of the Downtown Development Office for the City of Columbus, Ohio. He has also previously served as Senior Vice President of MAS Companies before joining the Mayor of Columbus in leading the city's downtown revitalization effort. Mr. McLaughlin's wealth of experience also includes service as a retired Commander in the United State Naval Reserve.

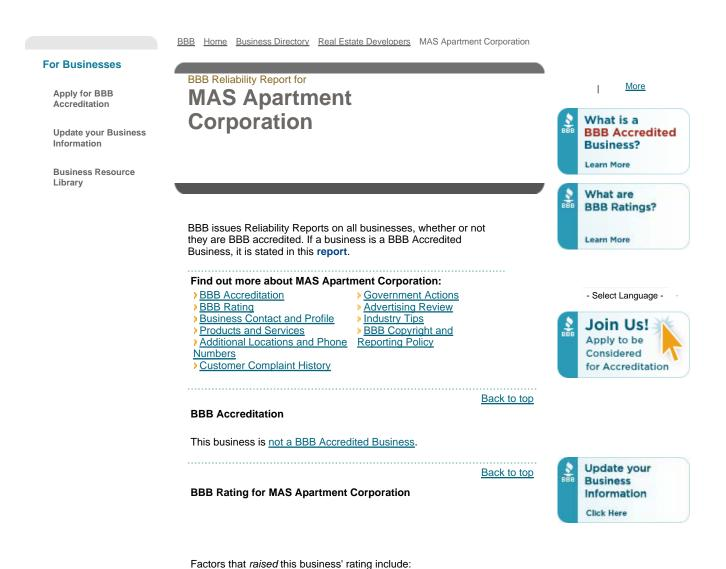
As Chief Operating Officer of MAS Companies, Mr. McLaughlin is responsible for the day-to-day operations and business affairs of the company. Mr. McLaughlin has been or is currently involved with a number of professional and civic organizations, including service on

This is Google's cache of <a href="http://www.bbb.org/centralohio/business-reviews/real-estate-developers/mas-apartment-corporation-in-columbus-oh-13000124">http://www.bbb.org/centralohio/business-reviews/real-estate-developers/mas-apartment-corporation-in-columbus-oh-13000124</a>. It is a snapshot of the page as it appeared on Mar 13, 2011 04:04:17 GMT. The <a href="https://centralohio/business-reviews/real-estate-developers/mas-apartment-corporation-in-columbus-oh-13000124">https://centralohio/business-reviews/real-estate-developers/mas-apartment-corporation-in-columbus-oh-13000124</a>. It is a snapshot of the page as it appeared on Mar 13, 2011 04:04:17 GMT. The <a href="https://centralohio/business-reviews/real-estate-developers/mas-apartment-corporation-in-columbus-oh-13000124">https://centralohio/business-reviews/real-estate-developers/mas-apartment-corporation-in-columbus-oh-13000124</a>. It is a snapshot of the page as it appeared on Mar 13, 2011 04:04:17 GMT. The <a href="https://centralohio/business-reviews/real-estate-developers/mas-apartment-corporation-in-columbus-oh-13000124</a>.

These search terms are highlighted: **arlington capital** These terms only appear in links pointing to this page: **richard whaley** 

**Text-only version** 

#### In 21 Counties in Central Ohio



BBB has sufficient background information on this business.

· Length of time business has been operating.

No complaints filed with BBB.

#### Click here for an explanation of BBB Ratings

Back to top

#### **Business Contact and Profile for MAS Apartment Corporation**

Name: MAS Apartment Corporation

Phone: (614) 431-0722 Fax: (614) 431-1536

Address: 1105 Schrock Rd Ste 206

Columbus, OH 43229-1174

Website: www.mascompanies.com

Original Business

April 1986 Start Date:

Principal: Mr. Richard J. Whaley, Chairman

Mrs. Pamela Landolfo, Office Mananger -**Customer Contact:** 

(614) 431-0722

Email Address: admin@mascompanies.com

Entity: Corporation

Incorporated: November 1992, FL Type of Business: Real Estate Developers

MAS Apartment Corporation is not a BBB BBB Accreditation:

Accredited business.

Additional DBA Arlington Capital Corporation

Names: MAS Properties Corporation

Four Star Construction Company MAS Cumberland Corporation MAS Development Corporation

Back to top

#### **Products and Services of MAS Apartment Corporation**

This company states that they buy and develop land

Back to top

**Additional Locations and Phone Numbers** 

**Additional Phone Numbers** 

Tel: (614) 431-0722

**Customer Complaint History for MAS Apartment Corporation** 

Back to top

**Government Actions** 

Contact Us | Find a BBB | Site Map | Text Size | Search | Finter Search Term

For Consumers

BBB has no information regarding government actions at this time. For Businesses

For Charities and Donors

Back to top

About Undertising Review

**News Center** 

BBB has no information regarding advertising review at this time.

Back to top

**Industry Tips** 

**Buying An Unbuilt Home** Land for Sale!

Back to top

#### **BBB Copyright and Reporting Policy**

As a matter of policy, BBB does not endorse any product, service or business.

BBB Reliability Reports are provided solely to assist you in exercising your own best judgment. Information in this BBB Reliability Report is believed reliable, but not guaranteed as to accuracy.

BBB Reliability Reports generally cover a three-year reporting period. BBB Reliability Reports are subject to change at any time.

If you choose to do business with MAS Apartment Corporation, please let them know that you contacted BBB for a BBB Reliability Report.

ID: 13000124 Report as of March 12, 2011 21:04 Copyright<sup>©</sup> 2011 Better Business Bureau

Privacy Policy | Trademarks | Terms of Use

© 2011 Council of Better Business Bureaus

MF RCV'D Fri 6/24/2011 2:30 PM



100 Congress, Suite 300 Austin, TX 78701 Telephone: 512-305-4700 Fax: 512-305-4800 www.lockelord.com

Cynthia L. Bast Direct Telephone: 512-305-4707 Direct Fax: 512-391-4707 cbast@lockelord.com

June 24, 2011

Ms. Raquel Morales Texas Department of Housing and Community Affairs 221 West 11<sup>th</sup> Street Austin, Texas 78701

Re: Dolphin's Landing Apartments (Corpus Christi)

**TDHCA No. 11227** 

#### Dear Raquel:

We represent VDC Corpus Christi Reserve I, LP (our "Client"), which is the Applicant for tax credits for the Dolphin's Landing Apartments in Corpus Christi (the "Development"), bearing application number 11227. Our Client is responding to a letter dated June 15, 2011 from a competitor, The Highland Companies, with respect to scoring of its Application (the "Challenge").

The Challenge alleges that the Development does not qualify for points for funding from a third party under Sections 49.9(a)(26) and (27) of the Qualified Allocation Plan (the "QAP")<sup>1</sup> based on the fact that there is a commonality between our Client and the party providing the financing.

#### **Background**

Atlantic Housing Foundation, a Texas non-profit corporation ("AHF"), is a member of the general partner of our Client and was actively involved in preparation of the Application. AHF has an eight-person board of directors. As is typical for a non-profit corporation, most of these directors are volunteers who do not actively participate in the day-to-day operations of AHF. They meet with the board at least semi-annually and advise the corporation on matters of policy and priority. Richard Whaley is one of those volunteer directors. Recently, Mr. Whaley has been absent from board meetings due to an illness in his family.

AHF is run by its Chairman, Dan French, and its President/CEO, Michael Nguyen. Both also serve on the board. Mr. French and Mr. Nguyen are responsible for the regular operations of AHF and were primarily responsible for AHF's input on the Application.

<sup>&</sup>lt;sup>1</sup> Capitalized terms used but not defined in this letter will have the meanings given them in the QAP.

Ms. Raquel Morales June 24, 2011 Page 2

In support of the Application, Mr. French pursued a source for funding under Sections 49.9(a)(26) and (27) of the QAP. Several offers for funding were received, including one from Oxford Enterprises, Inc., a copy of which is enclosed. However, Mr. French chose to accept funding from Arlington Capital Corporation ("**Arlington**") based on his 30-year relationship with Tom McVay, the president of Arlington. In its funding commitment, Mr. McVay certified that Arlington is not the Applicant, the Developer, a Consultant, a Related Party, or any individual or entity acting on behalf of the proposed Application.

As noted in the Challenge, Richard Whaley is an owner and secretary/treasurer of Arlington. Arlington's principal business of real estate investment is run by Mr. McVay, as president. The Challenge contends that Arlington's financing should be disqualified for points because Mr. Whaley's position with Arlington and his concurrent service as a board member of AHF create some sort of conflict.

However, the QAP clearly provides that the party providing the financing may not be the Applicant, the Developer, a Consultant, a Related Party, or any individual or entity acting on behalf of the proposed Application. Arlington does not fit into any of these categories, and the funding should be upheld, on the bases described below.

#### Reasoning

Arlington was truthful in its statement that it is not the Applicant, the Developer, a Consultant, a Related Party, or an entity acting on behalf of the proposed Application:

- Applicant. This is defined as any Person who files an Application or any Affiliate
  of that Person.
  - Our Client is the Applicant. Arlington did not file the Application, therefore it is not the Applicant.
  - ➤ The QAP states that all entities that share a Principal are considered Affiliates. To determine whether our Client and Arlington are Affiliates, you must determine whether Mr. Whaley is a Principal of both our Client and Arlington.
  - ➤ A Principal of Arlington is defined to include any officer or stockholder with an ownership interest of 10% or more. By definition, Mr. Whaley is a Principal of Arlington.
  - A Principal of our Client, which is a limited partnership, is defined as the general partner, a special limited partner, or a Principal with an ownership interest. Mr. Whaley is not the general partner. Nor does he Control the general partner as an officer or owner. Mr. Whaley is not a special limited partner. Nor is he a Principal with an ownership interest. He is merely a volunteer director, one of eight members of the board of trustees. By definition, Mr. Whaley is not a Principal of our Client.
  - > Since our Client and Arlington do not share a common Principal, they are not Affiliates.
  - Arlington's statement that it is not the Applicant is truthful.

- Developer. This is defined as the entity engaged by the Development Owner to perform development services and receive fees for those services, and any other Person who receives a portion of that development fee.
  - > The Developer will be AHF Dolphin's Landing, LP. The Developer is Controlled by AHF. Arlington has no ownership position in or Control of the Developer. Arlington will not receive any portion of the development fee. (Nor will Mr. Whaley.)
  - Arlington's statement that it is not the Developer is truthful.
- Consultant. The Application does not contemplate a housing consultant.
  - Arlington's statement that it is not the Consultant is truthful.
- Related Party. Our Client is a limited partnership. Arlington is a corporation.
  - ➤ By definition, a partnership and a corporation are considered to be Related Parties if the same person owns 50% or more of the capital or profits interests in the partnership and 50% or more of the stock of the corporation.
  - Mr. Whaley does not own any capital or profits interests in the partnership that is our Client. Therefore, our Client and Arlington cannot be Related Parties.
  - Arlington's statement that it is not a Related Party to our Client is truthful.
- An entity acting on behalf of the proposed Application.
  - Arlington is not acting on behalf of the proposed Application in any way. Arlington's only involvement in the Application was to provide the funding commitment.

#### Additional Considerations

Beyond the plain language of the QAP, this situation also is consistent with the intent behind the restrictions. TDHCA intends that any funding provided under Sections 49.9(a)(26) or (27) of the QAP be from a legitimate third party. TDHCA does not want an Applicant to gain an advantage in the competitive process by essentially providing itself a loan. Nor does TDHCA want an Applicant to derive economic benefit from providing a loan on its own Development.

Even though Mr. Whaley is connected with both AHF and Arlington, TDHCA intent is met in this circumstance. Consider the following:

- Mr. Whaley signed a Certification of Principal or Development Owner (Volume 1, Tab 5) to facilitate the submission of the Application. At the time he signed that Certification, he had not reviewed the Application and had no idea that Arlington was proposed to provide funding for the Development.
- Mr. Whaley's lack of knowledge as to the detail of the Application is consistent with a volunteer director. He is not involved in the day-to-day operation of AHF

Ms. Raquel Morales June 24, 2011 Page 4

and had no part in preparing or submitting the Application, other than to sign the Certification of Principal or Development Owner.

- As one board member of AHF, Mr. Whaley cannot Control AHF or the Applicant in any way.
- Mr. French chose to seek funding from Arlington because of a long-standing relationship with its president, Mr. McVay.
- Arlington and AHF have never done business together before, and neither party has an economic interest in the other.
- While Mr. French knew that Mr. Whaley had been involved with Arlington previously, he had a good faith belief that Mr. Whaley had retired from Arlington.
- Had Mr. French known that Mr. Whaley remained involved with Arlington, he
  might have utilized the funding offered by Oxford Enterprises, Inc. instead to
  avoid any perceived conflict.
- The Oxford Enterprises offer remains valid, and our Client would be happy to substitute that funding source if it would resolve any concerns, even though the Arlington commitment is completely valid.

Clearly, none of the parties involved were trying to subvert TDHCA rules or competitive process in any way. Nor were they trying to unduly benefit from a business relationship between the Applicant and Arlington. The Arlington funding commitment was negotiated on an arms-length basis. Under the definitions and rules of the QAP, Mr. Whaley's position as a board member of AHF and his concurrent position with Arlington do not make Arlington the Applicant, the Developer, a Consultant, a Related Party, or an entity acting on behalf of the proposed Application. The funding provided under Sections 49.9(a)(26) and (27) is eligible for points.

We trust that this response provides adequate information to show that the allegation in the Challenge is without merit and the points that have been awarded to the Application should remain. However, if you need additional information, please feel free to contact me or our Client.

Thank you very much.

Sincerely,

Cynthia L. Bast

cc: Michael Nguyen
Dan French

Enclosure

8411 Preston Road Suite 711, LB 17 Dallas, Texas 75225 214-754-0577 214-890-1518-Fax 954-647-5999-Cell swartz1801@msn.com

FROM:
( ) E.Q. FINANCIAL SERVICES
( ) OXFORD ENTERPRISES, INC.
( ) NORTH PARK CONDOMINIUMS LLC
(XX) TONY SWARTZ

FAX TRANSMISSION

TO:

Dan French

FROM:

Tony Swartz by Sally Canto

FAX NUMBER:

817-416-4339

RE:

Oxford Commitment Document

COMMENTS:

Please see attached document. Thank you.

2

PAGES TO FOLLOW:

CONFIDENTIALITY NOTICE: The information enclosed with this facsimile cover is confidential and may be exempt from disclosure under applicable law. It is for use by the individual or entity to which this cover is addressed. If you are not the addressee or an intended recipient or you have received this transmission in error, you are not authorized to read, use, duplicate, or disseminate the enclosed information and you are requested to notify the sender immediately by telephone to arrange its return. Thank you.

OXFORD ENTERPRISES, INC. 8411 Preston Road Suite 711 Dallas, Texas 75225

214-754-0577

214-890-1518-Fax

Commitment to Lend VDC Corpus Christi Reserve I, LP

Summary of Terms and Conditions February 26, 2011

BORROWER:

VDC CORPUS CHRISTI RESERVE I, LP

PRINCIPAL AMOUNT:

Four Hundred Ninety Thousand (\$490,000) Dollars

LENDER:

Oxford Enterprises, Inc.

PROJECT:

Redevelopment of the Dolphins Landing Apartments, Corpus

Christi, TX

The project is located outside of a Qualified Census Tract

TAX CREDITS:

Development of the Project will be financed, in pat, with the proceeds of low-income housing tax credits ("Tax Credits") authorized under Section 42 of the Internal Revenue Code of 1986, as amended. Borrower has applied for a commitment of Tax Credits from the Texas Department of Housing and Community Affairs pursuant to its 2011 Qualified Allocation Plan (10 T.A.C. Chapter 50) (the "QAP"). This Loan allows Borrower to qualify for certain points under its Tax Credit application (the "Application") and Borrower and Lender intend this Loan to

comply with the QAP.

SOURCES:

The funds used to make this Loan will not be (1) first provided to Lender by Borrower or by the Applicant, Developer, Consultant, Related Party or any individual or entity acting on behalf of the Application (as such terms are defined in the QAP). Lender is not the Applicant, Developer, Consultant, Related Party, or any individual or entity acting on behalf of the Application.

TERM:

15 years beginning with the date of execution of the promissory

note (the "Note") evidencing the Loan (the "Maturity Date").

INTEREST RATE:

The Note will bear interest at a rate of 12% per year

REPAYMENT:

All principal and accrued interest will be due and payable at the

Maturity Date with no penalty for earlier repayment.

**GUARANTOR:** 

**BORROWER** 

COLLATERAL:

3rd Deed of Trust

This Summary of Terms and Conditions constitutes the commitment of Lender to make a loan to Borrower on the terms and conditions described above. Such commitment is conditioned upon: (1) Lenders receipt and approval of final form loan documents, (2) establishment of collateral in a manner acceptable to Lender, (3) Borrowers receipt of low income housing tax credits for the development of the project, (4) no material adverse change in Borrower or the Project or the circumstances surrounding Borrowers development of the Project that would, in Lenders reasonable discretion, make the Loan unacceptable to Lender and,(5) final approval of the transaction by Lenders counsel.

Agreed as of the date first written above,

LENDER

**OXFORD ENTERPRISES** 

By: Anthony Swartz, President

Borrower:

Authorized Representative

VDC Corpus Christi Reserve I, LP

By: Michael Nguyen



Gilbert M. Piette Executive Director and CEO

#### **Board of Directors**

John Longoria President

Eugenie A. Blaskovitz Vice President

George H. Rodriguez Secretary

Marvin Melson Treasurer

BJ Burns
Joan Cortinas
Perry Deckard
Gloria Flores
Carl Forinash
Diamantina Garcia
Nancy Hard
Adolph D. Jacobson
Lucy Martinez
Anthony Nanes
Rafael Torres
Ernestine Trujillo

# Housing and Community Services, Inc.

8610 North New Braunfels, Suite 500 San Antonio, Texas 78217-6397

Phone 210.821.4300

Fax 210.821.4303 • Toll Free 888.732.3394

Email: qilp@hcscorp.org

June 14, 2011

Robbye Meyer
Director of Multifamily Finance
Texas Department of Housing and Community Affairs
P.O. Box 13941
Austin, Texas 78711-3941

Re: Low Income Housing Tax Credit Applications:

11227 Dolphin's Landing Apartments

11115 Castle Manor Apartments

11045 Lexington Vista 11050 Palm Gardens

Clarification QAP -49.9(a)(5)Commitment of Development Funding by Units of General Local Government Clarification of economic viability

Dear Ms. Meyer:

The purpose of this letter is to request clarification and justification for the points awarded to the above noted applications under 49.9(a)(5) and to inquire how these applications are economically viable without an award of Corpus Christi HOME funds. Region 10 of the 2011 Texas Qualified Allocation Plan incorporates the City of Corpus Christi where six of the project applications are located.

First and foremost, the City of Corpus Christi has not supported the above four referenced applications with any funds. On February 22, 2011 the City Council of Corpus Christi passed a resolution supporting tax credit application 11166, The Palms at Leopard (see Exhibit 1). Further emphasizing this project as a priority for the City, on April 26, 2011 the Corpus Christi City Council awarded all of its 2011 funding for housing (HOME funds) to tax credit application 11166, The Palms at Leopard as it meets multiple housing priorities for the City (see Exhibit 2), including but not limited to, building a new project in an area targeted for redevelopment, transferring residents from an obsolete property which in turn will be torn down, and transferring the project based

section 8 subsidy to the new location. Consequently, none of the above four referenced applications have local funding nor are they a priority for the City.

Second, none of the four referenced applications have obtained consent from the applicable Unit of General Local Government as evidenced by an executed Inter-local Agreement. The City of Corpus has not executed an Inter-local Agreement and does not intend to execute one that would allow another application to circumvent the 2011 top priority established by the Corpus Christi City Council at its meeting on February 22, 2011.

In addition, please verify the financial feasibility of applications 11227, 11045 and 11050 each of which included funding from the City of Corpus Christi as part of their financial feasibility. It appears that without funding from the City of Corpus Christi these applications are not financially feasible.

We respectfully request that you deduct the 18 points for the commitment of development funding by units of general local government as the local Governing Body (City of Corpus Christi) where the four referenced projects are located has not provided 2011 general local government support. If these points are deducted from these applications then tax credit application 11166 The Palms at Leopard, which the City of Corpus Christi has designated as its highest priority, would be the top application in Region 10 and would qualify for tax credit funding.

Your earliest consideration of this matter would be greatly appreciated.

Sincerely,

Gilbert M. Piette Executive Director

Attachments: Exhibits 1 and 2

# EXHIBIT 1

# City of Corpus Christi Council Resolution

#### RESOLUTION

# DECLARING THE CITY OF CORPUS CHRISTI'S SUPPORT OF THE DEVELOPMENT OF THE PALMS AT LEOPARD STREET

WHEREAS, The Palms at Leopard Street, Ltd. Has proposed a development for affordable rental housing on a tract of land on Palm Avenue between Lipan Street and Leopard Street named The Palms at Leopard Street in the City of Corpus Christi, Texas; and,

WHEREAS, The Palms at Leopard Street, Ltd. Intends to submit an application to the Texas Department of Housing and Community Affairs (TDHCA) for 2011 Housing Tax Credits funds; and,

WHEREAS, The Palms at Leopard Street is intended to serve as a replacement site for the units at the existing Northside Manor Apartments which is in dire need of demolition and relocation of families due to substandard living conditions and deterioration of the neighborhood; and,

WHEREAS, the development of The Palms at Leopard Street will bring much needed reinvestment to a major Urban Core area of the City marked by a medium and high density residential and commercial uses;

NOW, THEREFORE, BE IT RESOLVED BY THE CITY COUNCIL OF THE CITY OF CORPUS CHRISTI, TEXAS THAT:

Section 1. The City of Corpus Christi supports the development of The Palms at Leopard Street as its first priority application in the Region 10-Urban area designated by the State of Texas that includes the City.

DULY adopted at a regular meeting of the City Council of the City on the

ATTEST:

CITY OF CORPUS CHRISTI

By:

Armando Chapa

City Secretary

# APPROVED AS TO LEGAL FORM:

FEBRUARY 17, 201

By: Carlos Valdez. City Attorney

Corpus Christi, Texas	
22nd day of Jebru	ary 2011
The above Resolution wa	s passed by the following vote:
Joe Adame	-Aye
Chris N. Adler	An
Larry R. Elizondo, Sr.	Ay_
Kevin Kieschnick	- Ay
Priscilla Leal	Aix
John E. Marez	Any
Nelda Martinez	- Aye
Mark Scott	Absent
Linda Strong	Anc

# **EXHIBIT 2**

# Excerpts from Corpus Christi City Council Meeting – 4/26/2011 Award of HOME Funds to The Palms at Leopard

#### **MINUTES**

CITY OF CORPUS CHRISTI, TEXAS Regular Council Meeting April 26, 2011 - 12:00 p.m.

PRESENT

Mayor Joe Adame Mayor Pro Tem Nelda Martinez

> Council Members: Chris Adler Larry Elizondo, Sr.\*\* Kevin Kieschnick John Marez Mark Scott Linda Strong\*

City Staff: Interim City Manager Margie C. Rose City Attorney Carlos Valdez City Secretary Armando Chapa

**ABSENT** 

Priscilla Leal

\*Arrived at 12:32 p.m. \*\*Arrived at 1:38 p.m.

Mayor Adame called the meeting to order in the Council Chambers of City Hall.

The invocation was delivered by Council Member Martinez and the Pledge of Allegiance to the United States flag was led by Council Member Marez.

City Secretary Chapa called the roll and verified that the necessary quorum of the Council and the required charter officers were present to conduct the meeting.

Mayor Adame called for approval of the minutes of the Workshop meeting of April 12, 2011 and the regular Council meeting of April 19, 2011. A motion was made and passed to approve the minutes as presented.

Mayor Adame called for consideration of the consent agenda (Items 2 - 18). There were no comments from the public. Council members requested that Items 4, 5, 7, 8, 12 and 15 be pulled for individual consideration. City Secretary Chapa polled the Council for their votes as follows:

#### 2. MOTION NO. 2011-096

Motion approving a supply agreement with Ferguson Enterprises, Corpus Christi, Texas for approximately 3,755 non-shear flexible couplings ranging in size from 3" to 10", in accordance with Bid Invitation No. BI-0030-11, based on low bid, for an estimated annual expenditure of \$76,069.52 of which \$19,017.38 is budgeted for FY10-11. The term of the contract is for twelve months with options to extend for up to two additional twelve-month periods, subject to the approval of the contractor and the City Manager, or designee. These items are purchased into the Warehouse Inventory and charged out to the Wastewater Department.

The foregoing motion was passed and approved with the following vote: Adame, Adler, Kieschnick, Marez, Martinez, and Scott, voting "Aye"; Elizondo, Leal, and Strong were absent.

Minutes - Regular Council Meeting April 26, 2011 - Page 11

owners were not informed by the City that there were problems with the property at 1414 Leopard and so the property owners concentrated their efforts to demolish the property at 1420 Leopard.

The following topics pertaining to this item were discussed: the date of the last inspection; the anticipated costs to restructure the property; whether the owner has received bids that include a structural analysis; the proposed use for the property; when the property owner would begin improvements to the property if an appeal is granted; concern with the deterioration of the property; and notification to the property owner for 1414 Leopard.

Mayor Adame called for comments from the audience. Abel Alonzo, 1701 Thames, stated that it is not easy to demolish someone's property however based on the presentation by staff the City has no choice but to deny the appeal.

Mr. Kieschnick made a motion to deny the appeal. The motion was seconded by Ms. Martinez. City Secretary Chapa polled the Council for their votes as follows:

#### 23. <u>MOTION NO. 2011-104</u>

Motion to deny an appeal by Mr. Manuel N. Cantu, Jr., of the Building Standards Board's decision to require demolition of a structure(s) located at Lot 4, Block 1, West End, commonly known as 1414 Leopard Street.

The foregoing motion was passed and approved with the following vote: Adame, Adler, Elizondo, Kieschnick, Marez, Martinez, Scott, and Strong, voting "Aye"; Leal was absent.

Mayor Adame opened discussion on Item 25 regarding the Downtown Street (Chaparral) project. Director of Engineering Services Pete Anaya introduced the presentation team including Raymond Gignac with Gignac & Associates and Carl Crull with HDR Engineering. Mr. Anaya explained that this is item is for the design of the project and allows the City to go out for bids on Chaparral Street. Mr. Anaya reported that the project would be bid two ways including a complete closure and a partial closure. Mr. Anaya also stated that the City is going to resubmit the U.S. Department Economic Development Administration (EDA) grant in the amount of \$3.7 million. Mr. Gignac referred to a powerpoint presentation including the proposed design for the crosswalks, intersections parking and travel lanes; sidewalk paving; an aerial view; a realistic view of intersection; example of catenary lighting; and the proposed schedule.

The following topics pertaining to this item were discussed: the EDA grant funding; status of the kiosks at the Bayfront Park; start of construction date; and landscaping.

Council Member Martinez requested a future agenda item on the kiosks at the Bayfront Park. There were no comments from the audience. City Secretary Chapa polled the Council for their votes as follows:

#### 25. <u>MOTION NO. 2011-103</u>

Motion authorizing the City Manager or designee to execute Amendment No. 2 to the Contract for Professional Services with Gignac Architects of Corpus Christi, Texas, in the amount of \$407,503, for a total re-stated fee of \$757,883 for the Downtown Street (Chaparral) project. (BOND ISSUE 2008)

The foregoing motion was passed and approved with the following vote: Adame, Adler, Elizondo, Kieschnick, Marez, Martinez, Scott, and Strong, voting "Aye"; Leal was absent.

Minutes - Regular Council Meeting April 26, 2011 - Page 12

Mayor Adame opened discussion on Item 24 regarding the adoption of the FY2011-2012 Consolidated Annual Action Plan. Director of Neighborhood Services Eddie Ortega reported that the City has received the further estimates from the U.S. Department of Housing and Urban Development with a reduction of 16 ½ % and highlighted the following changes: an additional reduction for CDBG- Program Administration in the amount of \$30,315 for a total funding level of \$401,309; a reduction of CDBG-Code Enforcement Program in the amount of \$25,000; a reduction of \$25,000 for the CDBG- Comprehensive Planning Assistance Program; funding of \$100,000 for the CDBG-Ethel Eyerly Senior Center by eliminating funding from the CDBG-Neighborhood Initiative Program & Model Block Revitalization Program in the amount of \$100,000 (working on the assumption that have available funding from previous years to support this year); reduction of \$25,000 for CDBG-Rehabilitation Services; funding for CDBG-Amistad Community Health Center in the amount of \$31,024; reduction from CDBG-Coastal Bend Alcohol & Drug Rehabilitation Center d/b/a Charlie's Place in the amount of \$31,024; and a reduction of \$5,766 to all of the agencies recommended for funding with the exception of CDBG-Boys and Girls Club which was reduced in the amount of \$5,756.

Mr. Ortega announced that the Emergency Shelter Grant (ESG) program received an additional \$56,424 and each ESG program received an additional \$5,936 with the exception of the ESG-Administrative Costs which received an additional \$2,811. Mr. Ortega announced that the HOME program received an additional \$4,174 and highlighted the following changes: HOME Administration/Technical Assistance receiving an additional \$7,745 for a total of \$156,662; HOME-Major Rehabilitation program receiving a total of \$764,965; HOME-Nueces County Community Action Agency receiving a total of \$300,000; and The Palms at Leopard will be recommended for funding in the amount of \$865,000. Mr. Ortega reported that after the last meeting, staff recommended funding Dolphin's Landing and The Palms at Leopard equally, however, after checking with the Texas Department of Housing and Community Affairs, it was determined that the City essentially needs to support one project so that the project can receive the 16 points for tax credits.

Mayor Adame called for comments from the audience. Abel Alonzo, 1701 Thames, stated that MHMR is extremely grateful for the funding that was provided. Eric Martinez, Association Coordinator for the World Changers Projects, thanked Mr. Ortega and Neighborhood Services employees Diana Garza and Tony Recio for their support of the World Changers Project and the CDBG-Neighborhood Initiative Program & Model Block Revitalization Project. Mr. Martinez asked the Council to continue to support the use of anticipated funds available for the Model Block Program. Therese Perez, Corpus Christi Hope House, expressed gratitude for the funding provided for the shelter. Michael Wynn, Atlantic Housing, spoke on behalf of Dolphin's Landing and thanked the Council for listening to concerns during the April 12th meeting. Council Member Martinez reiterated that staff was not supporting funding for Dolphin's Landing. Jaime Nodarse, Amistad Community Health Center, thanked the Council for their reconsideration for funding CDBG-Amistad Community Health Center. Mark Lechner, Lexington Vista and Palm Gardens, stated that it was hard to argue with staff's recommendation for their support to one HOME project to receive tax credits. Mr. Lechner provided information on both proposed projects and requested that Council consider a mechanism to transfer HOME funds to the project that gets awarded by TDHCA. Jose Mascorro, Housing and Community Services, spoke regarding The Palms at Leopard Project and thanked staff for their hard work on this project and the importance of the City supporting the project 100% to ensure tax funding does come to the City of Corpus Christi.

Mr. Scott made a motion to amend the Consolidated Annual Action Plan to include changes as recommended by staff in today's handout. The motion was seconded by Mr. Elizondo.

Minutes - Regular Council Meeting April 26, 2011 - Page 13

The foregoing motion was passed and approved with the following vote: Adame, Adler, Elizondo, Kieschnick, Marez, Martinez, Scott, and Strong, voting "Aye"; Leal was absent.

City Secretary Chapa polled the Council for their votes as follows:

#### 24. RESOLUTION NO. 029047

Resolution adopting the Fiscal Year 2011-12 Consolidated Annual Action Plan ("CAAP") which includes the Community Development Block Grant (CDBG), Emergency Shelter Grant (ESG), and Home Programs (HOME); authorizing the City Manager or designee to submit the Fiscal Year 2011-12 CAAP to the U. S. Department of Housing and Urban Development ("HUD"); and authorizing the City Manager or designee to execute all necessary documents to make changes in the Fiscal Year 2011-12 CAAP if required by HUD.

The foregoing resolution was passed and approved as amended with the following vote: Adame, Adler, Elizondo, Kieschnick, Marez, Martinez, Scott, and Strong, voting "Aye"; Leal was absent.

\*\*\*\*\*

Mayor Adame returned to discussion on Item 8 regarding the acceptance of an anonymous donation for the decorative lighting of the Harbor Bridge project. City Secretary Chapa polled the Council for their votes as follows:

#### 8.a. RESOLUTION NO. 029036

Resolution authorizing the City Manager or designee to accept an anonymous donation in the amount of \$300,000 for support of the decorative lighting of the Harbor Bridge project.

The foregoing resolution was passed and approved with the following vote: Adame, Adler, Elizondo, Marez, Martinez, Scott, and Strong, voting "Aye"; Kieschnick voting "No"; Leal was absent.

#### 8.b. ORDINANCE NO. 029037

Ordinance appropriating \$300,000 from an anonymous donation into the No. 1020 General Fund for support of the decorative lighting of the Harbor Bridge project; changing the FY 2010-2011 Operating Budget adopted by Ordinance No. 028683 to increase revenues and appropriations by \$300,000 each.

An emergency was declared, and the foregoing ordinance was passed and approved with the following vote: Adame, Adler, Elizondo, Marez, Martinez, Scott, and Strong, voting "Aye"; Kieschnick voting "No"; Leal was absent.

Mayor Adame opened discussion on Item 12 regarding the Memorial Coliseum Demolition Project. Director of Engineering Services Pete Anaya provided a project budget showing the construction liquidated damages in the amount of \$70,000 and the \$28,000 for Amendment No. 1 to the contract with R.H. Shackelford, Inc. In response to Council Member Scott, the net savings on the project is approximately \$42,000. City Secretary Chapa polled the Council for their votes as follows:



# Atlantic Housing Foundation, Inc.

A Not For Profit Affordable Housing Corporation

Liz Cline Multifamily Finance Housing Specialist Texas Department of Housing and Community Affairs 221 E. 11th Street Austin, TX 78701

June 23, 2011

Re: Application #11227 Dolphin's Landing Challenge #2

Dear Ms. Cline,

Housing and Community Services, Inc. ("HCS"), representative of The Palms at Leopard tax credit application, has submitted a challenge against the Dolphin's Landing Apartments (TDHCA No. 11227) with regard to points for evidence of funding from a Governmental Instrumentality (the "Local Funding Points") under Section 49.9(a)(5) of the Qualified Allocation Plan. The request by HCS for TDHCA to deny Dolphin's Landing the Local Funding Points is premature and speculative. At this time, the applicant for Dolphin's Landing has done and submitted everything required under the Qualified Allocation Plan to receive these points.

To qualify for the Local Funding Points, an applicant is required to submit a letter from the funding entity indicating that the award of funds will be made by August 1, 2011, along with a statement from the applicant as to the amount of funding to be requested and the proposed terms of that funding. The applicant for Dolphin's Landing has submitted both of those things. The applicant is not required to submit any further documentation with regard to its eligibility for the Local Funding Points until the time a tax credit commitment notice is issued and must be returned.

HCS alleges that the City of Corpus Christi only has enough funds to support one tax credit development project, and the City has chosen to support The Palms at Leopard. That may be true at this time, but intervening events could change anything. For instance, if The Palms at Leopard does not receive a tax credit commitment, the City of Corpus Christi may want to change its position. Moreover, the Qualified Allocation Plan specifically permits an applicant to change out its sources of funding from a Governmental Instrumentality, so long as the change is completed by the time the tax credit commitment notice is signed. HCS alleges that the City of Corpus Christi will not sign an interlocal agreement to allow another Governmental Instrumentality to provide funding within its jurisdiction, but that, again, is speculative.

1310 N. White Chapel \* Southlake, TX 76092 \* 817/410-7712 \* Fax: 817/416-4339 \* www.atlahtichousing.org

· ( 1.

is

ssued



# Atlantic Housing Foundation, Inc.

A Not For Profit Affordable Housing Corporation

Liz Cline Multifamily Finance Housing Specialist Texas Department of Housing and Community Affairs 221 E. 11th Street Austin, TX 78701

June 23, 2011

Re: Application #11227 Dolphin's Landing Challenge #2

Dear Ms. Cline,

Housing and Community Services, Inc. ("HCS"), representative of The Palms at Leopard tax credit application, has submitted a challenge against the Dolphin's Landing Apartments (TDHCA No. 11227) with regard to points for evidence of funding from a Governmental Instrumentality (the "Local Funding Points") under Section 49.9(a)(5) of the Qualified Allocation Plan. The request by HCS for TDHCA to deny Dolphin's Landing the Local Funding Points is premature and speculative. At this time, the applicant for Dolphin's Landing has done and submitted everything required under the Qualified Allocation Plan to receive these points.

To qualify for the Local Funding Points, an applicant is required to submit a letter from the funding entity indicating that the award of funds will be made by August 1, 2011, along with a statement from the applicant as to the amount of funding to be requested and the proposed terms of that funding. The applicant for Dolphin's Landing has submitted both of those things. The applicant is not required to submit any further documentation with regard to its eligibility for the Local Funding Points until the time a tax credit commitment notice is issued and must be returned.

HCS alleges that the City of Corpus Christi only has enough funds to support one tax credit development project, and the City has chosen to support The Palms at Leopard. That may be true at this time, but intervening events could change anything. For instance, if The Palms at Leopard does not receive a tax credit commitment, the City of Corpus Christi may want to change its position. Moreover, the Qualified Allocation Plan specifically permits an applicant to change out its sources of funding from a Governmental Instrumentality, so long as the change is completed by the time the tax credit commitment notice is signed. HCS alleges that the City of Corpus Christi will not sign an interlocal agreement to allow another Governmental Instrumentality to provide funding within its jurisdiction, but that, again, is speculative. i · with

·;C.1.

115

ssued

June 3, 2011

Ms Robbye Meyer, Director of Multifamily Finance Texas Department of Housing and Community Affairs 221 East 11<sup>th</sup> Austin, Texas 78711 Robbye.meyer@tdhca.state.tx.us.

Dear Ms Meyer,

This letter is to challenge the claim by the proposed Summer Crest Senior Development (application 11237) located on Summer Crest Drive, San Angelo, Texas which is competing for Low Income Housing Tax Credits in 2011. Our understanding is that the developer is requesting points for the project being located in a community revitalization zone designated by the city. The project is not located is such a zone. If fact, the project will be located in one of the more affluent areas of the city.

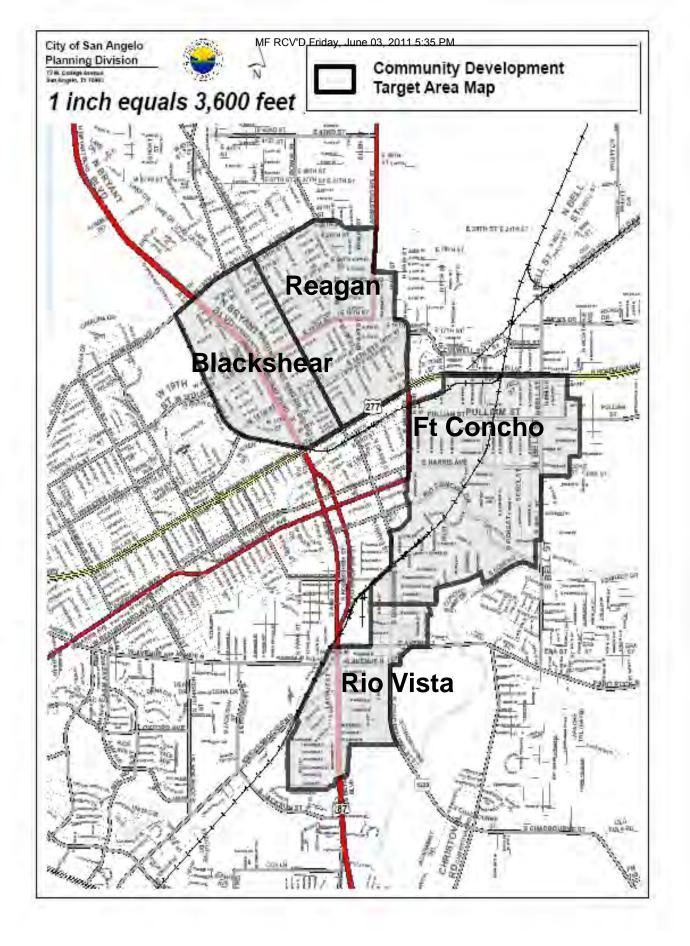
I've attached a map of our neighborhoods targeted for revitalization as approved by the City of San Angelo City Council. Please direct questions to myself at 325-657-4274.

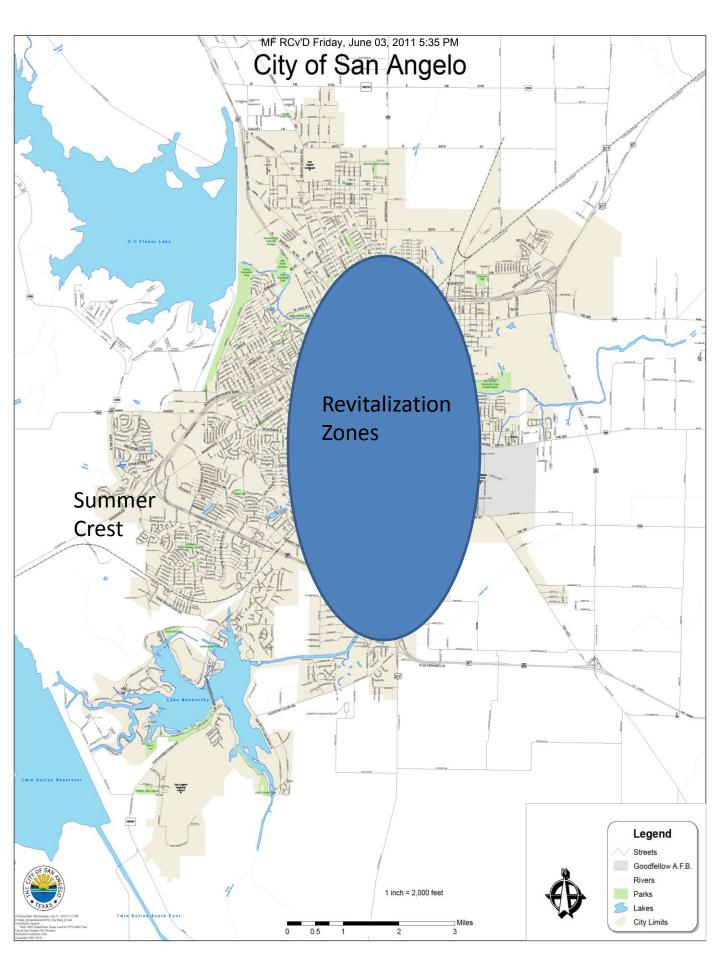
Sincerely,

Robert Salas

Director

Neighborhood and Family Services Department





SUMMER CREST SENIORS, LP 5307 East Mockingbird Lane, Suite 1010 Dallas, Texas 75206 817.742.1851

June 10, 2011

Ms. Robbye Meyer
Director, Multifamily Finance Production Division
Texas Department of Housing and Community Affairs
PO Box 13941
Austin, TX 78711

RE: Response to Challenge to 11237 Summer Crest Senior Development

Dear Ms. Meyer:

This letter is in response to the challenge presented by Mr. Robert Salas with the City of San Angelo regarding the 3 points awarded to application 11237 Summer Crest Senior Development for "The Development is New Construction and is proposed to be located in an area that is part of a Community Revitalization Plan."

Mr. Salas claims that the Summer Crest Development is not located within the City of San Angelo's targeted revitalization area. This is correct. However, points for this scoring item do not state that the development must be located within the targeted revitalization area—the scoring item states that the development is "proposed to be located in an area that is part of a Community Revitalization Plan." This is not the same thing.

First, we believe that the City of San Angelo Consolidated Plan meets the definition of "Community Revitalization Plan" because (a) the plan was approved by the governing body and (b) the plan targets specific geographic areas for revitalization and the development of residential developments. Documentation regarding both of these points was provided to TDHCA.

Second, the scoring item states that the development is "proposed to be located in an area that is part of a Community Revitalization Plan." The City of San Angelo Consolidated Plan meets the definition of Community Revitalization Plan. The Plan covers the revitalization target areas as well as all areas within the city limits. Because the plan covers all of the city limits and the Summer Crest development is located within the city limits, we believe that it complies with the language of the QAP that says "located in an area that is part of a Community Revitalization Plan." The QAP language does not say that the site needs to be within a "target area," only that the site is within "an area that is part of" the plan. Because the development is located within the city limits of San Angelo and that area is part of the Plan, we believe that this application is eligible for points under this scoring item.

It is important to note that language regarding specific target areas was found in the 2010 QAP and was removed in the 2011 QAP; therefore, we believe that our interpretation of the QAP is consistent with the Department's intent regarding this matter. The 2011 QAP specifically changed with regard to Community Revitalization Plans and removed previous requirements that the development be in a target area. See language from the 2010 QAP below.

#### 2010 QAP Language

Evidence of the Community Revitalization Plan (such evidence must include an ordinance, resolution, or otherwise recorded documentation of a vote taken by the local elected Governing Body specifically adopting the Community Revitalization Plan) and a letter from the chief executive officer or other local official with appropriate jurisdiction of the local Governing Body stating that the Development Site is located within the targeted development areas outlined in the Community Revitalization Plan must be submitted

TDHCA staff contacted us about this scoring item during the supervisory scoring review. These emails are attached. Staff also agreed with our interpretation during the supervisory scoring review and points for this scoring item were awarded in the final scoring notice. In summary, based on the language of the QAP, we believe that this application is eligible for points under this scoring item.

Thank you for your attention to this matter. Please contact me with any questions.

Sincerely,

Chuck Hammonds

mer Hannerd o

From: Raquel Morales [mailto:raquel.morales@tdhca.state.tx.us]

**Sent:** Tuesday, May 24, 2011 9:29 AM

To: Christina Schwartz

Subject: RE: 11237, Summercrest Senior Development

Thanks Christina, I think after I read and reviewed the consolidated plan in more detail I got to the points. Just for future reference with this particular item, what we look for in determining whether any published document, such as a consolidated plan, qualifies for these points is that it meet our definition of Community Revitalization Plan. The Consolidated Plan for San Angelo does have specific target areas which you confirm in your email below the proposed development is not a part of. However, given that the City's Plan includes several objectives that is targeted to the entire City versus in the targeted areas, I got comfortable with awarding these points on that basis.

Thanks for the response.

#### **Raquel Morales**

9% Housing Tax Credit Administrator

Texas Department of Housing and Community Affairs

221 E. 11th Street | Austin, TX 78701

Office: 512.475.1676

Fax: 512.475.0764

From: Christina Schwartz [mailto: CSchwartz@integratedreg.com]

Sent: Tuesday, May 24, 2011 9:15 AM

To: 'Raquel Morales'

Subject: RE: 11237, Summercrest Senior Development

Hello Raquel,

The property is not located on the map that you attached. I have attached another map from the Consolidated Plan that has the site identified. The map shows that the site is located within the city limits of San Angelo. The Consolidated Plan covers all areas within the city limits of San Angelo, not just the "target areas" on the map that you originally attached. The language from the QAP says that

"The Development is New Construction and is proposed to be located in an area that is part of a Community Revitalization Plan."

Because the Community Revitalization Plan covers both the target areas and all areas within the city limits, we believe that it complies with the language of the QAP that says "located in an area that is part of a Community Revitalization Plan." The QAP language does not say that the site needs to be within a "target area," only that the site is within "an area that is part of" the plan. Because the development is located within the city limits of San Angelo and that area is part of the Plan, we believe that this application is eligible for points under this scoring item.

It is important to note that language regarding specific target areas was removed in the 2011 QAP and we believe that our interpretation of the QAP is consistent with the Department's intent regarding this matter. As you can see, the 2011 QAP specifically changed with regard to Community Revitalization Plans and removed previous requirements that the development be in a target area. See language from the 2010 QAP below.

#### 2010 QAP Language

Evidence of the Community Revitalization Plan (such evidence must include an ordinance, resolution, or otherwise recorded documentation of a vote taken by the local elected Governing Body specifically adopting the Community Revitalization Plan) and a letter from the chief executive officer or other local official with appropriate jurisdiction of the local Governing Body stating that the Development Site is located within the targeted development areas outlined in the Community Revitalization Plan must be submitted

Please confirm receipt and let me know if you have any additional questions.

Best regards,

**Christina Schwartz** 

**Development Assistant** 

3110 West Southlake Boulevard, Suite 120

Southlake, Texas 76092

#### 817.742.1851 x 15

#### 817.742.1852 fax

From: Raquel Morales [mailto:raquel.morales@tdhca.state.tx.us]

**Sent:** Thursday, May 19, 2011 4:48 PM

To: chammon@southbayltd.com

Cc: Christina Schwartz

Subject: 11237, Summercrest Senior Development

Importance: High

Mr. Hammonds,

I'm performing a supervisory review of your application and have a question regarding your point selection made under V4,T13 – Community Revitalization for the above referenced development. I've reviewed the consolidated plan for the City of San Angelo provided within the application and would appreciate your clarification on where exactly the development is located in relation to the targeted areas referenced in the plan. Can you please identify the location of the proposed development on the attached map that I was able to locate on the City of San Angelo's website and return to me at your earliest convenience?

Thank you for your help and if you have any questions please feel free to give me a call.

#### **Raquel Morales**

9% Housing Tax Credit Administrator

Texas Department of Housing and Community Affairs

221 E. 11th Street | Austin, TX 78701

Office: <u>512.475.1676</u>

Fax: 512.475.0764



100 Congress, Suite 300 Austin, TX 78701 Telephone: 512-305-4700 Fax: 512-305-4800 www.lockelord.com

Cynthia L. Bast Direct Telephone: 512-305-4707 Direct Fax: 512-391-4707 cbast@lockelord.com

June 14, 2011

#### VIA EMAIL

Ms. Raquel Morales Texas Department of Housing and Community Affairs 221 East 11th Street Austin, Texas 78701-2410

Re: Park Hudson, TDHCA No. 11241 (the "Application")

Dear Raquel:

We represent the housing tax credit applicant for Merritt Bryan Station Senior Village, TDHCA No. 11169 in Urban Region 8 (the "Client"). Contact information for the Client is as follows:

Colby Denison 3701 North Lamar Suite 206 Austin, TX 78705 (512) 732-1276 (fax) colby@denisondevelopment.com

On behalf of the Client, and in accordance with Section 49.10(e) of the Qualified Allocation Plan, we present the following questions or concerns about the scoring for Quantifiable Community Participation in the Application referenced above. Capitalized terms used but not defined in this letter will have the meanings given them in the Qualified Allocation Plan.

Maximum points were awarded for a letter of support from the Park Hudson Property Owners Association, Inc. (the "Association"). Our Client questions that award, given the following:

1. <u>Inconsistent Information as to the Boundaries of the Association</u>. The Bylaws for the Association refer to a 50.25 acre tract and "such additional lands that subsequently become subject to the Park Hudson Protective Covenants." The Bylaws refer to an Exhibit A attachment that would provide a legal description of the 50.25 acres. However, that attachment is not provided in the Applicant's submission. Moreover, the Park Hudson Protective Covenants (the "Covenants") refer to a 48.37 acre tract. The copy of the Covenants provided by the Applicant

Ms. Raquel Morales June 14, 2011 Page 2

is missing page 9 and one of more pages following page 10, including the signature page. Taken together, it is clear that the Association relates to only that land restricted by the Covenants.

Yet, the Association claims its boundaries encompass almost 352 acres. There is no documentation that the Covenants were expanded to include the additional acreage. Such documentation should be filed in the real property records. If the land was properly added, did the addition occur prior to applicable TDHCA deadlines? Were all required notices given to the land owners of the additional acres?

In order to establish that the Development site is within the boundaries of the Association, the Association needs to submit either: (i) evidence that the site is in the 48.37 acre tract described in the Covenants or (ii) evidence that the Covenants were expanded to include the additional acreage prior to applicable TDHCA deadlines. That is the only way the Association can include the proposed Development.

- 2. <u>Single Family Use is Inconsistent with the Park Hudson Restrictive Covenants.</u> The Covenants indicate an intent for the restricted property to be a "first-class, multi-use commercial development." To this end, single family residences are <u>not</u> permitted in the uses described in Section 2 of the Covenants. It is acknowledged that the master developer, acting as the Administrator of the Covenants, can expressly approve another use. However, there is no evidence that the master developer has done so. It is simply inconsistent that the Association would be classified as a Neighborhood Organization when single family residences are not included as a permitted use in the fundamental legal documentation.
- 3. <u>Association is not a Neighborhood Organization</u>. Presumably, the Association was formed under the authority of the Covenants in Section 14. Note that the Covenants say that the Association may be formed "for the <u>sole</u> purpose of enforcing and administering these Protective Covenants" (emphasis added). If the purpose of the Association is only to enforce the Covenants, does it really qualify as a Neighborhood Organization? A Neighborhood Organization is defined as:

an organization of persons living near one another within the organization's defined boundaries that contain the proposed Development Site and that has a primary purpose of working to maintain or improve the general welfare of the neighborhood.

How is the Association working for the welfare of the neighborhood when its sole authorized purpose is to enforce the Covenants?

4. <u>No Ability to Participate</u>. The QAP provides that "a Neighborhood Organization must take reasonable measures to provide notice to persons eligible to join or participate in the affairs of the organization of that right." According to the Bylaws of the Association, anyone who owns land subject to the Covenants is a member of the Association. However, these members have no rights to participate in the Association. The business of the Association is conducted by its board of directors, but the members currently have no right to elect those directors. The board of directors is elected solely by the master developer that is serving as the Administrator under the Covenants. Because the board of directors has all operational authority, only the

Ms. Raquel Morales June 14, 2011 Page 3

master developer has a voice at this time. The members will not have a voice until the master developer sells off all of its ownership of the land restricted by the Covenants.

The Association asserts that the owners of single family residences within the 352 acres are also members of the Park Meadow Homeowners Association or the Park Village Homeowners Association and that these two homeowners associations are members of the Association. Since membership in the Association is limited to owners of real property, do the homeowners associations own property that qualifies them to be members of the Association? It seems the single family homeowners would have their primary voice through these two homeowners associations. Yet, there is no mechanism evident in the organizational documents for the Association whereby the homeowners associations can coordinate with the Association or otherwise represent the will of the homeowners.

Finally, the Association did not notify its members of the intent to support the Park Hudson Development until after the master developer had submitted the letter of support and after the Association received a notice of deficiency from TDHCA that inquired about resident participation. The letter to members, dated March 14, indicates that the Association is informing the members of the support for the Development and seeking any input for the first time. The QAP provides:

While not required, the organization is encouraged to hold a meeting to which all the members of the organization are invited to consider whether the organization should support, oppose, or be neutral on the proposed Development, and to have the membership vote on whether the organization should support, oppose, or be neutral on the proposed Development.

and

A Neighborhood Organization must take reasonable measures to provide notice to persons eligible to join or participate in the affairs of the organization of that right. Examples of reasonable measure would be giving notice in a newsletter distributed where residents will likely see them; posting notice (in compliance with local signage requirements); or distribution flyers.

The Association's failure to seek advance input from the homeowners reiterates the point that the Association is not a Neighborhood Organization, created for the benefit of the neighbors within a neighborhood. Rather, it is organized for the purpose of commercial development and controlled by one party, the master developer.

In conclusion, it seems the Association is trying to take what is a master association for commercial development and turn it into a Neighborhood Organization to benefit the Park Hudson Application. While our Client appreciates that the master developer and surrounding commercial property owners may very well want to support this Development, the Association does not have the qualities of a Neighborhood Organization to qualify for these particular points in the Application Round.

Ms. Raquel Morales June 14, 2011 Page 4

We appreciate the opportunity to present this information and trust that TDHCA will consider it as appropriate in the allocation process.

Sincerely,

Cynthia L. Bast

cc: Robbye Meyer Colby Denison June 22, 2011

RE: Park Hudson, TDHCA No. 11241

Response to complaint regarding the Park Hudson Property Owners Association

Ms. Cline,

Please understand that I have never been involved with the State of Texas Tax Credit Housing Program before, so I have very little knowledge as to how this program works.

With that said, the Park Hudson Subdivision, Bryan, Texas, that is in question, is a mixed use development that is planned for both commercial & residential properties. There have been some ±17 amendments over time affecting the property owners association documents, all recorded in the official records of the county clerk office at the Brazos county courthouse that should satisfy any concerns your complainant has. The complaint only referenced one document filed approximately eleven years ago.

It appears that the complaint is from a very sophisticated law firm that very likely understands how large mixed use development is done and how association documents are amended as the development process continues. For whatever reason, they failed to provide you with all the facts and information.

So in conclusion, I stand by you, your review and approval conclusions and ask that before your give any further consideration to this complaint, to please make it incumbent upon the complainant to provide you with fair, honest and complete findings.

#### RESPONSE:

1. Inconsistent information as to the Boundaries of the Association.

The Park Hudson Subdivision is a mixed use development. There have been some ±17 amendments affecting the original filed documents of record.

The documents affecting the property in question are recorded in Volume 8826, page 220 of the official records of Brazos County, Texas on October 3, 2008.

2. Single Family Use is Inconsistent with the Park Hudson Restrictive Covenants.

Again, Park Hudson is a master planned, mixed use development including commercial, residential and parkland. There are 2 major residential neighborhoods that are a large component of the Park Hudson Subdivision; Park Meadow & Park Village. Both of these were provided in the narrative in response to your "Deficiency Letter".

The covenants were amended for Park Meadow according to volume 3972, page 263 of the official records for Brazos County Texas on October 31, 2000 and Park Village according to volume 7047 page 219 of the official records for Brazos County, Texas on November 16, 2005.

#### 3. Association is not a Neighborhood Organization.

The Park Hudson Property Owners Association's main purpose is the same as every property owners or homeowners association. That purpose is to protect, preserve and enhance the value of all property owners and to enforce covenants and provide for common area maintenance. Through this, we maintain the general welfare of the neighborhood. Every property owner in the Park Hudson Subdivision pays assessments to the PHPOA for the purposes stated.

#### 4. No Ability to Participate.

- a) In every amendment to the association documents it is clearly stated and made a part of the official records of Brazos County that any property (whether single family, multifamily, or commercial) within the Park Hudson Subdivision is a member of the PHPOA. Purchasers of land within the association's boundaries are notified of such.
- b) There are two homeowners associations within PHPOA, Park Meadow Homeowners Association and Park Village Homeowners Association. The HOAs inform the residents about the PHPOA and then they work with the PHPOA. Properties not within the HOAs work with the PHPOA directly. Each property pays dues to the PHPOA and has knowledge of the PHPOA.
- c) As stated in the complaint there was a letter sent out to every property owner and homeowners association on March 14, 2011. It should be noted that this letter was a **follow up** notification to the decision made by the POA Board regarding supporting the new multifamily development. This was a very extensive document of which a copy was forwarded to you. This letter included a contact for the association, the developer and the TDHCA. Any property owner, homeowner or interested Citizen was given multiple contacts to if they were interested in seeking further information from the developer or the Department

As noted by the complainant, there are no specific requirements that there be a public hearing for the organization to come to a decision. But there were several forums in which the POA and its members were able to hear more about the proposed development. Specifically:

- a) There was a City of Bryan Workshop Council meeting held on March 8<sup>th</sup> in a **public forum**, with public participation, to discuss all tax credit applications within the City of Bryan.
- b) There was a Special Called City of Bryan Council Meeting called on March 24, 2011 with public participation. The sole agenda item to discuss, in a public forum, was pending tax credit applications within the City of Bryan. The City of Bryan reviewed all applications and endorsed 2 projects by ordinance. The Park Hudson, TDHCA No. 11241, received an endorsement by the City Council of Bryan.

We are a legitimate property owners association that has been in existence for many years. We answered the TDHCA's questions and received a notice that points were awarded for our letter of support. We believe we met the requirements of the Tax Credit Housing Program. Please let me know if you have other questions.

# 08-15-11P12:41 RCVU

# ANSON PARK III LIMITED PARTNERSHIP

8455 Lyndon Lane Austin, TX 78729 Office (512) 249-6240 Fax (512) 249-6660

June 14, 2011

Mr. Tom Gouris, Deputy
Executive Director
Texas Department of Housing and
Community Affairs
221 East 11<sup>th</sup> Street
Austin, TX 78701

RECEIVED

TOLLE 15,2011

DEPUTY ED.

Re: Challenge of Applications #11245, 11246 and 11248

Dear Mr. Gouris:

We hereby challenge the determination that applications #11245, 11246 and 11248 are not subject as a group to the \$2,000,000 credit limitation under Section 49.5(b) of the 2011 QAP. Further, we contend that all three applications should be terminated under Section 49.4(b)(1) of the 2011 QAP.

In support of our challenge, enclosed please find the following:

- A cover memo detailing the facts and documentation that supports our challenge.
- 2. A filing with the Florida Secretary of State filed 3/25/11 detailing the managers of Pinnacle Housing Group, LLC.
- 3. A filing with the Florida Secretary of State filed 2/22/10 detailing the managers of Pinnacle Housing Group, LLC.
- A copy from a Florida tax credit application that shows the Officers/Managers/Members Of Pinnacle Housing Group, LLC.
- Pertinent pages from application #11245.
- Pertinent pages from application #11246.
- Pertinent pages from application #11248.
- Pertinent pages from application #11246 QCP submission.
- 9. Pertinent pages from application #11248 QCP submission.
- Pertinent pages from the records of the Florida Secretary of State showing that the names of the managing GPs for each application were changed in February 2011 to remove any references to PHG (Pinnacle Housing Group).

Based upon the facts in this challenge, we respectfully request that applications #11245, 11246 and 11248 be terminated.

Thank you for your consideration. If you have any questions, please contact us.

Sincerely,

General Partner

#### Questions

- 1. Did Pinnacle Housing Group, LLC attempt to violate the \$2 Million credit limit in QAP Section 49.5(b)? See pages 11 and 12 of 2011 QAP.
- 2. Should all of the applications filed by principals of Pinnacle Housing Group, LLC be terminated under QAP Section 49.4(b)(1) for the provision of negligent material misrepresentation? See page 8 of 2011 QAP.

#### **Facts**

- 1. Pinnacle Housing Group, LLC (PHG) is a Developer of affordable housing based in Miami, Florida. Per the attached annual reports filed with the State of Florida on 2/22/10 and 3/25/11, the members of PHG are Louis Wolfson III, Michael D. Wohl, Mitchell M. Friedman and David O. Deutch. All four are also officers of PHG per the attached exhibit from an application filed by PHG with the Florida Housing Finance Corporation.
- 2. Per application #11245, Michael D. Wohl filed an application with TDHCA as a separate owner of an LLC and as a developer separate and apart from PHG. In particular, the Applicant Credit Limit Documentation and Certification does not show any of the other members of PHG as Related Parties and/or Affiliates. The application has many instances where it references PHG, such as the email address for Michael Wohl, the fact that the managing member of the GP of the Applicant is David O. Deutch, and the GP's official mailing address is the offices of PHG. Also, in their application to CAHFC for local government contribution, it categorically states that Michael Wohl is a partner in PHG.
- 3. Per application #11246, Louis Wolfson III filed an application with TDHCA as a separate owner of an LLC and as a developer separate and apart from PHG. In particular, the Applicant Credit Limit Documentation and Certification does not show any of the other members of PHG as Related Parties and/or Affiliates. The application has many instances where it references PHG, such as the email address for Louis Wolfson III, the fact that the managing member of the GP of the Applicant is David O. Deutch, and the GP's official mailing address is the offices of PHG. Also, in their application to CAHFC for local government contribution, it categorically states that Louis Wolfson III is a partner in PHG.
- 4. Per application #11248, Mitchell Friedman filed an application with TDHCA as a separate owner of an LLC and as a developer separate and apart from PHG. In particular, the Applicant Credit Limit Documentation and Certification does not show any of the other members of PHG as Related Parties and/or Affiliates. The application has many instances where it references PHG, such as the email address for Mitchell Friedman, the fact that the managing member of the GP of the Applicant is David O. Deutch, and the GP's official mailing address is the offices of PHG.
- 5. Please note the following in the pertinent pages attached from QCP submission #11246: on the sign-in sheet, Lisa Stephens is identified by her email as being part of PHG; the meeting minutes identify Lisa Stephens as being with Tylor Grand Development, the "separate" developer of the property that is the subject of the application; and the minutes document that the principal of Tylor Grand was involved with one application in 2010 that was awarded funding (Pinnacle at North Chase, which was owned and developed by PHG).

6. Please note the following in the pertinent pages attached from QCP submission #11248: on the sign-in sheet, Lisa Stephens is identified by her email as being part of PHG; she is signed-in as "Pinnacle and Singing Oak"; and the meeting minutes identify Lisa Stephens as being with Singing Oaks Development, the "separate" developer of the property that is the subject of the application.

#### Discussion

- 1. Section 49.5(b) of the QAP states that "The Department shall not allocate more than \$2 million of tax credits to any Applicant, Developer, Related Party, Affiliate, or Guarantor...". It also states that "All entities that share a Principal are Affiliates."
- 2. Principals are defined by TDHCA as "In the case of:...limited liability companies, Principals include...any officer authorized to act on behalf of the limited liability company."
- 3. Related Party is defined by TDHCA as "(B) Nothing in this definition is intended to constitute the Department's determination as to what relationship might cause entities to be considered "related" for various purposes...". Therefore, TDHCA has great latitude in determining if two parties are related based upon the facts and circumstances.
- 4. By their filing for PHG on 3/25/11, Wohl, Wolfson and Friedman have attested that they operate together as one development company. They are trying to say that they are separate in Texas, yet they are co-owners and co-developers of a property that won HTC in Texas in 2010.
- 5. By their changing of the names on the managing GP of each Applicant in February 2011 it appears that this was a planned action on the part of Wohl, Wolfson and Friedman. Please note that the original names of the managing GPs all made reference to PHG.

#### **Conclusions**

- 1. All of Michael Wohl, Louis Wolfson III and Mitchell Friedman are Principals of PHG under the definitions promulgated by TDHCA. Therefore, they are all Affiliates and are collectively subject to the \$2 million limitation and that should have been disclosed in applications 11245, 11246 and 11248.
- 2. The facts and circumstances dictate that Wohl, Wolfson and Friedman operate as one development company and that they are Related Parties. Therefore, they are collectively subject to the \$2 million limitation and that should have been disclosed in applications 11245, 11246 and 11248.
- 3. All three took positive steps to disguise their Affiliation and that they were Related Parties by using different mailing addresses in their Applications and by changing the names of the managing GPs to remove any reference to PHG. That at least rises to the level of negligent material misrepresentation, and all three applications should be terminated.



2011 Multifamily Uniform Application Certification Mailing Address: P.O. Box 13941, Austin, TX 78711-3941 Physical Address: 221 East 11th Street, Austin, TX 78701

	Physical Address:	ZZI Enst 11th Street, Au	stin, TX 78701	
Development Nan	ner Bar T Apartments	Charles,	Development City: Longviou	
read and understand Obligations, as well document, including	I the 2011 Qualified Allocation Plan, as IRC Section 42. By signing this do- all supporting materials, are true and co	and in particular underst current, Applicant is affirm precet under penalty of Char	onumunity Affairs. The Applicant affirms that the ands the requirements under §49.12(a), Adhere ing that all statements and representations made not 37 of the Texas Penal Code titled Petjury and ENAL CODE ANN. §§37.01 et seq. (VERNON 2)	enco to in this d Other
19:	Signature of Applicant		chael Wohl 2/22- Inted Name Date	111
STATE OF: COUNTY OF:	Mondo			
whose name is signed	Notary Public in and for said County one do the foregoing statement, and who is not of this statement, executed the same	known to be one in the sar	ne, has acknowledged before me on this date, tha	t being
GIVEN UNI	DER MY HAND AND SEAL OF OFFIC	B this	12 day of Paber ary 2011	
(Scal)		(3)	Notary Diblic Signature	
(4	PARY PUBLIC STATE OF FLORIDA Lisa M. Gonzalvo Commission # EE040668 Expires: NOV 08, 2014 DED THRU ATLANTIC BONDING CO., INC.	Notary Public, State of County of My commission expires:	Miami Soll	

	a in Albert	Volume	i, Tabeliji (*	
		PART A. ACTIVI	ITY OVERVIEW	····
1. Multifamily Rental Deve	lopment Name and Locat	ion		
Development Name:	Bar T Apartments			Region: 4
Address:	NW Quadrant of Bill C	wens and Heather		
City:	Longview	County:	Gregg	ZIP: 75604
If a Pre-Application was su	ubmitted, enter TDHCA ass	igned Development n	umber: 1	1245
2. Target Population (Select	by Placing a "x"):		3. Construction Type	(Select Only One by Placing a "x"):
X General		e Housing	X New Construction	
Blderly			Rehabilitation	· ·
Biderry				Single Room Occupancy
İ			Reconstruction	
	<del></del>			
		PART B. APPLICAN		
-		erson who is responsi	ble for Application and con	tract administration. This primary contact will not
be the consultant or the end se				
1. Applicant Contact Inform Applicant Logal Name:	Bar T. Apartments, LLC			
	Michael Wohl			
Applicant Contact Name:				
Mailing Address:	1921 Abbey Road		Obstant PI	72. 22416.0000
City:	West Palm Beach (561) 627-2820	r (5(1) (27 2)	State: FL.	Zip: 33415-0000
Phone:	(301) 027-2820	Fax: (561) 627-32	zno Email: m	wohl@pinnaclehousing.com
IfA	pplicant's " <i>Physical Addres</i>	s" is different from the	e " <i>Mailing Address</i> ," provid	le physical address below:
Physical Address:	N/A			
City:			State:	Zip:
2nd Contact Name:	Alyssa Carpenter			
Phone:	(512) 789-1295	Fax: (512) 233-22	269 Email: <u>a</u> j	carpen@gmall.com
2. Applicant Legal Descript	ion			
ls Applicant Legally forme Legal form of Applicant is			oility Company	
1			onity Company	
Other Designation (select a	iii tnat appiy);	N/A	· · · · · · · · · · · · · · · · · · ·	
		N/A		
Applicant is in good standi	ng with the Secretary of St	ate? Yes	State Filing #: to	be formed
3. Application Technical Ass				
			building training for their o	organization in completing this Application
,	h this Application is being	made?	nu.	yes
If "Yes" it was sponsored b				
If "Other Sponsor" provide				
The activity was:	Workshop			
If "Other" describe activity	· · · · · · · · · · · · · · · · · · ·	<u></u>	<del></del>	
Was a Consultant or Admir			Yes	
If "Yes" provide Consultan		S2A Development Cor	***************************************	
Phone;	(512) 698-3369	Fax: (512) 233-22	269 Email: <u>s</u> a	rah@s2adevelopment.com

### Volume 1 Tab 4 Part B FINANCING PLAN Bar T Apartments

#### **Construction Loan**

The partnership will obtain a loan in the amount of \$2,085,823 through Wells Fargo for the construction of the improvements. The interest rate was calculated at 7.5%. The construction lender will have first lien on the land and the improvements. The letter confirming this is combined with the permanent lending letter and is included in the application.

#### Equity

Equity will be advanced from Wells Fargo in the estimated amount of \$11,027,567 with 80% of this amount projected to be disbursed during the construction phase. The exact amount may be adjusted based on adjusters to be defined in the partnership agreement. The syndication proceeds are to be based on \$0.79 per dollar of tax credits and a projected tax credit allocation of \$1,396,034. This letter of intent has been received and is enclosed in the application.

#### Permanent Loan

A permanent mortgage loan will be obtained through Wells Fargo. The amount of the loan will be \$2,341,588. The interest rate is 7.5%. This rate will not be locked until closing. Payments are based on a 30-year amortization and a term of 18 years. The developer has received conditional approval for this loan and the letter is enclosed in the application.

#### Other

The developer has applied to Capital Area Housing Finance Corporation for a loan in the amount of \$525,000. The terms are to be determined but will conform to all TDHCA standards, per the QAP. These funds are intended as interim financing. A letter of commitment is attached to this application and also included in Volume 4.

Adam Rubin will provide an interim loan in the amount of \$320,000 or 2% of the development costs. These funds will be used for pre development expenses and are intended to qualify as 2% of the total development cost. Terms are to be determined if an award of Tax Credits is received but they will confirm to all TDHCA guidelines per the QAP.

Finally, in the event that sources will not be adequate to cover all anticipated costs, the developer has committed to defer a portion of the developer fee. These funds will be structured as a cash-flow loan to the project, at the Applicable Federal Rate. Currently, this amount is projected at \$62,602 and can be paid back from cash flow within the first fifteen years of the project.

Wells Fargo Community Lending and Investment 301 South College Street Charlotte, NC 28268-5640 704.374.3468



# WELLS FARGO PRELIMINARY LOAN COMMITMENT AGREEMENT FOR CONSTRUCTION AND PERMANENT FINANCING

February 22, 2011

Mr. Michael D. Wohl Bar T Apartments, LLC 1921 Abbey Road. West Palm Bench, FL 33415

Ra:

Bar T Apartments-116 units Longview, Gregg County, Texas

Dear Mr. Wohl:

We are pleased to advise you that, on or before the date set forth above, we have preliminarily approved a construction and permanent loan for the above referenced development. This preliminary commitment is made based upon the financial information and projections provided to us in support of your loan application, and under the following terms and conditions:

Borrower:

Bar T. Apartments, LLC, a Florida limited liability company.

Guaranty:

The unconditional joint and several guaranty of payment and performance of the construction Ioan and permanent Ioan (described below) by by Michael D. Wohl, Bar T Region 4 Holding, LLC and any such other entity/individual deemed appropriate following Wells Fargo due diligence review. The permanent Ioan (described below) is non-

récourse.

Loan Amount:

Construction - \$2,085,823 Permanent - \$2,341,588 February 22, 2011 Page 2 of 4

Interest Rate:

Construction

- LIBOR plus 500 basis points with a floor of 7.50%

Permanent

and a rate fixed at closing.

- 10-year treasury plus 150 basis points with a floor of 7.50% and a rate fixed at closing.

The construction debt was underwritten at 7.50% interest. The permanent debt was underwritten at 7.50% interest. Actual rate may be negotiated by the payment of additional points set at closing.

Repayable:

Construction

Interest only payable monthly.

Permanent

- Principal and interest payable monthly

Term:

Construction

- 24 months

Permanent

18 years

Amortization

30 years

Commitment Fee:

1.0% of the Construction loan payable at closing.

1.0% of the Permanent loan payable at closing.

Security

Construction and Permanent - A first mortgage lien on the above

proposed development.

Conditions to Funding Construction Loans:

Successful award and allocation of annual low income housing tax

credits from the TDHCA.

Complete plans and specifications.

Firm cost estimates with Wells Fargo's independent analysis.

Appraisal acceptable to Wells Fargo

Soils analysis and environmental report acceptable to Wells Fargo

The general contractor and the construction contract shall be subject to

approval by Wells Pargo.

Such other conditions which are customary and reasonable for a loan of

this nature and annount

February 22, 2011 Page 3 of 4

#### Conditions to Funding Permanent Loan:

Construction of the project is 100% complete.

Property has reached stabilized occupancy for at least 90 days.

All certificates of occupancy have been issued and remain in effect.

A final allocation of love-income housing tax credits has been received.

Such other conditions which are customary and reasonable for a loan of this nature and amount

All third-party beneficiary rights are expressly negated. No person who is not a party to this preliminary commitment shall have or enjoy any rights under this letter. No change, amendment or modification of this preliminary commitment shall be valid unless made in writing, addressed to the Borrower and signed by a duly authorized officer of Wells Forge.

Each development financed by Bank must have an appropriate amount of financial liquidity and net worth, in the Bank's opinion, to cure potential deficiencies and/or short falls. The Bank has reviewed the Applicant's financial position and credit worthiness. Bank has determined that based on information provided by the Applicant, the Applicant has a net worth of at least \$1,000,000 which meets the applicable net worth standards that the Bank would require in connection with the proposed Development.

By executing this letter, the Applicant agrees (a) to indemnify and hold harmless Bank and its affiliates and their respective officers, directors, employees, advisors, and agents from and against any and all losses, claims, damages and liabilities to which any such indemnified person may become subject arising out of or in connection with its issuance of this letter, and to reimburse each indemnified person upon demand for any legal or other expenses incurred in connection with investigating or defending any of the foregoing.

This commitment will expire on December 31, 2011 if not extended by Weils Fargo.

Wells Bargo Wishes to thank you for the apportunity to provide financing for the development,

and we look forward to closing this transaction.

Sincerely,

J. Frederick Davis, III Managing Director

Signatures continued on following page.

February 22, 2011 Page 4 of 4

Agreed and Accepted this Day:
By: Bar T Apartments, LLC
By: Bar T Region 4 Holdings, LLC, a Florida limited Rability company as its Managing Member

Name: Michael D. Wohl

Title: Member

Date: 2 26 2016

Electronic Filing Cover Sheet

Note: Please print this page and use it as a cover sheet. Type the fax audit number (shown below) on the top and bottom of all pages of the document.

Division of Corporations

(((H10000273241 3)))



H100002792413ABCU

		da ibras arendam ( pan madapam) a fra a arenda da c	
To:			DEC 22 201
	Division of Co	rporations	200 2 201
	Fax Number	: (850)617-6383	Party of the
_			EXAMINAR WEISSLER ALHADEFF
From:			
	Account Name	: STEARNS WEAVER MILLE	r veissler alhadeff í si
	Account Number	: I20060000135	
	Phone	: (305)789-3200	
	Fax Number	: (305)789~3395	

FLORIDA LIMITED LIABILITY CO.

RECEIVED

10 DEC 21 AM 10: 44

SECASTARY OF STATE
ALLAHASSEE. FLORIDA

Certificate of Status	1
Certified Copy	1
Page Count	02
Estimated Charge	\$160.00

PHG TX REGION 4, LLC

Electronic Filing Menu

Email Address

Corporate Filing Menu

Help

FILE B

# ARTICLES OF ORGANIZATION OF PHG TX REGION 4, LLC

The undersigned, for the purpose of forming a limited liability company under the Florida Limited Liability Company Act, Florida Statutes Chapter 608, as amended, hereby makes, acknowledges and files the following Articles of Organization.

#### ARTICLE I - NAME

The name of the limited liability company is PHG TX Region 4, LLC (the "Company").

#### **ARTICLE II - ADDRESS**

The mailing address and street address of the principal office of the Company is 9400 S. Dadeland Boulevard, Suite 100, Mlarni, Florida 33156.

#### ARTICLE III - DURATION

The period of duration for the Company shall be perpetual.

#### ARTICLE IV - REGISTERED OFFICE AND AGENT AND ADDRESS

The name and street address of the registered agent of the Company in the State of Florida are:

<u>Name</u>

<u>Address</u>

Brian J. McDonough

2200 Museum Tower 150 West Flagter Street Miami, Florida 33130

IN WITNESS WHEREOF, the undersigned has made and subscribed these Articles of Organization for the foregoing uses and purposes this 21 day of December 2010.

Brian J. McDonough Authorized Representative

HII: 06

#### REGISTERED AGENT'S ACCEPTANCE

Having been named as registered agent and to accept service of process for PHG TX Region 4, LLC at the place designated in this certificate, the undersigned hereby accepts the appointment as registered agent and agrees to act in this capacity. The undersigned further agrees to comply with the provisions of all statutes relating to the proper and complete performance of his duties, and is familiar with and accepts the obligations of his position as registered agent as provided for in Chapter 608, Florida Statutes.

Brian J. McDonough, Registered Agent

# Florida Department of State

Division of Corporations Electronic Filing Cover Sheet

Note: Please print this page and use it as a cover sheet. Type the fax audit number (shown below) on the top and bottom of all pages of the document.

(((H11000040344 3)))



H110000403443ABCR

Note: DO NOT hit the REFRESH/RELOAD button on your browser from this page:

Doing so will generate another cover sheet.

To:

Division of Corporations

EBX Mumper

: (850) 617-6383

From:

ACCOUNT Name : STEARNS WEAVER MILLER WEISSLER ALHADEFF & SITTERSON

Account Number : I20060000135 Phone : (305)789-3200

Phone : (305)789-3200 Fax Number : (305)789-3395

\*\*Enter the email address for this business entity to be used for future annual report mailings. Enter only one email address please.\*\*

mail Address:

## LLC AMND/RESTATE/CORRECT OR M/MG RESIGN PHG TX REGION 4, LLC

RECEIVED

11 FEB 15 PH 12: 36
SECRETARY OF STATE

14 LA HASSEE, FLORING

Certificate of Status	0
Certified Copy	1
Page Count	01
Estimated Charge	\$55.00

e Pi<del>nney Mindelpinana</del>sy <del>ap</del>

Electronic Filing Menu

Corporate Filing Menu

Help

B. BOSTICK

FEB 1 6 2011

**EXAMINER** 

https://efile.sunbiz.org/scripts/efilcovr.exe

#### ARTICLES OF AMENDMENT TO ARTICLES OF ORGANIZATION OF PHG TX REGION 4, LLC

- 1. The Articles of Organization of PHG TX Region 4, LLC, a Florida limited liability company, were filed on December 21, 2010 and assigned document number L10000130349.
  - 2. This amendment is submitted to amend the following:

#### **ARTICLE I - NAME**

The name of the limited liability company is Bar T Region 4 Holding, LLC.

IN WITNESS WHEREOF, the undersigned has executed these Articles of Amendment as of the 16 day of February 2011.

Brian J. McDonough

Authorized Representative

S AH 9: 00 CY OF STATE

#734850 v1

## 2011 LIMITED LIABILITY COMPANY ANNUAL REPORT

DOCUMENT# L10000130349

Entity Name: BAR T REGION 4 HOLDING, LLC

Apr 29, 20<u>1</u>1 Secretary of State

**Current Principal Place of Business:** 

**New Principal Place of Business:** 

9400 S. DADELAND BLVD., STE. 100 MIAMI, FL 33156

**New Mailing Address:** 

**Current Mailing Address:** 9400 S. DADELAND BLVD., STE. 100

MIAMI, FL 33156

FEI Number:

FEI Number Applied For (X)

FEI Number Not Applicable ( )

Certificate of Status Desired (X)

Name and Address of Current Registered Agent:

Name and Address of New Registered Agent:

MCDONOUGH, BRIAN J 2200 MUSEUM TOWER 150 W. FLAGLER STREET MIAMI, FL 33130 US

The above named entity submits this statement for the purpose of changing its registered office or registered agent, or both, in the State of Florida.

SIGNATURE:

Electronic Signature of Registered Agent

Date

#### MANAGING MEMBERS/MANAGERS:

Title:

Name: DEUTCH, DAVID O

Address:

9400 S. DADELAND BLVD., STE. 100

City-St-Zip: MIAMI, FL 33156

I hereby certify that the information indicated on this report is true and accurate and that my electronic signature shall have the same legal effect as if made under oath; that I am a managing member or manager of the limited liability company or the receiver or trustee empowered to execute this report as required by Chapter 608, Florida Statues.

SIGNATURE: DAVID O. DEUTCH

04/29/2011

Electronic Signature of Signing Managing Member, Manager, or Authorized Representative / Date

Wells Fargo Community Lending and Investment 301 South College Street Charlotte, NC 28288-5640 704.374.3468



#### WELLS FARGO BANK EQUITY LETTER OF INTENT

February 22, 2011

Mr. Michael D. Wohl Bar T Apartments, LLC 1921 Abbey Road. West Palm Beach, FL 33415

Re: Bar T Apartments-116 units Longview, Gregg County, Texas

Dear Mr. Wohl:

We are pleased to advise you that we have preliminarily approved an equity investment in Bar T Apartments, LLC. a Texas Limited Liability Company, which will own and operate a 116-unit affordable housing community to be known as Bar T Apartments, located in Longview, Gregg County, Texas. This preliminary commitment is made based upon the financial information provided to us in support of your request, and under the following terms and conditions:

Investment Entity: Bar T Apartments, LLC, a Texas Limited Liability

Company (the "Company"), with Bar T Region 4 Holding, LLC as Managing Member and Wells Fargo Bank ("Wells Fargo") as Investor Member with a 99.99% ownership interest in the Partnership.

Annual Housing Credit

Allocation:

\$1,396,034\*

Housing Credits Purchased:

\$13,958,946 (\$13,960,342 x 99.99 %)\*

Syndication Rate:

\$0.79\*

Net Capital Contribution:

\$11,027,567\*

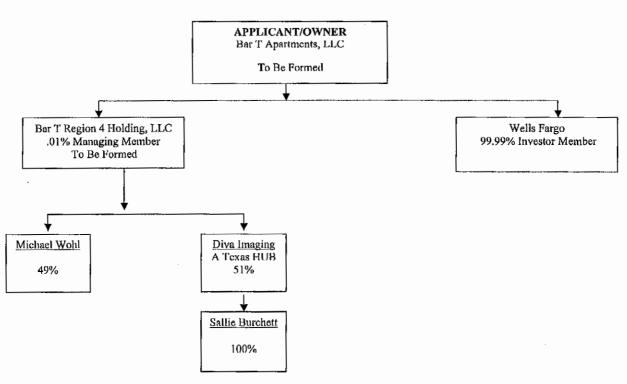
\* All numbers are rounded.

Equity Proceeds Paid Prior to Construction Completion:

\$8,822,054\* (80%)

\* All numbers are rounded to the nearest dollar.

#### ORGANIZATIONAL CHART FOR APPLICANT/OWNER



#### PROPERTY OF THE PROPERTY OF TH

# PART C. LIST OF PRINCIPALS OF ORGANIZATIONS WITH AN OWNERSHIP OR SPECIAL INTEREST IN THE APPLICANT

This form must include all organizations and natural persons with an ownership interest in the Development Owner, Developer, or Guarantor or that will receive more than 10% of the developer fee. This form must also include the executive directors and board members of nonprofits, corporations and government instrumentalities (even if the executives and board members own "0%" of the organization.) Note: you must submit Part E. Previous Participation and Background Certification Form for each person/entity identified as having previous participation on this form.

If the Person or entity has previous experience with TDHCA funding, then this should be noted by checking the "Yes" box. If the Person or entity has no previous experience with TDHCA funding, then this should be noted by checking the "No" box.

Extra	MATERIAL PROPERTY OF THE WAY		A section on visitation in the section of	ELECTRIC STATE OF THE PARTY OF	* P.	OKSEDNÍ V KOMANIOS	75.00	C.PASSTER SECON
District   District   Color    ALTERNATION OF THE STREET	professional communication of the second				+			
District   District   Color		14 14 14 14 14 14 14 14 14 14 14 14 14 1						
District   District   Color		<b>"静智"等,静静</b> 华心情等。"			maining.	30		
District   District   Color	<b>阿尔斯斯斯斯斯斯斯斯斯斯斯斯斯斯斯斯斯斯斯斯斯斯斯斯斯斯斯斯斯斯斯斯斯斯斯斯</b>		% Interest	依	en no dio	$\mathbf{X}_{ij}^{ij}$		
Frincipal	THE RESERVE OF THE PERSON OF T		<b>经股份股份的股份</b>	in the core	1	100	4	
Bart Apartments, LLC	Organization file 101-2011	(DRAW Marketo Licistado DROK): 4779.2	Development Ovder	100%		Xex		No :
Bart Apartments, LLC	AND STATE OF THE PARTY OF THE P		CSeneral Certifier:	100V611		A Kennie		io Nos.
Bart Apartments, LLC	A the Beat of the Control of the Con	080808308609010860090888		12100/03	148 235	201.0	716	ATT NO.
Bar T Apartments, LLC   Bar T Region 4 Holding, LLC   Managing Member   0.01%   Ves   x   No				466		10 0 6670	L.	THE STREET, SEC. STREET,
Bar T Region 4 Holding, LLC	Bar T Apartments, LLC				罐		-	MINTER WALLS IN BUILDING
Bar T Region 4 Holding, LLC   Michael Wohl   Member of Owner   100%   Ves   No	Dat 17tpartitiones, BBG	Bar T Region 4 Holding LLC			Н		_	
LLC	Bar T Region 4 Holding	Dai 1 Region 4 Holding, LLC	withinging telenioes	0.0176	⊢	res	×.	140
Michael Wohl   Member   49%   x   Yes   No		•	Managing Member of Owner	100%	l	V		NI
Diva Imaging   Member of Managing   Member of Managing   Member of Owner   100%   Yes   x   No		Michael Wahl			⊢		X	
Diva Imaging   Sallie Burchett   Member of Owner   100%   Ves   x   No					LX.		-	
Diva Imaging   Member of Owner   100%   Ves   x   No		Diva magaag		31%	┝	Yes	×	Ko
Sallic Burchett   Member   100%     Yes   x   No	Dive Imaging	•		1000/	L	V		.,.
Bar T Development, LLC	12) va magnig	Callie Rurchett			╄		$\overline{}$	
Michael Wohl         Member         100%         x         Yes         No           1         Yes         No	Das P Dairelannent II C	Same Bujenett			<del> </del>			
Yes   No   Yes    Bar I Development, LLC	NAC-GGAVE-III			┡		X		
No   Yes   No   Yes   Yes   No   Yes   Yes   Yes   Yes   No   Yes		Michael Woni	wiemper	100%	Ľ.		_	
No   Yes   No   No   Yes   No   No   No   No   No   No   No   N	<u> </u>				L			
Yes   No   Yes   No   Yes   No   Yes   No   No   Yes   Yes   No   Yes   Yes   No   Yes   Yes   No   Yes   Yes					L	Yes		No
No   Yes   No   No   Yes   No   No   No   Yes   No   No   No   No   No   No   Yes   No   No   No   Yes   No   No   No   Yes   Yes   No   Yes   Yes   No   Yes   Y						Yes		No
Yes   No   Yes   Yes   No   Yes   Yes   No   Yes					Yes		No	
No   Yes   No   No   Yes   No   No   No   Yes   No   No   No   Yes   Yes   No   Yes   Yes   No   Yes   Ye						Yes	. '	No
Yes   No   No   Yes   No   Yes   No   No   No   Yes   No   No   No   No   No   No   No   N						Yes		No
Yes   No   No   No   No   No   No   No   N						Yes		No
Yes   No   No   No   Yes   No   No   No   No   No   No   No   N					Γ	Yes		No
Yes   No   Yes   No   Yes   No   Yes   No   No   No   No   Yes   Yes   No   Yes   Yes   No   Yes   Ye					Г	Yes	,	No
Yes   No   Yes   No   Yes   No   No   No   No   Yes   No   No   No   No   No   No   No   N					Г	Yes		No
Yes   No   Y					Г	Yes		No
Yes   No   Yes   No   Yes   No   Yes   No   Yes   No   No   No   No   Yes   No   No   No   Yes   No   No   No   No   No   No   No   N					Г	Yes		No
Yes   No   No   Yes   No   No   No   Yes   No   No   No   Yes   No   No   No   No   No   No   No   N					Ι-	Yes		No
Yes   No   No   Yes   No   No   No   Yes   No   No   No   Yes   No   No   No   No   No   No   No   N						Yes	Н	No
Yes   No   Yes   No   No   No   Yes   No   No   Yes   No   No   Yes   No   No   No   Yes   No   No   No   No   No   No   No   N							Н	
Yes   No   Yes   No   Yes   No   Yes   No   Yes   No   No   Yes   Yes   No   Yes   Yes   No   Yes					Н		М	
Yes   No   Yes   Yes					┢		Н	
Yes   No   Yes   No     Yes   No	· · · · · · · · · · · · · · · · · · ·			· · · · ·	-		Н	
Yes   No   Yes   No   Yes   No   Yes   No   Yes   No   No   Yes   No   Yes   No   Yes   No   Yes   No   No   Yes   Yes   No   Yes   Yes   No   Yes   Y	· · · · · · · · · · · · · · · · · · ·				⊢		Н	
Ycs No Yes No Yes No Yes No			<del></del>		Н		_	$\overline{}$
Yes No	:						<u> </u>	
Yes No		· · · · · · · · · · · · · · · · · · ·			$\vdash$		Н	
					$\vdash$			
Yes No								
	<u></u>		<u> </u>		لسا	Yes		No

# Volumeri, Ind. 7: PART C. APPLICANT CREDIT LIMIT DOCUMENTATION AND CERTIFICATION (HTC 9% ONLY)

Pursuant to §49.5(b) of the 2011 QAP, the Department shall not allocate more than \$2 million of tax credits from the 2011 Application Round to any Applicant, Developer, Related Party, Affiliate or Guarantor (unless the Guarantor is also the General Contractor, and is not a Principal of the Applicant, Developer, Related Party or Affiliate of the Development Owner). Applicants ore eligible to submit multiple tax credit Applications for which the aggregate requested credits exceed \$2 million; however, all Applications must be identified herein to ensure that the Department is advised of all Applications, Applicants, Affiliates, Developers, General Partners, Related Parties or Guarantors involved to avoid any statutory violation of Texas Government Code, §2306,6711.

#### Instructions

В.

Complete Part 1 of this form. For each person or entity identified in Part I, a Part II form must be submitted (i.e. if 4 persons/entities are listed in Part I, then 4 separate Part II forms must be provided).

Part I. Applicant Credit Limit Documentation

A. Dovelopment Name: Bar

Applicant Name:

10.

11.

13.

15.

. Dar T	partments, LLC		
Barari	legion 4 Holding, LLC		TOTAL
Diva Ji	neging	1 + 1 - 1 × 1 × 1 × 1 × 1 × 1 × 1 × 1 × 1 ×	
Sallie I	Burchett	The second secon	
Michae	l Wohl		Timeria.
Dar T.1	Doyclopment, LLC	The state of Market Conference of the State of S	- 200 (by 00) (b
3405	un an ini Angles	Control of the Angles of the Control	(for the title section of
515555	100 200	trainer training	The second section is a second section of the s

en spin Weight State of

Bar T Apartments

Bar T Apartments, LLC

Individually, or as the general partner(s) or officer(s) of the Applicant entity, I (we) certify that we are submitting behind this tab one signed Credit Limit Certification form for each person and entity that excet the definition of Applicant, Developer, Related Party, Affiliate or Guarantor.

N. C.

#### Part II. Credit Limit Certification

Instructions:

Each Person or Entity Indicated on the Developer, Related Party, Affiliate members, and executive directors.					
Application Development Name:	Bar T Apartments				
Applicant Name:	Bar T Apartments, Lt.C	·			
Name and role of Person or Entity Com	pleting this form (must match Part I)	): <u>]</u>	Bar T'Apartments, L	rc	the state of the s
a Special Limi a Developer fo a Related Party an Affiliato 10 l	••	er or equivalent of the		, Managing Parin	er, etc)
Address: 1921 Abbey Road		r: West Palm Beach	State: FL	_ Zip:	33415
The Rules of the Texas Department of allocate more than \$2 million of tax undersigned represents to the Department Guarantor, has applied for an allocation	credits from the 2011 Application not that the following is a list of all of 2011 tax credit authority from the	Round to any Appl I developments for we Department in the 20	leant, Developer, Richlet the Applicant, 011 Application Rou	elated Party, Aff the Developer, F nd.	iliate or Quarantor. The Related Party, Affiliate or
Dovelopment Namer		Styr Averence day on the	% Ownership: 100%	% of Dev. Fee:	Joint Yenture?
Bar T Apartments	Longview		100%	Street Cal	Yes No
Section Association Commission Co	5	Description Control of the Control o		4.5	Yes No
mas and the same		andrabilitarian (c. c)		1. 1. 1. 1. 1. 1. 1. 1. 1. 1. 1. 1. 1. 1	Yes No
- Maria Company (Maria Company )				A Committee of the Comm	Yes No
The second secon		10 A22 1 1 1 1 1 1 1 1 1 1 1 1 1 1 1 1 1 1		1.17 (0.00 (0.00)	Yes No
I acknowledge that Michael Wohl event of a conflict in accordance with §4		e person with the auth lan and Rules.	nority to withdraw or	r terminate the Ap	oplication in the
I hereby certify that the foregoing is a Department. I certify that, if the Depart Applicant, the Developer, Related Party business days of the recommendation or	ment makes a recommendation to the Affiliate or Guarantor, to receive to	19 Board or issues a c	commitment which r	nay causo Applic	ations for which I am the
l acknowledge that if the Department do in the 2011 Application Round from the Allocations, or must terminate one or m	Department exceeding \$2 million,	he Department must		•	,
Under penalty of perjuy, I certify that the	is information and these statements	are true, complete an	d accurate:		
By:		Michael Wohl			2/20/11

Printed Name

Signature of Applicant, Developer, Related Party, Affiliate or Guarantor

(as appropriate)

#### Part II. Credit Limit Certification

	77(1) 4					
Application Development Na		partments				
Applicant Name:	·	partments, LLC	'n	lan W Il anion A Hal	dha IIO	
Name and role of Person or F	-		_	ar T Region 4 Hol		<del></del>
n Sp a Do u Re	ecial Limited Pariner or		ulvalent of the		r, Mansging Parta	ier, eto)
Address: 1921 Abboy Road		_	Polin Beach	State: FL	Zip:	33415
undersigned represents to the	Department that the for allocation of 2011 tax cre	llowing is a list of all devel	opments for w	hich the Applican	t, the Developer, I	illiate or Guamator, Th Related Pacty, Affiliate of Joint Venturo?
allocate more then \$2 millioundersigned represents to the Guarantor, has applied for an	Department that the fo	llowing is a list of all devel edit authority from the Depar	opments for w	hich the Applican	t, the Developer, I	illiate or Guamator, Th Related Pacty, Affiliate o
undersigned represents to the Guarantor, has applied for an Developmen	e Department that the fo allocation of 2011 tax en ut Name:	Howing is a list of all devel edit authority from the Depar City:	opments for wi	hich the Applican III Application Ro % Ownerships	t, the Developer, I nund. % of Dev. Fee:	Joint Venturo?
undersigned represents to the Gueranter, has applied for an Developmen Bar T Aparthients	Department that the fo allocation of 2011 tax cr at Name:	llowing is a list of all devel edit authority from the Depar City: Longview	opments for without in the 20	hich the Applicant Old Application Ro	t, the Developer, I nund. % of Dev. Fee:	Related Party, Affiliate of  Joint Venturo?  Yes XNO
undersigned represents to the Guarantor, has applied for an Development Bar T Apartments	Department that the fo allocation of 2011 tax er at Name:	Howing is a list of all devel edit authority from the Depar City:	opments for wi	hich the Applican III Application Ro % Ownerships	t, the Developer, I nund. % of Dev. Peet	Joint Venturo?
undersigned represents to the Guerantor, has applied for an Developmen	Department that the fo allocation of 2011 tax en at Name:	Ilowing is a list of all devel edit authority from the Depar City: Longview	opments for with the 20	hich the Applican III Application Ro % Ownerships	t, the Developer, I nund. % of Dev. Fee:	Joint Venturo?  Yes No  Yes No  Yes No
undersigned represents to the Guarantor, has applied for an Development Bar T Apartments	e Department that the fo allocation of 2011 tax cru at Name:	llowing is a list of all devel edit authority from the Depar City: Longview	opments for withness in the 20	hich the Applican III Application Ro % Ownerships	t, the Developer, I nund. % of Dev. Fee:	Joint Venture?  Joint Venture?  Yes No Yes No Yes No Yes No
undersigned represents to the Guaranter, has applied for an Development Bar T Apartments	e Department that the fo allocation of 2011 tax cr ut Name:	llowing is a list of all devel edit authority from the Depar City: Longview	opments for w	hich the Applican III Application Ro % Ownerships	t, the Developer, I and. % of Dev. Feet	Joint Venture?  Joint Venture?  Yes No Yes No Yes No Yes No
andersigned represents to the Guarantor, has applied for an Development Bar T Apartments  I acknowledge that Michaevent of a conflict in accordant thereby certify that the fore Department. I certify that, if	Department that the for allocation of 2011 tax enut Name:  It Name	Illowing is a list of all devel edit authority from the Depar City: Longview is the perso Qualified Affornium Plan and of Dovelopments with respected	n with the auther Rules.	hich the Applican  I Application Ro  Covership  100%  ority to willdraw on seeking an allogonationent which	t, the Developer, I and.  % of Dev Pee:  ***Control of Pee Pee:  **Control of Pee Pee Pee Pee Pee Pee Pee Pee Pee Pe	Joint Venture?  Joint Venture?  Yes No OYes No OYes No Copplication in the
Development Bar T Apartments  Bar T Apartments  acknowledge that ovent of a conflict in accordant largety certify that the force	Department that the for allocation of 2011 tax enter that Name:  It Name:  I	City:  Longview  is the perso Qualified Affornitor Plan and of Dovelopments with respected recommendation to the Boo Guarantor, to receive credits to commitment.  an Applicant, Developer, Re exceeding \$2 million, the Dep	n with the auther to which I and or issues a coin excess of \$2 arter Party, Affiartment must reached the property of the content of the conte	hich the Applicanion Ro  A Ownership,  100%  100%  ority to withdraw on seeking an allocommitment which 2 million, I will not allow of the commitment of the commitment which a million, I will not allow of the commitment of the commitment which a million, I will not allow of the commitment which a million, I will not allow of the commitment which a million of the commitment which are the commit	t, the Developer, I and.  % of Dev. Pee:  ****  ***  ***  ***  ***  ***  ***	Joint Venture?  Joint Venture?  Yes No credit authority from the attent of the writing within three the aggregate) allocation

#### Part II, Credit Limit Certification

Analianut Mama:		partments partments, LLC				
Applicant Name: Name and role of Person or :			Ŋ	dichael Wohl		
a S, a D a R an A	Applicant (Butty that gen pecial Limited Partner or o eveloper for the Applican elated Party to the Applica Affiliate to the Applicant usuanter on the Application	Class B Limited Partner : for this specific Applic ant	or equivalent of the		, Managing Partn	or, etc}
Address: 1921 Abbey Roa	d	City:	Wost Palm Beach	State: TX	Z(p:	33415
Developm	ent Name:	Cit	y:	% Onnership;	% of Day, Fee:	Joint Venture?
Developme Bar T Apartments	eut Name:	Longview	**	% Ownership;	% of Dev. Fee:	Yes No
•	eut Nome:			100%		Yes X No
•	eut Nome:	Longviow	* -5.45.v 5.45.v 5.45.v 5.45.v 5.45.v 5.45.v 5.45.v 5.45.v 5.45.v 	100%		Yes X No Yes No Yes No Yes No Yes No
Dar T Apariments	haet Wohl	Longviow	person with the auth	100%	100%	Yes X No Yes No Yes No Yes No Yes No Yes No
Dar T Apartments	haet Wohl ince with §49.5(b) of the c egoing is a complete list of the Department makes a cluted Party, Anitate or c endation or issuance of the	is the Qualified Allocation Plate of Dovelopments with a recommendation to the Guaranter, to receive on a cannulation.	person with the author and Rules.  espect to which I a  Board or issues a c  dits in excess of S.	nority to withdraw or my seeking an alloca commitment which r 2 million, I will not	terminate the Again of 2011 tax may cause Applicity the Department	Yes No The No Th

(as appropriate)



# Office of the Secretary of State

# CERTIFICATE OF RESERVATION OF ENTITY NAME OF

Bar T Apartments, LLC

The undersigned, as Secretary of State of Texas, hereby certifies that the above entity name has been reserved in this office pursuant to the provisions of Section 5.101 of the Texas Business Organizations Code for the exclusive use of

Bar T Apartments, LLC 9400 S. Dadeland Blvd., Ste. 100, Miami, FL 33156

for a period of one hundred twenty days after the date hereof.

This name reservation does not authorize the use of a name in this state in violation of the rights of another under the federal Trademark Act of 1946, the Texas trademark law, the Assumed Business or Professional Name Act, or the common law.

Dated: 02/07/2011



Hope Andrade Secretary of State



# Office of the Secretary of State

# CERTIFICATE OF RESERVATION OF ENTITY NAME OF

Bar T Region 4 Holding, LLC

The undersigned, as Secretary of State of Texas, hereby certifies that the above entity name has been reserved in this office pursuant to the provisions of Section 5.101 of the Texas Business Organizations Code for the exclusive use of

Bar T Region 4 Holding, LLC 9400 S. Dadeland Blvd., Ste. 100, Miami, FL 33156

for a period of one hundred twenty days after the date hereof.

This name reservation does not authorize the use of a name in this state in violation of the rights of another under the federal Trademark Act of 1946, the Texas trademark law, the Assumed Business or Professional Name Act, or the common law.

Dated: 02/10/2011



Hope Andrade Secretary of State

Phone: (512) 463-5555 Prepared by: Dee Harris Dial: 7-1-1 for Relay Services Document: 353950980004



# Office of the Secretary of State

# CERTIFICATE OF RESERVATION OF ENTITY NAME OF

# Bar T Development, LLC

The undersigned, as Secretary of State of Texas, hereby certifies that the above entity name has been reserved in this office pursuant to the provisions of Section 5.101 of the Texas Business Organizations Code for the exclusive use of

Bar T Development, LLC 9400 S. Dadeland Blvd., Ste. 100, Miami, FL 33156

for a period of one hundred twenty days after the date hereof.

This name reservation does not authorize the use of a name in this state in violation of the rights of another under the federal Trademark Act of 1946, the Texas trademark law, the Assumed Business or Professional Name Act, or the common law.

Dated: 02/07/2011

HE OF SEXAS

Hope Andrade Secretary of State

Phone: (512) 463-5555 Prepared by: Dee Harris Dial: 7-1-1 for Relay Services Document: 353025450013 8. Summarize prior development, ownership and management experience of the Applicant or its principals, indicating date of project, type of project, location of project and method of financing.

#### Lisa Stephens

Lisa Stephons, Vice President for Tylor Region Holding, LLC is responsible for oversight of the development of Bar T. With more than 12 years of progressive experience in multi-family real estate development and construction, Ms. Stephens brings these qualities to bear in each and every opportunity she undertakes. She is responsible for carrying out strategic corporate goals of product and location diversification through the ongoing development, acquisition and construction of multi-family housing. A 1996 graduate of the University of Florida's prestigious Fisher School of Accounting, Ms. Stephens's educational background provides her the skills set necessary to manage and best utilize diverse financial resources available to the affordable housing industry, During her tenure in the affordable housing industry, Ms, Stephens has secured and closed in excess of \$125M of federal, state and local competitive funds across the southeastern United States. She has structured creative financing strategies to create recurring long term income and negotiated complex sales transactions involving nearly 100 developments in multiple states. Her fortitude and ability to successfully adapt to an ever changing environment have been the hallmark of her career. In 2009, Ms. Stephens was named by Affordable Housing Finance as one of twelve Young Leaders nationwide. This magazine, an influential trade publication serving the affordable housing industry, annually honors 12 individuals under the age of 40 who have been nominated by their peers and colleagues as the next generation of affordable housing and community development leaders. They represent forprofit and nonprofit developers, financial providers and policy makers within the affordable housing community. A resume for Ms. Stephens is attached as Attachment 4.

#### Michael Wohl

Mr. Michael Wohl is the member of Bar T Region 4 Holding, LLC, the managing member of Bar T Apartments, LLC. A partner in Pinnacle Housing Group, Mr. Wohl has participated in the development and construction of more than 5,000 affordable multi-family housing units. Mr. Wohl's abilities are enhanced by his in-depth familiarity with real estate and law. He is a second-generation real estate developer, carrying on his family's successful tradition of quality development first started in New York and carried down to South Florida with Mr. Wohl's relocation in 1975.

Mr. Wohl is well versed in project financing and leasing. He is a recognized industry leader in devising approaches to developing affordable housing in an urban environment. Mr. Wohl is chairman of the distinguished Urban Land Institute's Center for Workforce Housing, which continually works to solve the persistent affordable housing problems. He earned both his B.A. and J.D. Degrees at Syracuse University and is a Licensed Real Estate Broker and Mortgage Broker. A resume for Mr. Wohl is attached as Attachment 5.

# 2010 LIMITED LIABILITY COMPANY ANNUAL REPORT

DOCUMENT# L01000017798

Entity Name: PINNACLE HOUSING GROUP, LLC

Secretary of State

**Current Principal Place of Business:** 

**New Principal Place of Business:** 

9400 SOUTH DADELAND BLVD., STE. 100

MIAMI, FL 33156

**Current Mailing Address:** 

**New Mailing Address:** 

9400 SOUTH DADELAND BLVD., STE. 100 MIAMI, FL 33156

FEI Number: 65-1149801

FEI Number Applied For ( )

FEI Number Not Applicable ( )

Certificate of Status Desired ( )

Name and Address of Current Registered Agent:

Name and Address of New Registered Agent:

MCDONOUGH, BRIAN J 2200 MUSEUM TOWER 150 WEST FLAGLER ST. MIAMI, FL 33130 US

The above named entity submits this statement for the purpose of changing its registered office or registered agent, or both, in the State of Florida.

SIGNATURE:

Electronic Signature of Registered Agent

Date

#### MANAGING MEMBERS/MANAGERS:

Title:

MGR

Name:

WOLFSON, LOUIS III 9400 SOUTH DADELAND BLVD., STE. 100

Address: City-St-Zip:

MIAMI, FL 33156

Title:

MGR

WOHL, MICHAEL D Name:

9400 SOUTH DADELAND BLVD., STE. 100 Address:

MIAMI, FL 33156 City-St-Zip:

Title:

MGR

Name:

DEUTCH, DAVID O

9400 SOUTH DADELAND BLVD., STE. 100 Address: MIAMI, FL 33156

City-St-Zip:

Title:

Name: FRIEDMAN, MITCHELL M

Address: City-St-Zip:

9400 SOUTH DADELAND BLVD., STE. 100 MIAMI, FL 33156

I hereby certify that the information indicated on this report is true and accurate and that my electronic signature shall have the same legal effect as if made under oath; that I am a managing member or manager of the limited liability company or the receiver or trustee empowered to execute this report as required by Chapter 608, Florida Statues.

SIGNATURE: DAVID O DEUTCH

02/22/2010

Electronic Signature of Signing Managing Member, Manager, or Authorized Representative / Date

DOCUMENT# L01000017798

Entity Name: PINNACLE HOUSING GROUP, LLC

Mar 25, 2011 Secretary of State

**Current Principal Place of Business:** 

New Principal Place of Business:

9400 SOUTH DADELAND BLVD., STE. 100 MIAMI, FL 33156

**Current Mailing Address:** 

New Mailing Address:

9400 SOUTH DADELAND BLVD., STE. 100 MIAMI, FL 33156

FEI Number: 26-2099515

FEI Number Applied For ( )

FEI Number Not Applicable ( )

Certificate of Status Desired (X)

Name and Address of Current Registered Agent:

Name and Address of New Registered Agent:

MCDONOUGH, BRIAN J 2200 MUSEUM TOWER 150 WEST FLAGLER ST. MIAMI, FL 33130 US

The above named entity submits this statement for the purpose of changing its registered office or registered agent, or both, in the State of Florida.

SIGNATURE:

Electronic Signature of Registered Agent

Date

#### MANAGING MEMBERS/MANAGERS:

Title:

Name:

WOLFSON, LOUIS III

Address:

9400 SOUTH DADELAND BLVD., STE. 100

City-St-Zip: MIAMI, FL 33156

Title:

MGR

Name:

WOHL, MICHAEL D

Address:

9400 SOUTH DADELAND BLVD., STE. 100

City-St-Zip: MIAMI, FL 33158

Title:

MGR

Name:

DEUTCH, DAVID O

Address:

9400 SOUTH DADELAND BLVD., STE. 100

City-St-Zip: MIAMI, FL 33156

Title:

MGR

Name:

FRIEDMAN, MITCHELL M 9400 SOUTH DADELAND BLVD., STE. 100

Address: City-St-Zip: MIAMI, FL 33156

I hereby certify that the information indicated on this report is true and accurate and that my electronic signature shall have the same legal effect as if made under oath; that I am a managing member or manager of the limited liability company or the receiver or trustee empowered to execute this report as required by Chapter 608, Florida Statues.

SIGNATURE: DAVID O. DEUTCH

03/25/2011

Electronic Signature of Signing Managing Member, Manager, or Authorized Representative / Date

Division of Corporations **Electronic Filing Cover Sheet** 

Note: Please print this page and use it as a cover sheet. Type the fax audit number (shown below) on the top and bottom of all pages of the document.

(((HI10000403403)))



Note: DO NOT hit the REFRESH/RELOAD button on your browser from this page. Doing so will generate another cover sheet.

To:

Division of Corporations

Fax Number

: (850)617-6383

From:

Account Name

: STEARNS WEAVER MILLER WEISSLER ALHADEFF & SITTERSON

Account Number : 120060000135

(305)789-3200

Phone Fax Number

: (305)789-3395 -

\*\*Enter the email address for this business entity to be used for future annual report mailings, Enter only one email address please. \*\*

Emmil Address:

#### LLC AMND/RESTATE/CORRECT OR M/MG RESIGN PHG TX REGION 2, LLC

Certificate of Status	0
Certified Copy	1
Page Count	01
Estimated Charge	\$55.00

Electronic Filing Menu

Corporate Filing Menu

FEB 1 8 2011

EXAMINER

https://efile.sunbiz.org/scripts/efilcovr.exe

2/15/2011

LLC.

#### ARTICLES OF AMENDMENT TO ARTICLES OF ORGANIZATION OF PHG TX REGION 2, LLC

- 1. The Articles of Organization of PHG TX Region 2, LLC, a Florida limited liability company, were filed on December 21, 2010 and assigned document number L10000130105.
  - 2. This amendment is submitted to amend the following:

#### **ARTICLE I - NAME**

The name of the limited liability company is Tylor Region 2 Holding,

IN WITNESS WHEREOF, the undersigned has executed these Articles of Amendment as of the 14 day of February 2011.

Brian J. MoDonough Authorized Representative

SECRETARY OF STATE DIVISION OF CORPORATIONS

#734839 v)

#### Florida Department of State

Division of Corporations Electronic Filing Cover Sheet

Note: Please print this page and use it as a cover sheet. Type the fax audit number (shown below) on the top and bottom of all pages of the document.

(((H11000040344 3)))



Note: DO NOT hit the REFRESH/RELOAD button on your browser from this page: Doing so will generate another cover sheet.

To:

Division of Corporations

redmuN xa3

: (850) 617-6383

From:

Account Name

: STEARNS WEAVER MILLER WEISSLER ALHADEFF & SITTERSON

Account Number : I20060000135 Phone

: (305)789-3200

Pax Number

; (305) 789-3395

\*\*Enter the email address for this business entity to be used for future annual report mailings. Enter only one email address please. \*\*

#### LLC AMND/RESTATE/CORRECT OR M/MG RESIGN PHG TX REGION 4, LLC

Certificate of Status	0
Certified Copy	1
Page Count	01
Estimated Charge	\$55.00

Electronic Filing Menu

Corporate Filing Menu

Help

B. BOSTICK

**EXAMINER** 

https://efile.sunbiz.org/scripts/efilcovr.exe

ARTICLES OF AMENDMENT TO ARTICLES OF ORGANIZATION OF PHG TX REGION 4, LLC

- 1. The Articles of Organization of PHG TX Region 4, LLC, a Florida limited liability company, were filed on December 21, 2010 and assigned document number L10000130349.
  - 2. This amendment is submitted to amend the following:

#### **ARTICLE I - NAME**

The name of the limited liability company is Bar T Region 4 Holding,

LLC.

> Brian J. McDonough Authorized Representative

11 FEB 15 AM 9: 00

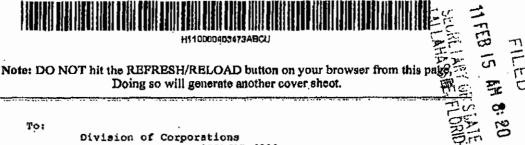
#734850 v1

#### Florida Department of State

Division of Corporations Electronic Filing Cover Sheet

Note: Please print this page and use it as a cover sheet, Type the fax audit number (shown below) on the top and bottom of all pages of the document.

(((H11000040347 3)))



Tax Number

Fax Number

1 (850) 617-6383

From:

ACCOUNT Name : STEARNS WEAVER MILLER WEISSLER ALHADEFF & SITTERSON

Account Number : 120060000135 Phone : (305)789~3200

\*\*Enter the email address for this business entity to be used for future annual report mailings. Enter only one email address please. \*\*

: (305)789~3395

Email Address:

#### LLC AMND/RESTATE/CORRECT OR M/MG RESIGN PHG TX REGION 3, LLC

0
1
01
\$55.00

Electronic Filing Menu Corporate Filing Menu

Help

EXAMINER

K. BALY

FILED

11 FEB 15 AM 8: 20

#### ARTICLES OF AMENDMENT TO ARTICLES OF ORGANIZATION OF PHG TX REGION 3, LLC

SECRETARY OF STATE FALLAHASSBE, FLORIDA

- 1. The Articles of Organization of PHG TX Region 3, LLC, a Florida limited liability company, were filed on December 21, 2010 and assigned document number L10000130348.
  - 2. This amendment is submitted to amend the following:

#### ARTICLE I - NAME

The name of the limited liability company is Singing Oaks Region 3 Holding, LLC.

IN WITNESS WHEREOF, the undersigned has executed these Articles of Amendment as of the \_\_\_\_\_ day of February 2011.

Brian I. McDonough

Authorized Representative

Division of Corporations **Electronic Filing Cover Sheet** 

Note: Please print this page and use it as a cover sheet. Type the fax audit number (shown below) on the top and bottom of all pages of the document.

(((H10000273238 3)))



Note: DO NOT hit the REFRESH/RELOAD button on your browser from this page. Doing so will generate another cover sheet.

To:

Division of Corporations

Fax Number

: (850)617-6383 .

From:

Account Name : STEARNS WEAVER MILLER WEISSLER ALHADEFF & SITTERSON

Account Number : I20060000135 : (305) 789-3200 Phone Fax Number : (305)789~3395

\*\*Enter the email address for this business entity to be used for future annual report mailings. Enter only one email address please. \*\*

Email Address:

#### FLORIDA LIMITED LIABILITY CO. PHG TX REGION 2, LLC

Certificate of Status	1
Certified Copy	1
Page Count	02
Estimated Charge	\$160.00

ectronic Filing Menu Corporate Filing Menu

Help

G. MCLEOD

DEC 22 2010

https://efile.sunbiz.org/scripts/efilcovr.exe

**EXAMINER** 

12/21/2010

#### ARTICLES OF ORGANIZATION OF PHG TX REGION 2, LLC

The undersigned, for the purpose of forming a limited liability company under the Florida Limited Liability Company Act, Florida Statutes Chapter 608, as amended, hereby makes, acknowledges and files the following Articles of Organization.

#### ARTICLE I - NAME

The name of the limited liability company is PHG TX Region 2, LLC (the "Company").

#### ARTICLE II - ADDRESS

The mailing address and street address of the principal office of the Company is 9400 S. Dadeland Boulevard, Suite 100, Miami, Florida 33156.

#### ARTICLE III - DURATION

The period of duration for the Company shall be perpetual.

#### ARTICLE IV - REGISTERED OFFICE AND AGENT AND ADDRESS

The name and street address of the registered agent of the Company in the State of Florida are:

	Mama	A delmona .		
	<u>Name</u>	<u>Address</u>	28 R	· rrmta
			£M C	1 1
	Bulan I McDananah	0000 3.6	*******	4 * 44ma4.5
	Brian J. McDonough	2200 Museum Tower	SE N	(*******
		150 West Flagler Street		,
			m-<	
		Miami, Florida 33130	tu 🤄 🛬	1.3.4
		,	<del>ساس</del> برساست	
			~ S	
r	N WITNESS WHEREOF 1	he undersigned has made and subscribed	these Articles o	15

Organization for the foregoing uses and purposes this 2 day of December 2010.

Brian J. McDonough Authorized Representative

#### REGISTERED AGENT'S ACCEPTANCE

Having been named as registered agent and to accept service of process for PHG TX Region 2, LLC at the place designated in this certificate, the undersigned hereby accepts the appointment as registered agent and agrees to act in this capacity. The undersigned further agrees to comply with the provisions of all statutes relating to the proper and complete performance of his duties, and is familiar with and accepts the obligations of his position as registered agent as provided for in Chapter 608, Florida Statutes.

Dated: December 21, 2010

Division of Corporations **Electronic Filing Cover Sheet** 

Note: Please print this page and use it as a cover sheet. Type the fax audit number (shown below) on the top and bottom of all pages of the document.

(((H10000273239 3)))



Note: DO NOT hit the REFRESH/RELOAD button on your browser from this page. Doing so will generate another cover sheet.

Tor

Division of Corporations

Fax Number

: (850) 617-6383

DEC 2 2 2010

From:

Account Name

Account Number : 120060000135 : (305) 789-3200 Phone Fax Number 1 (305) 789~3395

, STEARNS WEAVER MILLER WEEN AMEN ERSON

\*\*Enter the email address for this business entity to be used for future annual report mailings. Enter only one email address please. \*\*

Email Address;

#### FLORIDA LIMITED LIABILITY CO. PHG TX REGION 3, LLC

Certificate of Status	1
Certified Copy	1
Page Count	02 .
Estimated Charge	\$160.00

Electronic Filing Menu

Corporate Filing Menu

Help

#### ARTICLES OF ORGANIZATION OF PHG TX REGION 3, LLC

The undersigned, for the purpose of forming a limited liability company under the Plorida Limited Liability Company Act, Florida Statutes Chapter 608, as amended, hereby makes, acknowledges and files the following Articles of Organization.

#### **ARTICLE 1 - NAME**

The name of the limited liability company is PHG TX Rogion 3, LLC (the "Company").

#### **ARTICLE II - ADDRESS**

The mailing address and street address of the principal office of the Company is 9400 S. Dadeland Boulevard, Suite 100, Miami, Florida 33156.

#### **ARTICLE III - DURATION**

The period of duration for the Company shall be perpetual.

#### ARTICLE IV - REGISTERED OFFICE AND AGENT AND ADDRESS

The name and street address of the registered agent of the Company in the State of Florida are:

Name

Address

Brian J. McDonough

2200 Museum Tower 150 West Flagler Street Miami, Florida 33130

IN WITNESS WHEREOF, the undersigned has made and subscribed these Articles of Organization for the foregoing uses and purposes this A day of December 2010.

rian . McDonough

Authorized Representative

REGISTERED AGENT'S ACCEPTANCE

Having been named as registered agent and to accept service of process for PHO TX Region 3, LLC at the place designated in this certificate, the undersigned hereby accepts the appointment as registered agent and agrees to act in this capacity. The undersigned further agrees to comply with the provisions of all statutes relating to the proper and complete performance of his duties, and is familiar with and accepts the obligations of his position as registered agent as provided for in Chapter 608, Florida Statutes.

Dated: December 2 2010

Brian J/McDonough, Registered Agen

Note: Please print this page and use it as a cover sheet, Type the fax audit number (shown below) on the top and bottom of all pages of the document.

Division of Corporations Electronic Filing Cover Sheet

(((H10000273241 3)))



H100002732413AFICU

Note: DO N	OT hit the REFRES Doing so w	BH/RELOAD button on your browill generate another cover sheet.	wser from this page.
** *** **** **** **** *** *** ***			ECHS
To:	Division of Co	rporations	DEC 2 2 2010
	Fax Number	· /850\617-6383	EXAMINER STATES
From:	(Non-out None	- omnikano mantum Maraana M	STORES AL HADDERS
	Account Number	: 120060000135	ETSSEEK WEUWOOLL & SILLEWOON

\*\*Enter the email address for this business entity to be used for future annual report mailings. Enter only one email address please.\*\*

Fax Number

Email Address:

#### FLORIDA LIMITED LIABILITY CO. PHG TX REGION 4, LLC

O DEC 21 AM 10: 44.
ECAETARY OF STAFE
LLAHASSEE. FLORIDA

Certificate of Status	1
Certified Copy	1
Page Count	02
Estimated Charge	\$160.00

Electronic Filing Menu

Corporate Filing Menu

Help

9 DEC 21 AM II: US

GCREMAY OF STATE
LI AHAS TONGTON

#### ARTICLES OF ORGANIZATION OF PHG TX REGION 4, LLC

The undersigned, for the purpose of forming a limited liability company under the Florida Limited Liability Company Act, Florida Statutes Chapter 608, as amended, hereby makes, acknowledges and files the following Articles of Organization.

#### ARTICLE I - NAME

The name of the limited liability company is PHG TX Region 4, LLC (the "Company").

#### **ARTICLE II - ADDRESS**

The mailing address and street address of the principal office of the Company is 9400 S. Dadeland Boulevard, Suite 100, Miami, Florida 33156.

#### ARTICLE III - DURATION

The period of duration for the Company shall be perpetual.

#### ARTICLE IV - REGISTERED OFFICE AND AGENT AND ADDRESS

The name and street address of the registered agent of the Company in the State of Florida are:

Name Address

Brian J. McDonough 2200 Museum Tower 150 West Flagler Street

Miami, Florida 33130

IN WITNESS WHEREOF, the undersigned has made and subscribed these Articles of Organization for the foregoing uses and purposes this 21 day of December 2010.

Brian f. McDonough Authorized Representative

AH II: O

#### REGISTERED AGENT'S ACCEPTANCE

Having been named as registered agent and to accept service of process for PHG TX Region 4, LLC at the place designated in this certificate, the undersigned hereby accepts the appointment as registered agent and agrees to act in this capacity. The undersigned further agrees to comply with the provisions of all statutes relating to the proper and complete performance of his duties, and is familiar with and accepts the obligations of his position as registered agent as provided for in Chapter 608, Florida Statutes.

Dated: December 2, 2010

Brian J. McDonough, Registered Agent

DOCUMENT# L10000130105

Entity Name: TYLOR REGION 2 HOLDING, LLC

**Current Principal Place of Business:** 

**New Principal Place of Business:** 

9400 S DADELAND BLVD STE 100

MIAMI, FL 33156

**Current Mailing Address:** 

**New Mailing Address:** 

9400 S DADELAND BLVD STE 100 MIAMI, FL 33156

FEI Number:

FEI Number Applied For (X)

FEI Number Not Applicable ( )

Certificate of Status Desired (X)

Name and Address of Current Registered Agent:

Name and Address of New Registered Agent:

MCDONOUGH, BRIAN J 2200 MUSEUM TOWER 150 WEST FLAGLER STREET MIAMI, FL 33130 US

The above named entity submits this statement for the purpose of changing its registered office or registered agent, or both, in the State of Florida.

SIGNATURE:

Electronic Signature of Registered Agent

Date

#### **MANAGING MEMBERS/MANAGERS:**

Title:

DEUTCH, DAVID O Name: Address:

9400 S. DADELAND BLVD., STE. 100

MIAMI, FL 33156 City-St-Zip:

I hereby certify that the information indicated on this report is true and accurate and that my electronic signature shall have the same legal effect as if made under oath; that I am a managing member or manager of the limited liability company or the receiver or trustee empowered to execute this report as required by Chapter 608, Florida Statues.

SIGNATURE: DAVID O. DEUTCH

04/29/2011

DOCUMENT# L10000130349

Entity Name: BAR T REGION 4 HOLDING, LLC

Secretary of State

**Current Principal Place of Business:** 

**New Principal Place of Business:** 

9400 S. DADELAND BLVD., STE. 100

MIAMI, FL 33156

**Current Mailing Address:** 

**New Mailing Address:** 

9400 S. DADELAND BLVD., STE. 100 MIAMI, FL 33156

FEI Number:

FEI Number Applied For (X)

FEI Number Not Applicable ( )

Certificate of Status Desired (X)

Name and Address of Current Registered Agent:

Name and Address of New Registered Agent:

MCDONOUGH, BRIAN J 2200 MUSEUM TOWER 150 W. FLAGLER STREET MIAMI, FL 33130 US

The above named entity submits this statement for the purpose of changing its registered office or registered agent, or both, in the State of Florida.

SIGNATURE:

Electronic Signature of Registered Agent

Date

#### MANAGING MEMBERS/MANAGERS:

Title:

Name: DEUTCH, DAVID O

Address:

9400 S. DADELAND BLVD., STE. 100

City-St-Zip: MIAMI, FL 33156

I hereby certify that the information indicated on this report is true and accurate and that my electronic signature shall have the same legal effect as if made under oath; that I am a managing member or manager of the limited liability company or the receiver or trustee empowered to execute this report as required by Chapter 608, Florida Statues.

SIGNATURE: DAVID O. DEUTCH

04/29/2011

Electronic Signature of Signing Managing Member, Manager, or Authorized Representative / Date

DOCUMENT# L10000130348

Entity Name: SINGING OAKS REGION 3 HOLDING, LLC

Secretary of State

**Current Principal Place of Business:** 

New Principal Place of Business:

9400 S. DADELAND BLVD., STE. 100 MIAMI, FL 33156

**Current Mailing Address:** 

**New Mailing Address:** 

9400 S. DADELAND BLVD., STE. 100 MIAMI, FL 33156

FEI Number:

FEI Number Applied For (X)

FEI Number Not Applicable ( )

Certificate of Status Desired (X)

Name and Address of Current Registered Agent:

Name and Address of New Registered Agent:

MCDONOUGH, BRIAN J 2200 MUSEUM TOWER 150 W. FLAGLER STREET MIAMI, FL 33130 US

The above named entity submits this statement for the purpose of changing its registered office or registered agent, or both, in the State of Florida.

SIGNATURE:

Electronic Signature of Registered Agent

Date

#### **MANAGING MEMBERS/MANAGERS:**

Title:

Name: DEUTCH, DAVID O

Address: 9400 S. DADELAND BLVD., STE. 100

City-St-Zip: MIAMI, FL 33156

I hereby certify that the information indicated on this report is true and accurate and that my electronic signature shall have the same legal effect as if made under oath; that I am a managing member or manager of the limited liability company or the receiver or trustee empowered to execute this report as required by Chapter 608, Florida Statues.

SIGNATURE: DAVID O. DEUTCH

04/29/2011



GARY J. COHEN Member Florida Bar (305) 347-7308 Direct Telephone (305) 347-7808 Direct Facsimile

E-MAIL ADDRESS: gcohen@shutts.com

June 23, 2011

Mr. Tom Gouris
Deputy Executive Director
Texas Department of Housing and Community Affairs
221 East 11th Street
Austin, TX 78701

Re: Application #11245/Bar T Apartments

Dear Mr. Gouris:

I write as counsel for Bar T Apartments, LLC (the "Applicant"), Bar T Region 4 Holdings, LLC (the "Managing Member"), Bar T Development, LLC (the "Developer") and Mr. Michael Wohl (the "Principal/Guarantor") in connection with the Applicant's submission (the "Application") to the Texas Department of Housing and Community Affairs ("TDHCA") for an allocation of federal low income housing tax credits and, in particular, in response to a challenge to the Application filed with TDHCA and received by the Applicant (the "Challenge").

The Challenge alleges that Applicant and its Application attempted to circumvent the \$2,000,000 credit limitation rule set forth in Section 49.5(b) of the 2011 TDHCA Qualified Allocation Plan (the "QAP"). The Challenge asserts that the Application is somehow "related" to Application #11248 (Singing Oaks, the principal/guarantor of which is Mr. Mitchell Friedman) and Application #11246 (Tylor Grand, the principal/guarantor of which is Mr. Louis Wolfson III).

For the reasons set forth below, neither the Applicant, the Managing Member, the Developer or the Principal/Guarantor of the Bar T Apartments application/development is a "Related Party", "Affiliate" or "Principal" of the other two applications referenced above (Singing Oaks and Tylor Grand), and there is no connection or affiliation between the Bar T Apartments application and those submitted by the other two applicants referenced above. As such, none of the three applications referenced above are in any way connected to each other, and the \$2,000,000 credit limit should be applied separately to each such application and not to

Mr. Tom Gouris June 23, 2011 Page 2 of 4

the three applications as a group, given the lack of any relationship between those three applications.

The primary arguments (as I understand them) set forth in the Challenge, and our responses to each, are as follows:

1. The applications are connected due to the relationship of Messrs. Friedman, Wolfson and Wohl in Pinnacle Housing Group, LLC ("Pinnacle").

Pinnacle has no connection to any of the three applications submitted to TDHCA. Pinnacle is not acting as an applicant, developer or guarantor under any of the three applications. Pinnacle does not in any way "control", and is not under common control with, any of entities referenced in any of the three applications referenced herein. Pinnacle has no ownership or fee interest in any of the three applications, and will not be performing any services or otherwise be involved in any way in any of the three proposed developments. The fact that Messrs. Friedman, Wohl and Wolfson have undertaken prior transactions under the Pinnacle entity is irrelevant to the three applications submitted in this year's TDHCA funding cycle; Each of the three persons referenced above (Friedman, Wohl and Wolfson) has determined to "go it alone" and form their own applicant, managing member and developer entities and provide their sole individual guarantees, without involvement of any of the other two persons or Pinnacle Housing Group, LLC, in this year's Texas funding cycle. The fact that they may choose to do business together in other states and/or other funding cycles is simply not relevant here. Obviously, developers are free to do business in whatever form of entity they see fit, so long as such entities do not run afoul of applicable rules.

As is evidenced by the equity commitment provided by Wells Fargo to each of the three applications discussed herein, Wells Fargo is looking to the guaranty of the applicant, managing member and principal/guarantor of each free standing transaction, and is not looking for the guaranty of any other person (for example, in Bar T Apartments, Mr. Wohl is the sole individual guarantor).

The fact that Messrs. Friedman, Wohl and Wolfson may be doing business together in Pinnacle Housing Group, LLC does not mean, under the applicable Texas rules, that they (or the three applications submitted by them in this year's Texas funding cycle) are in any way "related" or "affiliated". None of the three persons referenced above is a "principal", "related party" or "affiliate" of any application other than the one directly submitted by it. None of the three persons "controls" in any way any applicant, managing member, or developer other than the applicant/managing member/developer entity referenced in the application directly submitted by it.

Mr. Wohl has no relationship to any of the entities referenced in the Tylor Grand and Singing Oaks applications. Mr. Friedman has no relationship to any of the entities referenced in the Tylor Grand and Bar T Apartments applications. Mr. Wolfson has no relationship to any of the entities referenced in the Singing Oaks and Bar T Apartments applications.

Mr. Tom Gouris June 23, 2011 Page 3 of 4

2. Name change of managing member of each applicant shows "negligent material misrepresentation" which should result in disqualification of each application.

Prior to the submission of its Application, the Managing Member filed an amendment to its Articles of Organization with the Florida Secretary of State, changing its name from PHG TX Region 4, LLC to Bar T Region 4 Holding, LLC. This was done in response from the Texas Secretary of State that the original name of the Managing Member could not be reserved in Texas due to its similarity to another Texas entity. Hence, Mr. Wohl changed the name with the Florida Secretary of State on February 15, 2011 to Bar T Region 4 Holding LLC. There is no intent to deceive or misrepresent in any way; Mr. Wohl was merely responding to the instruction of the Texas Secretary of State. Please see the attached documentation to this effect. Pinnacle Housing Group, LLC does not have (and has never had) any affiliation or involvement in any way with this entity. The fact that the phrase "PHG" appeared in the original name of the Managing Member entity means nothing; names of entities do not in any way connote ownership or affiliation.

3. Email addresses and mailing addresses show "affiliation" or "related party" status.

Obviously, there is no rule requiring Messrs. Friedman, Wohl and Wolfson to physically separate their Miami offices or adopt new email addresses with different (non-Pinnacle suffixes) in order to transact business entirely separately from each other in Texas.

4. Annual Report filings for Managing Member entities.

The Challenge notes that Mr. Deutch is, in the Annual Report filed with Florida for each of the three managing member entities for each of the three applications referenced above, the "managing member of the GP of the applicant". This is wrong on several levels. Mr. Deutch was erroneously listed on each of the three annual reports (filed on Florida on April 29, 2011) as the vice-president of the managing member for each of the three applicants discussed herein; on June 21, 2011, the annual reports were refiled and corrected reflecting that, with respect to each managing member of each applicant discussed herein, the sole officer/managing member of each such entity is the individual whose is the principal/guarantor of such application. See attached documentation. In other words, Mr. Friedman is the sole managing member of Singing Oaks Region 3 Holding, and Mr. Deutch has no affiliation therewith. Similarly, Mr. Wolfson is the sole managing member of Tylor Region 2 Holding, LLC, and Mr. Deutch has no affiliation therewith. Finally, Mr. Wohl is the sole managing member of Bar T Region 4 Holding, LLC, and Mr. Deutch has no affiliation therewith.

Mr. Tom Gouris June 23, 2011 Page 4 of 4

#### 5. Other "affiliations" alleged.

The Challenge also makes reference to Ms. Lisa Stephens as being an "affiliate" of the three applications discussed herein. In fact, Ms. Stephens is not affiliated with any of the three transactions discussed herein, other than in her capacity as a "Development Consultant" to each of those transactions, which is expressly excluded from the definition of Affiliate under Section 49.5(b)(4) of the QAP. Ms. Stephens has no other relationship with any of the three applications discussed herein other than as set forth immediately above.

#### 6. Rule Interpretation.

At a meeting with members of the TAAHP Board and Tim Irvine (then General Counsel and currently Acting Executive Director) and Tom Gouris (Deputy Executive Director for Housing Programs) regarding the QAP on August 9, 2010, the Texas based consultants on staff for Singing Oaks had a specific discussion regarding TDHCA's interpretation of the \$2 million cap. At that time, it was brought to TDHCA's attention that their interpretation of this clause was causing principals from existing strong development partnerships to form new separate entities and do developments on their own. Department staff acknowledged that they knew this was a common occurrence, and that while the individuals may not be as financially sound as the development partnerships, as long as they were completely independent for those particular deals, they would meet the requirements of the QAP.

#### 7. Staff Determinations.

TDHCA reviewed the experience of each of Messrs. Friedman, Wohl and Wolfson each individually and determined that each has sufficient experience and wherewithal to develop these properties without any reliance on Pinnacle Housing Group or other persons as evidenced by the experience certificates issued to each by TDHCA (see attached documentation).

TDHCA staff has completed their underwriting reports for Tylor Grand and Singing Oaks and has specifically determined that no related party status or identity of interest exists among the applicants, their managing members and developers regardless of their other involvements with Pinnacle Housing Group.

Please do not hesitate to contact me if you have any questions concerning this matter. Thank you for the opportunity to be of assistance.

Sincerely

Gary J. Coher

GJC/mar Attachment

MIADOCS 5468479 1

# OPERATING AGREEMENT PHG TX REGION 4, LLC (a Florida Limited Liability Company)

#### RECITAL

The Member desires to form PHG TX Region 4, LLC, a limited liability company (the "Company"), under the Florida Limited Liability Company Act (the "Act") for the purposes set forth herein, and, accordingly, desires to enter into this Operating Agreement in order to set forth the terms and conditions of the business and affairs of the Company and to determine the rights and obligations of its Member.

NOW, THEREFORE, the Member, intending to be legally bound by this Operating Agreement, hereby agrees that the limited liability company operating agreement of the Company shall be as follows:

- 1. <u>Organization</u>. The Member hereby organizes the Company as a single-member Florida limited liability company pursuant to the provisions of the Act.
- 2. <u>Purpose</u>; <u>Powers</u>. The purpose of the Company shall be to engage in any lawful business that may be engaged in by a limited liability company organized under the Act, as such business activities may be determined by the Member from time to time. The Company shall have the authority to do all things necessary or convenient to accomplish its purpose and operate its business as described in this Section 2. The Company shall have all powers of a limited liability company under the Act and the power to do all things necessary or convenient to accomplish its purpose and operate its business as described in this Section 2.
- 3. Officers. The Member may elect a President, a Secretary, a Treasurer and one or more Vice-Presidents and such other officers and assistant officers and agents of the Company as may be deemed desirable by the Member. Any two or more offices may be held by the same person. All officers shall serve until their respective successors are elected and qualify.

#### a. Duties.

- (1) <u>President</u>. The President shall preside at all meetings of the Member and shall have general and active management of the business and affairs of the Company. The President shall execute on behalf of the Company, all instruments requiring such execution except to the extent the signing and execution thereof may be expressly delegated by the Member to some other officer or agent of the Company.
- (2) <u>Vice-President</u>. In case of the office of the President becoming vacant by death, resignation, or otherwise, or in case of the absence of the President, or his or her disability to discharge the duties of his office, such duties shall, for the time being, devolve upon the Vice-President, first in order of election, who shall do and perform such other acts as the Member or the President may, from time to time, authorize him or her to do.
- (3) Secretary. The Secretary shall act under the direction of the President. The Secretary shall take the minutes of all meetings of the Member and may sign, execute and deliver such documents and instruments as may be appropriately signed and executed in the name of the Company by a Secretary. The Secretary shall give, or cause to be given, notice of all meetings of the Member, and shall perform such other duties as may be prescribed by the President or the Member.
- (4) <u>Treasurer</u>. The Treasurer shall act under the direction of the President. Subject to the direction of the President, the Treasurer shall have custody of the Company=s funds and securities and shall keep full and accurate accounts of receipts and disbursements in books belonging to the Company and shall deposit all moneys and other valuable effects in the name and to the credit of the Company in such depositories as may be designated by the Member. The Treasurer shall disburse the funds of the Company as may be ordered by the President or the Member, taking proper vouchers for such disbursements, and shall render to the President and the Member, at its regular meetings, or when the Member so requires, an account of all transactions as Treasurer and of the financial condition of the Company.
- b. <u>Vacancies</u>. Any vacancy occurring among the officers of the Company may be filled by the Member. A person elected to fill a vacancy shall hold office only until the next annual meeting of the Member and until his or her successor shall have been duly elected and qualified.
- c. <u>Removal</u>. Any officer of the Company may be removed, with or without cause, by the Member at a meeting of the Member called expressly for that purpose.
- d. <u>Resignation</u>. Any officer of the Company may resign upon written notice being made to the Member. The resignation is effective upon receipt of the written notice by the Member.
- 4. <u>Capital</u>. The name, address and value of the initial Capital Contribution of the Member shall be set forth on Schedule A attached hereto. The Member shall have no obligation to

make any additional capital contributions to the Company. The Member may make additional contributions of capital to the Company as the Member determines are necessary, appropriate or desirable.

- 5. <u>Rights, Power and Authority of the Member</u>. The Member shall have the full and exclusive right, power and authority to manage the affairs of the Company, to make all decisions with respect thereto and to do or cause to be done any and all acts or things deemed by the Member to be necessary, appropriate or desirable to carry out or further the business of the Company.
- 6. <u>Liability of the Member</u>. Except as otherwise provided by the Act, the debts, obligations and liabilities of the Company, whether arising in contract, tort or otherwise, shall be solely the debts, obligations and liabilities of the Company, and the Member shall not be obligated personally for any such debt, obligation or liability of the Company solely by reason of being a member.
- 7. <u>Indemnification</u>. The Company shall indemnify the Member and any of the Member=s agents, affiliates, successors or assigns (individually, an "Indemnified Party") against any and all judgments, costs, losses, liabilities and damages (including attorneys= fees and expenses) paid or incurred by the Indemnified Party in connection with the activities of the Company or in dealing with third parties on behalf of the Company, to the fullest extent provided or allowed by law.
- 8. <u>Dissolution and Winding-up of the Company</u>. The Company shall be dissolved upon the first to occur of (a) the written consent of the Member or (b) the entry of a decree of judicial dissolution under the Act.

IN WITNESS WHEREOF, this Operating Agreement has been made and executed by the Member effective as of the date first written above.

MEMBER:

Michael Wohl

#### **SCHEDULE A**

## NAME, ADDRESS AND INITIAL CAPITAL CONTRIBUTION OF THE MEMBER

Name of Member	Address of Member	Value of Initial Capital Contribution <u>of Member</u>
Michael Wohl	1921 Abbey Road West Palm Beach, FL 33415	\$10.00

# WRITTEN CONSENT OF THE SOLE MEMBER OF PHG TX REGION 4, LLC IN LIEU OF A MEETING

AS OF Jecember 1, 2010

The undersigned sole Member of PHG TX Region 4, LLC, a Florida limited liability company (the "Company"), does hereby adopt the following resolutions by written consent in lieu of a meeting effective as of the date first written above:

RESOLVED, that a certified copy of the Articles of Organization of the Company (the "Articles of Organization") which were filed with the Florida Department of State on December 21, 2010 is ordered to be inserted in the Company's Minute Book as part of the permanent records of the Company;

FURTHER RESOLVED, that a copy of the Company's Operating Agreement, effective as of <u>Jecumber</u>, 20, is ordered to be inserted in the Company's Minute Book as part of the permanent records of the Company;

FURTHER RESOLVED, that the designation of Brian J. McDonough as Registered Agent of the Company made at the time of filing the Articles of Organization is hereby approved, adopted, ratified and confirmed;

FURTHER RESOLVED, that the fiscal year of the Company shall end on the last day of December in each year;

FURTHER RESOLVED, that the Member is authorized, empowered and directed to open an account with a bank or banks of his choice and to deposit therein all funds of the Company. All drafts, checks and notes of the Company, payable on said account, shall be made in the name of the Company, signed by the parties designated in the corporate banking resolution;

FURTHER RESOLVED, that any resolution required by the bank to effect the foregoing is hereby adopted as the action of the sole Member of the Company, and the Member is hereby directed to append a copy of such resolution to a copy of these resolutions in the Company's Minute Book;

FURTHER RESOLVED, that the Member is authorized to pay on behalf of the Company all fees and expenses incident to and necessary for the organization of the Company;

FURTHER RESOLVED, that the Member or any appropriate officer of the Company be, and each of them hereby is, authorized and directed on behalf of and in the name of the Company, to take such action, execute such documents and incur and pay such expenses as may be necessary or appropriate to carry out the foregoing resolutions and to effectuate the transactions and other matters authorized thereby.

IN WITNESS WHEREOF, the undersigned sole Member of the Company has adopted and approved the foregoing resolutions effective as of the date first above written.

**SOLE MEMBER:** 

Michael Wohl

MF RCV'D Fri 6/24/2011 1:46 PM



February 16, 2011

## FLORIDA DEPARTMENT OF STATE Division of Corporations

BAR T REGION 4 HOLDING, LLC 9400 S. DADELAND BLVD., STE. 100 MIAMI, FL 33156

Re: Document Number L10000130349

The Articles of Amendment to the Articles of Organization for PHG TX REGION 4, LLC which changed its name to BAR T REGION 4 HOLDING, LLC, a Florida limited liability company, were filed on February 15, 2011.

The certification you requested is enclosed. To be official, the certification for a certified copy must be attached to the original document that was electronically submitted and filed under FAX audit number H11000040344.

Should you have any questions regarding this matter, please telephone (850) 245-6051, the Registration Section.

Barbara Bostick
Regulatory Specialist II
Division of Corporations

Letter Number: 111A00003968



Bepartment of State

I certify the attached is a true and correct copy of Articles of Amendment, filed on February 15, 2011, to the Articles of Organization for PHG TX REGION 4, LLC which changed its name to BAR T REGION 4 HOLDING, LLC, a Florida limited liability company, as shown by the records of this office.

I further certify the document was electronically received under FAX audit number H11000040344. This certificate is issued in accordance with section 15.16, Florida Statutes, and authenticated by the code noted below

The document number of this limited liability company is L10000130349.

Authentication Code: 111A00003968-021611-L10000130349-1/1

respect to inverse reviews

oral bir bildə yağı inlatalı ilk cət**bir** turk

dobument/wis/elebtrofileslly/received.

overwasynis, wideth chrope Abbijiles of Objani

Given under my hand and the Great Seal of the State of Florida, at Tallahassee, the Capital, this the Sixteenth day of February, 2011

Kurt S. Wrowning Secretary of State

#### ARTICLES OF AMENDMENT TO ARTICLES OF ORGANIZATION OF PHG TX REGION 4, LLC

- 1. The Articles of Organization of PHG TX Region 4, LLC, a Florida limited liability company, were filed on December 21, 2010 and assigned document number L10000130349.
  - 2. This amendment is submitted to amend the following:

#### **ARTICLE I - NAME**

The name of the limited liability company is Bar T Region 4 Holding, LLC.

IN WITNESS WHEREOF, the undersigned has executed these Articles of Amendment as of the \_\_\_\_\_ day of February 2011.

Brian J. McDonough

Authorized Representative

Corporations Section P.O.Box 13697 6/24/2011 1:46 PM Austin, Texas 78711-3697



#### Office of the Secretary of State

February 07, 2011

Attn: Lisa Stephens Lisa Stephens 9400 S. Dadeland Blvd., Ste. 100 Miami, FL 33156 USA

**Batch Number: 35302545 Document Number: 353025450011** 

Re: PHG TX Region 4, LLC

Application for Name Reservation

This office has received and reviewed the above referenced document. The review reveals the following objections to the filing of the document. The document and any checks submitted in payment of statutory fees are returned to you for correction and resubmission. If payment of fees were to be charged to a credit card, LegalEase®, or a SOS client account, the account has not been charged.

1. The entity name is not available because it is similar to that of an existing entity. The name may be used only if written consent to use the name is obtained from the entity named below. Form 509 can be used to give written consent. For a preliminary check on name availability you may call (512) 463-5555 or e-mail corpinfo@sos.state.tx.us

Filing Number	Entity Name	RA Name	RA Address
800757145	PHG Tx. Management Corp.	Brian McCabe	400 W. 15th St, Ste 200, Austin, TX, 78701

2. An electronic web filing that has been rejected cannot be "re-submitted" or re-transmitted. In order to proceed with the filing, a new session must be initiated and a new web document meeting the statutory requirements must be created and transmitted. The filing fee for the document has not been deducted from your client account or charged to your credit card.

Sincerely,

Lisa Sartin

Phone: (512) 463-5555 Fax: (512) 463-5709
Prepared by: LSARTIN TID: 10004

Dial: 7-1-1 for Relay Services Document: 353025450011 Corporations Section P.O.Box 13697 6/24/2011 1:46 PM Austin, Texas 78711-3697



### Office of the Secretary of State

Corporations Section Business & Public Filings Division 512-463-5583

Phone: (512) 463-5555

Prepared by: LSARTIN

Fax: (512) 463-5709 Dial: 7-1-1 for Relay Services
TID: 10004 Document: 353025450011

## STEARNS WEAVER MILLER WEISSLER ALHADEFF & SITTERSON, P.A.

Museum Tower 150 West Flagler Street, Suite 2200 Miami, FL 33130 (305) 789-3200 stearnsweaver.com

June 23, 2011

Mr. Tom Gouris
Deputy Executive Director
Texas Department of Housing and Community Affairs
221 East 11th Street
Austin, TX 78701

RE: Singing Oaks Region 3 Holding, LLC

Tylor Region 2 Holding, LLC Bar T Region 4 Holding, LLC

Dear Mr. Gouris:

The above referenced entities were formed by this office on December 21, 2010 as single-member Florida limited liablity companies (the "Companies"). Pursuant to our records, David O. Deutch has not been a member of the Companies. The annual reports that were filed on April 29, 2011 with the Florida Department of State on behalf of the Companies erroneously indicated that David O. Deutch was Vice President. Amended annual reports were filed with the Florida Department of State on June 21, 2011 to reflect the correct members of the Companies.

Sincerely,

Brian J. McDonough

DOCUMENT# L10000130349

**Entity Name:** BAR T REGION 4 HOLDING, LLC

FILED Jun 21, 2011 Secretary of State

Current Principal Place of Business: New Principal Place of Business:

9400 S. DADELAND BLVD., STE. 100 9400 S. DADELAND BLVD. MIAMI, FL 33156 9400 S. DADELAND BLVD.

SUITE 100 MIAMI, FL 33156

Current Mailing Address: New Mailing Address:

9400 S. DADELAND BLVD., STE. 100 9400 S. DADELAND BLVD. MIAMI, FL 33156 9400 S. DADELAND BLVD.

SUITE 100 MIAMI, FL 33156

FEI Number: FEI Number Applied For (X) FEI Number Not Applicable ( ) Certificate of Status Desired ( )

Name and Address of Current Registered Agent: Name and Address of New Registered Agent:

MCDONOUGH, BRIAN J 2200 MUSEUM TOWER 150 W. FLAGLER STREET MIAMI, FL 33130 US

The above named entity submits this statement for the purpose of changing its registered office or registered agent, or both, in the State of Florida.

SIGNATURE:

Electronic Signature of Registered Agent

Date

#### **MANAGING MEMBERS/MANAGERS:**

Title: MGM

Name: WOHL, MICHAEL

Address: 9400 S. DADELAND BLVD., STE. 100

City-St-Zip: MIAMI, FL 33156

I hereby certify that the information indicated on this report is true and accurate and that my electronic signature shall have the same legal effect as if made under oath; that I am a managing member or manager of the limited liability company or the receiver or trustee empowered to execute this report as required by Chapter 608, Florida Statues.

SIGNATURE: MICHAEL WOHL MGM 06/21/2011

Electronic Signature of Signing Managing Member, Manager, or Authorized Representative / Date





GARY J. COHEN Member Florida Bar (305) 347-7308 Direct Telephone (305) 347-7808 Direct Facsimile

E-MAIL ADDRESS: gcohen@shutts.com

June 23, 2011

Mr. Tom Gouris
Deputy Executive Director
Texas Department of Housing and Community Affairs
221 East 11th Street
Austin, TX 78701

Re: Application #11246/Tylor Grand

Dear Mr. Gouris:

I write as counsel for Tylor Grand, LLC (the "Applicant"), Tylor Region 2 Holdings, LLC (the "Managing Member"), Tylor Grand Development, LLC (the "Developer") and Mr. Louis Wolfson III (the "Principal/Guarantor") in connection with the Applicant's submission (the "Application") to the Texas Department of Housing and Community Affairs ("TDHCA") for an allocation of federal low income housing tax credits and, in particular, in response to a challenge to the Application filed with TDHCA and received by the Applicant (the "Challenge").

The Challenge alleges that Applicant and its Application attempted to circumvent the \$2,000,000 credit limitation rule set forth in Section 49.5(b) of the 2011 TDHCA Qualified Allocation Plan (the "QAP"). The Challenge asserts that the Application is somehow "related" to Application #11245 (Bar T Apartments, the principal/guarantor of which is Mr. Michael Wohl) and Application #11248 (Singing Oaks, the principal/guarantor of which is Mr. Mitchell Friedman).

For the reasons set forth below, neither the Applicant, the Managing Member, the Developer or the Principal/Guarantor of the Tylor Grand application/development is a "Related Party", "Affiliate" or "Principal" of the other two applications referenced above (Bar T Apartments and Singing Oaks), and there is no connection or affiliation between the Tylor Grand application and those submitted by the other two applicants referenced above. As such, none of the three applications referenced above are in any way connected to each other, and the \$2,000,000 credit limit should be applied separately to each such application and not to the three applications as a group, given the lack of any relationship between those three applications.

1500 Miami Center • 201 South Biscayne Boulevard, Miami, Florida 33131 • ph 305.358.6300 • fx 305.381.9982 • www.shutts.com

Mr. Tom Gouris June 23, 2011 Page 2 of 4

The primary arguments (as I understand them) set forth in the Challenge, and our responses to each, are as follows:

1. The applications are connected due to the relationship of Messrs. Friedman, Wolfson and Wohl in Pinnacle Housing Group, LLC ("Pinnacle").

Pinnacle has no connection to any of the three applications submitted to TDHCA. Pinnacle is not acting as an applicant, developer or guarantor under any of the three applications. Pinnacle does not in any way "control", and is not under common control with, any of entities referenced in any of the three applications referenced herein. Pinnacle has no ownership or fee interest in any of the three applications, and will not be performing any services or otherwise be involved in any way in any of the three proposed developments. The fact that Messrs. Friedman, Wohl and Wolfson have undertaken prior transactions under the Pinnacle entity is irrelevant to the three applications submitted in this year's TDHCA funding cycle; Each of the three persons referenced above (Friedman, Wohl and Wolfson) has determined to "go it alone" and form their own applicant, managing member and developer entities and provide their sole individual guarantees, without involvement of any of the other two persons or Pinnacle Housing Group, LLC, in this year's Texas funding cycle. The fact that they may choose to do business together in other states and/or other funding cycles is simply not relevant here. Obviously, developers are free to do business in whatever form of entity they see fit, so long as such entities do not run afoul of applicable rules.

As is evidenced by the equity commitment provided by Wells Fargo to each of the three applications discussed herein, Wells Fargo is looking to the guaranty of the applicant, managing member and principal/guarantor of each free standing transaction, and is not looking for the guaranty of any other person (for example, in Tylor Grand, Mr. Wolfson is the sole individual guarantor).

The fact that Messrs. Friedman, Wohl and Wolfson may be doing business together in Pinnacle Housing Group, LLC does not mean, under the applicable Texas rules, that they (or the three applications submitted by them in this year's Texas funding cycle) are in any way "related" or "affiliated". None of the three persons referenced above is a "principal", "related party" or "affiliate" of any application other than the one directly submitted by it. None of the three persons "controls" in any way any applicant, managing member, or developer other than the applicant/managing member/developer entity referenced in the application directly submitted by it.

Mr. Wolfson has no relationship to any of the entities referenced in the Singing Oaks and Bar T Apartments applications. Mr. Wohl has no relationship to any of the entities referenced in the Tylor Grand and Singing Oaks applications. Mr. Friedman has no relationship to any of the entities referenced in the Tylor Grand and Bar T Apartments applications.

2. Name change of managing member of each applicant shows "negligent material misrepresentation" which should result in disqualification of each application.

1500 Miami Center • 201 South Biscayne Boulevard, Miami, Florida 33131 • ph 305.358.6300 • fx 305.381.9982 • www.shutts.com

Mr. Tom Gouris June 23, 2011 Page 3 of 4

Prior to the submission of its Application, the Managing Member filed an amendment to its Articles of Organization with the Florida Secretary of State, changing its name from PHG TX Region 2, LLC to Tylor Region 2 Holding, LLC. This was done in response from the Texas Secretary of State that the original name of the Managing Member could not be reserved in Texas due to its similarity to another Texas entity. Hence, Mr. Wolfson changed the name with the Florida Secretary of State on February 15, 2011 to Tylor Region 2 Holding LLC. There is no intent to deceive or misrepresent in any way; Mr. Wolfson was merely responding to the instruction of the Texas Secretary of State. Please see the attached documentation to this effect. Pinnacle Housing Group, LLC does not have (and has never had) any affiliation or involvement in any way with this entity. The fact that the phrase "PHG" appeared in the original name of the Managing Member entity means nothing; names of entities do not in any way connote ownership or affiliation.

3. Email addresses and mailing addresses show "affiliation" or "related party" status.

Obviously, there is no rule requiring Messrs. Friedman, Wohl and Wolfson to physically separate their Miami offices or adopt new email addresses with different (non-Pinnacle suffixes) in order to transact business entirely separately from each other in Texas.

4. Annual Report filings for Managing Member entities.

The Challenge notes that Mr. Deutch is, in the Annual Report filed with Florida for each of the three managing member entities for each of the three applications referenced above, the "managing member of the GP of the applicant". This is wrong on several levels. Mr. Deutch was erroneously listed on each of the three annual reports (filed on Florida on April 29, 2011) as the vice-president of the managing member for each of the three applicants discussed herein; on June 21, 2011, the annual reports were refiled and corrected reflecting that, with respect to each managing member of each applicant discussed herein, the sole officer/managing member of each such entity is the individual whose is the principal/guarantor of such application. See attached documentation. In other words, Mr. Friedman is the sole managing member of Singing Oaks Region 3 Holding, and Mr. Deutch has no affiliation therewith. Similarly, Mr. Wolfson is the sole managing member of Tylor Region 2 Holding, LLC, and Mr. Deutch has no affiliation therewith. Finally, Mr. Wohl is the sole managing member of Bar T Region 4 Holding, LLC, and Mr. Deutch has no affiliation therewith.

Mr. Tom Gouris June 23, 2011 Page 4 of 4

#### 5. Other "affiliations" alleged.

The Challenge also makes reference to Ms. Lisa Stephens as being an "affiliate" of the three applications discussed herein. In fact, Ms. Stephens is not affiliated with any of the three transactions discussed herein, other than in her capacity as a "Development Consultant" to each of those transactions, which is expressly excluded from the definition of Affiliate under Section 49.5(b)(4) of the QAP. Ms. Stephens has no other relationship with any of the three applications discussed herein other than as set forth immediately above.

#### 6. Rule Interpretation.

At a meeting with members of the TAAHP Board and Tim Irvine (then General Counsel and currently Acting Executive Director) and Tom Gouris (Deputy Executive Director for Housing Programs) regarding the QAP on August 9, 2010, the Texas based consultants on staff for Singing Oaks had a specific discussion regarding TDHCA's interpretation of the \$2 million cap. At that time, it was brought to TDHCA's attention that their interpretation of this clause was causing principals from existing strong development partnerships to form new separate entities and do developments on their own. Department staff acknowledged that they knew this was a common occurrence, and that while the individuals may not be as financially sound as the development partnerships, as long as they were completely independent for those particular deals, they would meet the requirements of the QAP.

#### 7. Staff Determinations.

TDHCA reviewed the experience of each of Messrs. Friedman, Wohl and Wolfson each individually and determined that each has sufficient experience and wherewithal to develop these properties without any reliance on Pinnacle Housing Group or other persons as evidenced by the experience certificates issued to each by TDHCA (see attached documentation).

TDHCA staff has completed their underwriting reports for Tylor Grand and Singing Oaks and has specifically determined that no related party status or identity of interest exists among the applicants, their managing members and developers regardless of their other involvements with Pinnacle Housing Group.

Please do not hesitate to contact me if you have any questions concerning this matter. Thank you for the opportunity to be of assistance.

Sincerely,

Sept y

Gary

GJC/mar Attachment

MIADOCS 5468417 2

1500 Miami Center • 201 South Biscayne Boulevard, Miami, Florida 33131 • ph 305.358.6300 • fx 305.381.9982 • www.shutts.com

# OPERATING AGREEMENT PHG TX REGION 2, LLC (a Florida Limited Liability Company)

#### RECITAL

The Member desires to form PHG TX Region 2, LLC, a limited liability company (the "Company"), under the Florida Limited Liability Company Act (the "Act") for the purposes set forth herein, and, accordingly, desires to enter into this Operating Agreement in order to set forth the terms and conditions of the business and affairs of the Company and to determine the rights and obligations of its Member.

NOW, THEREFORE, the Member, intending to be legally bound by this Operating Agreement, hereby agrees that the limited liability company operating agreement of the Company shall be as follows:

- 1. <u>Organization</u>. The Member hereby organizes the Company as a single-member Florida limited liability company pursuant to the provisions of the Act.
- 2. <u>Purpose</u>; <u>Powers</u>. The purpose of the Company shall be to engage in any lawful business that may be engaged in by a limited liability company organized under the Act, as such business activities may be determined by the Member from time to time. The Company shall have the authority to do all things necessary or convenient to accomplish its purpose and operate its business as described in this Section 2. The Company shall have all powers of a limited liability company under the Act and the power to do all things necessary or convenient to accomplish its purpose and operate its business as described in this Section 2.
- 3. Officers. The Member may elect a President, a Secretary, a Treasurer and one or more Vice-Presidents and such other officers and assistant officers and agents of the Company as may be deemed desirable by the Member. Any two or more offices may be held by the same person. All officers shall serve until their respective successors are elected and qualify.

#### a. Duties.

- (1) <u>President</u>. The President shall preside at all meetings of the Member and shall have general and active management of the business and affairs of the Company. The President shall execute on behalf of the Company, all instruments requiring such execution except to the extent the signing and execution thereof may be expressly delegated by the Member to some other officer or agent of the Company.
- (2) <u>Vice-President</u>. In case of the office of the President becoming vacant by death, resignation, or otherwise, or in case of the absence of the President, or his or her disability to discharge the duties of his office, such duties shall, for the time being, devolve upon the Vice-President, first in order of election, who shall do and perform such other acts as the Member or the President may, from time to time, authorize him or her to do.
- (3) <u>Secretary</u>. The Secretary shall act under the direction of the President. The Secretary shall take the minutes of all meetings of the Member and may sign, execute and deliver such documents and instruments as may be appropriately signed and executed in the name of the Company by a Secretary. The Secretary shall give, or cause to be given, notice of all meetings of the Member, and shall perform such other duties as may be prescribed by the President or the Member.
- (4) <u>Treasurer</u>. The Treasurer shall act under the direction of the President. Subject to the direction of the President, the Treasurer shall have custody of the Company=s funds and securities and shall keep full and accurate accounts of receipts and disbursements in books belonging to the Company and shall deposit all moneys and other valuable effects in the name and to the credit of the Company in such depositories as may be designated by the Member. The Treasurer shall disburse the funds of the Company as may be ordered by the President or the Member, taking proper vouchers for such disbursements, and shall render to the President and the Member, at its regular meetings, or when the Member so requires, an account of all transactions as Treasurer and of the financial condition of the Company.
- b. <u>Vacancies</u>. Any vacancy occurring among the officers of the Company may be filled by the Member. A person elected to fill a vacancy shall hold office only until the next annual meeting of the Member and until his or her successor shall have been duly elected and qualified.
- c. <u>Removal</u>. Any officer of the Company may be removed, with or without cause, by the Member at a meeting of the Member called expressly for that purpose.
- d. <u>Resignation</u>. Any officer of the Company may resign upon written notice being made to the Member. The resignation is effective upon receipt of the written notice by the Member.
- 4. <u>Capital</u>. The name, address and value of the initial Capital Contribution of the Member shall be set forth on Schedule A attached hereto. The Member shall have no obligation to

make any additional capital contributions to the Company. The Member may make additional contributions of capital to the Company as the Member determines are necessary, appropriate or desirable.

- 5. Rights, Power and Authority of the Member. The Member shall have the full and exclusive right, power and authority to manage the affairs of the Company, to make all decisions with respect thereto and to do or cause to be done any and all acts or things deemed by the Member to be necessary, appropriate or desirable to carry out or further the business of the Company.
- 6. <u>Liability of the Member</u>. Except as otherwise provided by the Act, the debts, obligations and liabilities of the Company, whether arising in contract, tort or otherwise, shall be solely the debts, obligations and liabilities of the Company, and the Member shall not be obligated personally for any such debt, obligation or liability of the Company solely by reason of being a member.
- 7. <u>Indemnification</u>. The Company shall indemnify the Member and any of the Member=s agents, affiliates, successors or assigns (individually, an "Indemnified Party") against any and all judgments, costs, losses, liabilities and damages (including attorneys= fees and expenses) paid or incurred by the Indemnified Party in connection with the activities of the Company or in dealing with third parties on behalf of the Company, to the fullest extent provided or allowed by law.
- 8. <u>Dissolution and Winding-up of the Company</u>. The Company shall be dissolved upon the first to occur of (a) the written consent of the Member or (b) the entry of a decree of judicial dissolution under the Act.

IN WITNESS WHEREOF, this Operating Agreement has been made and executed by the Member effective as of the date first written above.

MEMBER:

Louis Wolfson, III

#### SCHEDULE A

### NAME, ADDRESS AND INITIAL CAPITAL CONTRIBUTION OF THE MEMBER

Name of Member	Address of Member	Value of Initial Capital Contribution <u>of Member</u>
Louis Wolfson, III	23327 NW CR 236, Suite 60 High Springs, FL 32643	\$10.00

# WRITTEN CONSENT OF THE SOLE MEMBER OF PHG TX REGION 2, LLC IN LIEU OF A MEETING

AS OF December, 2010

The undersigned sole Member of PHG TX Region 2, LLC, a Florida limited liability company (the "Company"), does hereby adopt the following resolutions by written consent in lieu of a meeting effective as of the date first written above:

RESOLVED, that a certified copy of the Articles of Organization of the Company (the "Articles of Organization") which were filed with the Florida Department of State on December 21, 2010 is ordered to be inserted in the Company's Minute Book as part of the permanent records of the Company;

FURTHER RESOLVED, that a copy of the Company's Operating Agreement, effective as of Accompany's Minute Book as part of the permanent records of the Company;

FURTHER RESOLVED, that the designation of Brian J. McDonough as Registered Agent of the Company made at the time of filing the Articles of Organization is hereby approved, adopted, ratified and confirmed;

FURTHER RESOLVED, that the fiscal year of the Company shall end on the last day of December in each year;

FURTHER RESOLVED, that the Member is authorized, empowered and directed to open an account with a bank or banks of his choice and to deposit therein all funds of the Company. All drafts, checks and notes of the Company, payable on said account, shall be made in the name of the Company, signed by the parties designated in the corporate banking resolution;

FURTHER RESOLVED, that any resolution required by the bank to effect the foregoing is hereby adopted as the action of the sole Member of the Company, and the Member is hereby directed to append a copy of such resolution to a copy of these resolutions in the Company's Minute Book;

FURTHER RESOLVED, that the Member is authorized to pay on behalf of the Company all fees and expenses incident to and necessary for the organization of the Company;

FURTHER RESOLVED, that the Member or any appropriate officer of the Company be, and each of them hereby is, authorized and directed on behalf of and in the name of the Company, to take such action, execute such documents and incur and pay such expenses as may be necessary or appropriate to carry out the foregoing resolutions and to effectuate the transactions and other matters authorized thereby.

IN WITNESS WHEREOF, the undersigned sole Member of the Company has adopted and approved the foregoing resolutions effective as of the date first above written.

**SOLE MEMBER:** 

Louis Wolfson, III

#700648 v1

Z/16/Z011 8:Z1:Z9 AM PAGE Z/00Z Fax Server

MF RCV'D Fri 6/24/2011 1:45 PM



February 16, 2011

### FLORIDA DEPARTMENT OF STATE Division of Corporations

TYLOR REGION 2 HOLDING, LLC 9400 S DADELAND BLVD STE 100 MIAMI, FL 33156

Re: Document Number L10000130105

The Articles of Amendment to the Articles of Organization for PHG TX REGION 2, LLC which changed its name to TYLOR REGION 2 HOLDING, LLC, a Florida limited liability company, were filed on February 15, 2011.

The certification you requested is enclosed. To be official, the certification for a certified copy must be attached to the original document that was electronically submitted and filed under FAX audit number H11000040340.

Should you have any questions regarding this matter, please telephone (850) 245-6051, the Registration Section.

por ap de la como en la lación y els meses el co

Tammy Hampton Regulatory Specialist II Division of Corporations

Letter Number: 011A00003959

a to we have to these does deposite types it before the popular with a first term of the first of the feature of the first of the feature of the first of the fir

850-617-6381



Department of State

I certify the attached is a true and correct copy of Articles of Amendment, filed on February 15, 2011, to the Articles of Organization for PHG TX REGION 2, LLC which changed its name to TYLOR REGION 2 HOLDING, LLC, a Florida limited liability company, as shown by the records of this office.

I further certify the document was electronically received under FAX audit number H11000040340. This certificate is issued in accordance with section 15.16, Florida Statutes, and authenticated by the code noted below

The document number of this limited liability company is L10000130105.

ipathe actemies as a registrate or recept of Arcicles

Authentication Code: 011A00003959-021611-L10000130105-1/1

Given under my hand and the Great Seal of the State of Florida, at Tallahassee, the Capital, this the Sixteenth day of February, 2011

> Kurt S. Browning Secretary of State

#### ARTICLES OF AMENDMENT TO ARTICLES OF ORGANIZATION OF PHG TX REGION 2, LLC

- 1. The Articles of Organization of PHG TX Region 2, LLC, a Florida limited liability company, were filed on December 21, 2010 and assigned document number L10000130105.
  - 2. This amendment is submitted to amend the following:

#### **ARTICLE I - NAME**

The name of the limited liability company is Tylor Region 2 Holding, LLC.

IN WITNESS WHEREOF, the undersigned has executed these Articles of Amendment as of the \_\_\_\_\_\_ day of February 2011.

Brian J. McDonough Authorized Representative Corporations Section P.O.Box 13697 Austin, Texas 78711-3697



### Office of the Secretary of State

February 07, 2011

Attn: Lisa Stephens Lisa Stephens 9400 S. Dadeland Blvd., Ste. 100 Miami, FL 33156 USA

**Batch Number: 35302545 Document Number: 353025450004** 

Re: PHG TX Region 2, LLC

Application for Name Reservation

This office has received and reviewed the above referenced document. The review reveals the following objections to the filing of the document. The document and any checks submitted in payment of statutory fees are returned to you for correction and resubmission. If payment of fees were to be charged to a credit card, LegalEase®, or a SOS client account, the account has not been charged.

1. The entity name is not available because it is similar to that of an existing entity. The name may be used only if written consent to use the name is obtained from the entity named below. Form 509 can be used to give written consent. For a preliminary check on name availability you may call (512) 463-5555 or e-mail corpinfo@sos.state.tx.us

Filing Number	Entity Name	RA Name	RA Address
800757145	PHG Tx. Management Corp.	Brian McCabe	400 W. 15th St, Ste 200, Austin, TX, 78701

Sincerely,

Phone: (512) 463-5555

Prepared by: DHARRIS

Dee Harris Corporations Section Business & Public Filings Division 512-936-4447

Fax: (512) 463-5709 TID: 10004

Dial: 7-1-1 for Relay Services Document: 353025450004

## STEARNS WEAVER MILLER WEISSLER ALHADEFF & SITTERSON, P.A.

Museum Tower 150 West Flagler Street, Suite 2200 Miami, FL 33130 (305) 789-3200 stearnsweaver.com

June 23, 2011

Mr. Tom Gouris
Deputy Executive Director
Texas Department of Housing and Community Affairs
221 East 11th Street
Austin, TX 78701

RE: Singing Oaks Region 3 Holding, LLC

Tylor Region 2 Holding, LLC Bar T Region 4 Holding, LLC

Dear Mr. Gouris:

The above referenced entities were formed by this office on December 21, 2010 as single-member Florida limited liablity companies (the "Companies"). Pursuant to our records, David O. Deutch has not been a member of the Companies. The annual reports that were filed on April 29, 2011 with the Florida Department of State on behalf of the Companies erroneously indicated that David O. Deutch was Vice President. Amended annual reports were filed with the Florida Department of State on June 21, 2011 to reflect the correct members of the Companies.

Sincerely,

Brian J. McDonough

#### 2011 LIMITED LIABILITY COMPANY AMENDED ANNUAL REPORT

DOCUMENT# L10000130105M

**Current Principal Place of Business:** 

9400 S DADELAND BLVD STE 100

9400 S DADELAND BLVD STE 100

MIAMI, FL 33156

MIAMI, FL 33156

Entity Name: TYLOR REGION 2 HOLDING, LLC

FILED Jun 21, 2011 Secretary of State

New Principal Place of Business:

9400 S DADELAND BLVD

SUITE 100 MIAMI, FL 33156

Current Mailing Address: New Mailing Address:

9400 S DADELAND BLVD.

SUITE 100 MIAMI, FL 33156

FEI Number: FEI Number Applied For (X) FEI Number Not Applicable ( ) Certificate of Status Desired ( )

Name and Address of Current Registered Agent: Name and Address of New Registered Agent:

MCDONOUGH, BRIAN J 2200 MUSEUM TOWER 150 WEST FLAGLER STREET MIAMI, FL 33130 US

The above named entity submits this statement for the purpose of changing its registered office or registered agent, or both, in the State of Florida.

SIGNATURE:

Electronic Signature of Registered Agent

Date

#### **MANAGING MEMBERS/MANAGERS:**

Title: MGM

Name: WOLFSON, III, LOUIS

Address: 9400 S. DADELAND BLVD., STE. 100

City-St-Zip: MIAMI, FL 33156

I hereby certify that the information indicated on this report is true and accurate and that my electronic signature shall have the same legal effect as if made under oath; that I am a managing member or manager of the limited liability company or the receiver or trustee empowered to execute this report as required by Chapter 608, Florida Statues.

SIGNATURE: LOUIS WOLFSON, III MGM 06/21/2011



#### **RISK PROFILE**

# STRENGTHS/MITIGATING FACTORS Based on the average market rate units in the sub-market, the average rent savings is \$227/month or 34% Will offer lower rents than the immediately

- Will offer lower rents than the immediately adjacent multifamily properties
- 84% breakeven occupancy and low expense ratio are indicative of less sensitivity to adverse market changes
- No deferred developer fee provides cushion against cost increases and financing changes
- Visibility is good due to frontage on Catclaw.
- Development is close to the Mall of Abilene and other major retail outlets

#### WEAKNESSES/RISKS

- One-month concession on average rent is less than breakeven rent
- Limited investigation of site work requirements and costs has been done (i.e. soil testing, detention requirements, etc.)
- Direct construction costs are 9% lower than the Underwriter's estimate

#### **DEVELOPMENT TEAM**

#### PRIMARY CONTACTS

Name:	Louis Wolfson III	Relationship: Owner of Developer & Co-GP	
Email:	louisw@pinnaclehousing.com	Phone: (386) 454-0290 Fax:	
Name:	Sarah Dale	Relationship: S2A Development Consulting (Co-GP)	
Email:	sarah@s2adevelopment.com	Phone: (512) 698-3369 Fax: (512) 233-2269	

#### **KEY PRINCIPALS**

Related-Party Seller/Identity of Interest: No

- The Louis Wolfson III is a Co-General Partner and owner of the Developer for the transaction. Mr. Wolfson is a principal with Pinnacle Housing Group which is involved in a 2010 transaction that received an allocation. Pinnacle Housing Group's other partners are sponsoring other applications in the 2011 cycle.
- S2A Development Consulting is the Co-General Partner and serves as a consultant for several other applications in the 2011 cycle.



GARY J. COHEN Member Florida Bar (305) 347-7308 Direct Telephone (305) 347-7808 Direct Facsimile

E-MAIL ADDRESS: gcohen@shutts.com

June 23, 2011

Mr. Tom Gouris Deputy Executive Director Texas Department of Housing and Community Affairs 221 East 11th Street Austin, TX 78701

Re: Application #11248/Singing Oaks

Dear Mr. Gouris:

I write as counsel for Singing Oaks, LLC (the "Applicant"), Singing Oaks Region 3 Holdings, LLC (the "Managing Member"), Singing Oaks Development, LLC (the "Developer") and Mr. Mitchell Friedman (the "Principal/Guarantor") in connection with the Applicant's submission (the "Application") to the Texas Department of Housing and Community Affairs ("TDHCA") for an allocation of federal low income housing tax credits and, in particular, in response to a challenge to the Application filed with TDHCA and received by the Applicant (the "Challenge").

The Challenge alleges that Applicant and its Application attempted to circumvent the \$2,000,000 credit limitation rule set forth in Section 49.5(b) of the 2011 TDHCA Qualified Allocation Plan (the "QAP"). The Challenge asserts that the Application is somehow "related" to Application #11245 (Bar T Apartments, the principal/guarantor of which is Mr. Michael Wohl) and Application #11246 (Tylor Grand, the principal/guarantor of which is Mr. Louis Wolfson III).

For the reasons set forth below, neither the Applicant, the Managing Member, the Developer or the Principal/Guarantor of the Singing Oaks application/development is a "Related Party", "Affiliate" or "Principal" of the other two applications referenced above (Bar T Apartments and Tylor Grand), and there is no connection or affiliation between the Singing Oaks application and those submitted by the other two applicants referenced above. As such, none of the three applications referenced above are in any way connected to each other, and the \$2,000,000 credit limit should be applied separately to each such application and not to the three applications as a group, given the lack of any relationship between those three applications.

1500 Miami Center • 201 South Biscayne Boulevard, Miami, Florida 33131 • ph 305.358.6300 • fx 305.381.9982 • www.shutts.com

Mr. Tom Gouris June 23, 2011 Page 2 of 4

The primary arguments (as I understand them) set forth in the Challenge, and our responses to each, are as follows:

1. The applications are connected due to the relationship of Messrs. Friedman, Wolfson and Wohl in Pinnacle Housing Group, LLC ("Pinnacle").

Pinnacle has no connection to any of the three applications submitted to TDHCA. Pinnacle is not acting as an applicant, developer or guarantor under any of the three applications. Pinnacle does not in any way "control", and is not under common control with, any of entities referenced in any of the three applications referenced herein. Pinnacle has no ownership or fee interest in any of the three applications, and will not be performing any services or otherwise be involved in any way in any of the three proposed developments. The fact that Messrs. Friedman, Wohl and Wolfson have undertaken prior transactions under the Pinnacle entity is irrelevant to the three applications submitted in this year's TDHCA funding cycle; Each of the three persons referenced above (Friedman, Wohl and Wolfson) has determined to "go it alone" and form their own applicant, managing member and developer entities and provide their sole individual guarantees, without involvement of any of the other two persons or Pinnacle Housing Group, LLC, in this year's Texas funding cycle. The fact that they may choose to do business together in other states and/or other funding cycles is simply not relevant here. Obviously, developers are free to do business in whatever form of entity they see fit, so long as such entities do not run afoul of applicable rules.

As is evidenced by the equity commitment provided by Wells Fargo to each of the three applications discussed herein, Wells Fargo is looking to the guaranty of the applicant, managing member and principal/guarantor of each free standing transaction, and is not looking for the guaranty of any other person (for example, in Singing Oaks, Mr. Friedman is the sole individual guarantor).

The fact that Messrs. Friedman, Wohl and Wolfson may be doing business together in Pinnacle Housing Group, LLC does not mean, under the applicable Texas rules, that they (or the three applications submitted by them in this year's Texas funding cycle) are in any way "related" or "affiliated". None of the three persons referenced above is a "principal", "related party" or "affiliate" of any application other than the one directly submitted by it. None of the three persons "controls" in any way any applicant, managing member, or developer other than the applicant/managing member/developer entity referenced in the application directly submitted by it.

Mr. Friedman has no relationship to any of the entities referenced in the Tylor Grand and Bar T Apartments applications. Mr. Wohl has no relationship to any of the entities referenced in the Tylor Grand and Singing Oaks applications. Mr. Wolfson has no relationship to any of the entities referenced in the Singing Oaks and Bar T Apartments applications.

2. Name change of managing member of each applicant shows "negligent material misrepresentation" which should result in disqualification of each application.

1500 Miami Center • 201 South Biscayne Boulevard, Miami, Florida 33131 • ph 305.358.6300 • fx 305.381.9982 • www.shutts.com

Mr. Tom Gouris June 23, 2011 Page 3 of 4

Prior to the submission of its Application, the Managing Member filed an amendment to its Articles of Organization with the Florida Secretary of State, changing its name from PHG TX Region 3, LLC to Singing Oaks Region 3 Holding, LLC. This was done in response from the Texas Secretary of State that the original name of the Managing Member could not be reserved in Texas due to its similarity to another Texas entity. Hence, Mr. Friedman changed the name with the Florida Secretary of State on February 15, 2011 to Singing Oaks Region 3 Holding LLC. There is no intent to deceive or misrepresent in any way; Mr. Friedman was merely responding to the instruction of the Texas Secretary of State. Please see the attached documentation to this effect. Pinnacle Housing Group, LLC does not have (and has never had) any affiliation or involvement in any way with this entity. The fact that the phrase "PHG" appeared in the original name of the Managing Member entity means nothing; names of entities do not in any way connote ownership or affiliation.

3. Email addresses and mailing addresses show "affiliation" or "related party" status.

Obviously, there is no rule requiring Messrs. Friedman, Wohl and Wolfson to physically separate their Miami offices or adopt new email addresses with different (non-Pinnacle suffixes) in order to transact business entirely separately from each other in Texas.

4. Annual Report filings for Managing Member entities.

The Challenge notes that Mr. Deutch is, in the Annual Report filed with Florida for each of the three managing member entities for each of the three applications referenced above, the "managing member of the GP of the applicant". This is wrong on several levels. Mr. Deutch was erroneously listed on each of the three annual reports (filed on Florida on April 29, 2011) as the vice-president of the managing member for each of the three applicants discussed herein; on June 21, 2011, the annual reports were refiled and corrected reflecting that, with respect to each managing member of each applicant discussed herein, the sole officer/managing member of each such entity is the individual whose is the principal/guarantor of such application. See attached documentation. In other words, Mr. Friedman is the sole managing member of Singing Oaks Region 3 Holding, and Mr. Deutch has no affiliation therewith. Similarly, Mr. Wolfson is the sole managing member of Tylor Region 2 Holding, LLC, and Mr. Deutch has no affiliation therewith. Finally, Mr. Wohl is the sole managing member of Bar T Region 4 Holding, LLC, and Mr. Deutch has no affiliation therewith.

Mr. Tom Gouris June 23, 2011 Page 4 of 4

#### 5. Other "affiliations" alleged.

The Challenge also makes reference to Ms. Lisa Stephens as being an "affiliate" of the three applications discussed herein. In fact, Ms. Stephens is not affiliated with any of the three transactions discussed herein, other than in her capacity as a "Development Consultant" to each of those transactions, which is expressly excluded from the definition of Affiliate under Section 49.5(b)(4) of the QAP. Ms. Stephens has no other relationship with any of the three applications discussed herein other than as set forth immediately above.

#### 6. Rule Interpretation.

At a meeting with members of the TAAHP Board and Tim Irvine (then General Counsel and currently Acting Executive Director) and Tom Gouris (Deputy Executive Director for Housing Programs) regarding the QAP on August 9, 2010, the Texas based consultants on staff for Singing Oaks had a specific discussion regarding TDHCA's interpretation of the \$2 million cap. At that time, it was brought to TDHCA's attention that their interpretation of this clause was causing principals from existing strong development partnerships to form new separate entities and do developments on their own. Department staff acknowledged that they knew this was a common occurrence, and that while the individuals may not be as financially sound as the development partnerships, as long as they were completely independent for those particular deals, they would meet the requirements of the QAP.

#### 7. Staff Determinations.

TDHCA reviewed the experience of each of Messrs. Friedman, Wohl and Wolfson each individually and determined that each has sufficient experience and wherewithal to develop these properties without any reliance on Pinnacle Housing Group or other persons as evidenced by the experience certificates issued to each by TDHCA (see attached documentation).

TDHCA staff has completed their underwriting reports for Tylor Grand and Singing Oaks and has specifically determined that no related party status or identity of interest exists among the applicants, their managing members and developers regardless of their other involvements with Pinnacle Housing Group.

Please do not hesitate to contact me if you have any questions concerning this matter. Thank you for the opportunity to be of assistance.

Sincerely,

Gary I

GJC/mar Attachment

MIADOCS 5468306 2

# OPERATING AGREEMENT PHG TX REGION 3, LLC (a Florida Limited Liability Company)

THIS OPERATING AGREEMENT (the "Operating Agreement") is entered into by the undersigned (the "Member"), effective as of the \_\_/\_ day of \_\_\_\_\_\_\_\_, 20\_/0\_\_.

#### RECITAL

The Member desires to form PHG TX Region 3, LLC, a limited liability company (the "Company"), under the Florida Limited Liability Company Act (the "Act") for the purposes set forth herein, and, accordingly, desires to enter into this Operating Agreement in order to set forth the terms and conditions of the business and affairs of the Company and to determine the rights and obligations of its Member.

NOW, THEREFORE, the Member, intending to be legally bound by this Operating Agreement, hereby agrees that the limited liability company operating agreement of the Company shall be as follows:

- 1. <u>Organization</u>. The Member hereby organizes the Company as a single-member Florida limited liability company pursuant to the provisions of the Act.
- 2. <u>Purpose</u>; <u>Powers</u>. The purpose of the Company shall be to engage in any lawful business that may be engaged in by a limited liability company organized under the Act, as such business activities may be determined by the Member from time to time. The Company shall have the authority to do all things necessary or convenient to accomplish its purpose and operate its business as described in this Section 2. The Company shall have all powers of a limited liability company under the Act and the power to do all things necessary or convenient to accomplish its purpose and operate its business as described in this Section 2.
- 3. Officers. The Member may elect a President, a Secretary, a Treasurer and one or more Vice-Presidents and such other officers and assistant officers and agents of the Company as may be deemed desirable by the Member. Any two or more offices may be held by the same person. All officers shall serve until their respective successors are elected and qualify.

#### a. Duties.

- (1) <u>President</u>. The President shall preside at all meetings of the Member and shall have general and active management of the business and affairs of the Company. The President shall execute on behalf of the Company, all instruments requiring such execution except to the extent the signing and execution thereof may be expressly delegated by the Member to some other officer or agent of the Company.
- (2) <u>Vice-President</u>. In case of the office of the President becoming vacant by death, resignation, or otherwise, or in case of the absence of the President, or his or her disability to discharge the duties of his office, such duties shall, for the time being, devolve upon the Vice-President, first in order of election, who shall do and perform such other acts as the Member or the President may, from time to time, authorize him or her to do.
- (3) <u>Secretary</u>. The Secretary shall act under the direction of the President. The Secretary shall take the minutes of all meetings of the Member and may sign, execute and deliver such documents and instruments as may be appropriately signed and executed in the name of the Company by a Secretary. The Secretary shall give, or cause to be given, notice of all meetings of the Member, and shall perform such other duties as may be prescribed by the President or the Member.
- (4) <u>Treasurer</u>. The Treasurer shall act under the direction of the President. Subject to the direction of the President, the Treasurer shall have custody of the Company=s funds and securities and shall keep full and accurate accounts of receipts and disbursements in books belonging to the Company and shall deposit all moneys and other valuable effects in the name and to the credit of the Company in such depositories as may be designated by the Member. The Treasurer shall disburse the funds of the Company as may be ordered by the President or the Member, taking proper vouchers for such disbursements, and shall render to the President and the Member, at its regular meetings, or when the Member so requires, an account of all transactions as Treasurer and of the financial condition of the Company.
- b. <u>Vacancies</u>. Any vacancy occurring among the officers of the Company may be filled by the Member. A person elected to fill a vacancy shall hold office only until the next annual meeting of the Member and until his or her successor shall have been duly elected and qualified.
- c. <u>Removal</u>. Any officer of the Company may be removed, with or without cause, by the Member at a meeting of the Member called expressly for that purpose.
- d. <u>Resignation</u>. Any officer of the Company may resign upon written notice being made to the Member. The resignation is effective upon receipt of the written notice by the Member.
- 4. <u>Capital</u>. The name, address and value of the initial Capital Contribution of the Member shall be set forth on Schedule A attached hereto. The Member shall have no obligation to

make any additional capital contributions to the Company. The Member may make additional contributions of capital to the Company as the Member determines are necessary, appropriate or desirable.

- 5. <u>Rights, Power and Authority of the Member</u>. The Member shall have the full and exclusive right, power and authority to manage the affairs of the Company, to make all decisions with respect thereto and to do or cause to be done any and all acts or things deemed by the Member to be necessary, appropriate or desirable to carry out or further the business of the Company.
- 6. <u>Liability of the Member</u>. Except as otherwise provided by the Act, the debts, obligations and liabilities of the Company, whether arising in contract, tort or otherwise, shall be solely the debts, obligations and liabilities of the Company, and the Member shall not be obligated personally for any such debt, obligation or liability of the Company solely by reason of being a member.
- 7. <u>Indemnification</u>. The Company shall indemnify the Member and any of the Member=s agents, affiliates, successors or assigns (individually, an "Indemnified Party") against any and all judgments, costs, losses, liabilities and damages (including attorneys= fees and expenses) paid or incurred by the Indemnified Party in connection with the activities of the Company or in dealing with third parties on behalf of the Company, to the fullest extent provided or allowed by law.
- 8. <u>Dissolution and Winding-up of the Company</u>. The Company shall be dissolved upon the first to occur of (a) the written consent of the Member or (b) the entry of a decree of judicial dissolution under the Act.

IN WITNESS WHEREOF, this Operating Agreement has been made and executed by the Member effective as of the date first written above.

MEMBER:

Mitchell Friedman

#### SCHEDULE A

### NAME, ADDRESS AND INITIAL CAPITAL CONTRIBUTION OF THE MEMBER

		Value of Initial Capital Contribution
Name of Member	Address of Member	<u>of Member</u>
Mitchell Friedman	9400 Dadeland Boulevard Suite 100 Miami, Florida 33156	\$10.00

# WRITTEN CONSENT OF THE SOLE MEMBER OF PHG TX REGION 3, LLC IN LIEU OF A MEETING AS OF <u>Jeamber</u> 1, 2010

The undersigned sole Member of PHG TX Region 3, LLC, a Florida limited liability company (the "Company"), does hereby adopt the following resolutions by written consent in lieu of a meeting effective as of the date first written above:

RESOLVED, that a certified copy of the Articles of Organization of the Company (the "Articles of Organization") which were filed with the Florida Department of State on December 21, 2010 is ordered to be inserted in the Company's Minute Book as part of the permanent records of the Company;

FURTHER RESOLVED, that a copy of the Company's Operating Agreement, effective as of <u>Accember</u>, 2010, is ordered to be inserted in the Company's Minute Book as part of the permanent records of the Company;

FURTHER RESOLVED, that the designation of Brian J. McDonough as Registered Agent of the Company made at the time of filing the Articles of Organization is hereby approved, adopted, ratified and confirmed;

FURTHER RESOLVED, that the fiscal year of the Company shall end on the last day of December in each year;

FURTHER RESOLVED, that the Member is authorized, empowered and directed to open an account with a bank or banks of his choice and to deposit therein all funds of the Company. All drafts, checks and notes of the Company, payable on said account, shall be made in the name of the Company, signed by the parties designated in the corporate banking resolution;

FURTHER RESOLVED, that any resolution required by the bank to effect the foregoing is hereby adopted as the action of the sole Member of the Company, and the Member is hereby directed to append a copy of such resolution to a copy of these resolutions in the Company's Minute Book;

FURTHER RESOLVED, that the Member is authorized to pay on behalf of the Company all fees and expenses incident to and necessary for the organization of the Company;

FURTHER RESOLVED, that the Member or any appropriate officer of the Company be, and each of them hereby is, authorized and directed on behalf of and in the name of the Company, to take such action, execute such documents and incur and pay such expenses as may be necessary or appropriate to carry out the foregoing resolutions and to effectuate the transactions and other matters authorized thereby.

IN WITNESS WHEREOF, the undersigned sole Member of the Company has adopted and approved the foregoing resolutions effective as of the date first above written.

**SOLE MEMBER:** 



February 16, 2011

#### FLORIDA DEPARTMENT OF STATE **Division of Corporations**

SINGING OAKS REGION 3 HOLDING, LLC 9400 S. DADELAND BLVD., STE. 100 MIAMI, FL 33156

Re: Document Number L10000130348

The Articles of Amendment to the Articles of Organization for PHG TX REGION 3, LLC which changed its name to SINGING OAKS REGION 3 HOLDING, LLC, a Florida limited liability company, were filed on February 15, 2011.

The certification you requested is enclosed. To be official, the certification for a certified copy must be attached to the original document that was electronically submitted and filed under FAX audit number H11000040347.

Should you have any questions regarding this matter, please telephone (850) 245-6051, the Registration Section.

Karen A Saly Regulatory Specialist II First 10.0 Letter Number: 711A00003960

on the Providence of State of the Miles

color Albara, 71.000005960,

Dan kang mengapat Palakan dalah Kebasah Peren

850-617-6381 2/16/2011 8:52:57 AM PAGE 1/002 Fax Server



Department of State

I certify the attached is a true and correct copy of Articles of Amendment, filed on February 15, 2011, to the Articles of Organization for PHG TX REGION 3, LLC which changed its name to SINGING OAKS REGION 3 HOLDING, LLC, a Florida limited liability company, as shown by the records of this office.

I further certify the document was electronically received under FAX audit number H11000040347. This certificate is issued in accordance with section 15.16, Florida Statutes, and authenticated by the code noted below.

The document number of this limited liability company is L10000130348.

Authentication Code: 711A00003960-021611-L10000130348-1/1

empartment of Brate

oskoji bro plezyvili sod 611 pozo oboskih pliplika (k.f.) Ofisa 1924 - Prijeto obspeciji poslava ogo Sihoreko Paktybited

of Sumants what electrically received

Given under my hand and the Great Seal of the State of Florida, at Tallahassee, the Capital, this the Sixteenth day of February, 2011

Blottigs scympings as belowe



Kurt S. Browning Secretary of State

#### ARTICLES OF AMENDMENT TO ARTICLES OF ORGANIZATION OF PHG TX REGION 3, LLC

- 1. The Articles of Organization of PHG TX Region 3, LLC, a Florida limited liability company, were filed on December 21, 2010 and assigned document number L10000130348.
  - 2. This amendment is submitted to amend the following:

#### **ARTICLE I - NAME**

The name of the limited liability company is Singing Oaks Region 3 Holding, LLC.

IN WITNESS WHEREOF, the undersigned has executed these Articles of Amendment as of the \_\_\_\_\_ day of February 2011.

Brian I. McDonough

Authorized Representative

Corporations Section P.O.Box 13697 Austin, Texas 78711-3697



### Office of the Secretary of State

February 07, 2011

Attn: Lisa Stephens Lisa Stephens 9400 S. Dadeland Blvd., Ste. 100 Miami, FL 33156 USA

**Batch Number: 35302545 Document Number: 353025450019** 

Re: PHG TX Region 3, LLC

Application for Name Reservation

This office has received and reviewed the above referenced document. The review reveals the following objections to the filing of the document. The document and any checks submitted in payment of statutory fees are returned to you for correction and resubmission. If payment of fees were to be charged to a credit card, LegalEase®, or a SOS client account, the account has not been charged.

1. The entity name is not available because it is similar to that of an existing entity. The name may be used only if written consent to use the name is obtained from the entity named below. Form 509 can be used to give written consent. For a preliminary check on name availability you may call (512) 463-5555 or e-mail corpinfo@sos.state.tx.us

Filing Number	Entity Name	RA Name	RA Address
800757145	PHG Tx. Management Corp.	Brian McCabe	400 W. 15th St, Ste 200, Austin, TX, 78701

2. An electronic web filing that has been rejected cannot be "re-submitted" or re-transmitted. In order to proceed with the filing, a new session must be initiated and a new web document meeting the statutory requirements must be created and transmitted. The filing fee for the document has not been deducted from your client account or charged to your credit card.

Sincerely,

Lisa Sartin

Phone: (512) 463-5555 Fax: (512) 463-5709
Prepared by: LSARTIN TID: 10004

Dial: 7-1-1 for Relay Services Document: 353025450019 Corporations Section P.O.Box 13697 Austin, Texas 78711-3697



### Office of the Secretary of State

Corporations Section Business & Public Filings Division 512-463-5583

Phone: (512) 463-5555

Prepared by: LSARTIN

Fax: (512) 463-5709 Dial: 7-1-1 for Relay Services TID: 10004 Document: 353025450019

## STEARNS WEAVER MILLER WEISSLER ALHADEFF & SITTERSON, P.A.

Museum Tower 150 West Flagler Street, Suite 2200 Miami, FL 33130 (305) 789-3200 stearnsweaver.com

June 23, 2011

Mr. Tom Gouris
Deputy Executive Director
Texas Department of Housing and Community Affairs
221 East 11th Street
Austin, TX 78701

RE: Singing Oaks Region 3 Holding, LLC

Tylor Region 2 Holding, LLC Bar T Region 4 Holding, LLC

Dear Mr. Gouris:

The above referenced entities were formed by this office on December 21, 2010 as single-member Florida limited liablity companies (the "Companies"). Pursuant to our records, David O. Deutch has not been a member of the Companies. The annual reports that were filed on April 29, 2011 with the Florida Department of State on behalf of the Companies erroneously indicated that David O. Deutch was Vice President. Amended annual reports were filed with the Florida Department of State on June 21, 2011 to reflect the correct members of the Companies.

Sincerely,

Brian J. McDonough

#### 2011 LIMITED LIABILITY COMPANY AMENDED ANNUAL REPORT

DOCUMENT# L10000130348

Entity Name: SINGING OAKS REGION 3 HOLDING, LLC

Secretary of State

**Current Principal Place of Business:** 

9400 S. DADELAND BLVD., STE. 100

MIAMI, FL 33156

**Current Mailing Address:** 

9400 S. DADELAND BLVD., STE. 100

MIAMI, FL 33156

FEI Number:

FEI Number Applied For (X)

FEI Number Not Applicable ( )

SUITE 100 MIAMI, FL 33156

Certificate of Status Desired ( )

Name and Address of New Registered Agent:

**New Principal Place of Business:** 

9400 S. DADELAND BLVD.

9400 S. DADELAND BLVD. SUITE 100

New Mailing Address:

MIAMI, FL 33156

Name and Address of Current Registered Agent:

MCDONOUGH, BRIAN J 2200 MUSEUM TOWER 150 W. FLAGLER STREET MIAMI, FL 33130 US

The above named entity submits this statement for the purpose of changing its registered office or registered agent, or both, in the State of Florida.

SIGNATURE:

Electronic Signature of Registered Agent

Date

#### **MANAGING MEMBERS/MANAGERS:**

Title: MGM

Name: FRIEDMAN, MITCHELL

Address: 9400 S. DADELAND BLVD., STE. 100

City-St-Zip: MIAMI, FL 33156

I hereby certify that the information indicated on this report is true and accurate and that my electronic signature shall have the same legal effect as if made under oath; that I am a managing member or manager of the limited liability company or the receiver or trustee empowered to execute this report as required by Chapter 608, Florida Statues.

SIGNATURE: MITCHELL FRIEDMAN MGM 06/21/2011



#### **RISK PROFILE**

#### STRENGTHS/MITIGATING FACTORS

- Based on the average market rate units in the sub market, the average rent savings is \$99/month or 12%
- Underwritten expense to income ratio is 55%
- Applicant believes majority of existing tenants will qualify
- Current occupancy 95% and capture rate less than 2%

#### WEAKNESSES/RISKS

- One-month concession on 60% and market units yields effective average rent below break-even level
- Underwriter's debt coverage ratio is below 1.15
- Several revisions were made to the operating proforma and cost schedule

#### **DEVELOPMENT TEAM**

#### PRIMARY CONTACTS

Name: Mitchell Friedman Relationship: Developer

Email: mfriedman@pinnaclehousing.com Phone: (305) 854-7100 Fax: (305) 859-9858

Name: Alyssa Carpenter Consultant: S2A Development Consulting

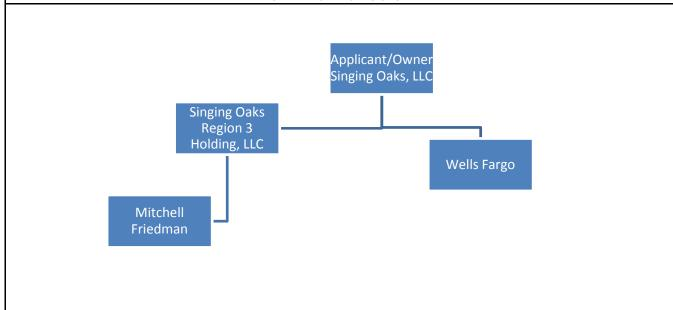
Email: ajcarpen@gmail.com Phone: (512) 789-1295 Fax: (512) 233-2269

#### **IDENTITIES OF INTEREST**

Related-Party Seller/Identity of Interest: No

The Mitchell Friedman is the General Partner and owner of the Developer for the transaction. Mr. Friedman is a principal with Pinnacle Housing Group which is involved in a 2010 transaction that received an allocation. Pinnacle Housing Group's other partners are sponsoring other applications in the 2011 cycle.

#### **OWNERSHIP STRUCTURE**



11248 Singing Oaks.xlsm printed: 6/22/2011



May 16, 2011

Robbye Meyer
Director of Multifamily Finance
Texas Dept.of Housing & Community Affairs
P.O. Box 13941
Austin, Texas 78711-3941

Re: Low Income Housing Tax Credit Application #11258 Brook Village Apts

Dear Ms Meyer:

The purpose of this letter is to request clarification and justification for points awarded to LIHTC application #11258 Brook Village Apts under the 2011 Qualified Allocation Plan 50.9(i) Selection (5) Local Political Subdivision Funding.

After the application for Brook Village Apts was reviewed by the Dallas City Council on February 23, 2011, the Council voted not to support the project (see attached). The project is not in keeping with the priorities for the City of Dallas. As we understand the nature of the language in the QAP under 50.9(i) Selection (5)(A)(ix), the Governing Body of the Local Political Subdivision should be the City of Dallas, where the project is located. This particular applicant provided a letter of commitment from an Austin based Housing Corporation, Capital Area Housing Finance Corporation. We do not believe that an Austin company should be able to approve projects for Dallas.

Additionally, this particular corporation's by-laws state that their assistance is conditioned on the "consent of the applicable Local Political Subdivision as evidenced by an executed Interlocal Agreement" (see attached). The City of Dallas has not executed an Interlocal Agreement nor do we intend to execute such an agreement.

The City of Dallas would ask TDHCA to deduct the 18 points for Local Political Subdivision Funding for this application given that the Governing Body where the project is located does not support the project.

A.O. Godzalez, Assistant City Manager City Manager's Office

C: Kent Conine, TDHCA Board Chairman Michael Gerber, Executive Director



STATE OF TEXAS §
COUNTY OF DALLAS §
CITY OF DALLAS §

1, **DEBORAH WATKINS**, City Secretary of the City of Dallas, Texas, do hereby certify that the attached is a complete true and correct copy of:

#### FILE NO. 11-0599

filed in my office as official records of the City of Dallas, and that I have custody and control of said records.

WITNESS MY HAND AND THE SEAL OF THE CITY OF DALLAS, TEXAS, this the  $\bf 28^{th}$  day of **February**,  $\bf 2011$ .

DEBORAH WATKINS CITY SECRETARY CITY OF DALLAS, TEXAS

PREPARED BY G. S. Ruelas

WHEREAS, on February 10, 2010, the City Council approved a modification to the policy for the acceptance of applications seeking City of Dallas support for low income housing tax credit financing, when the State of Texas does not require direct City of Dallas approval by Resolution No. 10-0498; and

WHEREAS, the Applicant, Deepak P. Sulakhe, submitted an application to the City of Dallas on behalf of Dallas Brook Village Apartments, L.P., for support of their application to TDHCA for the 2011 Low Income Housing Tax Credit Program; and

WHEREAS, on February 7, 2011 and February 22, 2011, the Brook Village Apartments Low Income Housing Tax Credit multifamily project was briefed to the Housing Committee: and

WHEREAS, as a condition for being considered for the award of the 9% tax credit, the Applicant has committed to renting 213 units or 100% of the units to tenants with household incomes 60% or below the area median family income (AMFI) with rents affordable to tenants whose household incomes are 60% or below the AMFI; and

2000 A

WHEREAS, as with the City of Dallay funding and endorsement of the TDHCA LIHTC application for Brook Village Apartments, the owner of the project will provide social services with the project approved by the Housing/Community Services Department, if the owner is utilizing City funding in the financing of the low income housing tax credit project; and

WHEREAS, the City of Dallas desires to provide approval of the TDHCA LIHTC application for the Brook Village Apartments project located at 6852 Shady Brook Lane; NOW, THEREFORE

#### BE IT RESOLVED BY THE CITY COUNCIL OF THE CITY OF DALLAS:

SECTION 1. That the City of Dallas supports the Texas Department of Housing and Community Affair's (TDHCA) 9% low-income housing tax credit allocation for Brook Village Apartments project located at 6852 Shady Brook Lane for the acquisition and rehabilitation of the 213-unit multifamily residential development for low income family housing, provided, however, that the City's approval of the tax credit financing for this project shall be contingent upon, among other things, future City Council approval of zoning.

SECTION 2. That the City of Dallas' funding and endorsement of the TDHCA LIHTC application for Brook Village Apartments will be contingent on the following if the owner is utilizing City funding in financing of the low income housing tax credit project: (1) the Project Owner expending a minimum of \$40,000 (a minimum of \$40,000 or \$200 per unit per year, whichever is greater) for social services for, and at no cost to, the residents of the development, based on a survey of residents needs, to be implemented within three months of project completion; (2) inclusion of this requirement in the Land Use Restriction Agreement (LURA) by the Texas Department of Housing and Community Affairs (TDHCA) and the City's Deed Restrictions containing the social services requirement; and, (3) if the LURA does not require the social services expenditures to be made prior to debt service payment, a separate guarantee by an entity or individual acceptable to the City that the social services expenditures will be made. Up to 50% of the social service requirement can be fulfilled with in kind social services provided the Housing/community services department gives prior approval of the social service plan.

SECTION 3. That prior to receiving a conditional City of Dallas building permit required by TDHCA prior to closing partial tax credits, the Project Developer will consult with the City of Dallas Sustainable Development and Construction Department with regard to security related design standards.

**SECTION 4.** That the City of Dallas' funding and endorsement for this project will be contingent on the Project Owner paying to the City an annual monitoring review fee in the amount of \$500, beginning on the anniversary of the closing on the 9% tax credits and ending at the end of the tax credit compliance period, for the cost of monitoring compliance with the social service requirement, if the Project Owner is utilizing City funding in the financing of the low income housing tax credit project.

**SECTION 5.** That the City of Dallas authorizes the applicant to act on behalf of the City in applying for HOME funds from TDHCA to specifically accommodate disabled persons for the particular application.

SECTION 6. That this resolution shall take effect immediately from and after its passage in accordance with the Charter of the City of Dallas, and it is accordingly so resolved.

#### **DISTRIBUTION:**

Housing/Community Services Department City Attorney's Office Office of Financial Services/Community Development, 4FN

ADDENDUM: ITEM # 9

**KEY FOCUS AREA:** 

Economic Vibrancy

**AGENDA DATE:** 

February 23, 2011

COUNCIL DISTRICT(S):

13

DEPARTMENT:

Housing/Community Services

CMO:

A. C. Gonzalez, 671-8925

**MAPSCO:** 

26T

#### SUBJECT

Authorize a resolution in support of the Texas Department of Housing and Community Affair's (TDHCA) 9% low-income housing tax credit (LIHTC) allocation for Brook Village Apartments located at 6852 Shady Brook Lane for the acquisition and rehabilitation of the proposed 213-unit multifamily residential development for low income families - Financing: No cost consideration to the City

Recommendation of Staff: Denial

# BACKGROUND

On February 10, 2010, the City Council approved an action item authorizing a modification to the City of Dallas' policy for accepting applications seeking City of Dallas support for low income housing tax credit financing, when the State of Texas does not require direct City of Dallas approval to: 1) allow for only one application to be submitted; and 2) require applicants to submit a \$1,000 fee with the single application to cover administrative costs associated with reviewing the applications for City consideration of funding and endorsement by the City Council.

On January 19, 2011, the Applicant, Deepak Sulakhe, submitted an application to the City of Dallas on behalf of Dallas Brook Village Apartments, L.P., for support of their application to TDHCA for the 2011 Low Income Housing Tax Credit Program.

# **BACKGROUND** (continued)

The Applicant has committed to 22 units or 10% of the units to tenants with household incomes capped at 30% or below the AMFI with rents affordable to tenants whose household incomes are 30% or below the AMFI and 75 units or 35% of the units to tenants with household incomes capped at 50% or below the AMFI with rents affordable to tenants whose household incomes are 50% or below the AMFI and 116 units or 55% of the units to tenants with household incomes capped at 60% or below the AMFI with rents affordable to tenants whose household incomes are 60% or below the AMFI.

As a requirement for City of Dallas' funding and endorsement of low income housing tax credit projects, the Applicant(s) are required to conduct a survey of the needs of the tenants as each lease is signed and will provide some or all of the following social services at no cost to the tenants, such as: after-school and summer break care for children, health screenings; counseling/domestic crisis intervention; emergency assistance, computer education, adult education programs (such as: ESL, life skills and nutrition classes, etc.); and social and recreational activities. This requirement only applies if the Applicant(s) is utilizing City funding in the financing of the low income housing tax credit project.

This project is <u>not</u> located within one mile of another proposed LIHTC multifamily project that proposes to serve the same population. State law prohibits approval of new tax credit projects that are located less than a mile from another tax credit project funded within the same year unless the projects are serving different clientele. However, if the project serving the same population was funded between one and three years, then the municipality has the authority to provide a resolution waiving the one mile three year rule.

The Housing/Community Services Department is not recommending that City Council grant endorsement of the application to TDHCA for Brook Village Apartments for the LIHTC program.

# PRIOR ACTION/REVIEW (Council, Boards, Commissions)

On February 10, 2010, the City Council approved a modification to the policy for the acceptance of applications seeking City of Dallas support for low income housing tax credit financing, when the State of Texas does not require direct City of Dallas approval by Resolution No. 10-0498.

# PRIOR ACTION/REVIEW (Council, Boards, Commissions) (continued)

On February 7, 2011, the Housing Committee of the City Council was briefed on the Low Income Housing Tax Credit Program.

On February 22, 2011, the Brook Village Apartments Low Income Housing Tax Credit multifamily project was briefed to the Housing Committee.

# FISCAL INFORMATION

No cost consideration to the City.

# OWNER(S)

Dallas Brook Village Apartments, LP

Dallas Brook Village Development, LLC

**OM Housing, LLC** 

Deepak P. Sulakhe, Managing N

### **DEVELOPER**

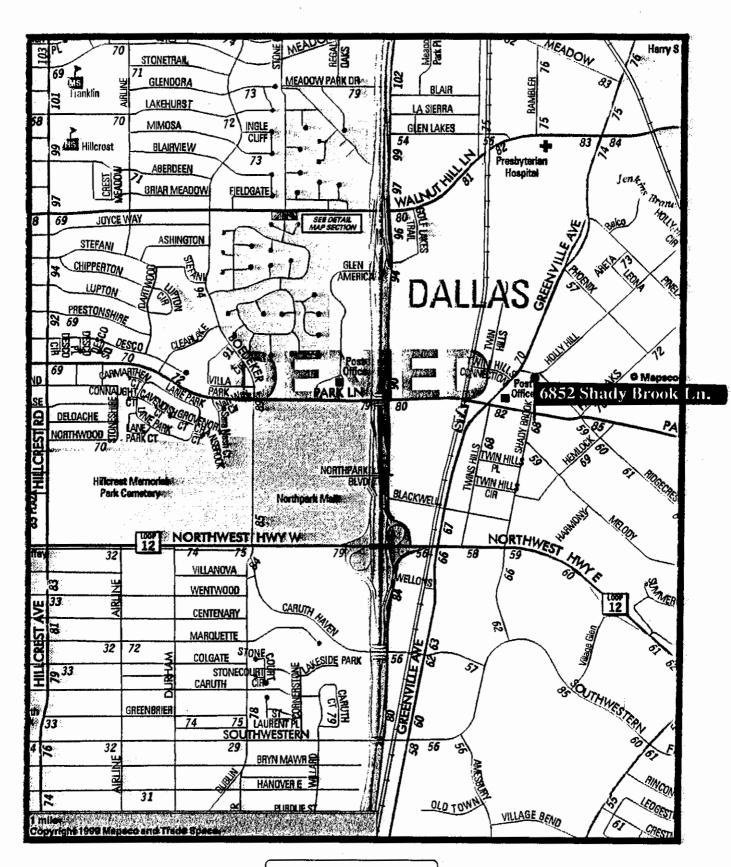
**OM Housing, LLC** 

Deepak P. Sulakhe, Managing Member

Spectrum Housing Corporation
John De Mathews, Executive Director

<u>MAP</u>

Attached



**MAPSCO 26T** 





Rules for 9% Tax Credit Loans

#### ABOUT CAHFC

- Q Mission
- Q Board Members & Staff
- O Service Area / Data
- Q Contact Us
- Capital Area Affordable Housing, LLC

#### **NEWS / RESOURCES**

- Q Publications
- Q Website Links

#### **BUYERS & RENTERS**

- Q Homes For Sale
- o First Time Home Buyer Program
- G Find an Affordable Apartment

# HOUSING PROGRAMS

- O Multi-Family Finance
- o Previously Financed Projects

#### **APPLICATIONS**

- Financing Qualified
  O Residential Rental
  Property
- Rules for 9% Tax Credit Loans.

# **Capital Area Housing Finance Corporation**

Rules for Loans in Connection with Obtaining Tax Credits for Multifamily Residential Rental Projects

#### Article I. Purpose and Scope

Capital Area Housing Finance Corporation (the "Corporation") was created as a public non-profit corporation under the provisions of the Texas Housing Finance Corporations Act, Texas Local Government Code, Chapter 394, as amended (the "Act"). The Corporation's primary purpose is to assist individuals of low and moderate income to obtain decent, safe, sanitary, and affordable housing. The Corporation is authorized by the Act to make loans to further its purposes thereunder. Applications for loans will be considered in connection with developments located in one or more of the following: Counties of Bastrop, Blanco, Burnet, Caldwell, Fayette, Hays, Lee, Llano and Williamson (collectively, the "Program Area") or in locations outside of the Program Area with the consent of the applicable Local Political Subdivision as evidenced by an executed Interlocal Agreement. The Corporation has adopted these Rules to set forth the general requirements and procedures applicable to qualifying for a loan in connection with obtaining tax credits from the Texas Department of Housing and Community Affairs (the "TDHCA") in connection with applicant's residential development. The Corporation makes no representation or warranty that the loan will comply with the rules and regulations of the TDHCA.

- A. Application of Rules. These Rules apply to specific multifamily rental residential developments for which an applicant or a Local Political Subdivision on behalf of an applicant requests the Corporation to make a loan to obtain tax credits in connection with such development
- B. Waiver of Rules. Specific provisions of these Rules may be waived by a majority vote of the Board of Directors of the Corporation
- C. Amendment of Rules. These Rules may be amended, revised, repealed or otherwise altered by a majority of the Board of Directors of the Corporation at any time and from time to time and with or without notice.

#### Article II. General Requirements

The Corporation will not make a loan of funds to any applicant in connection with any financing for any residential development that has not satisfied, as determined by the

May 26, 2011

Ms. Robbye Meyer Director, Multifamily Finance Production Division Texas Department of Housing and Community Affairs PO Box 13941 Austin, TX 78711

RE: Response to Challenge of 11258 Brook Village Apartments

Dear Ms. Meyer:

This letter is in response to the challenge presented by Mr. A.C. Gonzalez with the City of Dallas regarding the Commitment of Development Funding by Government Instrumentality for application # 11258 Brook Village Apartments. Mr. Gonzalez argues that points under section 50.9(i)(5) should not be awarded to this application because the City of Dallas does not support the project and does not intend to execute an inter local agreement with the Capital Area Housing Finance Corporation (CAHFC).

Per section 50.9(i)(5)(viii) of the QAP, an applicant may provide either (a) a copy of the commitment of funds, (b) a copy of the application to the funding entity, or (c) or a letter from the funding entity indicating that the award of funds with respect to the funding cycle for which the Applicant intends to apply for will be made by August 1, 2011. Option (c), A letter from CAHFC indicating that a funding decision will be made by August 1, 2011, is included with the HTC Full Application for this scoring item.

Per the QAP, the application for Brook Village met the submission requirements under section 50.9(i)(5)(viii) of the QAP with the submission of a letter from CAHFC. Therefore, points should be awarded for this scoring item.

We believe that this challenge is premature in that the inter local agreement referenced in the challenge is not due until Commitment Notice. Per section 50.9(i)(5)(IX) of the QAP, the final commitment of funding, which would include an inter local agreement, is not required until Commitment Notice. The exact language of the QAP reads as follows:

If not already provided, at the time the executed Commitment Notice is required to be submitted, the Applicant or Development Owner must provide evidence of a commitment approved by the Governing Body of the Local Political Subdivision for the Development Funding to the Department.

There is ample time for Applicant to continue working with the neighborhood, City Council, and City staff to garner additional support for this application. We believe that it is premature to rule that this development will not obtain an inter local agreement with the local government instrumentality at this time.

In summary, we believe that points for this scoring item should be awarded to the application based on the language of the QAP. Furthermore, because an inter local agreement is not due until Commitment Notice, it would be premature to rule on that part of the challenge at this time.

Thank you for your attention to this matter. Please contact me with any questions.

Regards,

Deepak P. Sulakhe

Deepak P. Sulakhe

# 1400 Belleview, L.P.

June 15, 2011

Email to michael.gerber@tdhca.state.tx.us

Mr. Michael Gerber, Executive Director Texas Department of Housing and Community Affairs 221 East 11<sup>th</sup> Street Austin, TX 78701-2410

RE: TDHCA # 11258– Brook Village Apartments – Challenge to Development Location Points.

Dear Mr. Gerber:

We hereby challenge the award of four points to Brook Village Apartments for Development Location in an "Urban Core" area. We wish to direct your attention to the following considerations:

1. Brook Village Apartments has applied for points under §49.9(a)(16)(D) of the QAP, which permits four points for being located in an "urban core" area as defined below:

The proposed Development is located in an urban core, on a site where the proposed use is not prohibited by the Unit of General Local Government via ordinance or regulation. For purposes of this item, an urban core is defined as a compact and contiguous geographical area that is located in a Metropolitan Statistical Area within the city limits with a population of no less than 150,000 composed of adjacent block groups of which is zoned to accommodate a mix of medium or high density residential and commercial uses and at least 50% of such land is actually being used for such purposes based on high density residential structures and/or commercial structures already constructed. Evidence must be submitted in the form of zoning maps and a certification provided in the Application. [emphasis added]

We believe that Brook Village Apartments does not meet the requirements that (i) the adjacent block groups be zoned to accommodate a mix of medium or high density residential and commercial uses, and (ii) that at least 50% of the land in the adjacent block groups be actually used for such purposes based on high density residential structures and/or commercial structures in place. The only evidence provided behind Tab 16 was a certification by the applicant and a zoning map. The evidence provided therefore cannot be said to address the requirement (ii) in any manner whatsoever.

2. The Brook Village Apartments application does not qualify for points because the zoning information provided in the application behind Volume 4, Tab 16 does not show adjacent block groups zoned to accommodate a mix of medium or high density residential and commercial uses. Please see the attachments which provide the location of the relevant census tract and then an aerial photo of the census tract with the current development indicated. The project is to be located in Block Group 1, Census Tract 78.18, which is currently 100% multifamily, consisting of 1, 2 and 3-story walk up apartments. The adjacent block groups consist of (i) Block Group 1, Census Tract 78.19, which is primarily zoned commercial and is developed with one-story retail with extensive parking lots, 1, 2 and 3-story multifamily walk-up apartments and an area on

1660 S Stemmons Fwy, Suite 100, Lewisville, TX 75067
Telephone: 972-221-1199 Email: 1400belleview@gmail.com

# 1400 Belleview, L.P.

Skillman Street which is currently under construction; (ii) Block Group 3, Census Tract 78.15 is primarily developed with a middle school, 1,2 and 3-story walk-up apartments and single story commercial development; and (iii) Block Group 4, Census Tract 78.16, which is entirely developed with 1, 2 and 3-story walk-up apartments.

- 3. The Downtown Dallas 360 Plan was adopted by Dallas City Council on April 13, 2011 to provide an action-oriented development plan for the city center. Enclosed is a copy of a slide from the presentation to Dallas City Council which shows the type of development associated with medium and high density residential development. The same table appears on page 75 of the adopted 360 Plan and indicates that appropriate product types include medium density development through mid-rise flats with 5-10 stories, 60-100 unit/acre and high density development through high-rise flats with 10+ stories and 100+ units/acre. Nowhere in the specified Block Groups is there any residential development which approaches this density.
- 4. The site for Brook Village Apartments, as shown in the zoning map behind Volume 4, Tab 16 of the application, is surrounded by Planned Developments, most being zoned MF-2(A) (multifamily residential with 36 foot height limitation) with a small MR-3(A) component (multifamily residential with 90 foot height limitation). There is some GO(A) zoning (general office use up to 20 stories), some MU-2 and MU-3 areas (mixed use with up to 14 or 20 stories respectively), and NS(A) (neighborhood services two stories).
- 5. Notwithstanding the zoning, current development is almost entirely 1, 2 and 3-story walk-up apartments with some single story commercial development in Census Tract 78.19. It is clear that the existing development falls far short of having 50% of the use being high density and/or commercial use.

Since the application for Brook Village Apartments did not provide any evidence of qualification under §49.9(a)(16)(D) except for a certification by the applicant and a zoning map without any explanation of the use requirements, we believe the Selection Criterion for Development Location has not been met. We accordingly request that the four points for Development Location be denied to Brook Village Apartments.

Thank you for your consideration of this challenge.

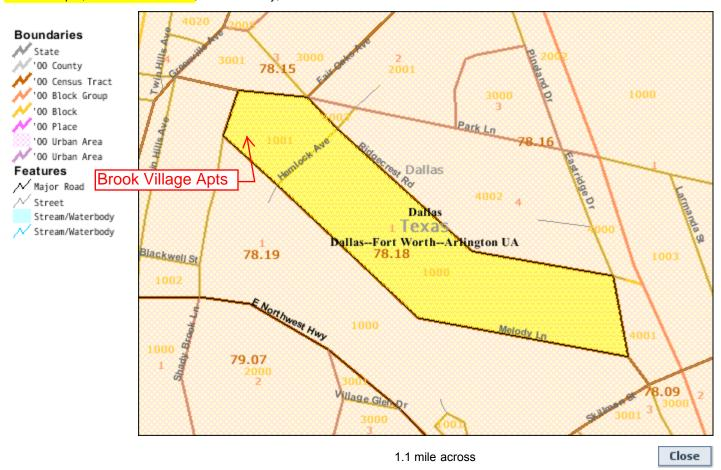
Sincerely,

Kristian Teleki

Senior Vice President

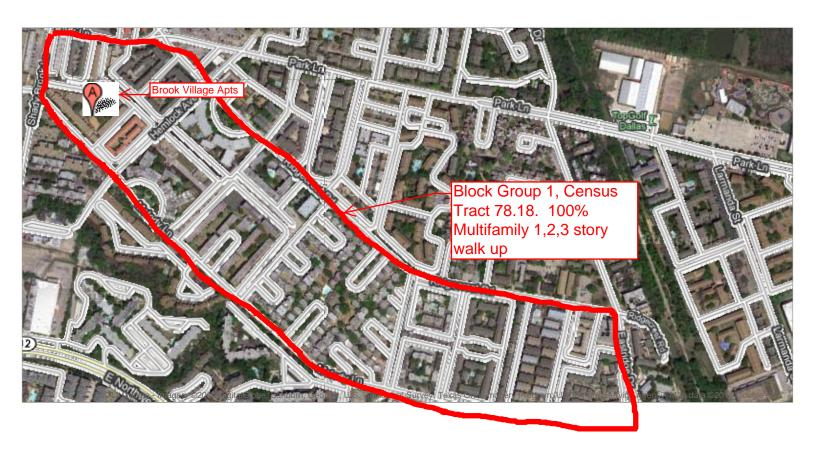
CC: Raquel Morales – 9% Housing Tax Credit Administrator

Block Group 1, Census Tract 78.18, Dallas County, Texas MF RCV'D June 15, 2011 2:28 PM

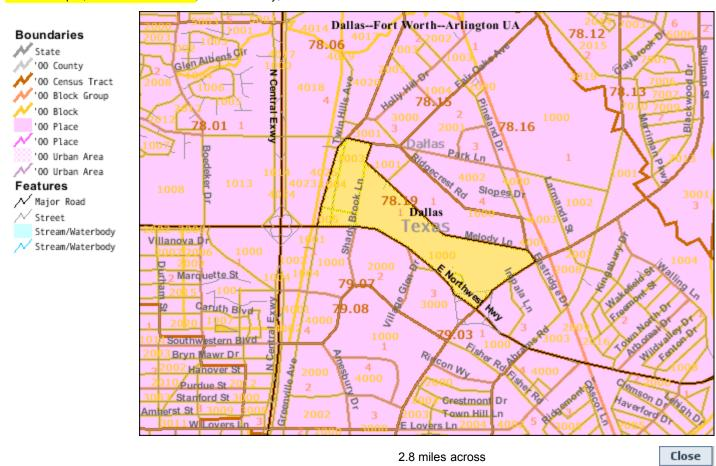


To see all the details that are visible on the screen, use the "Print" link next to the map.





Block Group 1, Census Tract 78.19, Dallas County, Texas MF RCV'D June 15, 2011 2:28 PM

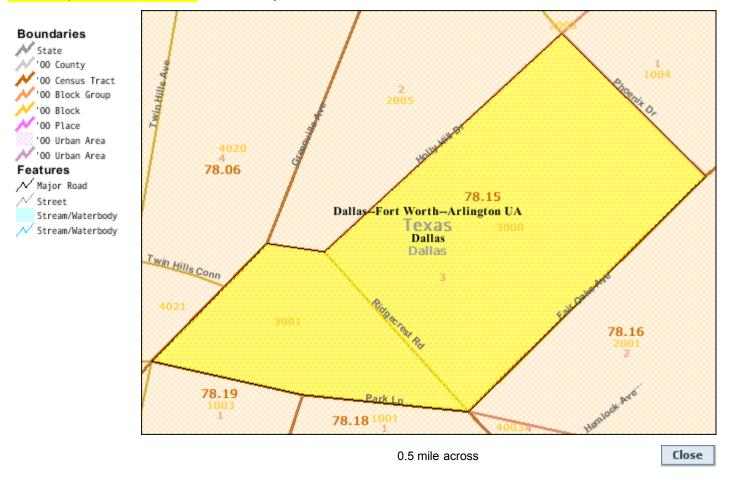


To see all the details that are visible on the screen, use the "Print" link next to the map.



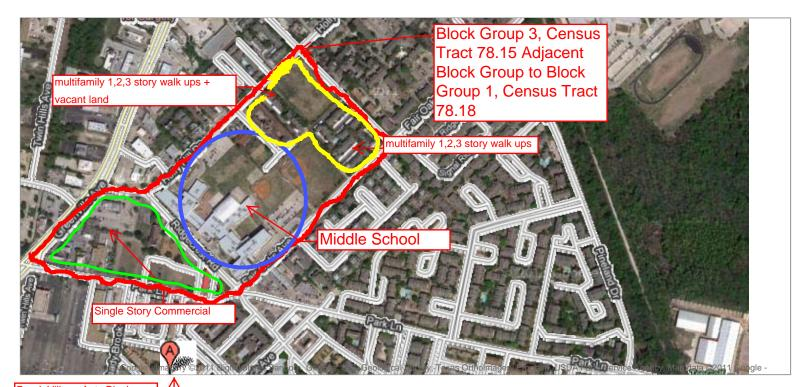


Block Group 3, Census Tract 78.15, Dallas County, Texas MF RCV'D June 15, 2011 2:28 PM



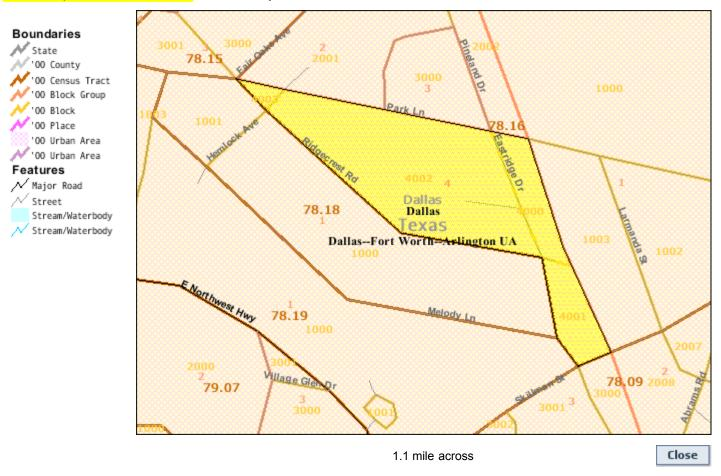
To see all the details that are visible on the screen, use the "Print" link next to the map.





Brook Village Apts Block Group 1, Tract 78.18

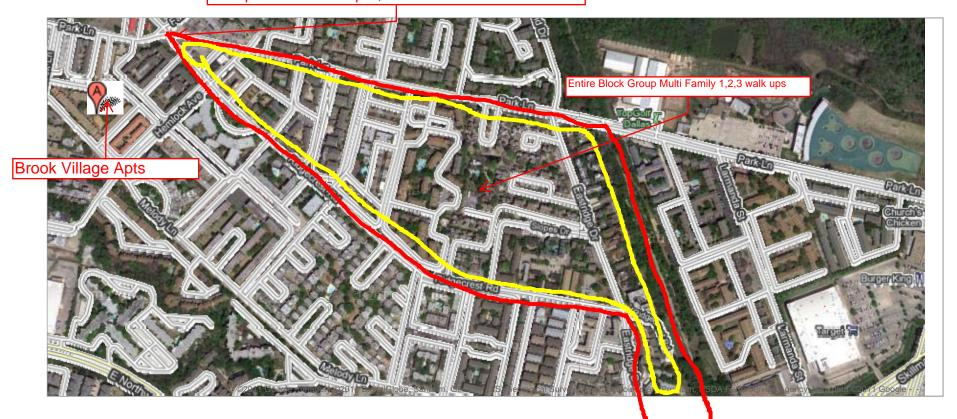
Block Group 4, Census Tract 78.16, Dallas County, Texas MF RCV'D June 15, 2011 2:28 PM



Google maps

To see all the details that are visible on the screen, use the "Print" link next to the map.

Block Group 4, Census Tract 78.16, Adjacent Block Group to Block Group 1, Census Tract 78.18



http://maps.google.com/

■ Highways ■ Major Streets City of Dallas Homepage Website User Guide (PDF) 3.5 MB Dallas Zoning Information Chapter 51P (PD's) Dallas Enterprise GIS MF RCV'D June 15, 2011 2:28 PM

PD 344 ( Zone 2 )

City of Dallas Zoning Website Q Q 0 & Find Address Print FindParcel Results **■ V** 5929 Melody Lane (1) **▼** 5929 MELODY LN GO(A) PD 126 692 Map Contents MF-1(A) R-10(A) PD 65 6031 ■ ZONING LAYERS ■ Airport Noise Contours PD PD ■ ALCOHOL LAYERS 526 ☐ CensusTracts2000 8565 ■ Census Tracts 2000

City of Dallas Homepage Website User Guide (PDF) 3.5 MB Dallas Zoning Information Chapter 51P (PD's) Dallas Enterprise GIS MF RCV'D June 15, 2011 2:28 PM City of Dallas Zoning Website \[
 \bigsip \big \bigsip \bigsi Find Address Print FindParcel Results ▼ 5929 MELODY LN PD PD 344 ( Zone 2 ) 1U-3(SAH) 5929 Melody Lane (1) 344 ▼ 5929 MELODY LN MU-3 MF-2(A) PD MU-2 8876 Map Contents 531 PD ■ ZONING LAYERS 529 ■ Airport Noise Contours MF-3(A) 6731 ■ ALCOHOL LAYERS ☐ CensusTracts2000 488 PD ■ Census Tracts 2000 **4530** 6550 PD ■ Highways ■ Major Streets Zoning Disclaimer 302

#### THE ZONING RULES

#### HIGHLIGHTS OF 51A

- No change in District regulations for the following districts: A, R-5, R-7.5, R-10, R-13, R-16, R-1/2ac, R-1ac, TH-1, TH-2, TH-3, D, MH, P, CA-1, CA-2.
- Nonresidential districts revised to focus the uses and design standards on the purpose of the district.
- No residential uses allowed in nonresidential districts except for mixed use districts.

- Heights and Floor Ratio related to principal uses allowed in district.
  - -e.g. retail districts have heights and FAR that accommodate all types of retail uses.
- Added provisions for reduced height of structures when next to SF, D, TH, districts for each foot in height over 26', buildings must be 3 feet further away from low density residential development.
- The following charts summarize districts in Chapter 51A.
   Please note that many districts have significant changes in permitted height, density, and coverage.

		DISTRICT	SET	BACKS	Density	Height	Lot	Special Standards	PRIMARY Uses
			Front	Side/Rear	,		Coverage	Standards	
RESIDENTIAL		A(A) Agricultural	50'	20'/50'	1 Dwelling Unit 3 Acres	24'	10%		Agricultural and residential uses
	Single Family	R-1ac(A) Residential	40'	10'	1 Dwelling Unit 1 Acres	36'	40%		Single family residential uses
		R-1/2ac(A) Residential	40'	10'	1 Dwelling Unit 1/2 Acres	36'	40%		Single family residential uses
		R-16(A) Residential	35' <sup> </sup>	10'	1 Dwelling Unit 16,000 sq. ft.	30'	40%		Single family residential uses
		R-13(A) Residential	30'	8'	1 Dwelling Unit 13,000 sq. ft.	30'	45%		Single family residential uses
		R-10(A) Residential	30'	6'	1 Dwelling Unit 10,000 sq. ft.	30'	45%		Single family residential uses
		R-7.5(A) Residential	25'	5'	1 Dwelling Unit 7,500 sq. ft.	30'	45%		Single family residential uses
		R-5(A) Residential	20'	5'	1 Dwelling Unit 5,000 sq. ft.	30'	45%		Single family residential uses
	DUPLEX / TOWNHOUSE	D(A) Duplex	25'	5'	1 Dwelling Unit 6,000 sq. ft.	36'	60%		Duplex and single family uses
		TH-1(A) Townhouse Residential	0'	0'	6 DU Acre	36'	60%		Single family residential uses
	LEX / TC	TH-2(A) Townhouse Residential	0'	0'	9 DU Acre	36'	60%		Single family residential uses
	DUP	TH-3(A) Townhouse Residential	0'	0'	12 DU Acre	36'	60%		Single family residential uses

NOTE: Additional conditions may apply. Consult the Dallas Development Code.

(13) Page 1

		DIOTRIOT	SET	BACKS N	IF RCV'D June 15, Density	2011 2:28	PM Lot M	F <b>S563</b> (201	11 - 2:32 PRIMARS
		DISTRICT	Front	Side/Rear	Density	Height	Coverage	Standards	Uses
RESIDENTIAL	HOUSING / MULTIFAMILY	CH Clustered Housing	0'	0'	18 DU Per Acre	36'	60%	Proximit y Slope	Single family and multifamily residential uses
		MF-1(A) Multifamily residential	15'	   15' 	Min lot 3,000 sq ft 1,000 sq ft - E 1,400 - 1 BR 1,800 - 2 BR + 200 sq ft each add BR	36'	60%	Proximit y Slope	Multifamily residential uses
		MF-2(A) Multifamily residential	15'	   15' 	Min lot 1,000 sq ft 800 sq ft - E 1,000 - 1 BR 1,200 - 2 BR + 150 sq ft each add BR	36'	60%	Proximit y Slope	Multifamily residential uses
		MF-3(A) Multifamily residential	15'	     10'	Min lot 6,000 sq ft 450 sq ft - E 500 - 1 BR 550 - 2 BR + 50 sq ft each add BR	90'	60%	Proximity Slope U-form setback Tower spacing	Multifamily residential; supporting limited retail and personal service uses
	CLUSTERED	MF-4(A) Multifamily residential	15'	   10'	Min lot 6,000 sq ft 225 sq ft - E 275 - 1 BR 325 - 2 BR + 50 sq ft each add BR	240'	80%	Proximity Slope U-form setback Tower spacing	Multifamily residential; supporting limited retail and personal service uses
		MH(A) Mobile home	20'	   10' 	1 DU/ 4,000 sq ft	24'	20%	Proximity Slope	Manufactured homes
NONRESIDENTIAL	office	NO(A) Neighborhood office	15'	20' adjacent to residential OTHER: No Min.	0.5 Floor Area Ratio	30' 2 stories	50%	Proximity Slope Visual intrusion	Office
		LO-1 Limited office - 1	15'	20' adjacent to residential OTHER: No Min.	1.0 FAR	70' 5 stories	80%	Proximity Slope U-form setback Tower spacing Visual intrusion	Office; retail and personal service uses as limited uses
		LO- 2 Limited office - 2	15'	20' adjacent to residential OTHER: No Min.	1.5 FAR	95' 7 stories	80%	Proximity Slope U-form setback Tower spacing Visual intrusion	Office; retail and personal service uses as limited uses
		LO-3 Limited office - 3	15'	20' adjacent to residential OTHER: No Min.	1.75 FAR	115' 9 stories	80%	Proximity Slope U-form setback Tower spacing Visual intrusion	Office; retail and personal service uses as limited uses
		MO-1 Mid-range office - 1	15'	20' adjacent to residential OTHER: No Min.	2.0 FAR	135' 10 stories	80%	Proximity Slope U-form setback Tower spacing Visual intrusion	Office; lodging; retail and personal service uses as limited uses
		MO-2 Mid-range office - 2	15'	20' adjacent   to residential   OTHER:   No Min.	3.0 FAR	160' 12 stories	80%	Proximity Slope U-form setback Tower spacing Visual intrusion	Office; lodging; retail and personal service uses as limited uses
		GO(A) General office	15'	20' adjacent to residential OTHER: No Min.	4.0 FAR	270' 20 stories	80%	Proximity Slope U-form setback Tower spacing Visual intrusion	Office; lodging; retail and personal service uses as limited uses
	Retail	NS(A) Neighborhood service	15'	20' adjacent to residential OTHER: No Min.	0.5 FAR	30' 2 stories	40%	Proximity Slope Visual intrusion	Retail and personal service; and office uses
		CR Community retail	15'	20' adjacent to residential OTHER: No Min.	0.75 overall 0.5 office	54' 4 stories	60%	Proximity Slope Visual intrusion	Retail and personal service; and office uses
		RR Regional retail	15'	20' adjacent to residential OTHER: No Min.	1.5 overall 0.5 office	70' 5 stories	80%	Proximity Slope U-form setback Visual intrusion	Retail and personal service; and office uses

			1			, 2011 2.20 T			
		DISTRICT	·	Side/Rear	Density FAR	Height	Lot Coverage	Special Standards	PRIMARY Uses
NONRESIDENTIAL	COMMERCIAL / INDUSTRIAL	CS COMMERCIAL SERVICE	15' 0' on minor	20' adjacent to residential OTHER: No Min.	0.75 overall 0.5 office/lodging/ retail combined	45' 3 stories	80%	Proximity Slope Visual intrusion	Commercial and business service; supporting retail and personal service, and office
		LI Light industrial	15'	30' adjacent to residential OTHER: No Min.	1.0 overall 0.75 office/retail 0.5 retail	70' 5 stories	80%	Proximity Slope Visual intrusion	Industrial; wholesale distribution and storage; supporting office and retail
		IR Industrial research	15'	30' adjacent to residential OTHER: No Min.	2.0 overall 0.75 office/retail 0.5 retail	200' 15 stories	80%	Proximity Slope Visual intrusion	Industrial; wholesale distribution and storage; supporting office and retail
		IM Industrial manufacturing	15' 0' on minor	30' adjacent to residential OTHER: No Min.	2.0 overall 0.75 office/retail 0.5 retail	110' 8 stories	80%	Proximity Slope Visual intrusion	Industrial; wholesale distribution and storage; supporting office and retail
	Central area	CA - 1(A) Central area - 1	0'	   0' 	20.0 FAR	Any legal height	100%		All but the heaviest industrial uses
		CA - 2(A) Central area - 2	0'	   0'	20.0 FAR	Any legal height	100%		All but the heaviest industrial uses
	Mixed use	MU -1 Mixed use - 1	15'	20' adjacent to residential OTHER: No Min.	0.8 base 1.0 max + bonus for residential	90' 7 stories 120' 9 stories with retail	80%	Proximity Slope U-form setback Tower spacing Visual intrusion	Office; retail and personal service; lodging; residential
		MU - 2 Mixed use - 2	15'	20' adjacent to residential OTHER: No Min.	1.6 base 2.0 max + bonus for residential	135' 10 stories 180' 14 stories with retail	80%	Proximity Slope U-form setback Tower spacing Visual intrusion	Office; retail and personal service; lodging; and residential
		MU - 3 Mixed use - 3	15'	20' adjacent to residential OTHER: No Min.	3.2 base 4.0 max + bonus for residential	270' 20 stories	80%	Proximity Slope U-form setback Tower spacing Visual intrusion	Office; retail and personal service; lodging; residential; trade center
	Multiple commercial	MC - 1 Multiple commercial - 1	15' Urban Form	20' adjacent to residential OTHER: No Min.	0.8 base 1.0 max	70' 5 stories	80%	Proximity Slope U-form setback Tower spacing Visual intrusion	Office; retail and personal service; lodging
		MC - 2 Multiple commercial - 2	15' Urban Form	20' adjacent to residential OTHER: No Min.	0.8 base 1.0 max	90' 7 stories	80%	Proximity Slope U-form setback Tower spacing Visual intrusion	Office; retail and personal service; lodging
		MC - 3 Multiple commercial - 3	15' Urban Form	20' adjacent to residential OTHER: No Min.	1.2 base 1.5 max	115' 9 stories	80%	Proximity Slope U-form setback Tower spacing Visual intrusion	Office; retail and personal service; lodging
		MC - 4 Multiple commercial - 4	15' Urban Form	20' adjacent to residential OTHER: No Min.	1.6 base 2.0 max	135' 10 stories	80%	Proximity Slope U-form setback Tower spacing Visual intrusion	Office; retail and personal service; lodging
	PARKING	P(A) Parking		   					Surface parking

NOTE: Additional conditions may apply. Consult the Dallas Development Code.

Page 3 (15)

## Memorandum



DATE February 10, 2011

The Mayor and City Council

SUBJECT Downtown Dallas 360 Plan

At the Full Council briefing on Wednesday, February 16, 2011, there will be a briefing on the Downtown Dallas 360 Plan. The attached presentation highlights the key features of the plan vision and implementation priorities and marks the culmination of an eighteen month process of developing the plan through extensive stakeholder involvement in collaboration with Downtown Dallas Inc.

The draft plan document will be provided to the City Council in two weeks. A final Council Economic Development Committee briefing will also be held prior to scheduling the plan for council action in April 2011.

Please feel free to contact Theresa O'Donnell at 214 671 9293 if you need additional information.

VA.C. Gonzalez
Assistant City Manager

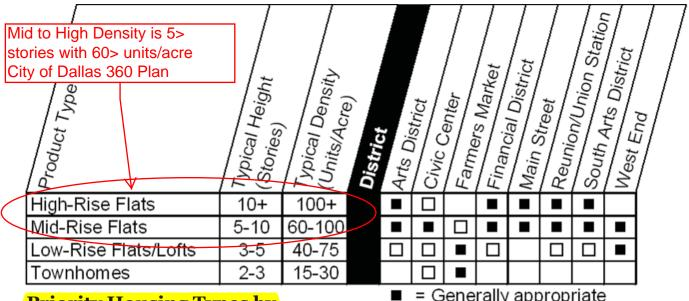
C:

Mary K. Suhm, City Manager
Thomas P. Perkins, Jr. City Attorney
Deborah Watkins, City Secretary
Craig Kinton, City Auditor
Judge C. Victor Lander, Administrative Judge
Ryan S. Evans, First Assistant City Manager
Jill A. Jordan, P.E., Assistant City Manager
Forest E. Turner, Assistant City Manager
Jeanne Chipperfield, Chief Financial Officer
Edward Scott, Director, Controller's Office
Frank Librio, Public Information Office
Karl Zavitkovsky, Director, Office of Economic Development
Theresa O'Donnell, Director, Sustainable Development and Construction
Helena Stevens-Thompson, Assistant to the City Manager — Council Office

# Priority Action 3

Create an Intown Housing Development Strategy and **Public-Private Incentive Guidelines** 

- Enhance financial incentives for middle and lower income housing
- Promote family-friendly amenities and services in Farmers Market and Cedars



**Priority Housing Types by District (Inside Loop)** 

= Generally appropriate

= Appropriate at select locations





Address 8254 Park Lane

Address is approximate





Park Lane heading East towards Shady Brook



Address 8292 Park Lane

Address is approximate





Park Lane at Shady Brook



## Address 5981 Ridgecrest Road

Address is approximate





Ridgecrest at Park Lane



#### Address Greenville Avenue

Address is approximate





Park Lane and Greenville NE



Address Park Lane

Address is approximate





Park Lane near Shady Brook



#### Address 6696 Shady Brook Lane

Address is approximate





NWHY at Shady Brook looking East Google maps

MF RCV'D June 15, 2011 2:28 PM

Greenville Avenue N of NWHwy

To see all the details that are visible on the screen, use the "Print" link next to the map.



To see all the details that are visible on the screen, use the "Print" link next to the map.



Twin Hills at NWHY looking North




To see all the details that are visible on the screen, use the "Print" link next to the map.



School







Hollyhill and Phoenix - East



To see all the details that are visible on the screen, use the "Print" link next to the map.



Phoenix and Fair Oaks-South





#### Address 6712 Shady Brook Lane

Address is approximate





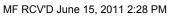
Shady Brook looking South from Melody Lane








Park Lane Heading East from Shady Brook







### Park and Shady Brook - East





Address **Melody Lane**Address is approximate





Southside Melody Lane



Address Hemlock Avenue / Ridgecrest Road MF RCV D June 15, 2011 2:28 PM





Ridgecrest Road and Hemlock Avenue

To see all the details that are visible on the screen, use the "Print" link next to the map.



Ridgecrest looking E towards Eastridge



To see all the details that are visible on the screen, use the "Print" link next to the map.



NWHY near Shady Brook - East



June 23, 2011

Ms. Robbye Meyer Director, Multifamily Finance Production Division Texas Department of Housing and Community Affairs PO Box 13941 Austin, TX 78711

RE: Response to Challenge of 11258 Brook Village Apartments

Dear Ms. Meyer:

This letter is in response to the challenge presented by Mr. Kristian Teleki with 1400 Belleview, L.P., regarding the Development Location points for application # 11258 Brook Village Apartments. Mr. Teleki does not believe Brook Village qualifies for these points.

In Section 49.9(a)(16)(D) of the QAP, 4 points may be awarded for a development that is located in an urban core. The scoring language is below:

The proposed Development is located in an urban core, on a site where the proposed use is not prohibited by the Unit of General Local Government via ordinance or regulation. For purposes of this item, an urban core is defined as a compact and contiguous geographical area that is located in a Metropolitan Statistical Area within the city limits with a population of no less than 150,000 composed of adjacent block groups of which is zoned to accommodate a mix of medium or high density residential and commercial uses and at least 50% of such land is actually being used for such purposes based on high density residential structures and/or commercial structures already constructed. Evidence must be submitted in the form of zoning maps and a certification provided in the Application.

The application states that the evidence for this item "must be submitted in the form of zoning maps and a certification provided in the application," both of which were provided in the original application. During the administrative deficiency process, we provided additional maps and documentation to verify that the land in the block groups surrounding Brook Village was a mix of multifamily and commercial with no single family structures. This information was accepted and the points for this scoring item were awarded in the final scoring notice.

Mr. Teleki does not dispute the fact that the land use for the block groups surrounding Brook Village are primarily multifamily and commercial. However, he believes that the surrounding areas are not medium or high density because of a Downtown Dallas 360 document that includes a grid that lists "mid-rise flats" as 5-10 stories and 60-100 units per acre and "high-rise flats" as 10+ stories 100+ units per acre.

First and foremost, the City of Dallas document provided was not approved by the City of Dallas until April 13, 2011, as stated in Mr. Teleki's letter. Because it was approved after the final day of the application acceptance period and the Brook Village application was submitted, this information was not official and available to the Applicant prior to the submission of the application. For most items in the application, the documentation requested by the Department should be current as of the opening date of the application acceptance period. We do not believe that a plan that was approved after March 1, 2011, can affect an application that has already been submitted.

Secondly, the Downtown Dallas 360 Plan, which Mr. Teleki uses to substantiate his claim, does not even include the Brook Village Apartments location. We have attached page 7 from the approved Downtown Dallas 360 plan that maps the "newly defined Downtown Dallas," and the Brook Village Apartments is much farther north. The area that includes Brook Village is not included on the map, which is labeled "Downtown

#### MF RCV'D Thu 6/23/2011 10:32 AM

Dallas 360 Study Area." We do not think a plan that does not even include the development site should pertain to the development.

Finally, while we already contend that the Downtown Dallas 360 Plan does not pertain to the Brook Village Apartments location or any application in the 2011 HTC application cycle, we still must disagree with Mr. Teleki's opinion that the grid provided in his challenge is relevant to the density language in the QAP in general. The grid says "mid-rise flats" are 5-10 stories and 60-100 units per acre and "high-rise flats" are 10+ stories 100+ units per acre. These terms refer to building construction types and not official zoning designations. "Mid-rise flats" is not the same as "high density."

The definition of the QAP says "is zoned to accommodate a mix of medium or high density residential and commercial uses and at least 50% of such land is actually being used for such purposes." The QAP does not capitalize or define "medium or high density residential." The City of Dallas's zoning regulations offer guidance for density. The zoning designations for Brook Village and areas around Brook Village specify that there is no maximum unit density. As a comparison, the City of Fort Worth zoning ordinance considers "medium density multifamily" to be a maximum of 18 units per acre and "high density multifamily" to be a maximum of 24 units per acre. Note that density designations will vary by city. In addition, single family densities will be less and the QAP does not specify single family or multifamily, only "residential."

In order to determine whether Brook Village might qualify under this scoring item, we used a standard concept of medium to high density residential of anything higher than 10 units per acre. The Brook Village application will have 213 units on 5.7 acres for a density of 37 units per acre. The property currently has 262 units on 5.7 acres for a density of 46 units per acre. The surrounding multifamily developments have a similar construction to Brook Village, as Mr. Teleki confirmed in his letter. Considering the majority of land uses surrounding Brook Village are multifamily with approximately 46 units per acre as well as other commercial uses, we believe that the area meets the definition of "is zoned to accommodate a mix of medium or high density residential and commercial uses and at least 50% of such land is actually being used for such purposes."

In summary, we believe that points awarded for this scoring item should not be reconsidered based on this challenge. The land use in the block groups surrounding Brook Village is a mix of multifamily and commercial, which conforms to the QAP language of "is zoned to accommodate a mix of medium or high density residential and commercial uses and at least 50% of such land is actually being used for such purposes."

Thank you for your attention to this matter. Please contact me with any questions.

Regards,

Deepak P. Sulakhe

Deepak P. Sulakhe

#### CHAPTER | INTRODUCTION



Downtown Dallas has traditionally been defined as the area "inside the loop", a reference to the freeway system that forms a complete loop around the historic Central Business District (CBD). This area includes the West End Historic District, Main Street District, Dallas Civic Center, Reunion/Union Station District, Dallas Farmers Market, Thanksgiving Commercial Center and Dallas Arts District (see Downtown Dallas 360 Study Area figure at left). The Downtown Dallas 360 plan accordingly focuses most of its investment priorities and strategic actions to these important areas. However, much strength lies in connecting outward from the loop, into the newly defined Downtown Dallas. From the Cedars, South Side, Riverfront, Deep Ellum and the Design District to Baylor, Uptown and Victory Park, the city center is a collective destination with key assets that are all integral to Downtown's vitality, such as the American Airlines Center, Fair Park, Baylor Medical Center, the Trinity River and more. Acknowledging the importance of these areas to Downtown's overall health, the 360 plan provides guidance to overcome barriers, improve connections, and boost the character and identity of this broader set of districts in greater Downtown Dallas.



Downtown Dallas 360 Study Area

#### **Residential Zoning**

The City of Fort Worth maintains 13 residential zoning districts which are intended to separate the different types, intensities, and forms of housing units. More information for each district may be found in the <u>Zoning</u> Ordinance.

Sect. 4.700 **A-2.5A** Minimum 2 1/2 acre lot. 150 ft. min. lot width. 35 ft. front yard setback.

Sect. 4.701 **A-43** Minimum 1 acre lot (43,560 sf).125 ft. min. lot width. 35 ft. front yard setback.

Sect. 4.702 **A-21** Minimum 1/2 acre lot (21,780 sf).85 ft. min. lot width. 30 ft. front yard setback.

Sect. 4.703 **A-10** Minimum 10,000 sf lot. 60 ft. min. lot width. 25 ft. front yard setback.

Sect. 4.704 **A-7.5** Minimum 7,500 sf lot. 55 ft. min. lot width. 20 ft. front yard setback.

Sect. 4.705 **A-5** Minimum 5,000 sf lot. 50 ft. min. lot width. 20 ft. front yard setback.

Sect. 4.706 **AR** Zero lotline homes. 35 ft. min. lot width. 10 ft. side yard, one side.

Sect. 4.707 **B** One and two family lots (duplexes). Attached or detached.

Sect. 4.708 **R1** Higher density single family and zero lotline homes. Cluster housing.

Sect. 4.709 **R2** Townhouse development. Max. 10 units per building. URD required\*.

Sect. 4.710 **CR** Low Density Multifamily - max. 12 units per acre. URD required\*.

Sect. 4.711 **C** Medium Density Multifamily - max. 18 units per acre. URD required\*.

Sect. 4.712 **D** High Density Multifamily - max. 24 units per acre. URD required\*.

The **MH** Manufactured Housing District (Sect. 4.202) is a Special Purpose District that provides the regulations fo the development and operation of manufactured home subdivisions, manufactured home parks, and RV parks.

\*URD = Unified Residential Development (Sect. 6.506). Specific site plan requirements for multifamily design.

#### **Zoning Types**

- Residential Zoning
- Commercial Zoning
- Industrial Zoning
- <u>Urban Design Districts</u> -NS, TU
- <u>Planned</u>
   <u>Developments</u> (PD)
- Overlay Districts
- <u>Mixed</u>
   Use District Guidelines

#### Helpful Links

- Zoning Commission
   Calendar
- <u>Current Agenda /</u>
   <u>Decisions / Cases /</u>
   Amendments
- Zoning District Summary
- Zoning <u>Ordinance</u> (unofficial but updated)
- Zoning Ordinance- <u>Municode</u> (official but updated 4x/yr)
- Interactive Zoning Map
- Applications and Fees
- Variances
- <u>Pre-Development</u> <u>Conference</u>
- Tent Permits
- Holiday Vendor Permits
- Urban Forestry
- NAS/JRB Land Use Study

#### **Zoning Questions**

#### **Telephone**

Zoning: 817-392-8028

Urban Forestry: 817-392-7933

#### Location

1000 Throckmorton St.

1 of 2

MF RCV'D Thu 6/23/2011 10:32 AM

Lower Level, Northeast Corner Fort Worth, TX 76102

E-mail

zoninglanduse@fortworthgov.org.

Official Web site of the City of Fort Worth, Texas © City of Fort Worth, Texas — All rights reserved.

2 of 2 6/22/11 2:56 PM

# 11033- American GI Forum Village Apts.

#### MULTIFAMILY FINANCE DIVISION BOARD ACTION REQUEST July 18, 2011

#### **Requested Action**

Deny the appeal of the Qualification of the GI Forum Village Apartments Resident Association for points associated with Quantifiable Community Participation (QCP) for Application #11033, American GI Forum.

WHEREAS, a letter for QCP was received on February 10, 2011; and

**WHEREAS**, the President of the Resident Council is also a board member of the General Partner of the Applicant, thereby creating a conflict of interest between the Neighborhood Organization and the Applicant which violates §49.9(a)(2)(A)(viii) of the 2011 Qualified Allocation Plan (QAP); and

WHEREAS, no action was taken, such as a recusal, to address this conflict; therefore,

**BE IT RESOLVED**, that the appeal of the Qualification of the GI Forum Village Apartments Resident Association is hereby denied as presented in this meeting.

#### **Background**

Quantifiable Community Participation is the second highest scoring item in the Competitive Housing Tax Credit program which relates up to a maximum of twenty-four points. This organization submitted a letter for application #11033, American GI Forum.

In accordance with §49.9(a)(2)(viii) of the 2011 Qualified Allocation Plan, "The form from the Neighborhood Organization for the purposes of this subsection must be submitted to the Department by the Neighborhood Organization and not the Applicant." Mr. Rudy Blanco is a board member of the San Antonio Community Development Council, Inc. which is the 100% nonprofit sole member of the General Partner of the Applicant. Mr. Blanco is also the President of the GI Forum Village Apartments Resident Association. This conflict of interest between the Applicant and the Neighborhood Organization disqualifies the application from receiving the maximum potential twenty-four points under this scoring item.

The Applicant is appealing to the Board to allow Mr. Blanco to resign his position with the resident council in order to avoid any conflict of interest and allow the award of the full twenty-four points for §49.9(a)(2) of the 2011 QAP. However, at the time the application for the proposed development, and the support from the resident council were submitted to the Department a conflict of interest existed and the Department consistently and objectively applied

the 2011 rules in not awarding the requested points. Staff recommends the Board deny the appeal for Qualification of the GI Forum Village Apartments Resident Association.



JUL 0 6 2011

Mr. Walter Martinez
Authorized Representative
American GI Forum Village I & II
8610 N. New Braunfels, Suite 500
San Antonio, TX 78217

Dear Mr. Martinez:

SUBJECT: American GI Forum I & II.

FHA No. 115-44046/115-35102

Robstown, Texas

This letter serves to address some of the issues you raised regarding the pending application for the subject properties under the U.S. Department of Housing and Urban Development (HUD) Market to Market Program.

It is our position that the applicant's simultaneous pursuit of tax credit financing under the Low Income Housing Tax Credit Program (LIHTC), is compatible with your application for Market-to-Market restructuring. In fact, given the distressed physical condition of this forty year old property, it would be advantageous for the long term viability of the property and its residents to accomplish this simultaneous restructuring.

Although it may be difficult to effectuate a simultaneous award of tax credits and a Market-to-Market restructuring, it would appear possible by having the applicant work closely with the Office of Multifamily Housing Assistance Program (OAHP). In addition, the Department of Housing and Urban Development is prepared to work closely with the applicant in processing a new Section 8 twenty year Housing Assistance Program (HAP) Contract.

Finally, I am advised that the qualified non-profit applicant has taken steps to ensure resident participation by formally adopting changes in your organizational documents that have made it possible to include resident representation on the non-profit's board of directors. Since this concept is in keeping with the guidelines promulgated by HUD in furthering attractive and viable assisted housing communities, we are supportive of your efforts.

Please be advised if we can be of assistance as your proceed through this process.

Sincerely,

Priscilla J. Rocha

Supervisory Project Manager Multifamily Program Center

U.S. Department of Housing and Urban Development Office of Housing, Multifamily Program Center

San Antonio Field Office One Alamo Center

106 South St. Mary's Street, Suite 405 San Antonio, Texas 78205-3601

Phone (210) 475-6831 FAX (210) 472-6897 (http://www.hud.gov/local/san/index.html)



#### TEXAS DEPARTMENT OF HOUSING AND COMMUNITY AFFAIRS

มมมม.tdhca.state.tx.us

Rick Perry GOVERNOR BOARD MEMBERS
C. Kent Conine, Chair
Tom H. Gann, Vice Chair
Leslic Bingham-Escarcão
Lowell A. Keig
Juan S. Muñoz, Ph.D
J. Paul Oxer

June 21, 2011

(512) 475-1676

Email: raquel.morales@tdhca.state.tx.us

Mr. Walter Martinez Robstown Village, LP 303 El Paso, Suite 208 San Antonio, TX 78207

RE: Appeal of Scoring Notice for #11033, American GI Forum

Dear Mr. Martinez:

I have carefully reviewed the appeal received on June 6, 2011, by the Texas Department of Housing and Community Affairs (the "Department"), regarding your request to reinstate 12 points for Quantifiable Community Participation (QCP) pursuant to §49.9(a)(2) of the 2011 Qualified Allocation Plan and Rules (QAP). Points were not awarded for the QCP submission due to the conflict of interest between a member of the resident council and the applicant.

You appeal that Rudy Blanco's involvement as a low income board member of the General Partner as well as a volunteer representative of the recently formalized resident council were independent actions that occurred simultaneously, and that the application should not be penalized for the resulting conflict. You further appeal that Mr. Blanco has agreed to resign his position with the resident council in order to avoid any conflict of interest and allow the application to receive the full 24 points for the letter of support provided. The Department appreciates the input provided by the resident council on behalf of the subject application. However, the Department must also remain objective and apply the rules to all applicants in an equitable manner. The fact remains that at the time the application and the support from the resident council were submitted to the Department, a conflict of interest existed between the non-profit General Partner and the resident council.

Your appeal is denied.

Pursuant to your request this item has been placed on the agenda for the July 18, 2011 TDHCA Board meeting. If you wish to provide additional documentation for the Board appeal, you must submit the documentation to the Department no later than 5:00 p.m. on Tuesday, June 28, 2011. If you have any

Appeal of Scoring Notice for #11033, American GI Forum June 21, 2011 Page 2

questions, please do not hesitate to contact Raquel Morales at 512-475-1676 or raquel.morales@tdhca.state.tx.us.

Timothy K. Irvine Acting Director

rbm

cc: Filiberto Garcia



May 30, 2011

Texas Department of Housing and Community Affairs C. Kent Conine, Chairman 221 East 11<sup>th</sup> Street Austin, Texas 78701

RE: American GI Forum Apartments TDHCA #11033

Dear Chairman Conine:

This letter serves as an appeal to the letter dated April 29, 2011 wherein the department issued a ruling disallowing the additional points for Quantifiable Community Participation (QCP) for the American GI Forum Village Apartments, TDHCA #11033.

The basis for the disallowance is a conflict of interest cited by the department because Mr. Blanco, a retired military veteran and twenty-six year resident of the property, volunteered to serve as a low income board member of the General Partner of the non-profit applicant organization. The non-profit's intent in accepting Mr. Blanco's service on the Board was to ensure the entity qualified as a CHDO and to further ensure project input from an active and long time resident of the property. Rather than being penalized for the latter the applicants' willingness to accept resident input should be commended. It was very possible to obtain low income input on the board from a non-resident or unrelated party but, it made sense to foster project input and participation from a resident willing to provide it. Furthermore, Mr. Blanco has been supportive of the effort to rehabilitate the property since 2007 by attending various resident meetings, attending meetings of the Robstown City Council and providing general input in this process. It was a natural for the non-profit applicant to accept his offer to volunteer.

Finally, since the non-profit applicant is required under the department rules to avoid any direct involvement in the community participation process, we should not be penalized for the resulting conflict when Mr. Blanco volunteered as a representative of the recently formalized resident council. It appears these independent actions occurred almost simultaneously. In closing, we value the input and volunteerism offered by Mr. Blanco's service on the non-profit Board and since being informed of the departments concern, Mr. Blanco has offered to resign from his position with the resident council.

We respectfully appeal the ruling of the department in denying the QCP points and request that Mr. Blanco's resignation as resident council representative be accepted as an acceptable resolution to the conflict cited and that the QCP points be awarded to the applicant.

Sincerely,

Walter Martinez

**Executive Director** 

202 El Daco Stroot Sto 200 Can Antonio TV 70207 E002



#### **MULTIFAMILY FINANCE PRODUCTION DIVISION** Housing Tax Credit Program - 2011 Application Round Scoring Notice - Competitive Housing Tax Credit Application

#### Appedi Election Form: 11033, American GI Forum Village I & II

I am in receipt of my 2011 scoring notice and am filing a formal appeal to the Executive Director on or before Wednesday, June 8, 2011.

If my app	eal is denied by the Executive Director,:		
	I do wish to appeal to the Board of Directors and request that my application be added to the Department Board of Directors meeting agenda. My appeal documentation, which identifies my specific grounds for appeal, is attached. If no additional documentation is submitted, the appeal documention to the Executive Director will be utilized.		
	I do not wish to appeal to the Board of Directors.		
Note: If you do not wish to appeal this notice, you do not need to submit this form.			
	Signed Walter Wark -=		
	Signed Matter Martin		
	Date June 3, 2011		

Please fax or email to the attention of Raquel Morales:

Fax: (512) 475-0764 or (512) 475-1895

Email: mailto:raquel.morales@tdhca.state.tx.us

June 6, 2011

Filiberto Garcia 4614 Greensboro Drive Corpus Christi, Texas 78413

Texas Department of Housing and Community Affairs Ms. Robbye Meyer, Director Multifamily Finance 221 East 11<sup>th</sup> Street Austin, Texas 78701 OU DO TIPO A TOO ACNO

RE: American GI Forum Village TDHCA # 11033

Dear Ms. Meyer,

I received your letter dated April 29, 2011 regarding Neighborhood Organization for Quantifiable Community Participation. As you may be aware, I have been working with the residents of the property as a housing advocate and have had the pleasure of working with Mr. Rudy Blanco and others who are very supportive of the much needed improvements at the property. I feel it is unfair to penalize this project by denying the applicable points that are awarded for the formation and participation of a resident's council for the property. I and others including Mr Blanco were not aware of his ineligibility to serve as president of the resident's council. There was no malice or intend to deceive TDHCA.

Mr. Blanco has a long history of participating as a resident at the property activities and celebrations. For the past four years, he has been supportive of the ongoing effort to secure funding for improving the physical condition of property. The effort to formalize the resident council was viewed as a way to have input in the process and to help make this project possible. We do not believe the project should be denied the QCP points because of a residents' willingness to volunteer. We ask that the QCP points be awarded for the resident council letter previously submitted. Mr. Blanco's resignation as president of the resident's council should after all eliminated any perceived conflict.

Thank you for your consideration of this request.

Respectfully,

Filiberto Garcia
Housing Advocate

cc:

Raul Blanco

Myrta Ann Espinosa Walter Martinez



## Texas Department of Housing and Community Affairs Multifamily Finance Division 2011 Quantifiable Community Participation

April 29, 2011

Primary Contact: Second Contact:

Contact Name: Filberto Garcia, Housing Advocate Second Contact: Raul Blanco

Contact Phone: (361) 816-2859 Second Phone: (361) 387-4579

Contact Fax: (361) 852-4620 Second Fax:

Contact E-Mail: 2nd E-Mail: RBlanco2@stxtr.com

Re: Neighborhood Organization for Quantifiable Community Participation

TDHCA# 11033

Dear Filberto Garcia:

The Texas Department of Housing and Community Affairs (the "Department") received the letter you submitted for the purpose of scoring Quantifiable Community Participation (QCP) points, in accordance with §49.9(a)(2) of the Qualified Allocation Plan and Rules, for the above referenced application.

The Department has reviewed the letter and all documentation that was submitted and compared it to the requirements of the 2011 Qualified Allocation Plan (QAP) that governs the Housing Tax Credit Program.

During the Department's review of the resident council's submission, a conflict of interest between the resident council and the applicant was identified. The president of the resident council is also a Board member of the general partner of the applicant. Additionally, Mr. Blanco is a representative and contact for the resident council. Therefore, the letter submitted by the resident council is deemed ineligible for scoring purposes.

Unfortunately, your organization's letter will not be considered further for scoring. However, the Department values all public comment and while the Department will be unable to assign points to your letter, the Department will include your comment in the Application's file and provide the Department's Governing Board with a summary of your comment for their information when considering a final decision with regard to the award of funding.

The Department appreciates your participation in the public comment process. If you have any questions relating to the score awarded, please to not hesitate to contact Raquel Morales at 512.475.1676 or by email at mailto:raquel.morales@tdhca.state.tx.us

Sincerely,

Robbye Meyer

Robbye Meyer

Director of Multifamily Finance

11049- Palisades at Inwood

#### MULTIFAMILY FINANCE DIVISION BOARD ACTION REQUEST July 18, 2011

#### **Requested Action**

Deny the Applicant's appeal to reinstate three points to the final score for Application #11049, Palisades of Inwood.

**WHEREAS**, an application for tax credits was submitted for Palisades of Inwood on March 1, 2011; and

**WHEREAS**, the Applicant requested three points for proposing New Construction to be located in an area that is part of a Community Revitalization Plan; and

**WHEREAS**, the Applicant did not provide sufficient evidence to meet the definition of Community Revitalization Plan as defined in §49.2(8) or the requirements for scoring the points requested under §49.9(a)(13) of the 2011 Qualified Allocation Plan (QAP); therefore

**BE IT RESOLVED**, that the appeal of #11049, Palisades of Inwood is hereby denied.

#### **Background**

Palisades of Inwood is a proposed Elderly development intended to consist of 127 units. The Applicant was denied three points under the Community Revitalization and Historic Preservation scoring item because the evidence provided of a Community Revitalization Plan did not meet the definition or the requirements as reflected in the 2011 QAP. The Applicant's original application submission included information for the Near Northwest Management District and its plans to develop the Near Northwest area of Houston. Staff researched the information provided as well as the website for the Near Northwest Management District to determine if this could qualify as a Community Revitalization Plan as defined the QAP. In keeping with the definition, a Community Revitalization Plan must meet the following criteria to qualify for the points requested under this item: (1) the document, under any name, was approved and adopted by the local Governing Body by ordinance, resolution or vote; and (2) the document targets specific geographic areas for revitalization and development of residential developments. The evidence provided in the application and with the appeal indicates that the Near Northwest Management District is the appropriate local governing body. The evidence also supports that there is a specific geographic area targeted for the Near Northwest Management District. However, there has been no evidence provided that a published document exists for the Near Northwest Management District that acts as its community revitalization plan, nor that such a published document has been approved and adopted by the Near Northwest Management District by

ordinance, resolution or vote. While the Applicant appeals that the District has a community revitalization plan, evidence of this plan was not provided with the appeal.

A copy of a letter from the District's Board Chair was also provided with the appeal indicating that the District has taken efforts specific to housing revitalization. However, the Board Chair also confirmed that while the board has taken several votes regarding these efforts within the boundaries of the District, the votes are not formalized except when required by an outside entity. The Board Chair also included copies of meeting minutes at its monthly meetings dating back to September 2010 and through April 2011 to document that action has been taken on housing revitalization efforts. However, review of the minutes provided with the appeal reveal that only board discussions have taken place of a Livable Centers Study Grant ("Study"), but that no specific action to approve the Study as the District's community revitalization plan has been voted on by the Board. Further, the Study appears to be a preliminary study.

Given that the Department has confirmed that all criteria required to meet the definition of a Community Revitalization Plan as defined in the 2011 QAP has been met except for the fact that a published document does not exist that was adopted and approved by the Near Northwest Management District, the application remains ineligible for the points requested.

Staff recommends denial of the appeal.

#### **HUNTJON, LLC**

3040 Post Oak Blvd., Suite 1600 Houston, Texas 77056 713-968-1602 / 713-968-1601 Fax

June 28, 2011

#### **By Electronic Transmittal**

Mr. Timothy K. Irvine, Acting Executive Director TDHCA
221 East 11<sup>th</sup> Street
Austin, TX 78701

RE:

Palisades of Inwood, TDHCA # 11049
Scoring Notice — Additional Appeal Information

Dear Mr. Irvine:

This letter is written on behalf of Palisades of Inwood, LP ("Owner"). The Owner submitted a 2011 application for tax credits for the Palisades of Inwood (the "Project"). The Project is a proposed 127-unit senior development located in Houston, Texas. On June 1, 2011, the Owner received its Scoring Notice for the Project application notifying the Owner that the three (3) points for New Construction with Community Revitalization were not awarded. The Owner appealed the Scoring Notice and on June 21, 2011, received a letter denying its request to reinstate the three (3) points. This letter is written to request a hearing before the Board on July 18<sup>th</sup> and to provide supplemental information to the appeal.

The Owner would like to address the following issues raised in the Scoring Notice and Denial of Appeal:

(1) The Scoring Notice indicated that "the district itself does not meet the definition of Community Revitalization Plan". The Owner disagrees with this statement because the Near Northwest Management District (the "NNMD") meets the definition of a governing body created by the City of Houston pursuant to Chapter 375 of the Texas Property Tax Code. Therefore, this entity is a Local Governing Body by definition. The District also has a community revitalization plan which addresses housing as evidenced by the attached letter signed by the President of the Board as the "Appropriate Local Official" of the District and as supported by past and current revitalization activities undertaken by the District. Please see attached letter.

- (2) The Scoring Notice indicated that "while the District's mission is to promote and coordinate economic growth, creation and beautification of area green spaces and promote and supplement public security within its boundaries, there doesn't appear to be a focus on residential development within the District's boundaries". The definition as stated in the 2011 QAP indicates that the Local Governing Body should target specific geographic areas for revitalization and development of residential developments. It does not indicate that residential development must be a focus of the Local Governing Body but it must simply target residential development. The Near Northwest Management District has set out a specific geographic area as indicated in its enabling ordinance. In addition, the purpose for creation of the District as reflected in the ordinance is " to promote, develop, encourage, and maintain employment, commerce, transportation, housing, tourism, recreation, the arts ,entertainment, economic development, safety, and the public welfare in the near northwest area of the city of Houston". Please see attached Enabling Legislation.
- (3) "The District does not appear to have approved a document by ordinance, resolution or vote that targets specific geographic areas for both revitalization and development of residential developments". The NNWMD has voted on matters that target revitalization and development of residential development within its specific geographic boundary. This information is further confirmed by the letter from the NNWMD board. Please see attached.

The Owner believes that the interpretation by TDHCA staff regarding the adoption of a Community Revitalization Plan is incorrect. The staff failed to recognize a management district, which is created by state statute, as a governing body and therefore, failed to recognize board actions as sufficient to meet the definition as set out in the 2011.

Therefore, we ask for your favorable reconsideration of the decision to reinstate the three (3) points for Community Revitalization Plan for Palisades of Inwood.

Thank you very much for your consideration of this appeal. If you require additional information, please do not hesitate to call me at (713) 545-8840 or our tax credit counsel, Antoinette "Toni" Jackson at (713) 653-7392.

Very truly yours,

Marvalette Hunter Managing Partner

cc: Raquel Morales

H.B. No. 3508

	1	ASSESSMENTS, AND IMPACT FEES
	2	Sec. 3811.155. MAINTENANCE TAX
	.3	Sec. 3811.156. ASSESSMENTS; LIENS FOR ASSESSMENTS
	4~	Sec. 3811.157. PROPERTY EXEMPT FROM IMPACT FEES AND
	5	ASSESSMENTS
	6	Sec. 3811.158. OBLIGATIONS; APPROVAL BY CITY OF HOUSTON
	7	Sec. 3811.159. ELECTIONS REGARDING TAXES OR BONDS
	8	Sec. 3811.160. SALES AND USE TAX PROHIBITED
	9	[Sections 3811.161-3811.200 reserved for expansion]
	10	SUBCHAPTER E. DISSOLUTION
	11	Sec. 3811.201. DISSOLUTION OF DISTRICT WITH OUTSTANDING
	12	DEBT
*	13	CHAPTER 3811. NEAR NORTHWEST MANAGEMENT DISTRICT
,	14	SUBCHAPTER A. GENERAL PROVISIONS
	<b>1</b> 5	Sec. 3811.001. DEFINITIONS. In this chapter:
	16	(1) "Board" means the board of directors of the
	17	district.
	18	(2) "District" means the Near Northwest Management
	19	District. (Loc. Gov. Code, Secs. 376.453(1), (3), as added Acts
	20	77th Leg., R.S., Ch. 418.)
	21	Sec. 3811.002. NEAR NORTHWEST MANAGEMENT DISTRICT. A
	22	special district known as the "Near Northwest Management District"
	23	is a governmental agency and political subdivision of this state.
	24	(Loc. Gov. Code, Sec. 376.451(a), as added Acts 77th Leg., R.S., Ch.
	25	.418.)
*	26	Sec. 3811.003. PURPOSE; DECLARATION OF INTENT. (a) The
	27	creation of the district is essential to accomplish the purposes of

H.B. No. 3508

```
Sections 52 and 52-a, Article III, and Section 59, Article XVI,

Texas Constitution, and other public purposes stated in this
```

3 chapter. By creating the district and in authorizing Harris

4 County, the City of Houston, and other political subdivisions to

5 contract with the district, the legislature has established a

6. program to accomplish the public purposes set out in Section 52-a,

7 Article III, Texas Constitution.

The creation of the district is necessary to promote, develop, encourage, maintain employment, commerce, transportation, housing, tourism, recreation, the arts, entertainment, economic development, safety, the public welfare in the near northwest area of the city of Houston.

(c) This chapter and the creation of the district may not be interpreted to relieve Harris County or the City of Houston from providing the level of services provided as of May 28, 2001, to the area in the district or to release the county or the city from the obligations of each entity to provide services to that area. The district is created to supplement and not to supplant the county or city services provided in the area in the district. (Loc. Gov. Code, Secs. 376.451(c), 376.452, as added Acts 77th Leg., R.S., Ch.

22 Sec. 3811.004. FINDINGS OF BENEFIT AND PUBLIC 23 PURPOSE. (a) The district is created to serve a public use and

24 benefit.

418.)

8

9

10

11

12

13

14

15

16 17

18

19 20

21

25 (b) All land and other property included in the district 26 will benefit from the improvements and services to be provided by 27 the district under powers conferred by Sections 52 and 52-a,

H.B. No. 3508


```
instrumentality of any private interest even though the district
1
2
     will benefit many private interests as well as the public. (Loc.
     Gov. Code, Sec. 376.456, as added Acts 77th Leg., R.S., Ch. 418.)
          Sec. 3811.005. DISTRICT TERRITORY. (a) The district is
5
     composed of the territory contained in the area bounded by T.C.
     Jester Boulevard on the east, Pinemont Drive on the south,
 6
 7
    Hollister Drive projected to State Road 249 on the west, and State
8
    Road 249 on the north, as those roads existed on May 28, 2001, and as
 9
     that territory may have been modified under:
10
                (1) Section 3811.104 or its predecessor statute,
11
     former Section 376.479, Local Government Code, as added by Section
12
     1, Chapter 418, Acts of the 77th Legislature, Regular Session,
     2001;
13
14
                     Subchapter J, Chapter 49, Water Code; or
15
                (3)
                    other law.
           (b) The boundaries described by Subsection (a) form a
16
17
     closure. A mistake in the description in the legislative process
18
     does not in any way affect:
19
                (1) the district's organization,
                                                      existence.
20
    validity;
                    the district's right to issue any type of bond,
21
     including a refunding bond, for a purpose for which the district is
22
23
     created or to pay the principal of and interest on the bond;
24
               .(3) the district's right to impose and collect an
25
    assessment or tax; or
```

board. (Loc. Gov. Code, Secs. 376.454, 376.455, as added Acts 77th

(4) the legality or operation of the district or the

26

27



June 27, 2011

Mr. Timothy K. Irvine, Acting Executive Director Texas Department of Housing and Community Affairs 221 East 11<sup>th</sup> Street Austin, TX 78701

RE:

Palisades at Inwood, TDHCA # 11049 - Appeal Community Revitalization Plan

Dear Mr. Irvine:

The Near Northwest Management District is pleased to provide this letter of support for The Palisades of Inwood Appeal – TDHCA #11049. The Owner filed an appeal to TDHCA's decision to deny points under the Community Revitalization Plan with New Construction. This scoring item represents three (3) points which are being denied the applicant. The Near Northwest Management District is supportive of the proposed project as it is located within the District's targeted geographic boundaries and is consistent with the District's Community Revitalization Plan.

The Near Northwest Management District was created in 2001 by the Texas Legislature with consent of the City of Houston. Our purpose is to promote, develop, encourage, and maintain employment, commerce, transportation, housing, tourism, recreation, the arts, entertainment, economic development, safety, and the public welfare in the near northwest area of the City of Houston. The proposed Palisades of Inwood is within the geographical boundaries of the district. The District is bounded by T.C. Jester Boulevard on the east, Pinemont Drive on the south, Hollister Drive project to State Road 249 on the west, and State Road 249 on the north.

Over the past ten (10) years, the District has been actively engaged in promoting the revitalization of the Greater Inwood Community through economic and residential development. The District has undertaken several initiatives aimed at preserving, revitalizing and improving the quality of life for residents in our community, including a focus on residential development. The board has taken several votes regarding the targeting of residential developments within the service area. However, all votes taken are not formalized in a resolution except when the resolution is required by an outside entity. Our housing revitalization efforts to date have focused on the demolition of deteriorated, substandard apartment complexes and on replacing them with quality housing that will contribute to the viability and sustainability of the community. For your consideration, I have attached the minutes for several relevant meetings where votes were taken regarding our community and residential revitalization activities, including:

- Demolition/Rehabilitation of Apartments-currently involved in a multi-apartment project that
  affects over 1500 multi-family units in our area, over \$31million has been invested to date with
  another \$10 million being earmarked for the redevelopment & revitalization of said apartments;
- Weed & Seed Revitalization Strategy-a Department of Justice project in which the youth of the area of DeSoto and Holly View have been working in numerous programs to further their educational opportunities and better themselves as viable, contributing members of society;
- HGAC Livable Centers Study and Revitalization Plan- is in phase II and we have been actively seeking developers who have the same vision as we do to improve the area. The preliminary plans show a totally revitalized and reinvigorated Antoine from Tidwell to West Gulf Bank;
- City of Houston Housing Project-currently looking at ways to decrease the inventory of multifamily housing that have become slums on Tidwell and increase opportunities of home ownership in the area.

We respectfully request that the Near Northwest Management District's Community Revitalization activities be accepted as the Community Revitalization Plan in keeping with the District's stated purpose and that the three (3) points be reinstated to the Palisades of Inwood final score. Also, please note that a representative of our Board will be in attendance at the TDHCA Board Meeting on July 18, 2011 to speak in favor of the appeal. If I can be of any further assistance, please do not hesitate to contact me at 713-895-8021.

Sincerely,

Dorothy A. Miller

Board Chair



# FORM FOR QUALIFIED NEIGHBORHOOD ORGANIZATIONS TO SUBMIT TO TOHCA FOR QUANTIFIABLE COMMUNITY PARTICIPATION

# Texas Department of Housing and Community Affairs

Certify to each requirement by checking each box as required and accurately filling in all blanks. All attachments must be included in QCP submission package.

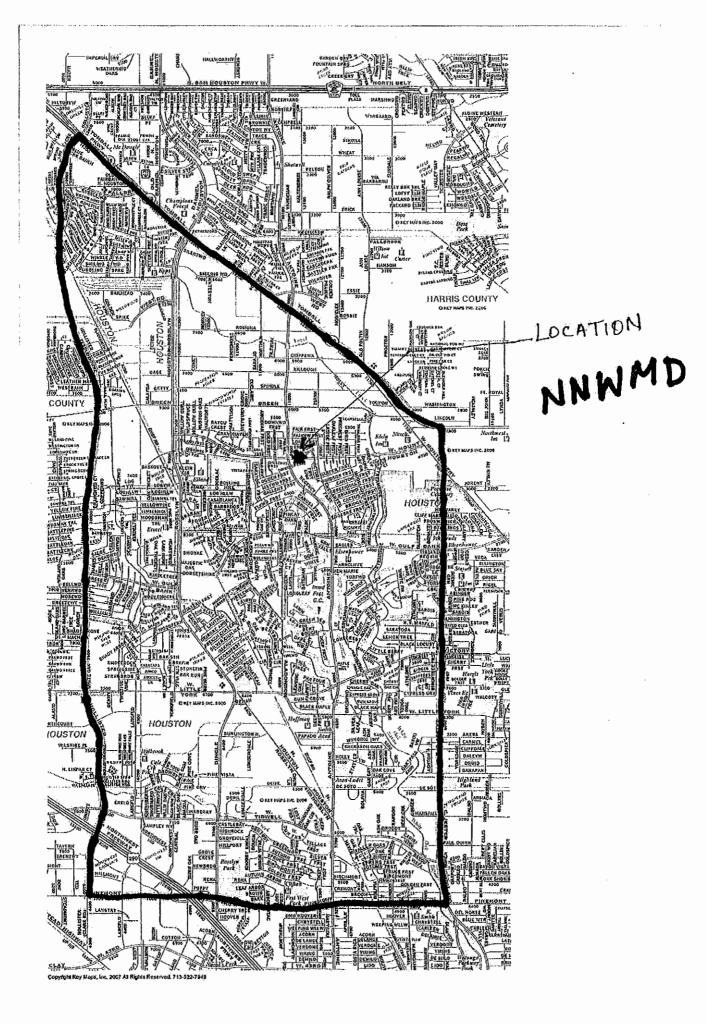
1.	$\alpha$	Development Name:	nitting this form and attacl The Palisades of Inwood	TDHCA #:	11049		
		Development Location:	5800 West Mount Houston	0 West Mount Houston Road, Houston, Texas 77088			
		Development City:	Houston, TX	Development County:	Harris		
2. [	$\boxtimes$						
		Organization Name:	Near Northwest Man				
		1st Contact Name and Tit		urperson of Board			
		1st Contact Mailing Addr			7000		
		1st Contact City:	Houston, TX		7088		
		1st Contact Day Phone:	713-237-8682	1st Contact Fax:			
		1st Contact Evening Pho	ne: 281-447-6584	1st Contact E-Mail: <u>Dor</u>	·1249@aol.com		
		2nd Contact Name: 2nd Contact Mailing Add 2nd Contact City: 2nd Contact Day Phone: 2nd Contact Evening Pho	Houston, TX 713-922-8224	2nd Contact Zip Code: 2nd Contact Fax: 2nd Contact E-Mail:	77088  Rob@burchfieldcompani es.com		
!	Boundary Description and Map: Provide a written description of the geographical boundaries of the neighborhood organization. (Example: North boundary is Main St, East boundary is a railroad track, South boundary is First St and West boundary is Jones Ave) Submit a boundary map. The boundary map should be legible, clearly marked with the geographical boundaries of the neighborhood organization, and indicate the location of the proposed development. The written description and boundary map should have the same geographical boundaries.  Written Boundary Description:  Pinemont North on T.C. Jester W to Hwy 249  249 West to Hollister Hollister South to Pinemont Pinemont East to T.C. Jester W						

5.	ent boi	s organization certifies that the boundaries of this organization include the proposed Development site in its irety. This organization acknowledges that annexations after March 1, 2011 are not considered eligible induries and a site that is only partially within the boundaries will not satisfy the requirement that the induries contain the proposed Development site.			
6.	org pro we	s organization certifies that it meets the definition of "Neighborhood Organization"; defined as an anization of persons living near one another within the organization's defined boundaries that contain the posed Development Site and that has a primary purpose of working to maintain or improve the general fare of the neighborhood. This organization further certifies that it is a (must check on of the following tes):			
		Homeowners Association			
Property Owners Association					
		Resident Council and our members occupy the existing development			
		Other (Explain Management District - (See attached description )			
7.	Certification of Record: Choose one box. Registration with the county or with the Secretary of State both require proof of registration. All 3 selections require evidence of the organization's existence (ex. bylaws, newsletter minutes, etc.) and the process to provide notice to persons living within the boundaries to join or participate in the affairs of the organization (ex: letter, posting notice, etc.).				
	This	organization certifies that it was:			
		On record, as of March 1, 2011, with the county in which the development is proposed to be located. (Attach documentation from the county of registration and required documentation)			
		On record, as of March 1, 2011, with The Secretary of State as an incorporated entity in good standing. (Attach documentation from the Secretary of State of registration and required documentation)			
		Requesting to be on record, as of March 1, 2011, with The Texas Department of Housing and Community Affairs (the "Department"). (Attach required documentation)			
	$\boxtimes$	The District is a political subdivision of the State of Texas and was created by the Texas Legislature.			
8.		ent of Support/Opposition: (Choose only one box and clearly and concisely state at least one or more s) for the organization's support/opposition; use additional sheets, as needed.)			
	Thi	s organization certifies that we:			
		Support the application for Competitive Housing Tax Credits referenced above for the following reasons:  This project fits the Antoine Redevelopment plan is in place to raise the standards for new construction and all renovations. The City of Houston has joined this effort at the request of State Representative Sylvester Turner and City Council member Brenda Stardig.			
		Oppose the application for Competitive Housing Tax Credits referenced above for the following reasons:			
. (	) Sn				
Ini	tials of S	ligner en			

# 9. Certify the following:

- This organization acknowledges that this form and attachments must be submitted no later than March 1, 2011
- This organization certifies that it was not formed by any Applicant, Developer or any employee or agent of any Applicant in the 2011 Competitive Housing Tax Credit Application Round; the organization, and any members, did not accept money or a gift to cause the neighborhood organization to take its position of support or opposition; the Applicant, Developer or any employee or agent of any Applicant has not provided any assistance, other than education and information sharing, to the neighborhood organization for any application in the Application Round (i.e. hosting a public meeting, providing the "TDHCA Information Packet for Neighborhoods" to the neighborhood organization, or referring the neighborhood organization to TDHCA staff for guidance are acceptable forms of assistance); and that the Applicant, Developer or any employee or agent of any Applicant has not provided any "production" assistance for any application in the Applicant, delivery of form or assistance drafting a form).
- This organization acknowledges that this completed form and required attachments must be submitted to Texas Department of Housing and Community Affairs, Attention: Director of Multifamily Finance, Neighborhood Input, P.O. Box 13941 (MC 332-10), Austin TX 78711-3941. For overnight or courier delivery use the following physical address: 221 East 11<sup>th</sup> Street, Austin TX 78701-2410. Do not use P.O. Box address for overnight or courier delivery. Form and Attachments may also be faxed to (512) 475-1895 or toll free at (800) 733-5120.
- This organization certifies that all certifications contained herein are true and accurate. (First and Second Contacts must sign below):

(First Contact Signature)	(Date)
Dorothy A. Miller (Printed Name)	Board Chair (Title)
(Sécond Contact Signature)	1   18   11 (Date)
Rob Burchfield (Printed Name)	Board Secretary (Title)





DECENVED

JUL 052011

EXECUTIVE DIRECTOR

June 27, 2011

Mr. Timothy K. Irvine, Acting Executive Director Texas Department of Housing and Community Affairs 221 East 11<sup>th</sup> Street Austin, TX 78701

RE:

Palisades at Inwood, TDHCA # 11049 – Appeal Community Revitalization Plan

Dear Mr. Irvine:

The Near Northwest Management District is pleased to provide this letter of support for The Palisades of Inwood Appeal – TDHCA #11049. The Owner filed an appeal to TDHCA's decision to deny points under the Community Revitalization Plan with New Construction. This scoring item represents three (3) points which are being denied the applicant. The Near Northwest Management District is supportive of the proposed project as it is located within the District's targeted geographic boundaries and is consistent with the District's Community Revitalization Plan.

The Near Northwest Management District was created in 2001 by the Texas Legislature with consent of the City of Houston. Our purpose is to promote, develop, encourage, and maintain employment, commerce, transportation, housing, tourism, recreation, the arts, entertainment, economic development, safety, and the public welfare in the near northwest area of the City of Houston. The proposed Palisades of Inwood is within the geographical boundaries of the district. The District is bounded by T.C. Jester Boulevard on the east, Pinemont Drive on the south, Hollister Drive project to State Road 249 on the west, and State Road 249 on the north.

Over the past ten (10) years, the District has been actively engaged in promoting the revitalization of the Greater Inwood Community through economic and residential development. The District has undertaken several initiatives aimed at preserving, revitalizing and improving the quality of life for residents in our community, including a focus on residential development. The board has taken several votes regarding the targeting of residential developments within the service area. However, all votes taken are not formalized in a resolution except when the resolution is required by an outside entity. Our housing revitalization efforts to date have focused on the demolition of deteriorated, substandard apartment complexes and on replacing them with quality housing that will contribute to the viability and sustainability of the community. For your consideration, I have attached the minutes for several relevant meetings where votes were taken regarding our community and residential revitalization activities, including:

- Demolition/Rehabilitation of Apartments-currently involved in a multi-apartment project that affects over 1500 multi-family units in our area, over \$31million has been invested to date with another \$10 million being earmarked for the redevelopment & revitalization of said apartments;
- Weed & Seed Revitalization Strategy-a Department of Justice project in which the youth of the area of DeSoto and Holly View have been working in numerous programs to further their educational opportunities and better themselves as viable, contributing members of society;
- HGAC Livable Centers Study and Revitalization Plan- is in phase II and we have been actively seeking developers who have the same vision as we do to improve the area. The preliminary plans show a totally revitalized and reinvigorated Antoine from Tidwell to West Gulf Bank;
- City of Houston Housing Project-currently looking at ways to decrease the inventory of multifamily housing that have become slums on Tidwell and increase opportunities of home ownership in the area.

We respectfully request that the Near Northwest Management District's Community Revitalization activities be accepted as the Community Revitalization Plan in keeping with the District's stated purpose and that the three (3) points be reinstated to the Palisades of Inwood final score. Also, please note that a representative of our Board will be in attendance at the TDHCA Board Meeting on July 18, 2011 to speak in favor of the appeal. If I can be of any further assistance, please do not hesitate to contact me at 713-895-8021.

Sincerely,

Dorothy Miller

Jorothy a. Miller

**Board Chair** 

Suptember 10th, 2010

Mr. Norden next stated that the second Business Network Breakfast (the "Breakfast") had 44 attendees, half of whom were first time attendees. He then announced that the next Breakfast is set for December 2, 2010, and that each person planning to attend is requested to bring an unwrapped toy for the Precinct 1 toy drive.

Mr. Norden then reported that Congresswoman Sheila Jackson Lee recently had toured the DeSoto area of the District and hosted a press conference with the Assistant Secretary of Housing and Urban Development ("HUD") to discuss the work being done by the District and the crucial need to demolish Candlelight Trails, Candlewood Glen, Oakbrook and the Gables to build momentum for redevelopment of the area. He explained that Congresswoman Lee and the HUD Assistant Secretary encouraged the District to review its federal funding needs and to work through Congresswoman Lee's office to obtain same.

Director Dorothy Miller then discussed the demolition of Candlelight Trails, which occurred on September 16, 2010. She reported that the Mayor, Councilmember Stardig, Alvin Byrd with Councilmember Johnson's office and State Representative Sylvester Turner were at the demolition site.

# C. Website

Mr. Norden stated that he had nothing additional to report on this agenda item.

# D. Graffiti Abatement

Mr. Norden next reported that eleven (11) graffiti occurrences were abated during August at a cost of \$1,280. He noted that this is the smallest number of abatements in recent history.

# E. Street and Identification Signs

Mr. Norden stated that he had nothing additional to report on this agenda item.

# F. Grant Proposals

Ms. Eagan then discussed the Houston-Galveston Area Council ("HGAC")/Texas Department of Transportation ("TxDOT") Livable Centers Study Grant (the "Study"). She noted that the focus of the Study is to explore the creation of a Town Center in the Antoine/DeSoto area to attract business into the area and increase the area's livability for its residents. She added that improvements to the area's accessibility through the creation of pedestrian and biking traits, bike parking at bus stops, beautification elements, revitalization of vacant shopping centers, improvements existing parks and adaptation of the vacant golf course into a park, community center and wellness facility will help improve the business area in the District. Ms. Eagan next informed the Board that the District will be required to match 20% of the grant and pay a 3% fee to TxDOT.

Mr. Norden then informed the Board that he will be meeting with TBG Partners to drive the Antoine Corridor and discuss development plans.

# G. Approval of Contracts

Director Kilpatrick then discussed a "Business Valuation" program being sponsored by the District. He explained that he and representatives of Lone Star College System will work with businesses in the District to establish their value.

#### H. Administrative Matters

There were no administrative matters presented for the Board's consideration.

# COMMUNITY AFFAIRS DIRCTOR'S REPORT

Ms. Fahey then presented the Community Affairs Director's Report for September 2010, a copy of which is attached hereto as **Exhibit "D"** and discussed the publication schedule for the prior week.

# WEED & SEED DIRECTOR'S REPORT

Ms. McGowen next presented the Weed and Seed Director's Report for September, 2010, a copy of which is attached hereto as **Exhibit "E"**. She informed the Board that the District is making preparations for National Night Out on Tuesday, October 5 in the Kroger parking lot.

Ms. McGowen then reported on the Weed & Seed Prevention, Intervention and Treatment (the "PIT") re-entry initiative. She reported that the first class consisted of six (6) individuals, and that the second class will begin in October.

Ms. McGowen next informed the Board that the grant writing workshop held on August 21 was a success.

# DIRECTOR AND CONSULTANT REPORTS

Mr. Norden then reported that Lone Star College System will hold a groundbreaking event on October 1 for its campus to be constructed in the District. He also informed the Board that the December 14 Board meeting will be held at Red Onion Taco Cantina.

Ms. Kilpatrick next informed the Board that the GIP meeting on October 26 will be held at Advent Lutheran Church, where Councilmember Castillo will be the featured speaker. She then stated that the GIP annual meeting and board of directors election will take place on November 5.

Director Dorothy Miller next discussed allocating \$50,000 to the Near Northwest Community Improvement Corporation (the "CIC"). After discussion, Director Burchfield motioned that the District allocate \$50,000 for the CIC and its related projects. Director Carpenter seconded the motion and it passed by unanimous vote.

October 2010

Director Dorothy Miller then discussed a recent email regarding the District's goals for the next one (1) to five (5) years.

Mr. Norden then discussed the job fair (the "Job Fair") that will be held on November 17 from 10:00 a.m. to 2:00 p.m. at Advent Lutheran Church. He informed the Board that employers are still needed to participate in the Job Fair.

# C. Website

Mr. Norden stated that he had nothing additional to report on this agenda item.

# D. Graffiti Abatement

Mr. Norden next reported that eighteen (18) graffiti occurrences were abated during September at a cost of \$640. He informed the Board that graffiti has decreased throughout the District.

# E. Street and Identification Signs

Mr. Norden stated that he had nothing additional to report on this agenda item.

# F. Grant Proposals

Mr. Norden then discussed the Houston-Galveston Area Council/Texas Department of Transportation Livable Centers Study Grant (the "Study"). He informed the Board that the Study will set into motion a long term redevelopment strategy for the area within and around the District.

# G. Approval of Contracts

There were no contracts presented for the Board's consideration.

#### H. Administrative Matters

There were no administrative matters presented for the Board's consideration.

# COMMUNITY AFFAIRS DIRCTOR'S REPORT

Ms. Fahey then presented the Community Affairs Director's Report for October 2010, a copy of which is attached hereto as **Exhibit "D"**. She informed the Board that information was distributed at the National Night Out event about the Indie Film Campaign, which encourages people to email Cinemark regarding the establishment of a CineArts program at the Tinseltown movie complex on Highway 290.

# WEED & SEED DIRECTOR'S REPORT

Ms. McGowen next presented the Weed and Seed Director's Report for October, 2010, a copy of which is attached hereto as **Exhibit "E"**. She informed the Board that the YMCA after school program has returned to the Rancho Verde Apartments and that a

November 2010

Sergeant Frizzell next presented the monthly crime statistics and reported that a vehicle involved in a recent car jacking had been found abandoned at the Rancho Verde Apartments. He stated that the suspect of this felony robbery has not been apprehended. Sergeant Frizzell then reported that an Anti-Crime Initiative is planned for December and that five (5) other initiatives will take place between now and October 2011.

Discussion then ensued concerning alcohol violations by convenient stores. Mr. Norden informed the Board that Ken Barker, a resident of the District, and Mr. Sanchez will research the status of the District's problematic convenient stores and report back at the security meeting in December.

#### B. Awareness

Mr. Norden next discussed the next Business Network Breakfast (the "Breakfast") scheduled for December 2, 2010, and reminded the Board that all attendees are to bring an unwrapped toy for the Precinct 1 toy drive for distribution within the District. He then stated that Mark Wortham of CoStar Communications will present various uses of the Costar Group Software and that the President of Lone Star College will give an update on the new facilities at the Breakfast.

# C. Website

Mr. Norden stated that he had nothing additional to report on this agenda item.

# D. Graffiti Abatement

Mr. Norden next reported that twenty-one (21) graffiti occurrences were abated during October at a cost of \$1,280. He informed the Board that graffiti has decreased throughout the District.

# E. Street and Identification Signs

Mr. Norden stated that he had nothing additional to report on this agenda item.

# F. Grant Proposals

Mr. Norden then discussed the grant from the Houston-Galveston Area Council/Texas Department of Transportation Livable Centers Study (the "Study"). He informed the Board that the request for proposals to prepare the Study was advertised and that approximately thirty architectural firms attended the recent prebid conference as well as he and Director Miller. He further informed the Board that the proposals must be submitted by December 1.

# G. Approval of Contracts

There were no contracts presented for the Board's consideration.

Dicember 2010

# F. Grant Proposals

Mr. Norden then discussed the grant from the Houston-Galveston Area Council ("HGAC")/Texas Department of Transportation Livable Centers Study (the "Study"). He informed the Board that he and Director Dorothy Miller had scored the Study proposals received, will submit the scores to HGAC tomorrow and that HGAC then will interview the top three (3) architectural firms.

# G. Approval of Contracts

There were no contracts presented for the Board's consideration.

# H. Administrative Matters

There were no administrative matters presented for the Board's consideration.

# COMMUNITY AFFAIRS DIRCTOR'S REPORT

Ms. Fahey next presented the Community Affairs Director's Report for December 2010, a copy of which is attached hereto as <a href="Exhibit" D"">Exhibit "D"</a>. She reported that the District's first entertainment e-newsletter was distributed on December 10 and that future editions will be released monthly or as needed. Ms. Fahey then informed the Board that she, Ms. Egan and Director Sheesley are collaborating to establish a community garden ("Urban Garden") in the Arbor Oaks neighborhood (the "Urban Garden Project") and have met with Dr. Joe Novak from Texas A&M University to discuss the benefits of an Urban Garden in the District. She also noted that Harris County Flood Control will be contacted regarding the adoption of lots in the Arbor Oaks neighborhood for the Urban Garden Project.

# WEED AND SEED DIRECTOR'S REPORT

Ms. McGowen next presented the Weed and Seed Director's Report for November 2010, a copy of which is attached hereto as <u>Exhibit "E"</u>. She reported that the recent job fair at Advent Lutheran Church on November 17 was a success and that over 200 job seekers attended.

# BUSINESS DEVELOPMENT DIRECTOR'S REPORT

Ms. Egan next presented the Business Development Director's Report for December, 2010, a copy of which is attached hereto as **Exhibit "F"**. She informed the Board that invitations will be mailed to manufacturers in the area for the coffee event on January 18, 2011, hosted by Exterran.

Director Sheesley then discussed the Urban Garden Project. She explained that the Urban Garden will be grown by apartment residents in the area and the produce will be sold at a farmer's market. Director Sheesley then reported that she toured vacant lots in the Arbor Oaks neighborhood for potential sites and that 200 lots are available.

1106 Junary 2011

Lieutenant Torres next presented the monthly crime statistics and discussed crime at Antoine and West Little York. Mr. Tom Miller informed the Security Committee that crime on his property has dropped by almost 80% from 2008 to 2010.

Mr. Sanchez reported to the Security Committee that he will continue to stay in touch with officers from the Texas Alcohol and Beverage Commission ("<u>TABC</u>") regarding the investigation of convenience stores in the area and hopes that the TABC will be available to give a report at next month's Security Committee meeting.

# B. Awareness

Mr. Norden next discussed the next Business Network Breakfast scheduled for March 3, 2011, and informed the Board that Constable Jack F. Abercia of Precinct 1 will be the guest speaker.

# C. Website

Mr. Norden stated that he had nothing additional to report on this agenda item.

# D. Graffiti Abatement

Mr. Norden next reported that twenty-one (21) graffiti occurrences were abated during December at a cost of \$1,280.

# E. Street and Identification Signs

Mr. Norden stated that he had nothing additional to report on this agenda item.

# F. Grant Proposals

Mr. Norden next discussed the grant from the Houston-Galveston Area Council ("HGAC")/Texas Department of Transportation Livable Centers Study (the "Study"). He informed the Board that the interviewing of the top three (3) architectural firms is complete and that Looney Ricks Kiss ("LRK") was selected to lead the Study. Mr. Norden then stated that selection of LRK will be approved by the HGAC Board on January 29 and by the Houston City Council in February, with the Study to begin by February 15.

Mr. Norden next informed the Board that the Weed & Seed Program will end in September, 2011, due to the end of federal funding.

# G. Approval of Contracts

The Board then discussed participation in the Buy Board purchasing cooperative. Ms. Sechrist explained that The Local Government Purchasing Cooperative (the "Cooperative") was created to increase the purchasing power of government entities and to simplify their purchasing by using a customized electronic

# MINUTES OF BOARD OF DIRECTORS MEETING NEAR NORTHWEST MANAGEMENT DISTRICT

# February 15, 2011

# DRAFT

The Board of Directors (the "Board") of the Near Northwest Management District (the "District") met in regular session, open to the public, on February 15, 2011, at 5300 Hollister, Suite 100, Houston, Texas 77040. The meeting was called to order, and the roll was called of the duly constituted officers and members of the Board of Directors, to-wit:

Position 1	Kenneth Miller	Position 6	James Kilpatrick
Position 2	Dorothy Miller	Position 7	Robert Pierre
Position 3	Rafael Galindo	Position 8	Larry Rideaux, Jr.
Position 4	Heidi Sheesley	Position 9	Robert Burchfield
Position 5	Mike Carpenter	Position 10	Vacant

and all of said persons were present except Director Pierre, thus constituting a quorum.

Also present during all or a portion of the meeting were Wayne Norden, President and Chief Executive Officer of the District; Evelyn Craft, bookkeeper for the District; Eileen Egan, Business Development Director for the District; Melanie Fahey, Community Affairs Director for the District; Ruby Glass, Project Assistant for the District; Terrie Sechrist, attorney, of Sechrlst Duckers LLP; Marvin Warren, assessment advisor, of Interstate Tax Management Services, Ltd.; Sergeant W.J. Frizzell of the Harris County Constable's Office Precinct 1 ("Precinct 1"); Julie Grothues, a resident of the District; Joanne Ferguson, a member of the Board of Directors of the Near Northwest Community Improvement Corporation (the "CIC"); Carole Kilpatrick of Greater Inwood Partnership ("GIP"); Steve Spillette of CDS Spillette; Bill Odle of TBG Landscape Architects; and Rick Gunther of Looney Ricks Kiss, Inc. Architects/Planners ("LRK").

Evidence was presented that public notice of the meeting was given in compliance with the law, and the meeting was called to order.

# INTRODUCTIONS

Director Dorothy Miller introduced the guests in attendance.

# PUBLIC COMMENTS

In connection with the Houston-Galveston Area Council ("HGAC")/Texas Department of Transportation Livable Centers Study (the "Study"), Mr. Gunther next distributed LRK's qualification submittal to the HGAC and a timeline for the Study. He informed the Board that the kick-off dinner with the Advisory Committee will be held at Seafood y Mas at 6:30 p.m. on February 22, 2011, with approximately 25 to 30 attendees, including the following: (i) State Representative Sylvester Turner, (ii) the Board, (iii) representatives of GIP, (iv) the CIC, (v) businesses on Antoine, (vi) apartment managers,



(vii) the City of Houston (the "City"), (viii) Metro, (xi) the City Parks Board, (x) HGAC, and (xi) Texas Department of Transportation.

# **MINUTES**

The Board then considered approving the minutes of its meeting held on January 18, 2011. After discussion, a motion was made by Director Ken Miller to approve the minutes of the January 18, 2011, Board meeting, as amended. The motion was seconded by Director Kilpatrick and carried unanimously.

# ASSESSMENT REPORT

Mr. Warren then presented the Assessment Levy & Collections Report as of February 11, 2011 (the "Assessment Report"), a copy of which is attached hereto as Exhibit "A". He reported that 48.97 % of the District's 2010 assessment levy has been collected since January 31, 2011, and 72% of the District's 2010 assessment levy has been collected since February 15, 2011. After discussion, Director Kilpatrick made a motion to approve the Assessment Report. Director Burchfield seconded the motion and it carried unanimously.

# 2010 AUDIT REPORT

The Board concurred to address this agenda item at the March Board meeting.

# **BOARD OF DIRECTORS**

Ms. Sechrist next informed the Board that Section 49.052(h) of the Texas Water Code provides that a director is considered to have resigned if he/she misses three (3) consecutive Board meetings, but that a majority of the remaining Board members may waive the resignation if fairness requires that the absences be excused on the basis of illness or other good cause. She then informed the Board that the January 18, 2011, Board meeting was the second time that Director Pierre had missed three consecutive meetings. After discussion, the Board concurred not to reappoint Director Pierre.

# **BOOKKEEPER'S REPORT**

Ms. Craft then presented a Summary of Cash Transactions, a Summary of Investments and a Statement of Revenues and Expenditures - General Fund as of January 31, 2011 (collectively, the "Bookkeeper's Report"), a copy of which is attached hereto as Exhibit "B". After discussion, Director Ken Miller made a motion to accept the Bookkeeper's Report and authorize payment of all disbursements listed therein or otherwise presented at the meeting. The motion was seconded by Director Kilpatrick, which carried unanimously.

# PRESIDENT'S REPORT

Mr. Norden next presented the President's Report for February, a copy of which is attached hereto as **Exhibit "C"**.

# A. Security Report

Mr. Norden reported that a Security Committee meeting was held on February 8, at which Agent Wendy Shields of the Texas Alcoholic Beverage Commission ("TABC") discussed how to review liquor licenses and how to report them for violations.

Sergeant Frizzell next presented the monthly crime statistics and reported that a Precinct 1 officer visited the offices of some of the attendees of the manufacturers coffee event held at Externa on January 18 (the "Coffee").

#### B. Awareness

Mr. Norden then discussed the next Business Network Breakfast scheduled for March 3, 2011, at Red Onion Mexican Grill and informed the Board that Constable Jack F. Abereia of Precinct 1 will be the guest speaker.

# C. Website

Mr. Norden stated that he had nothing additional to report on this agenda item.

#### D. Graffiti Abatement

Mr. Norden next reported that twenty (20) graffiti occurrences were abated during January at a cost of \$1,280 and that the Greater East End Management District has signed a contract with the City to provide City-wide graffitl abatement service.

# E. Street and Identification Signs

Mr. Norden stated that he had nothing additional to report on this agenda item.

# F. Grant Proposals

Mr. Norden then discussed the HGAC grant for the Study. He informed the Board that the selection of LRK to lead the Study was approved by the HGAC Board on January 29 and is scheduled to be approved by Houston City Council this month. Mr. Norden then reported that an Advisory Committee for the Study has been selected and its first meeting will be on February 22. He also reported that Stakeholder Committees are being formed and that a stakeholders meeting will be held on February 24 from 4 p.m. to 6 p.m. at Advent Lutheran Church (the "Stakeholders Meeting").

Mr. Norden next informed the Board that the Weed & Seed Program will focus on recognizable programs such as the Boy Scouts of America, the YMCA, the Houston Astros Major League Baseball Urban Youth Academy ("MLB Urban Youth Academy") and the Urban League (collectively, the "Weed & Seed Program Revisions"). After discussion, a motion was made by Director Burchfield to approve the Weed & Seed Program Revisions. Director Ken Miller seconded the motion, which carried unanimously.

WEED AND SEED REPORT

Ms. Craft then presented the Weed and Seed Report for February 2011, a copy of which is attached hereto as part of <u>Exhibit "C"</u>. She reported that the Weed & Seed reports required to date have been filed with the Department of Justice.

Ms. Glass next discussed a Weed & Seed initiative with Eisenhower High School to get young men and women interested in working with the children in the District.

# PRESIDENT'S REPORT

Mr. Norden next presented the President's Report for March, a copy of which is attached hereto as part of Exhibit "C".

# A. Security Report

Mr. Norden reported that a Security Committee meeting was held on March 8, with 28 business leaders and community members in attendance.

#### B. Awareness

Mr. Norden then discussed the Business Network Breakfast held on March 3, 2011 (the "Breakfast"). He informed the Board that the Breakfast was a success, with over fifty (50) guests in attendance. Mr. Norden also reported that Constable Abercia announced at the Breakfast that the District will be the home of a K9 unit and Alvin Byrd from Councilmember Jarvis Johnson's office announced a redistricting meeting at Acres Homes Multi-Service Center on Tuesday, March 29. He Informed the Board that the next Breakfast will be held on June 2, at which Rick Guenther of Looney Ricks Kiss, Inc. Architects/Planners ("LRK") will give an update on the Study.

# C. Website

Mr. Norden stated that he had nothing additional to report on this agenda item.

#### D. Graffiti Abatement

Mr. Norden next reported that twenty-nine (29) graffiti occurrences were abated during February at a cost of \$1,280.

# E. Street and Identification Signs

Mr. Norden stated that he had nothing additional to report on this agenda item.

# F. Grant Proposals

Mr. Boecher next discussed the Study. He reported that thirty (30) guests were in attendance at the February 24 stakeholders meeting, at which LRK presented its plans for the Study (the "Study Plans"). Mr. Boecher then informed the Board that

additional stakeholder meetings will take place on April 26 and April 28 at Advent Lutheran Church and will focus on obtaining public feedback and review of the status of the Study Plans.

Mr. Norden then reported that the Study's Advisory Committee met with LRK on February 22.

Mr. Norden next reported that the City will be focusing on the Antoine Corridor in its presentation at the Urban Land Institute's November National Convention in Los Angeles, California.

# G. Approval of Contracts

Mr. Norden stated that he had nothing additional to report on this agenda item.

#### H. Administrative Matters

There were no administrative matters presented for the Board's consideration.

# COMMUNITY AFFAIRS DIRCTOR'S REPORT

Ms. Fahey then presented the Community Affairs Director's Report for March 2011, a copy of which is attached hereto as <u>Exhibit "D"</u>. She informed the Board that there has been increased attendance at the apartment manager and security meetings. She also reported that the website for the CIC has been finalized.

Ms. Fahey next informed the Board that Director Ken Miller and Mr. Norden recently testified in Austin, Texas regarding clarification of the language relating to apartments and condominiums in proposed eminent domain bills.

Ms. Egan then discussed upcoming public hearings on March 17 and March 24 to discuss the use of federal funds to demolish blighted buildings.

# BUSINESS DEVELOPMENT DIRECTOR'S REPORT

Ms. Egan next presented the Business Development Director's Report for February, 2011, a copy of which is attached hereto as **Exhibit "E"**. She then discussed a meeting between Directors Sheesley and Rideaux and Dr. Joe Novak with Texas A&M University regarding the proposed community garden in the Arbor Oaks neighborhood.

Ms. Glass then discussed the District's small and entrepreneurial business plan program.

# DIRECTOR AND CONSULTANT REPORTS

Ms. Sechrist advised the Board that each year it is statutorily required to review the prevailing wage rates applicable to construction projects in the District. The Board then considered authorizing the District's attorney to prepare a survey of prevailing wage rates for construction projects in the District ("Wage Rate Survey"). After discussion, Director

HPA1 2011

#### B. Awareness

Mr. Norden then discussed the City of Houston's (the "City") purchase of the former Inwood Forest Golf Club property (the "Property") and informed the Board that he is in possession of the keys to the Property. Director Dorothy Miller next reported that the initial priorities will be preparing the pool area and offices for the constables for use as soon as possible.

#### C. Website

Mr. Norden stated that he had nothing additional to report on this agenda item.

# D. Graffiti Abatement

Mr. Norden next reported that thirty (30) graffiti occurrences were abated during March at a cost of \$960.

# E. Street and Identification Signs

Mr. Norden stated that he had nothing additional to report on this agenda item.

# F. Grant Proposals

Mr. Norden next discussed the Houston-Galveston Area Council ("HGAC")/Texas Department of Transportation Livable Centers Study (the "Study"). He discussed the stakeholder meetings scheduled for April 26 and April 28 at Advent Lutheran Church that will focus on obtaining public feedback of the plans for the Study. Mr. Norden stated that the Mayor, City Council and potential investors/developers have been invited to the stakeholder meetings.

Mr. Norden next reported that the City and the Urban Land Institute ("<u>ULI</u>") met with the District regarding a study of the Antoine Corridor (the "<u>ULI Study</u>") and discussed ways to intertwine the ULI Study with the Study. He then informed the Board that the ULI Study will be presented at the Urban Land Institute's October National Convention in Los Angeles, California.

# G. Approval of Contracts

Mr. Norden stated that he had nothing additional to report on this agenda item.

# H. Administrative Matters

There were no administrative matters presented for the Board's consideration.

# I. Staff Reports

Ms. Glass then presented the Small and Entrepreneurial Business Liaison Report for March 2011, a copy of which is attached hereto as part of **Exhibit "D"**. She



# TEXAS DEPARTMENT OF HOUSING AND COMMUNITY AFFAIRS

เขาขน.(dhca.state.fx.us

Rick Perry GOVERNOR BOARD MEMBERS
C. Kent Conine, Chair
Tom H. Gann, Vie Chair
Leslie Bingham-Bscareño
Lowell A. Keig
Juan S. Muñoz, Ph.D
J. Paul Oxer

June 21, 2011

Writer's direct # (512) 475-1676
Email: <a href="mailto:raquel.morales@tdhcq.state.tx.us">raquel.morales@tdhcq.state.tx.us</a>

Ms. Marvalette Hunter Palisades of Inwood, LP 2040 Post Oak Blvd., Ste. 1600 Houston, TX 77056

RE: Appeal of Scoring Notice for #11049, Palisades of Inwood

Dear Ms. Hunter:

I have carefully reviewed the appeal received on June 2, 2011, by the Texas Department of Housing and Community Affairs (the "Department"), regarding your request to reinstate 3 points for New Construction with Community Revitalization pursuant to §49.9(a)(13) of the 2011 Qualified Allocation Plan and Rules (QAP).

Your appeal states that a deficiency response submitted on May 19<sup>th</sup> relative to the Near Northwest Management District Livable Centers Study and the Harris County Consolidated Plan was provided to the Department. At that time you requested that the Consolidated Plan be accepted as the Community Revitalization Plan for the target area. The Department issued a deficiency dated May 9, 2011 requesting that you provide evidence that the Community Revitalization Plan submitted with your application was adopted by the City of Houston via ordinance, resolution or vote. The deficiency did not request that you provide a substitute Community Revitalization Plan for purposes of securing the points requested. Since the requested clarification was not provided and, instead, a new Community Revitalization Plan was submitted without a request from the Department, the new information was not taken into consideration. Further, if the Harris County Consolidated Plan was determined to qualify as a Community Revitalization Plan for purposes of the points requested, no evidence has been submitted to show that the proposed development is located within one of the Harris County target areas as described in the plan. While a letter and certificate of consistency from Harris County was provided, the letter certifies only that the development is located within the Harris County Community Services Department service area, not within one of the targeted areas of the Consolidated Plan.

Based on the information presented your appeal is denied.

Pursuant to your request your appeal will be placed on the agenda for the July 18<sup>th</sup> Board meeting. If you wish to submit additional documentation for the Board appeal, please submit that

Appeal of Scoring Notice for #11049, Palisades at Inwood June 21, 2011
Page 2

information to the Department no later than 5:00 p.m. on June 28, 2011. If you have any questions, please do not hesitate to contact Raquel Morales at 512-475-1676 or <a href="mailto:raquel.morales@tdhca.state.tx.us">raquel.morales@tdhca.state.tx.us</a>.

Timothy K. Irvine Acting Director

rbm

# **HUNTJON, LLC**

3040 Post Oak Blvd., Suite 1600 Houston, Texas 77056 713-968-1602 / 713-968-1601 Fax

June 2, 2011

Mr. Michael Gerber, Executive Director Texas Department of Housing and Community Affairs 221 East 11<sup>th</sup> Street Austin, Texas 78701

RE: #11049 Palisades of Inwood Appeal

Dear Mr. Gerber

On behalf of Huntjon, LLC, this letter is to request an appeal of TDHCA's decision to deny points requested by the applicant under 49.9(a)(13) – New Construction w/Community Revitalization (3 pts).

On May 19, 2011, in response to a deficiency notice, the applicant submitted documentation relative to the Near Northwest Management District's (NNWMD) Livable Centers Study and the Harris County Consolidated Plan. The Applicant requested that the Consolidated Plan be accepted as the community revitalization plan for the target area. No response was received regarding this request, as staff's letter denying the points requested only addresses the NNWMD Livable Centers Study and not the Harris County Consolidated Plan.

Based on the definition of the Community Revitalization Plan, the Harris County Consolidated Plan meets the requirements of Vol 4 Tab 13. The goal of the Harris County Consolidated Plan is to promote safe and affordable housing in targeted low and moderate income communities throughout Harris County. Increasing the supply of affordable rental housing was identified in the Consolidated Plan as a critical need and is a high priority for Harris County. Also, please note that the subject site is located in a Harris County CSD service area where more than 51% of the population earns less than 80% of the median area income. The applicant also provided a copy of the Harris County Consolidated Plan letter of consistency which established the need for affordable housing in the target area. (See attached).

Mr. Gerber TDHCA #11049 – The Palisades of Inwood Appeal Page 2

Huntjon, LLC respectfully requests that TDHCA consider the Harris County Consolidated Plan as the revitalization plan for the targeted area, as it has been adopted by the governing municipality and serves as the basis for revitalization efforts approved and enacted upon by the NNWMD Board of Directors.

Sincerely,

Marvalette Hunter Managing Partner

**Enclosure** 



# HARRIS COUNTY, TEXAS

COMMUNITY SERVICES DEPARTMENT

David B. Turkel Director 8410 Lantern Point Drive Houston, Texas 77054 Tel (713) 578-2000 Fax (713) 578-2090

January 7, 2011

Ms. Marvalette Hunter 3040 Post Oak Blvd., Suite 1600 Houston, Texas 77056

SUBJECT:

The Palisades of Inwood Proposed Development Low Income Housing Tax Credit (LIHTC) Program Exhibit 202(A), Consolidated Plan, Exhibit 103(B

#### Dear Ms. Hunter:

For the purposes of applying for tax credits, the Harris County Community Services Department (CSD) confirms receipt of your request for a waiver to the Harris County Housing Concentration Policy. Based on the information provided by your organization, the proposed Palisades of Inwood development has been granted a waiver to the Harris County Housing Concentration Policy by demonstrating that there is an immediate need for affordable housing in the subject area. With the granting of the waiver, a Certification of Consistency has been issued for the Palisades of Inwood development to be used in conjunction with your organization's application for Low Income Housing Tax Credits (LIHTC) with the Texas Department of Housing and Community Affairs (TDHCA).

Note, this Certification does not denote support by the county for the individual project or developer, but confirms that the general scope of the project meets the county's 2008-2012 Consolidated Plan goal of promoting safe and affordable housing. Increasing the supply of affordable rental housing was identified as a critical need, and is a high priority for Harris County in its Consolidated Plan. Harris County encourages your organization to consider, as potential tenants, those households on the Harris County Housing Authority's waiting list for assisted or affordable housing.

Your project, The Palisades of Inwood, located at 5800 West Mount Houston Road in Houston, Texas 77088, is located in the CSD service area. If awarded tax credits, the apartments proposed by your organization will contribute to the number of affordable housing units in Harris County.

If you need additional information, please contact Jared Briggs at (713) 578-2238.

Wil -

Sincerely,

David B. Turkel

Director

DT/DL/CL/jb

# CERTIFICATION OF CONSISTENCY WITH THE CONSOLIDATED PLAN

Harris County, Texas certifies that the proposed 120 senior unit apartment complex to be located at 5800 West Mount Houston Road, Houston, Texas 77056, named The Palisades of Inwood, is consistent with the 2008-2012 Consolidated Plan for Harris County which establishes the need for affordable, rental housing in the county. This certification does not denote support for the individual project or developer.

1/7/4

Date

David B. Turkel

Director

Harris County Community Services Department

# 11056- St. Paul Apartments (withdrawn)

# 11057- The Mercer

# MULTIFAMILY FINANCE DIVISION BOARD ACTION REQUEST July 18, 2011

# **Requested Action**

Deny the Applicant's appeal to reinstate a total of seventeen points to the final score for Application #11057, The Mercer.

**WHEREAS**, an application for tax credits was submitted for The Mercer on March 1, 2011; and

WHEREAS, the Applicant was not awarded three points for proposing a New Construction development located in an area that is part of a Community Revitalization Plan because the Applicant did not provide sufficient evidence to meet the definition of Community Revitalization Plan as defined in §49.2(8) or the requirements for scoring the points requested under §49.9(a)(13) of the 2011 Qualified Allocation Plan (QAP); and

**WHEREAS**, the Applicant was not awarded fourteen points for Community Support from a State Representative or Senator pursuant to §49.9(a)(16) because the support letter originally submitted by the State Representative was subsequently withdrawn prior to the June 1<sup>st</sup> deadline; therefore

**BE IT RESOLVED**, that the appeal for reinstatement of seventeen points for application #11057, The Mercer, is hereby denied.

# **Background**

The Mercer is a proposed 156 unit new construction multifamily development targeted towards the general population in Bryan, Texas.

The Applicant was not awarded three points related to New Construction with Community Revitalization because the documentation provided did not meet the requirements of the QAP. In keeping with the definition, a Community Revitalization Plan must meet the following criteria to qualify for the points requested under §49.9(a)(13) of the 2011 QAP: (1) the document, under any name, was approved and adopted by the local Governing Body by ordinance, resolution or vote; and (2) the document targets specific geographic areas for revitalization and development of residential developments. The evidence provided for The Mercer included a development agreement between the City of Bryan and a private developer approving the development of approximately 18.5 acres of land to be known as the Booneville Town Center with a mix of retail and commercial uses. While there is no question that the "Agreement" was approved by the local governing body, the document does not target specific geographic areas for revitalization and development of residential development. Rather, it targets a specific geographic area for economic development, which is a different focus and not one that qualifies to meet the

requirement and intent of Community Revitalization. The Applicant's appeal also references the City of Bryan's Consolidated Plan and contends that this document would meet the requirements of the QAP. However, this plan was not originally presented in the application and, therefore, cannot be provided as a substitute in order to qualify for the points. Nevertheless, staff has reviewed the City of Bryan's Consolidated Plan to determine if it meets the Department's QAP. Typically, a Consolidated Plan targets specific geographic areas within a city where federal funds such as CDBG, HOME and ESG will be directed for purposes of addressing the city's housing and community development needs. In this case, the City of Bryan Consolidated Plan does identify these areas known as "CDBG Target Areas" and the Department's review of this information reveals that The Mercer is not located within one of the CDBG Target Areas of the Consolidated Plan.

Finally, the Applicant was not awarded fourteen points related to Community Support from a State Representative. State Representative Fred Brown provided a letter of support for The Mercer prior to the April 1<sup>st</sup> deadline. Subsequent to that submission, Representative Brown's office contacted the Department and requested that the support letter be withdrawn in order to keep his position neutral on this particular application. The Applicant appeals that Representative Brown is to formally clarify his position of support for this specific development and that the Board should reconsider these points as a result of the Representative's clarification. State Representative Fred Brown did attend the TDHCA's Board June 30<sup>th</sup> meeting and provided public comment with respect to the letters of support submitted by his office. According to Representative Brown's testimony, he specified his support for two HTC applications submitted during the 2011 application round, and the subject application was not one of the two mentioned.

Staff recommends denial of the appeal.



# TEXAS DEPARTMENT OF HOUSING AND COMMUNITY AFFAIRS

างเงาง.tdbca.state.tx.us

Rick Perry GOVERNOR BOARD MEMBERS
C. Kent Conine, Chair
Tom H. Gann, Vice Chair
Leslie Bingham-Escareño
Lowell A. Keig
Juan S. Muñoz, Ph.D
J. Paul Oxer

June 22, 2011

(512) 475-1676

Email: raquel.morales@tdhca.state.tx.us

Mr. Mark D. Musemeche MGroup Holdings, Inc. 1013 Van Buren Houston, TX 77019

RE: Appeal of Scoring Notice for #11057, The Mercer

Dear Mr. Musemeche:

I have carefully reviewed the appeal received on June 8, 2011, by the Texas Department of Housing and Community Affairs (the "Department"), regarding your request to reinstate 3 points to the final scoring for the application referenced above for New Construction with Community Revitalization pursuant to §49.9(a)(13) and 14 points for Community Support from State Representative/Senator pursuant to §49.9(a)(16) of the 2011 Qualified Allocation Plan (QAP).

Four points were requested for proposing a New Construction development to be located within an area that is part of a Community Revitalization Plan. The points were not awarded because the documentation provided does not meet the criteria to qualify as a Community Revitalization Plan as defined in the QAP. In keeping with the definition, a Community Revitalization Plan must meet the following criteria to qualify for the points requested under this item: (1) the document, under any name. was approved and adopted by the local Governing Body by ordinance, resolution or vote; and (2) the document targets specific geographic areas for revitalization and development of residential developments. The document you provided was a development agreement between the City of Bryan and a private developer approving the development of approximately 18.5 acres of land to be known as the Booneville Town Center with a mix of retail and commercial uses. You appeal that this agreement is a micro-Community Revitalization Plan that accomplishes the goals of the city-wide Community Revitalization Plan, namely the Consolidated Plan for the City of Bryan. However, staff has reviewed the City of Bryan's Consolidated Plan and there is no reference in this document to any micro-Community Revitalization Plan. Likewise, the "Agreement" provided makes no reference to being a micro-Community Revitalization Plan or part of or an extension of the City's Consolidated Plan. While there is no question that the "Agreement" was approved by the City Council, the "Agreement" itself does not target specific geographic areas for revitalization and development of residential development. Rather, it targets a specific geographic area for economic development, which is a different focus and not one that qualifies to meet the requirement and intent of Community Revitalization. Finally, your appeal makes reference to the City of Bryan's Consolidated Plan which was not originally submitted to

qualify for this point request. In any event, the Consolidated Plan is the city's coordinated approach to addressing the housing and community development needs of Bryan. Typically, the targeted areas identified within a Consolidated Plan such as the one provided in your appeal are areas targeted for the use of the federal funds such as CDBG and HOME, known as "CDBG Target Areas". While your appeal specifically cites page 77 of the Consolidated Plan and its particular relevance to the subject application, there was no confirmation provided to show that the proposed development is located within one of the "Target Areas" identified on page 154 of the Consolidated Plan. Staff's review reveals that the census tract in which the proposed development is to be located is not identified as one of the city's Target Areas.

With respect to the 14 points for Community Support from State Representative or Senator, you appeal that due to the extenuating circumstances under which State Representative Fred Brown withdrew his support letter for this application, you request reconsideration of the points. However, those extenuating circumstances were not discussed in your appeal. Nevertheless, Representative Brown provided a support letter for this and other applications in the 2011 competitive cycle prior to the April 1st deadline. Subsequent to submission of his support and prior to the June 1st deadline, Representative Brown requested that the Department withdraw his support in order to keep his position as neutral on this particular application.

Based on the information presented, your appeal is denied.

Pursuant to your request your appeal will be placed on the agenda for the July 18<sup>th</sup> Board meeting. If you wish to submit additional documentation for the Board appeal, please submit that information to the Department no later than 5:00 p.m. on June 29, 2011. If you have any questions, please do not hesitate to contact Raquel Morales at 512-475-1676 or <a href="mailto:raquel.morales@tdhca.state.tx.us">raquel.morales@tdhca.state.tx.us</a>.

Timothy K. Irvine Acting Director

rbm

cc: Debra Guerrero



June 7, 2011

Mr. Michael Gerber Texas Department of Housing and Community Affairs 221 E. 11th Street Austin, Texas 78701-2410

Re: Scoring Appeal for The Mercer #11057

Dear Mr. Gerber,

On behalf of Mercer Place Partners, Ltd., I am writing to you to appeal the 3-point scoring deduction under the New Construction with Community Revitalization category as well as the 14 points for the letter of support by the State Representative. With regard to the Community Revitalization Plan, the explanation given in the scoring sheet is as follows:

"The 'Agreement' between the City of Bryan and private developer does not qualify as a Revitalization Plan as defined in 49.2(8) of the 2011 QAP. Specifically, the plan does not appear to be a published document that was approved and adopted by the local Governing body by either ordinance, resolution or vote. More importantly, the agreement does not target specific geographic area for revitalization and development of residential developments. It appears to target geographic areas for economic development, which is not eligible under this scoring item."

There are several points of clarification that we ask you to consider in making your decision with regard to our appeal. First, the definition of the Community Revitalization Plan states that such plan can be a "published document under any name, approved and adopted by the local Governing Body... by ordinance, resolution or vote". The comment in the scoring sheet seems to take issue with the submitted document being titled "Agreement" and it assumes that it was not published or approved or adopted by the local Governing Body. However, as noted in the definition of Community Revitalization Plan, the name of the document is irrelevant as the plan by definition can be titled under any name. Additionally, this document was published as part of its approval process and was specifically voted on and adopted by the local Governing Body on November 13, 2007. A copy of the council meeting minutes has been enclosed to evidence the affirmative vote by council (#13 - Regular Agenda, e).

Second, the scoring sheet notes issues with linking the document to a geographic area and the development of residential development but both are inferred in the document. The document contains a site plan that describes the targeted area that includes more than just The Mercer development site. The document states that that plan is for "hotel and other uses, generally consistent with the preliminary site plan". Other such uses include commercial development, which can include residential development with a conditional use permit.

Thirdly, the plan presented in the application is the geographically targeted micro-Community Revitalization Plan that accomplishes the goals of the city-wide Community Revitalization Plan, namely the Consolidated Plan for the City of Bryan which was approved by the City of Bryan on July 13, 2010. This Community Revitalization Plan covers a variety of topics including housing (throughout), economic development (pg 106) and facilities and services (pgs 102-6). Of particular relevance to The Mercer is page 77 of this plan which calls for technical support to non-profit and for-profit developers to obtain Low Income Housing Tax Credits to produce affordable housing within the City of Bryan. The targeted area is within the City of Bryan in areas that will enhance de-concentration of poverty and preference to areas considered to be in close proximity to public transit. The Plan provides a map of the public transit to highlight preference areas. The Mercer accomplishes the goals stated here by being located in a census tract that has a median family income that is higher than the median family income for the county thus de-concentrating poverty and by being located adjacent to one of the public transportation routes noted in the Consolidated Plan. Please see the attached map.

The Mercer also furthers the objectives stated on page 106 of the plan which covers commercial and industrial infrastructure. The Community Revitalization Plan lists improvements to primary entrances and corridors as a high priority. As noted in the micro-Community Revitalization Plan, the City of Bryan approved the plan in part because it would "provide for better transportation connectivity and provide for a loop of the public water system" thus creating "a safer intersection...enhanced fire fighting pressure and an opportunity to loop the public water line".

With regard to the letter of support by the State Representative, my understanding is that this official intends to formally clarify his position of support at or before the next board meeting. Because of the extenuating circumstances under which the representative withdrew his support letter, the Applicant requests reconsideration of these points.

For the reasons as outlined, we respectfully request that the three (3) points claimed for New Construction with a Community Revitalization Plan and the fourteen (14) points for Support by a State Representative be reinstated for The Mercer application.

Thank you for your consideration.

Sincerely,

MGROUP HOLDINGS, INC.

Mark D. Musemeche

Attachments.

Cc: Debra Guerrero

208

# BRYAN CITY COUNCIL MINUTES OF REGULAR MEETING NOVEMBER 13, 2007

A regular meeting of the Bryan City Council was held on Tuesday, November 13, 2007, in the Council Chambers and Room 305 of the Bryan Municipal Building, a notice of said meeting having been posted at least 72 hours in advance in accordance with Section 551, Texas Government Code. Mayor Mark Conloc and Councilmembers Al Saenz, Paul Madison, Jason Bienski, Ann Horton, Ben Hardeman and Mike Southerland were present. Also present were City Manager David Watkins, Interim City Attorney Janis Hampton and Assistant to the City Secretary Cynthia Bowman.

#### 1. CALL TO ORDER

The meeting was called to order at 4:40 p.m.

# 2. RXECUTIVE SESSION

Mayor Conlee called the meeting into a closed to the public session at 4:41 p.m. under the authority of Section 551.074, personnel matters – discussion regarding selection process for position of City Attorney; under the authority of Section 551.087, economic development negotiations – discussion regarding possible economic incentives for retail and hotel development in east Bryan and possible development in central Bryan; under the authority of Section 551.072, real estate – discussion regarding the possible acquisition of land in central Bryan for economic development purposes; and under the authority of Section 551.071, consultation with attorney – seek advice of legal counsel regarding agreements to provide incentives for retail and hotel development in east Bryan.

#### 3. OPEN SESSION FOR ACTION FOLLOWING EXECUTIVE SESSION

The meeting was called into open session at 6:15 p.m. No action was taken regarding the items discussed in executive session.

#### 4. INVOCATION AND PLEDGE OF ALLEGIANCE

Pastor David Reynolds of Calvary Chapel Aggieland gave the invocation and Mayor Conlee led the pledge.

# 5. PROCLAMATIONS AND PRESENTATIONS

Bryan Fire Department Chief Inspector Mark McFeron presented ribbons to winners of the fire prevention poster contest. A proclamation was presented in recognition of Bryan Coca Cola's 100<sup>th</sup> Anniversary. The City's Finance Department was recognized and congratulated for winning the Government Finance Officers Association of Texas Pinancial Reporting Award.

#### 6. HEAR CITIZENS

Ms. Vivian Schroeder, 4891 FM 1179, updated the Council on the Gartenheim Ranch project. Ms. Annette Holmes, Bryan High School Dance Director, introduced the Shy Anne Dance Team that will participate in the Macy's Thanksgiving Day Parade in New York City. Mr. Mike Balog, 100 Bast

209

Brockside, presented the Mayor with gifts from Kazan, Russia, one of Bryan's Sister Cities. Students Cameron Balog and Jarvis McGee asked for continued funding for Sister Cities. Ms. Zandy Pustay, 1404 Basex Green, also spoke in favor of continued funding for Sister Cities. Ms. Karen Hall, 5918 East Highway 21, spoke about agenda items 13 b and 13 c and annexation in general. Mr. Greg Rodriguez, 310 McCulloch Street, and Mr. Joseph Rodriguez, 100 Greenway, asked for consideration of funding for Fiestas Patrias. Mr. Larry Bird, Executive Director of the Brazos Valley Symphony, asked for funding for the Symphony. Mr. James Kracht, 1315 Brook Hollow Way, asked for continued support of the Brazos Valley Symphony Orchestra.

#### PUBLIC HEARING - REZONING REQUEST (RZ 07-36)

Planning Manager Lindsey Guindi presented information regarding a request to amend Chapter 130, Zoning, of the City of Bryan Code of Ordinances, by changing the zoning classification from 'I' Industrial District to 'C-2' Retail District on all land and former streets and alleyways located within Blocks 112 and 113 of the Bryan Original Townsite and bounded by Bryan Avenue, Sims Avenue and West 31<sup>th</sup> Street in south central Bryan, Brazos County, Texas. With no comment from the audience, the public hearing closed at 6:56 p.m.

#### PUBLIC HEARING – REZONING REQUEST (RZ 07-37)

Development Planner Martin Zimmermann presented information regarding a request to amend Chapter 130, Zoning, of the City of Bryan Code of Ordinances, by changing the zoning classification from 'RD-5' Residential District-5000 to 'RN-C' Residential Neighborhood Conservation District on all lots located within Austin's Colony Subdivision, Phase 8A, in eastern Bryan, Brazos County, Texas. No one spoke regarding this item and the public hearing closed at 6:57 p.m.

#### PUBLIC HEARING – REZONING REQUEST (RZ 07-38)

Mr. Zimmermann presented information regarding a request to amend Chapter 130, Zoning, of the City of Bryan Code of Ordinances, by changing the zoning classification from a combination of 'RD-5' Residential District-5000 and 'A-O' Agricultural Open to a combination of 'RD-5' Residential District-5000 and 'C-1' Office District on 13.62 acres located along and nonheast of Tabor Road, between Nuches Lane and Milberger Street, Bryan, Brazos County, Texas. The public hearing closed at 7:01 p.m. with no citizens commenting on this item.

#### 10. PUBLIC HEARING - REZONING REQUEST (RZ 07-39)

Mrs. Guindi presented information regarding a request to amend Chapter 130, Zoning, of the City of Bryan Code of Ordinances, by designating property being Lots 1 through 5 in Block 100 of the Bryan Original Townsite in Bryan, Brazos County, Texas, as a historic landmark of the City of Bryan by adding the Historic Preservation Overlay (HPO) Zoning District to this property being in the South College – Business Zoning District. She reported that the Planning and Zoning Commission and Historic Landmark Commission recommended approval. The public hearing was closed at 7:06 p.m. with no comments from the public.

#### 11. CONSENT (AUTOMATIC APPROVAL) AGENDA

Mayor Conlee announced that agenda item 11 s would not be considered by the Council. The remainder of the consent agenda was approved upon a motion by Councilmember Hardeman and a second by Councilmember Madison. After discussion of agenda item 11 g, the motion carried

unanimously, except that Councilmember Southerland abstained from the vote as it related to agenda item 11 u only.

 Approval of Minutes - Workshop and Regular Meetings of October 23, 2007, and Special Meeting of October 30, 2007.

#### b. Consideration - Equipment Purchase for Environmental Services

Consider approving the purchase of four Freightliner chassis from Duncan Freightliner of Waco, Texas, in the amount of \$308,600 and consider approving the purchase of two Heil automated side loaders, one Heil front loader and one Peterson TL3 loader from Heil of Texas, of Houston, Texas, for the total purchase price of \$311,696.24 through the Texas Local Government Purchasing Cooperative.

#### c. Consideration - Equipment Purchase for Information Technology Services

Consider approving the purchase of an IBM System I server in the amount of \$75,766 from Sirius Computer Solutions, Inc., of San Antonio, Texas, through the United States General Services Administration Pederal Supply Schedule 70 – Information Technology Contracts.

#### d. Consideration - Equipment Purchase for the Bryan Fire Department

Consider approving the purchase of an emergency medical services response vehicle from Knapp Chevrolet of Houston, Texas, in the amount of \$102,975 through the Houston-Galveston Council of Governments Cooperative Purchasing Program.

#### e. Consideration - Equipment Purchase for the Bryan Police Department

Consider approving the purchase of ten 2008 Ford Crown Victoria police interceptors from Philpott Motors, Ltd., of Nederland, Texas, in the amount of \$291,556.30 through the Houston-Galveston Council of Governments Cooperative Purchasing Program.

#### f. Consideration - Rate Study for Water and Sewer

Consider approving a contract for professional services with Freese and Nichols in an amount not to exceed \$80,000 to conduct a rate study for water and sewer.

#### g. Consideration - Country Club Drive/Oak Ridge Drive Wideniag Project

Consider awarding an engineering contract to Browne and Gay Engineers, Inc., in an amount not to exceed \$59,351.50 for the County Club Drive/Oak Ridge Drive Widening project.

#### h. Consideration - Old Reliance Road Improvements Project

Consider awarding a design contract to Goodwin-Lassiter, Inc., in an amount not to exceed \$116,150 for the Old Reliance Road Improvements project.

#### i. Consideration - Employee Group Life and AD&D Insurance

Consider award of proposal for Employee Group Life and AD&D insurance for the 2008 plan year to Minnesota Life Insurance Company in an estimated annual expenditure of \$97,089.

#### j. Consideration - Dell Marketing, L.P.

Consider approving a one-year contract with Dell Marketing, L.P., for the purchase of deaktop/notebook computers and related peripherals through the State of Texas Department of Information Resources (DIR) contract in an estimated amount of \$160,000.

#### k. Consideration - Extension to Hot Mix Paving Materials Contract

Consider award of an extension to an existing contract for hot mix paving materials with Knife River of Bryan, Texas, in an amount not to exceed \$199,200.

#### i. Consideration -- Municipal Services Center Storage Yard Spoils Stockpile Removal

Consider approving an extension to an existing contract for Municipal Services Center storage yard spoils stockpile removal with Brazos Site Works of Bryan, Texas, in an amount not to exceed \$104,700.

#### m. Consideration - Change Order to the Tabor Road Rehabilitation Project, Phase I

Consider approving change order number one with Brazos Valley Services for the Tabor Road Rehabilitation Project, Phase I, in the amount of \$57,721, increasing the contract amount to \$393,999.

#### n. Consideration - Funding for Brazos Animal Shelter

Consider authorizing the Mayor to sign a funding addendum to the contract with the Brazos Animal Shelter providing funding for Fiscal Year 2008 in the amount of \$127,279 for sheltering services.

#### o. Consideration - Funding for the Arts Council of the Brazos Valley

Consider authorizing the Mayor to sign an amendment to the contract with the Arts Council of the Brazos Valley providing funding in the amount of \$33,286 for operational expenses for Fiscal Year 2008.

#### p. Consideration - Neighborhood Association Partnership Program Agreement

Consider approving a Neighborhood Association Partnership Program Agreement between the City of Bryan and the Garden Acres Neighborhood Association and thereby recognizing the Garden Acres Neighborhood Association as a neighborhood association registered with the City of Bryan in accordance with Resolution No. 2811.

#### Resolution – Brazos Valley Council of Governments Grant for Illegal Dumping Prevention Workshop

Adoption of Resolution No. 3125 of the City Council of the City of Bryan, Texas, authorizing the filing of a grant application to the Brazos Valley Council of Governments for funding assistance relative to the Environmental Services Division's Environmental Compliance Program to eliminate illegal dump sites from the community.

## r. Resolution - Brazos Valley Council of Governments Grant to Sponsor Bryan Environmental Education

Adoption of Resolution No. 3126 of the City Council of the City of Bryen, Texas, authorizing the filing of a grant application to the Brazos Valley Council of Governments seeking funding assistance relative to the Environmental Services Division's Environmental Education Program to promote and encourage environmental responsibility throughout the community; and to purchase one custom made mascet costume to be used in the Environmental Services Division's education program known as BEE (Bryan Environmental Education).

#### s. Resolution - Interlocal Agreement for First Responder Services

This item was not considered.

#### t. Second and Final Reading of Ordinance - Code Enforcement Officers Citation Authority

Second and final reading of Ordinance No. 1724 of the City of Bryan, Texas, amending Chapter 1, "General Provisions", of the Bryan City Code, by amending Section 1-15, "Citations for Violation of City Codes and State Laws" and authorizing code enforcement officers to issue citations for code violations.

#### u. Second and Finst Reading of an Ordinance - Dangerous Animal Ordinance

Second and final reading of Ordinance No. 1725 of the City of Bryan, Texas, amending Chapter 10, Article III, "Dangerous Animal", Section 10-96, to reduce the time period to appeal to the Municipal Court the determination of the animal control authority that an animal is a dangerous animal from thirty days to fifteen days in accordance with state law; and clarifying the appeal process from Municipal Court.

#### v. Second and Final Reading of an Ordinance - Tree Ordinance

Second and final reading of Ordinance No. 1726 of the City of Bryan, Texas, amending Chapter 106, "Streets, Sidewalks and Other Public Places", by adding as Article VII, "Planting, Maintaining Trees and Shrubs on Public Property and Public Rights-of-Way"; to provide requirements for care of trees located on public property and on city-owned public rights-of-way; establishing a director responsible for the controls and supervision of tree care and providing the authority and duties of the director and the coordination among city departments; providing a definition of "Parkway Area"; establishing the duty of property owners abutting city-owned public rights-of-way to maintain the trees and shrubs in the portion of the public right-of-way defined as the "Parkway Area" adjacent to their property.

#### w. Second and Final Reading of an Ordinance - Railroad Crossing Closures

Second and final reading of Ordinance No. 1727 of the City of Bryan, Texas, closing portions of 16th Street, Pruitt Street and 21st Street at their respective crossings with the Union Pacific Railroad in the City of Bryan, Texas.

#### 12. STATUTORY AGENDA

Councilmembers Southerland and Saenz asked that agenda item 12 k be removed from the statutory agenda for separate consideration. Councilmember Madison made a motion to approve the remainder

of the statutory agenda. The motion was seconded by Councilmember Bienski and carried unanimously.

#### a. Consideration - Development of a Five Year Capital Improvement Plan

Consider awarding a professional services contract to Freeze and Nichols, Inc., for the development of a five-year Capital Improvement Plan in the amount of \$197,000.

#### b. Consideration - Downtown Improvement Program Guidelines

Consider approving the revised Downtown Improvement Program guidelines for Fiscal Year 2008. Source of Punds: \$200,000 was included in the approved Fiscal Year 2008 budget for the Downtown Improvement Program.

#### c. Consideration - Williamson Sanitary Sewer and Waterline Improvements

Consider awarding a construction contract to Civil Developments, Ltd., in an amount not to exceed \$287,975 for the Williamson Sanitary Sewer and Waterline Improvements project.

#### d. Consideration - Wellborn Road Payement Rehabilitation Project

Consider awarding a construction contract to Knife River Corporation in an amount not to exceed \$998,178.60 for the Wellborn Road Pavement Rehabilitation project, subject to the submittal of required bonds and insurance.

#### e. Consideration - Tax Abatement Agreement for Reinvestment Zone Number Twenty-Four

Consider approving an agreement for development and tax abatement in Reinvestment Zone Number Twenty-Four (Hogan's Trucks Unlimited) designated on a tract of land approximately 8.36 acres described as Lot 1R, Block A, Cohala Subdivision. The term of the proposed tax abatement is for five years on a portion of the increase in value of property with 70% to be granted in the first year, 50% in the second year, 30% in the third year, 20% in fourth year, and 10% in the fifth year.

#### f. First Reading of an Ordinance - Rezoning Request (RZ 07-36)

Pirst reading of an ordinance of the City of Bryan, Texas amending Chapter 130, Zoning, of the City of Bryan Code of Ordinances, changing the zoning classification from 'I' Industrial District to 'C-2' Retail District on all land and former streets and alloyways located within Blocks 112 and 113 of the Bryan Original Townsite and bounded by Bryan Avenue, Sims Avenue and West 31<sup>st</sup> Street in south central Bryan, Brazos County, Texas.

#### g. First Reading of an Ordinance - Rezoning Request (RZ 07-37)

First reading of an ordinance of the City of Bryan, Texas, amending Chapter 130, Zoning, of the City of Bryan Code of Ordinances, changing the zoning classification from 'RD-5' Residential District-5000 to 'RN-C' Residential Neighborhood Conservation District on all lots located within Austin's Colony Subdivision, Phase 8A, in eastern Bryan, Brazos County, Texas.

214

#### h. First Reading of an Ordinance - Rezoning Request (RZ 07-38)

First reading of an ordinance of the City of Bryan, Texas, amending Chapter 130, Zoning, of the City of Bryan Code of Ordinances, changing the zoning classification from a combination of 'RD-5' Residential District-5000 and 'A-O' Agricultural Open to a combination of 'RD-5' Residential District-5000 and 'C-1' Office District on 13.62 acres located along and northeast of Tabor Road, between Nuches Lane and Milberger Street, Bryan, Brazos County, Texas.

#### i. First Reading of an Ordinance - Rezoning Request (RZ 07-39)

Pirst reading of an ordinance of the City of Bryan, Texas, amending Chapter 130, Zoning, of the City of Bryan Code of Ordinances, designating the property being Lots 1 through 5 in Block 100 of the Bryan Original Townsite in Bryan, Brazos County, Texas, a historic landmark of the City of Bryan by adding the Historic Preservation Overlay (HPO) Zoning District to this property being in the South College – Business Zoning District.

#### j. First Reading of an Ordinance - Fiscal Year 2008 Budget Appropriations

First reading of an ordinance of the City of Bryan, Texas, amending Ordinance No. 1719; increasing budget appropriations for Fiscal Year 2008 from \$265,368,850 to \$265,876,685; total increase in appropriations being \$507,835.

Council then considered the item removed from the statutory agenda.

#### k. First Reading of an Ordinance - Texas Enterprise Zone Program

Councilmember Bienski moved approval of the City's participation in the Texas Enterprise Zone Program pursuant to the Texas Enterprise Act, Chapter 2303, Texas Government Code, providing tax incentives, designating a liaison for communication with interested parties, and nominating Sanderson Farms (Processing Division) to the Office of the Governor Beonomic Development and Tourism through the Beonomic Development Bank as an enterprise project. Councilmember Horton seconded the motion. Questions were posed regarding the salaries and benefits for Sanderson Farms employees and the purpose of the State enterprise zone program. Councilmember Bienski moved the previous question with a second by Councilmember Hardeman. Mayor Conlee and Councilmembers Madison, Bienski, Horton and Hardeman voted age on the call for the question and Councilmembers Saenz and Southerland voted nay. The main motion carried with six yeses and one no (Councilmember Southerland).

#### REGULAR AGENDA

#### a. Consideration - Fiscal Year 2008 Outside Agency Funding Requests

Community Development Program Administrator Alsie Bond explained the process to consider approving Piscal Year 2008 outside agency funding requests. Joint Relief Funding Committee members Reba Ragsdale and Rusleen Maurice commented on the accountability and responsibility of each member regarding the funding process and the specific guidelines set out by Council. Ms. Bond answered questions and listed the Joint Relief Funding Review Committee's funding recommendations, which included:

Bryan High School, Project Graduation - \$4,000 Brazos Valley Museum, Education Program - \$9,570 The Children's Museum, Discovery and Educational Programs - \$26,500 George Bush Presidential Library and Museum, School Bus Program - \$25,000 Texas A&M University, Brazos Valley World Fest - \$5,000 Brazos Valley Symphony Society, 4th of July Concert - \$12,500 Brazos Valley Council of Governments, RSVP/Senior Corps Program - \$5,000 Dispute Resolution Center Central Brazos Valley, Mediation Services - \$10,000

The committee members were thanked for their time and work. Councilmember Hardeman moved approval of this item with a second by Councilmember Bienski. Councilmember Southerland moved to amend the motion to add \$5,000 of funding for the Bryan Boxing Club. Interim City Attorney Janis Hampton informed Council that only agencies listed on the posted agenda could be considered for funding; however, additional agencies could be posted on future Council agendas for consideration. There was a vote of five yeses, one no (Councilmember Southerland) and one abstention (Councilmembers Saenz) upon a call for the question by Councilmember Bienski. The main motion to approve item 13 a carried with five yeses and two noes (Councilmembers Saenz and Southerland).

#### b. Resolution - City of Bryon Annexation Plan

Deputy City Manager Joey Dann and Development Planner Martin Zimmermann presented information regarding a state requirement to adopt an annexation plan for the City pursuant to Texas Local Government Code, Section 43.052. Mr. Dunn pointed out that the approval of agenda items 13 b and 13 o did not initiate any specific annexations. Councilmember Bienski moved to adopt Resolution No. 3127 approving an annexation plan pursuant to Section 43.052, Texas Local Government Code. The motion was seconded by Councilmember Hardeman and carried unanimously.

## c. Resolution - Establishing Criteria for Guidance for Extraterritorial Jurisdiction Annexation

Development Planner Martin Zimmermann presented information regarding establishing criteria to be used to provide guidance on the annexation of areas within Bryan's extraterritorial jurisdiction. Councilmember Bienski moved to adopt Resolution No. 3128 establishing said criteria. The motion was seconded by Councilmember Hardeman and carried unanimously.

#### d. Consideration - Economic Development Agreement with Boonville Hotel, L.P.

Development Services Manager Kevin Russell presented information regarding an economic development agreement between the City of Bryan and Boonville Hotel, L.P., providing a \$100,000 incentive for a Best Western affiliated business class hotel to locate in east Bryan on property to be known as the Boonville Town Center. Mayor Conlee allowed Mr. N. J. Pritchard, 1809 Beck Street, to express his concerns regarding this project. Councilmember Bienski moved approval of the agreement. The motion was seconded by Councilmember Madison and carried unanimously.

#### e. (Consideration - Economic Development Agreement with Five Age Investment, L.L.C.)

(Mr. Russell presented information regarding an economic development agreement between the City of Bryan and Pive Ags Investment, L.L.C., providing a \$366,000 incentive to build the extension of Austin's Colony Parkway and install a public sewer lift station in east Bryan on property to be known as the Boonville Town Center. (He reported the entire amount of the

216

incentive would be paid to Pive Ags Investment, L.L.C. upon the Certificate of Occupancy being issued to the proposed Best Western affiliated business class keet. Councilmember Hardeman made a motion with a second by Councilmember Bienski to approve the agreement. The motion carried uranimously.

#### 14. COUNCIL COMMITTEE REPORTS

Councilmember Hardeman reported on the recent City of Bryan/Bryan ISD Joint Committee meeting.

#### 15. CITY MANAGER'S REPORT AND COUNCIL CONCERNS

Mr. Watkins congratulated Assistant to the City Scoretary Cynthia Bowman for successfully passing her final examination required for state certification as a Texas Registered Municipal Clerk. He also reported that 100,000 tons of crack sealant had been applied to enhance the integrity of the streets. He mentioned that BTU had completed installation of underground utility lines on Bryan Avenue in downtown Bryan and that the old overhead lines would soon be removed. City Manager Watkins commented on the progress of street projects and the Justice Center project. He congratulated the procurement division for winning the 12<sup>th</sup> Annual Achievement of Excellence in Purchasing Award. Councilmember Southerland and Ms. Robin Silva were thanked for their efforts in helping with the Veterans' Day Parade held in downtown Bryan. Congratulations were extended to the George Bush Library on its grand reopening, to the Shy Annes for their participation in the Macy's Thanksgiving Day Parade and to Crime Stoppers on their 25<sup>th</sup> anniversary.

#### 16. ADJOURN

Without objection, the meeting was adjourned at 7:57 p.m.				
•				
City Secretary Mary Lynne Straffa	Mayor D. Mark Conlee			

# 11066- Anson Park III

#### MULTIFAMILY FINANCE DIVISION BOARD ACTION REQUEST July 18, 2011

#### **Requested Action**

Deny the Applicant's appeal to reinstate a total of six points to the final score for Application #11066. Anson Park III.

**WHEREAS**, an application for tax credits was submitted for Anson Park III on March 1, 2011; and

**WHEREAS**, the Applicant was not awarded six points for §49.9(a)(14)- Pre-Application Participation because the site acreage increased between preapplication and application; therefore

**BE IT RESOLVED**, that the appeal to reinstate six points for application #11066, Anson Park III is hereby denied.

#### **Background**

Anson Park III is a proposed 80 unit new construction multifamily development targeted toward the general population in Abilene, Texas.

The Applicant was not awarded six points for Pre-Application Participation because the development site increased in acreage from 5.43 acres to 6.8 acres, an approximate 25% increase in size. The Applicant appeals that the points should be reinstated because the increase is due to a city requirement as a condition of receiving the requested zoning change. Additionally the Applicant asserts that the increase in acreage has not changed the location of the site and has resulted in a positive impact on the overall layout and functionality of the development.

The Department does not believe that the increase in acreage was outside the control of the Applicant and could have been prevented prior to submitting the Application if the zoning issues had already been taken care of prior to application submission.

Staff recommends denial of the appeal.



June 30, 2011

Mr. Jay Collins Anson Park III LP 8455 Lyndon Lane Austin, Texas 78729

RE: Anson Park III

Mr. Collins,

We will need to amend the site plan boundary for the layout on Anson Park III. During the zoning review, it was determined by the Abilene Fire Department that their was an issue concerning the fire lane coverage around building 2B. We revised the site plan layout and increased the property to allow proper fire coverage for the clubhouse and all buildings. Please let me know if you have any questions.

Regards,

-Cross Architects, PLLC

Brian Burnsey, NCARB



June 27,2011

Mr. Jay Collins Anson Park III, L.P. 8455 Lyndon Lane Austin, TX 78729

Re: Anson Park III

Mr. Jay Collins:

There will need to be an amendment to the site layout for Anson Park III, from what was submitted at Pre-Application time due to what transpired at the Zoning change hearings. During the review for Zoning change, it was determined by the Abilene Fire Department that there was a safety issue concerning fire lane coverage around Building 2B. This necessitated that the site plan be revised, and the site area be increased slightly to allow for a dead-end fire lane with parking on both sides to be placed between this building and the Clubhouse. This change should allow for proper fire lane coverage for all buildings within this phase of the project, as per the City of Abilene Fire Department requirements.

Please call if you have any questions.

Thank You!

Sincerely,

CROSS ENGINEERING CONSULTANTS, INC.

Jon David Cross, P.E.

President



#### TEXAS DEPARTMENT OF HOUSING AND COMMUNITY AFFAIRS

www.tdboa.state.tx.us

Rick Perry GOVERNOR BOARD MEMBERS C. Kent Coninc, Chair Tom H. Gann, Vie Chair Leslic Bingham-Escarcão Lowell A. Keig Juan S. Muñoz, Ph.D J. Paul Oxer

June 21, 2011

Writer's direct # (512) 475-1676
Email: raquel.morales@tdhca.state.tx.us

Mr. Jay Collins Anson Park III, LP 8455 Lyndon Lane Austin, TX 78729

RE: Appeal of Scoring Notice for #11066, Anson Park III

Dear Mr. Lang:

I have carefully reviewed the appeal received on June 3, 2011, by the Texas Department of Housing and Community Affairs (the "Department"), regarding your request to reinstate 6 points for Pre-Application Participation pursuant to §49.9(a)(14) of the 2011 Qualified Allocation Plan and Rules (QAP).

Your appeal states that the increase in acreage has not changed the location of the site and has resulted in a positive impact on the overall layout and functionality of the development. Despite your appeal that the 25% increase in size is due to the city's requirement as a condition of receiving the zoning change requested, the Department does not believe that this was outside the control of the Applicant and could have been prevented prior to submitting the Application.

Your appeal is denied.

Pursuant to your request your appeal will be placed on the agenda for the July 18<sup>th</sup> Board meeting. If you wish to submit additional documentation for the Board appeal, please submit that information to the Department no later than 5:00 p.m. on June 28, 2011. If you have any questions, please do not hesitate to contact Raquel Morales at 512-475-1676 or raquel morales@tdhca.state.tx.us

Timothy K. Irvine Acting Director

rbin

## ANSON PARK III LP

8455 Lyndon Lane Austin, TX 78729 Office (512) 249-6240 Fax (512) 249-6660

June 2, 2011

Michael Gerber Executive director – TDHCA 221 E 11<sup>th</sup> St Austin, TX 78701

RE: Appeal of scoring for 11066 Anson Park III

Mr. Gerber,

In response to the scoring notice received on June 1, 2011 for application 11066 Anson Park III, I respectfully request that points be restored to the Application's final score for the following:

§49.9(a)(14) - Pre-application Participation (6 pts): At full application the site acreage increased from 5.43 to 6.8 acres making it ineligible for the pre-app points.

The site acreage in the pre-application was submitted as a 5.43 acre tract. As a condition of receiving the zoning change to accommodate the development, the City of Abilene had required us to increase the lot size to the 6.8 acres listed in the application. The 1.37 acres of additional has not changed the location of the site and has had a positive impact on the overall layout and functionality of the development.

Thank you for your time and consideration.

Regards,

Javeollins

G. P. of Anson Park III LP

# 11074- The Villas at Tuscany

#### MULTIFAMILY FINANCE DIVISION BOARD ACTION REQUEST July 18, 2011

#### **Requested Action**

Deny the Applicant's appeal to reinstate a total of sixteen points to the final score for Application #11074, The Villas at Tuscany.

**WHEREAS**, an application for tax credits was submitted for The Villas at Tuscany on March 1, 2011; and

WHEREAS, the Applicant was not awarded ten points for §49.9(a)(8)- Cost per Square Foot because the calculation to test the eligibility of this item utilizing the Applicant's original development cost schedule and net rentable area resulted in costs of \$95.0015 which exceeds the \$95 threshold; and

WHEREAS, as a result of the ten point loss described above the Applicant's final application score is more than 5% lower than the final pre-application score resulting in an additional six point loss pursuant to §49.9(a)(14)- Pre-application Participation; therefore

**BE IT RESOLVED**, that the appeal to reinstate sixteen points for application #11074, The Villas at Tuscany is hereby denied.

#### **Background**

The Villas at Tuscany is a proposed 80 unit new construction multifamily development targeted toward the elderly population in Lubbock, Texas.

The Applicant was not awarded the ten points requested for Cost per Square Foot because the Department calculated that, based on the Applicant's originally submitted development cost schedule and net rentable square footage, the per unit costs equaled \$95.0015, which exceeds the \$95 per unit maximum. The Applicant appeals that the development is eligible for the point selection made, explaining that when preparing the application prior to submission the file was formatted to use a two decimal place setting. However, despite this contention the Applicant revised the development cost schedule in order to cure the issue. Additionally, while the Department notified the Applicant of the ineligibility for the points via a deficiency notice, there was no specific request in that notice for a revision of any sort to allow the applicant to become eligible for the point request. The calculation to determine the \$95 cost per square foot is a simple and straightforward calculation that is tested based on the information provided originally in the application. The Applicant appeals that while a specific request for a revision was not made, the fact that the item was addressed in an administrative deficiency automatically allows an Applicant to provide a cure. The Applicant also appeals that that the Net Rentable Area (NRA) as reflected in the application to date is incorrect; however, no correction to this

information has been made or communicated to the Department prior to this appeal. The Applicant contends that the net rentable square footage does not include the measurement of the units to the studs nor does it include the storage closets that are depicted on the architectural drawings. The Department would not consider the inclusion of the storage unit space in the NRA calculation since it is not heated and cooled. Moreover, it is not clear from the information provided how much of the increase, if any, would be attributed to the measurement of the unit to the studs. Despite this, since this error has not previously been identified and, to date, no revision to the net rentable square footage to correct the error has been provided to the Department, this would not cure the loss of points in this matter.

With the loss of these points the Applicant's total score differs by more than 5% from their preapplication score. This causes a secondary point loss which is in place to address applications that overstate their anticipated score in order to dissuade others from applying or moving forward with their lesser scoring application.

Staff recommends denial of the appeal.



#### TEXAS DEPARTMENT OF HOUSING AND COMMUNITY AFFAIRS

www.tdhexi.state.tx.us

Rick Perry GOVERNOR BOARD MEMBERS
C. Kent Conine, Chair
Tom Fl. Gann, Via Chair
Leslie Bingham-Escarcia
Lowell A. Keig
Juan S. Muñoz, Ph.D
J. Paul Oxer

June 23, 2011

Writer's direct # (512) 475-1676
Email: raquel.morales@tdhca.state.tx.us

Mr. Brett Johnson OPG Tuscany Villa Partners, LLC 2850 SW Mission Woods Dr. Topeka, KS 66614

RE: Appeal of Scoring Notice for #11074, The Villas at Tuscany

Dear Mr. Johnson:

I have carefully reviewed the appeal received on June 8, 2011, by the Texas Department of Housing and Community Affairs (the "Department"), regarding your request to reinstate 10 points for Cost per Square Foot pursuant to §49.9(a)(8) of the 2011 Qualified Allocation Plan (QAP).

The points requested were not awarded because the Applicant's originally submitted development costs did not support the point request. You first appeal that you are qualified for the points requested when using the standard two decimal places setting for currency. If using this setting you appeal that the development's cost per square foot amount to \$95.00 versus the Department's calculation of \$95.0015. However, the Department notified you via a deficiency dated April 6, 2011 that the point request was not supported based on the information within the application. While the Department did not request a revised development cost schedule, a revised exhibit was provided with the following explanation:

"It appears that an older version of the development cost schedule was submitted with the application that did not reflect final decisions and calculations on the project costs. The costs for this development should be closer to the costs for the applicant's other application, Saddlebrook Apartments. Please find a revised development cost schedule with a cost per square foot under \$95 along with the related documents that have been corrected."

If, in fact, your contention that the original development cost schedule was correct and supported the points requested using the standard two decimal place setting, there would not have been a reason for you to revise your cost schedule at all. At this time, the Department has not accepted the revisions made to the cost schedule to date due to several inconsistencies between the revised costs and other information within the application. For example, the originally submitted costs reflected site work costs totaling \$1,036,041 or \$12,950 per unit. These original site work costs were further certified by a third party engineer/architect. The revised cost schedules reflect site work costs of \$890,190 or \$11,127 per unit, without any explanation as to the reduced amount or a re-certification from an engineer/architect.

Finally, you also appeal that the Net Rentable Area (NRA) as reflected in the application to date is incorrect; however, no correction to this information has been made or communicated to the Department prior to

your appeal to the scoring notice. The application currently reflects a total NRA of 63,135 square feet. You appeal that this square footage does not include the measurement of the units to the studs nor does it include the storage closets that are depicted on the architectural drawings. While the storage closet is not heated and cooled, you believe that it should be included in the total NRA calculation because it is for the exclusive use of the tenant. As a result, the true NRA for this development is 69,170 square feet as opposed to the 63,135 square feet that is currently reflected in the application. Utilizing this correct NRA and the original development costs would result in a cost per square foot of \$86.71 or under the \$95 per square foot requirement for purposes of scoring the points requested. Since the storage area is not heated and cooled, the Department would not consider the inclusion of the storage unit space in the NRA calculation. Moreover, it is not clear from the information provided how much of the increase, if any, would be attributed to the measurement of the unit to the studs. Additionally, given that this revision has not been submitted to the Department and was not part of the original application, it would not cure the loss of points in this matter.

Based on the information presented your appeal is denied.

Pursuant to your request your appeal will be placed on the agenda for the July 18<sup>th</sup> Board meeting. If you wish to submit additional documentation for the Board appeal, please submit that information to the Department no later than 5:00 p.m. on June 29, 2011. If you have any questions, please do not hesitate to contact Raquel Morales at 512-475-1676 or raquel.morales@tdhca.state.tx.us.

Timoth) K. Irvine Acting Director

rbm



June 8, 2011

Mr. Michael Gerber Executive Director, TDHCA 221 E. 11<sup>th</sup> St. Austin, TX 78701

Re: The Villas at Tuscany, LIHTC Application #11074

Dear Mr. Gerber:

On behalf of OPG Tuscany Villa Partners, LLC, I am writing to file an appeal of the Scoring Notice for the above referenced project as issued by TDHCA on June 1, 2011.

The score requested by the applicant for The Villas at Tuscany was 175 points, while the score awarded for the project by the Department was 159. The loss of 16 points is related to one ten (10) point item: Cost per Square Foot of the Development and the subsequent loss of six (6) points for Pre-Application Participation.

Per §49.9(a)(8), "Developments qualify for 10 points if their construction costs do not exceed \$95 per square foot for Qualified Elderly." The full application that was submitted to the Department had the cost per square foot calculated at \$95.00. On April 6, 2011, this application received an administrative deficiency that stated the following:

Vol 4 Tab 8 Cost per Square Foot. The hard cost per square foot exceeds the \$95 maximum, i.e. it is \$95.001536. (10 points requested, 0 awarded).

During our initial financial evaluation of this project, our spreadsheets were formatted at two decimal places for currency. Considering that the QAP language only states "\$95" and not "95.000," we did not anticipate that the Department would perform this calculation past the normally accepted two decimal places for currency. Section 49.9(a) does state "Unless otherwise stated, do not round calculations," however, there is no explicit standard for how calculations are computed and how many decimal places should be used. Because this could be described as a number formatting issue (and one that is not adequately addressed in the QAP), we believe that an administrative deficiency would be the most appropriate way to address the item.

And in fact, an administrative deficiency was exactly what we received. The deficiency notice issued on April 6, 2011, specifically states "The following Administrative Deficiencies were identified in your Selection Criteria documentation" and under that sentence is the statement above regarding Vol 4 Tab 8.

According to the HTC Consolidated Definitions, the definition of Administrative Deficiency is as follows:

Administrative Deficiencies--Information requested by the Department that is required to clarify or correct inconsistencies in an Application that in the Department's reasonable judgment, may be cured by supplemental information or explanation which will not necessitate a substantial reassessment or re-evaluation of the Application.

The deficiency notice dated April 6, 2011, clearly states that the issue regarding Vol 4 Tab 8 Cost per Square Foot is an "Administrative Deficiency." The definition for Administrative Deficiency states that the deficiency "may be cured by supplemental information or explanation."

In response to the deficiency notice for this item, we reviewed our initial submission and discovered that there was an error with the Development Cost Schedule submitted with the full application. Because, per the definition, an Administrative Deficiency may be cured by supplemental information or explanation, we explained that an incorrect Development Cost Schedule was submitted with the application and supplied a corrected Development Cost Schedule in response to the deficiency on April 12, 2011.

At no time prior to the receipt of the final scoring notice was there any indication that our explanation and additional information did not cure the deficiency. In fact, we had reason to believe that the Department accepted our correction. On May 17, 2011, we received a call from Blake Hopkins in the Real Estate Analysis Division. He mentioned a few questions that he had and sent a written RFI for the project later that day. The RFI clearly referenced the Development Cost Schedule that was submitted to cure the Vol 4 Tab 8 Cost per Square Foot Administrative Deficiency item.

The final scoring notice issued by the Department states that points were not awarded for this item because of the following:

The Applicant's originally submitted development cost schedule does not support the points requested under this item. Staff notified the Applicant that the points selected were not supported, and in response the Applicant provided a revised Development Cost Schedule. Staff did not request a revised cost schedule to cure a deficiency with respect to this item. Therefore the Applicant is not eligible for the points requested under the originally submitted cost schedule.

While the deficiency notice did not explicitly request a revision in response to this item, the item was listed as an "Administrative Deficiency" in the deficiency notice dated April 6, 2011. Per the definition of "Administrative Deficiency," information is requested by the Department to clarify or correct inconsistencies. With the submission of a corrected Development Cost Schedule, we corrected the inconsistencies with the scoring item, as per the definition of Administrative Deficiency.

Application," "staff will not award points for that item, even if points were requested in the Applicant's Self Scoring Form." This section also states that "for information missing in part from the Application," "staff will request the missing information via an Administrative Deficiency and award points provided the information submitted in response to the Administrative Deficiency is satisfactory to the Department."

We received an Administrative Deficiency for this scoring item. Based on the QAP language, because we received an Administrative Deficiency for the item, we should be able to provide information to correct the inconsistency. The information for this scoring item was not "missing" from the application—the information contained in the application needed to be corrected because of an inconsistency. Page 65 of the 2011 HTC Procedures Manual clearly states that Administrative Deficiencies "will ONLY be issued for clarification or correction of information originally submitted in the Application." Page 65 also states that for scoring items where "evidence and/or exhibits are not submitted with the original Application," that "points will not be awarded for that item and staff will not issue an Administrative Deficiency to allow the Applicant to submit the documentation post submission." Again, we received an "Administrative Deficiency" for this item. Because the Real Estate Analysis Division was using the correct Development Cost Schedule that we submitted in response to the deficiency, it can be reasonably assumed that the information submitted was satisfactory to the Department.

While we elected to correct the Development Cost Schedule in response to the Administrative Deficiency that was issued for this scoring item, we can also address the discrepancy based on Net Rentable Area (NRA).

According to the HTC Consolidated Definitions, the definition of NRA is as follows:

Net Rentable Area (NRA)—The unit space that is available exclusively to the tenant and is typically heated and cooled by a mechanical HVAC system. NRA is measured to the outside of the studs of a unit or to the middle of walls in common with other units. NRA does not include common hallways, stairwells, elevator shafts, janitor closets, electrical closets, balconies, porches, patios, or other areas not actually available to the tenants for their furnishings, nor does NRA include the enclosing walls of such areas.

In the application, the architect listed the NRA only for the "heated" square footage of the units. The definition of NRA states that while the unit space is typically heated and cooled, NRA is measured to the outside of the studs and/or the middle of the walls and is space that is available exclusively to the tenant.

The original application had unit square footages of 684 sf and 837 sf, but this was only the "heated" space and did not include the measurement to the studs or the storage closets that are depicted on the architectural plans submitted with the application. While the storage closet is not heated and cooled, it is "available exclusively to the tenant" for their furnishings and can thus be considered a part of NRA per the definition.

Re-calculating the NRA using the definition that includes the studs and the storage closet, the NRA for a one-bedroom and two-bedroom unit should be 756 sf and 914 sf, respectively, making the total NRA 69,170 square feet and making the cost per square foot as submitted with the original application \$86.71. This calculation is under \$95 per square foot per the requirements of the scoring item.

Because the objective is to request the minimum number of housing tax credits that are necessary, when we realized the error in the Development Cost Schedule, we corrected the Development Cost Schedule in response to the Administrative Deficiency rather than explaining that the studs and storage areas should be included in the NRA calculation. We believe that both of these explanations satisfy the purpose of an "Administrative Deficiency" and should be allowed to "clarify or correct" the inconsistency with this scoring item. We respectively request that the points for Cost per Square Foot of the Development and Pre-Application Participation be reconsidered for this application.

Thank you for your consideration in this matter. Please do not hesitate to contact me with any questions.

Sincerely,

Brett Johnson

Overland Property Group



# Texas Department of Housing and Community Affairs Housing Tax Credit Program 2011 Application Deficiency Notice

**Deficiency Notice Date:** 

April 06, 2011

THIS NOTICE WILL ONLY BE TRANSMITTED VIA EMAIL

**Primary Contact:** 

Second Contact:

Contact Name:

Brett Johnson

Second Contact:

Alyssa Carpenter

Contact Phone:

(913) 693-7970

Second Phone:

(512) 789-1295

Contact Fax:

(913) 693-7799

Second Fax:

(512) 233-2269

Contact E-Mail:

brett@ovpgrp.com

Second E-Mail:

ajcarpen@gmail.com

Regarding: TDHCA Number 11074, The Villas at Tuscany

The Texas Department of Housing and Community Affairs (the "Department") appreciates your participation in the Housing Tax Credit Program. During the Department's review of the above referenced application documentation, an Administrative Deficiency was identified. The Department is requesting the following:

I. The following Administrative Deficiencies were identified in your Threshold Criteria documentation.

Threshold:

Vol 3 Tab 3 Part A Site Information form. Regarding Flood Zone, the responses are inconsistent.

Vol 3 Tab 3 Part A Site Information form. Regarding Flood Zone, the ESA states that the westernmost part of the site is in zone AE.

ESA. Certify that the recommendation of the ESA will be implemented.

ESA. Submit a certification from the provider that the report conforms with Guideline 1.35 of the Real Estate Analysis Rules.

H: The following Administrative Deficiencies were identified in your Selection Criferia documentation.

Selection:

Vol 4 Tab 5 Funding from Unit of General Local Government. The prospective lender does not have authority from the local jurisdiction. Therefore, if the development receives an award, an interlocal agreement must be submitted providing the lender with said authority and the agreement must be submitted at the time the commitment notice for tax credits is due. (This deficiency does not affect scoring, currently.)

(Vol.4-fiab-8. Cost per Square Root. The hard cost per square foot exceeds the \$95 maximum rite itsis) (\$95.001/536. (10 points requested to awarded)

In accordance with §49.7(2)(A) of the 2011 Qualified Allocation Plan, if Administrative Deficiencies are not clarified or corrected to the satisfaction of the Department by 5:00 p.m. CST on the fifth business day following the date of the deficiency notice, then for competitive Applications under the State Housing Credit Ceiling, five points shall be deducted from the final score for each additional day the deficiency remains unresolved. If Administrative Deficiencies are not clarified or corrected by 5:00 p.m. CST on the seventh business day following the date of the deficiency notice, then the Application shall be terminated. The time period for responding to a deficiency notice begins at the start of the next business day following the deficiency notice date.



#### Texas Department of Housing and Community Affairs Housing Tax Credit Program 2011 Application Deficiency Notice

All documentation should be submitted as a whole using the Department's File Transfer Protocol (FTP) server. Once the documents are submitted to the Department via the FTP server, email the staff member issuing this notice at the address below. If you have questions regarding the FTP submission process, contact Jason Burr at jason.burr@tdhca.state.tx.us or by phone at (512) 475-3986.

Submission of documentation in response to this notice that was originally omitted from the application does not ensure the application will meet the Threshold requirements or that the application will receive the points associated with the supporting documentation.

Sincerely,

Ben Sheppard Multifamily Housing Specialist

Phone Number:

(512) 475-2122

Email:

ben.sheppard@tdhca.state.tx.us

From: Sarah Andre <sarah@s2adevelopment.com>

Subject: Fwd: Lubbock

Date: June 8, 2011 12:13:19 PM CDT

2 Attachments, 472 KB

From: "Debra Edwards" < dedwards@jgrarchitects.com>

Date: June 6, 2011 3:08:24 PM CDT

To: "'Sarah Andre"' < sarah@s2adevelopment.com >

Cc: "Matt Gillam" < matt@ovpgroup.com >, "'Alyssa Carpenter" < aicarpen@gmail.com >, "'Sarah Anderson"

<sarah@sarahandersonconsulting.com>, "Brett Johnson" <br/>brett@ovpgroup.com>, "'jeff gillam" <jgillam@igrarchitects.com>

Subject: RE: Lubbock

ainankeyöv Saraherihishtelpskallodd Ik deenly sitetes that poolehes are mottlatelvided.

(Sto 1971) in a White provening, 1971) in the extentor closers and per the MRVA definition.... Unit A 94/451 Unit B 7/5051

il plara vec cativa colore del figuro me volsce de un allo pollarios con del critto pollario.

(If need anything else/please do not hesitate to call)

(Thank you) (**Debra Edwards**)

(Jones Gillam Renz Architects Inc.) (785:827 (0386)

(www.jgrarchitects.com)

From: Sarah Andre [mailto:sarah@s2adevelopment.com]

Sent: Monday, June 06, 2011 2:18 PM

To: Debra Edwards

Cc: Matt Gillam; Alyssa Carpenter; Sarah Anderson; Brett Johnson

Subject: Re: Lubbock

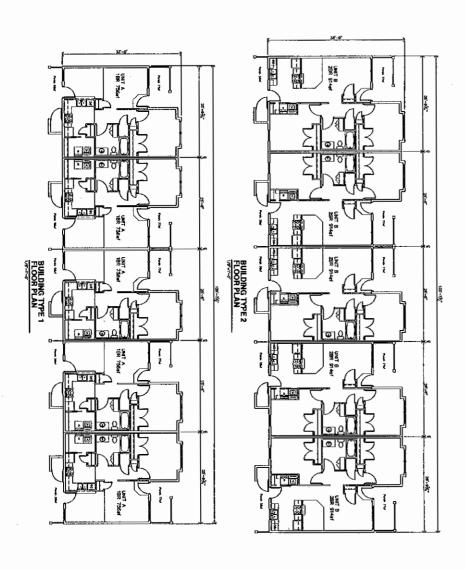
Team -

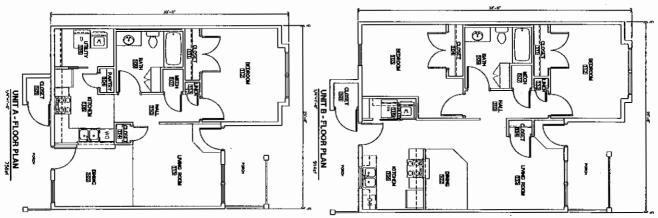
Here is the definition of NRA from the HTC manual:

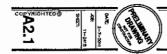
Net Rentable Area (NRA)--The unit space that is available exclusively to the tenant and is typically heated and cooled by a mechanical HVAC system. NRA is measured to the outside of the study of a unit or to the middle of walls in common with other units. NRA does not include common hallways, stainwells, elevator shafts, janitor closets, electrical closets, balconies, porches, patios, or other areas not actually available to the tenants for their furnishings, nor does NRA include the enclosing walls of such areas.

Sarah Andre 82A Development Conaulting, LLC 1305 East 6th, Suite 12 Austin, Texas 78702 612/698-3369 mobile 612/233-2269 faosimile

On Jun 6, 2011, at 11:29 AM, Matt Gillam wrote:







# 11097- RoseHill Ridge (withdrawn)

# 11140- Villas of Giddings

#### MULTIFAMILY FINANCE DIVISION BOARD ACTION REQUEST July 18, 2011

#### **Requested Action**

Deny the Applicant's appeal to reinstate four points to the final score for Application #11140, Villas of Giddings.

**WHEREAS**, an application for tax credits was submitted for Villas of Giddings on March 1, 2011; and

**WHEREAS**, points were requested in the Application under §49.9(a)(18) of the 2011 Qualified Allocation Plan (QAP) for Developments Located in Census Tracts With No Other Existing Same Type Developments Supported by HTC; and

**WHEREAS**, the points were not awarded because another HTC Development that targets the same population exists within the same census tract; therefore,

**BE IT RESOLVED**, that the appeal of Application #11140, Villas of Giddings is hereby denied as presented in this meeting.

#### **Background**

Villas of Giddings is a proposed 36-unit new construction development consisting of three and four-bedroom single family homes in Giddings. While the Applicant requested points under §49.9(a)(18) of the QAP for Developments located in a census tract where there are no other existing same type developments; during staff's review of the Application it was determined the Application was not eligible for the points because there is another HTC Development that targets the same population within the same census tract.

The Applicant's appeal stated that although the Department has generally interpreted "same type of household" as being either General or Elderly, the QAP leaves room for other interpretations. Specifically, the appeal indicated that despite there being another existing HTC development in the same census tract as the subject application, the proposal for Villas of Giddings is clearly not targeting the same type of household. Villas of Giddings differs in that it will offer three and four bedroom, single family homes with garages for larger families whereas the other existing HTC development offers one and two bedroom, multifamily style units for individuals or smaller families.

The Department's Housing Tax Credit Site Demographics Report currently does not differentiate developments on the basis of being targeted to larger families versus smaller families. The intent of this point item is to not concentrate developments funded by tax credits in specific census

tracts, particularly not in census tracts that already have an existing HTC development serving the same population.

Staff recommends denial of the appeal.



#### TEXAS DEPARTMENT OF HOUSING AND COMMUNITY AFFAIRS

ועועועו tdbca.state.tx.tis

Rick Perry GOVERNOR BOARD MEMBERS
C. Kent Conine, Chair
Tom H. Gann, Vin Chair
Leslie Bingham-Escareño
Lowell A. Keig
Juan S. Muñoz, Ph.D
J. Paul Oxer

June 23, 2011

Writer's direct # (512) 475-1676
Email: raquel.morales@tdhca.state.tx.us

Mr. Dru Childre GS Old Denton Housing, LP 2608 Eastland Avenue, #105 Greenville, TX 75402

RE: Appeal of Scoring Notice for #11140, Villas of Giddings

Dear Mr. Childre:

I have carefully reviewed the appeal received on June 8, 2011, by the Texas Department of Housing and Community Affairs (the "Department"), regarding your request to reinstate 4 points for Developments in Census Tracts With No Other Existing Same Type Developments Supported by HTC pursuant to §49.9(a)(18) of the 2011 Qualified Allocation Plan and Rules (QAP).

The points requested were not awarded because another HTC development that targets the same population exists within the same census tract, thereby making the Applicant ineligible for the points. You appeal that although the Department has generally interpreted "same type of household" as being either General or Elderly, the QAP leaves room for other interpretations. You indicate that despite another existing HTC development is located in the same census tract the proposal for Villas of Giddings is clearly not targeting the same type of household because the subject application will offer three and four bedroom, single family homes with garages for larger families whereas the other existing development offers one and two bedroom, multifamily style units for individuals or smaller families.

The Department's Housing Tax Credit Site Demographics Report currently does not differentiate developments on the basis of being targeted to larger families versus smaller families. The intent of this point item is to not concentrate developments funded by tax credits in specific census tracts, particularly not in census tracts that already have an existing development serving the same population. Therefore, in keeping with the QAP staff made the correct determination that this application is not eligible for the points requested.

Your appeal is denied.

Pursuant to your request your appeal will be placed on the agenda for the July 18<sup>th</sup> Board meeting. If you wish to submit additional documentation for the Board appeal, please submit that

Appeal of Scoring Notice for #11140, Villas of Giddings June 23, 2011 Page 2

information to the Department no later than 5:00 p.m. on June 29, 2011. If you have any questions, please do not hesitate to contact Raquel Morales at 512-475-1676 or <a href="mailto:raquel.morales@tdhca.state.tx.us">raquel.morales@tdhca.state.tx.us</a>.

Since fely,

Throuthy K. Irvine Acting Director

Rbm

cc:

Jeff Spicer Kelly Garrett John Shackelford

#### Villas of Giddings GS Old Denton Housing, LP

#### Appeal Request

June 8, 2011

Ms. Robbye Meyer Director of Multifamily Finance Texas Department of Housing and Community Affairs 221 East 11<sup>th</sup> Street Austin, Texas 78701

RE: TDHCA #11140, Villas of Giddings

Dear Ms. Meyer,

Please accept this letter as a formal Appeal to Staff's decision to not award Villas of Giddings application the 4 points requested for Selection Criteria category §49.9(a)(18) – Development in Census Tracts with no Other Existing Same Type Developments Supported by HTC.

In the 2011 QAP, the Selection Criteria description for this category states that an "Applicant may receive 4 points if the proposed Development is located in a census tract in which there are no other existing Developments supported by Housing Tax Credits that serve the same type of household". The wording "same type of household" is undefined by the QAP. For purposes of convenience staff has generally interpreted this as being either General or Elderly. However the QAP leaves room for other interpretations of 'Same type of household'.

Even though there is another General target population development (Windmill Apartments) supported by tax credits within the same census tract, Villas of Giddings is clearly NOT the "same type of household" as the Windmill Apartments. The Villas of Giddings development will consist of 36 three and four bedroom, single-family houses with garages located on individual lots within a single-family subdivision that targets large families that require the space needed for living. These individual homes are very different than the one and two bedroom multi-family style complex that the Windmill Apartments offers. One development serves LARGE FAMILIES while the other serves individuals or small families. These are clearly not the same type of household.

The need for good quality affordable housing that targets the larger families that consist of 2 or more kids in the City of Giddings is great and that is clearly supported by the overwhelming support from the City and the surrounding community (please see attached support letters). These families with 2 or more kids would have a difficult time living within the confined quarters of a one and two bedroom multi-family complex.

The consideration of awarding Villas of Giddings the requested 4 points for the Development in Census Tracts with no Other Existing Same Type Developments Supported by HTC would be greatly appreciated by the many larger families that would benefit from the Villas of Giddings homes.

Please contact me at 214-850-2842 or dru@statestreethousing.com if you need any additional information.

Sincerely,

Dru Childre

Authorized Representative GS Old Denton Housing, LP

cc: Raquel Morales (via email)

Jeff Spicer (via email) Kelly Garrett (via email) John Shackelford (via email)

Tim Irvine (via email)

#### **MULTIFAMILY FINANCE PRODUCTION DIVISION** Housing Tax Credit Program - 2011 Application Round Scoring Notice - Competitive Housing Tax Credit Application

#### Appeal Election Form: 11140, Villas of Giddings

I am in receipt of my 2011 scoring notice and am filing a formal appeal to the Executive Director on or before Wednesday, June 8, 2011.

If my appeal is denied by	the Executive Director,	;
---------------------------	-------------------------	---

X	I do wish to appeal to the Board of Directors and request that my application be added to the Department Board of Directors meeting agenda. My appeal documentation, which identifies my specific grounds for appeal, is attached. If no additional documentation is submitted, the appeal documention to the Executive Director will be utilized.
	I do not wish to appeal to the Board of Directors.

Note: If you do not wish to appeal this notice, you do not need to submit this form.

Please fax or email to the attention of Raquel Morales:

Fax: (512) 475-0764 or (512) 475-1895

Email: mailto:raquel.morales@tdhca.state.tx.us

#### TIM KLEINSCHMIDT

State Representative
District 17



#### State of Texas House of Representatives Austin

CAPITOL OFFICE P.O. Box 2910 Austin, Texas 78768-2910 (512) 463-0682 Fax: (512) 463-5896

March 28, 2011

Mr. Michael Gerber, Executive Director Texas Department of Housing and Community Affairs 211 E. 11<sup>TH</sup> Street Austin, TX 78701

Villas of Giddings - TDHCA #11140

Dear Mr. Gerber:

I want to take this opportunity to explain to you the dire situation that is going on in Giddings right now. It has come to my attention that many indigent people in Giddings have been falling through the cracks and have no decent and affordable options for housing at the moment. Entire families have been forced to be crammed into tiny, single apartments merely for lack of another affordable place to go.

This is causing much suffering for low-income families, and I believe that this is not healthy for the people or for the town's future growth. There has been no new affordable housing built in over ten years in Giddings. I assert that the present infrastructure is obviously extremely inadequate to support either the present or future needs of these low-income families. In short, the old infrastructure is crumbling quickly and needs to be addressed. In addition, if this housing is not built in the proposed lots, those lots will only continue to foster vagrancy, garbage and vandalism. I would like to point out that there has been only one other housing structure in town that was built over a decade ago, and nothing has been put in place or done since.

There has been so much recent growth and expansion in Giddings, and so many of these larger families that have to relocate to Giddings for jobs are now stuck in a situation without adequate or affordable places to live. Some of them are even forced to rent two apartments just to have enough room. Basically they either wind up having to cram multiple people, children, and elderly into tiny apartments, or to live far out of town and commute. Neither of these are good options.

### TIM KLEINSCHMIDT

STATE REPRESENTATIVE
DISTRICT 17



#### State of Texas House of Representatives Austin

CAPITOL OFFICE P.O. Box 2910 Austin, Texas 78768-2910 (512) 463-0682

Fax: (512) 463-5896

I have communicated with the people of Giddings about this issue and the city is completely on board to approve the housing. In fact, a similar construction was successfully built recently in South Dallas. I implore you to grant the approval of the tax credits to be used for the development of the 36-unit single-family rental development to provide housing for these destitute families in need in Giddings. I have reviewed and analyzed the development plans closely and I believe the quality single-family rental development they propose will be of immeasurable benefit to not only the families in need, but also for the betterment of the whole community.

Thank you in advance for your support,

Tim Kleinschmidt

# FORM FOR QUALIFIED NEIGHBORHOOD ORGANIZATIONS TO SUBMIT TO TDHCA FOR QUANTIFIABLE COMMUNITY PARTICIPATION

#### Texas Department of Housing and Community Affairs



02-23-11	P01:30	/ N
		, ,A


Certify to each requirement by checking each box as required and accurately filling in all blanks. All attachments must be included in QCP submission package.

1.	X	Development Name:	ting this form and att Rolling Oaks Giddings Texas	achments regarding the followin  TDHCA   Development Count	#:
2.	<ul> <li>☑ The persons signing this form have the authority to sign on behalf of this organization.</li> <li>Organization Name: Rolling Oaks Neighborhood Organization</li> </ul>				zation.
		1st Contact Name and Titl		Michael Oller, President	
	1st Contact Mailing Address:				
		1st Contact City:	Giddings	1st Contact Zip Code:	78942
		1st Contact Day Phone:	(817) 313-815	8 1st Contact Fax:	None
)		1st Contact Evening Phor	ne: (817) 313-815	8 1st Contact E-Mail:	michaeloller.1@gmail.com
3.	□ This organization is also providing the following additional contact and information for our organization:     □ 2nd Contact Name: David Ramos				tion for our organization:
2nd Contact Mailing Address: 831Rolling Oaks Drive					
		2nd Contact City:	Giddings	2nd Contact Zip Code	: 78942
		2nd Contact Day Phone:	(512) 677-835	2 2nd Contact Fax:	None
		2nd Contact Evening Phon	ne: (512) 677-835	2 2nd Contact E-Ma	ail: dr.dave@verizon.net

4. Boundary Description and Map: Provide a written description of the geographical boundaries of the neighborhood organization. (Example: North boundary is Main St, East boundary is a railroad track, South boundary is First St and West boundary is Jones Ave) Submit a boundary map. The boundary map should be legible, clearly marked with the geographical boundaries of the neighborhood organization, and indicate the location of the proposed development. The written description and boundary map should have the same geographical boundaries.

Written Boundary Description:

Rolling Oaks, Blocks 1,2,3 & 4 bounded by Oakbend Lane to the North, Lazy Oaks to the East, Moosy Oaks to the South and Rollling Oaks Drive to the West. Located in Lee County, Giddings, Texas. See attached street map. Note: Boundaries are highlighted in green and development area is highlighted in red.



<b>5</b> .		This organization certifies that the boundaries of this organization include the proposed Development site in its entirety. This organization acknowledges that annexations after March 1, 2011 are not considered eligible boundaries and a site that is only partially within the boundaries will not satisfy the requirement that the boundaries contain the proposed Development site.
6.		This organization certifies that it meets the definition of "Neighborhood Organization"; defined as an organization of persons living near one another within the organization's defined boundaries that contain the proposed Development Site and that has a primary purpose of working to maintain or improve the general welfare of the neighborhood. This organization further certifies that it is a (must check on of the following boxes):
		☐ Homeowners Association
		☐ Property Owners Association
		Resident Council and our members occupy the existing development
		□ Other
7.	pro min	rtification of Record: Choose one box. Registration with the county or with the Secretary of State both requires of of registration. All 3 selections require evidence of the organization's existence (ex. bylaws, newsletter, outes, etc.) and the process to provide notice to persons living within the boundaries to join or participate in the cirs of the organization (ex: letter, posting notice, etc.).
	•	This organization certifies that it was:
,	į	On record, as of March 1, 2011, with the county in which the development is proposed to be located. (Attach documentation from the county of registration and required documentation)
	1	On record, as of March 1, 2011, with The Secretary of State as an incorporated entity in good standing. (Attach documentation from the Secretary of State of registration and required documentation)
		Requesting to be on record, as of March 1, 2011, with The Texas Department of Housing and Community Affairs (the "Department"). (Attach required documentation)
8.		tement of Support/Opposition: (Choose only one box and clearly and concisely state at least one or more son(s) for the organization's support/opposition; use additional sheets, as needed.)
		This organization certifies that we:
		Support the application for Competitive Housing Tax Credits referenced above for the following reasons:  We support the proposed new housing in our neighborhood and look forward to welcoming the new families that will consider Rolling Oaks their home. It will be great to see that these long time vacant lots will be built on and provide much needed housing in our community and improve the quality of our neighborhood.
)		Opprove the application for Competitive Housing Tax Credits referenced above for the following reasons:

Initials of Signer

#### 9. Certify the following:

- March 1, 2011 This organization acknowledges that this form and attachments must be submitted no later than March 1, 2011
- This organization certifies that it was not formed by any Applicant, Developer or any employee or agent of any Applicant in the 2011 Competitive Housing Tax Credit Application Round; the organization, and any members, did not accept money or a gift to cause the neighborhood organization to take its position of support or opposition; the Applicant, Developer or any employee or agent of any Applicant has not provided any assistance, other than education and information sharing, to the neighborhood organization for any application in the Application Round (i.e. hosting a public meeting, providing the "TDHCA Information Packet for Neighborhoods" to the neighborhood organization, or referring the neighborhood organization to TDHCA staff for guidance are acceptable forms of assistance); and that the Applicant, Developer or any employee or agent of any Applicant has not provided any "production" assistance for any application in the Application Round (i.e. use of fax machines owned by the Applicant, use of legal counsel related to the Applicant, delivery of form or assistance drafting a form).
- This organization acknowledges that this completed form and required attachments must be submitted to Texas Department of Housing and Community Affairs, Attention: Director of Multifamily Finance, Neighborhood Input, P.O. Box 13941 (MC 332-10), Austin TX 78711-3941. For overnight or courier delivery use the following physical address: 221 East 11th Street, Austin TX 78701-2410. Do not use P.O. Box address for overnight or courier delivery. Form and Attachments may also be faxed to (512) 475-1895 or toll free at (800) 733-5120.
- This organization certifies that all certifications contained herein are true and accurate. (First and Second Contacts must sign below):

Mulufleh	2-22-11
(First Contact Signature)	(Date)
Michael Oller (Printed Name)	President (Title)
(Second Contact Signature)	2-22-11 (Date)
Dave Ramos (Printed Name)	Treasurer, and Secretary (Title)

Corporations Section P.O.Box 13697 Austin, Texas 78711-3697



Hope Andrade Secretary of State

## Office of the Secretary of State Packing Slip

February 18, 2011 Page 1 of 1

Michael Oller PO Box 658 Mansfield, TX 76063

**Batch Number: 35543540** 

Batch Date: 02-18-2011

**Client ID: 337327085** 

Return Method: Delivery Service

Walker Michael Oller

Phone No: 8173138158

Document Number	Document Detail	Filing Number / Name	Page Count	Fee
355435400002	Expedited	Rolling Oaks Neighborhood Organization	0	\$25.00
355435400002	Certificate of Formation	Rolling Oaks Neighborhood Organization	0	\$25.00
		Total Documer	ıt Fees	\$50.00

Payment Type	Payment Status	Payment Reference	Amount	
Check	Received	2566		
		Total Payments Received	\$50.00	
		Total Amount Charged to Client Account	\$0.00	
		Total Amount Credited to Client Account	\$0.00	

Note:

This is not a bill. Please do not send any payments until the monthly statement is received.

Any amount credited to Client Account may be refunded upon request. Refunds (if applicable) will be processed within 10 business days. Acknowledgement of Filing Document(s) (if present) is attached.

User ID: VTOBIAS



#### Office of the Secretary of State

February 18, 2011

Michael Oller PO Box 658 Mansfield, TX 76063 USA

RE: Rolling Oaks Neighborhood Organization

File Number: 801386089

It has been our pleasure to file the certificate of formation and issue the enclosed certificate of filing evidencing the existence of the newly created nonprofit corporation.

Nonprofit corporations do not automatically qualify for an exemption from federal and state taxes. Shortly, the Comptroller of Public Accounts will be contacting the corporation at its registered office for information that will assist the Comptroller in setting up the franchise tax account for the corporation. Information about franchise tax, and contact information for the Comptroller's office, is available on their web site at http://window.state.tx.us/taxinfo/franchise/index.html. For information on state tax exemption, including applications and publications, visit the Comptroller's Exempt Organizations web site at http://window.state.tx.us/taxinfo/exempt/index.html. Information on exemption from federal taxes is available from the Internal Revenue Service web site at www.irs.gov.

Nonprofit corporations do not file annual reports with the Secretary of State, but do file a report not more often than once every four years as requested by the Secretary. It is important for the corporation to continuously maintain a registered agent and office in Texas as this is the address to which the Secretary of State will send a request to file a periodic report. Failure to maintain a registered agent or office in Texas, failure to file a change to the agent or office information, or failure to file a report when requested may result in the involuntary termination of the corporation. Additionally, a nonprofit corporation will file documents with the Secretary of State if the corporation needs to amend one of the provisions in its certificate of formation. If we can be of further service at any time, please let us know.

Sincerely,

Phone: (512) 463-5555

Prepared by: Virginia Tobias

Corporations Section Business & Public Filings Division (512) 463-5555 **Enclosure** 

TID: 10286

Fax: (512) 463-5709

Dial: 7-1-1 for Relay Services Document: 355435400002



#### Office of the Secretary of State

## CERTIFICATE OF FILING OF

Rolling Oaks Neighborhood Organization File Number: 801386089

The undersigned, as Secretary of State of Texas, hereby certifies that a Certificate of Formation for the above named Domestic Nonprofit Corporation has been received in this office and has been found to conform to the applicable provisions of law.

ACCORDINGLY, the undersigned, as Secretary of State, and by virtue of the authority vested in the secretary by law, hereby issues this certificate evidencing filing effective on the date shown below.

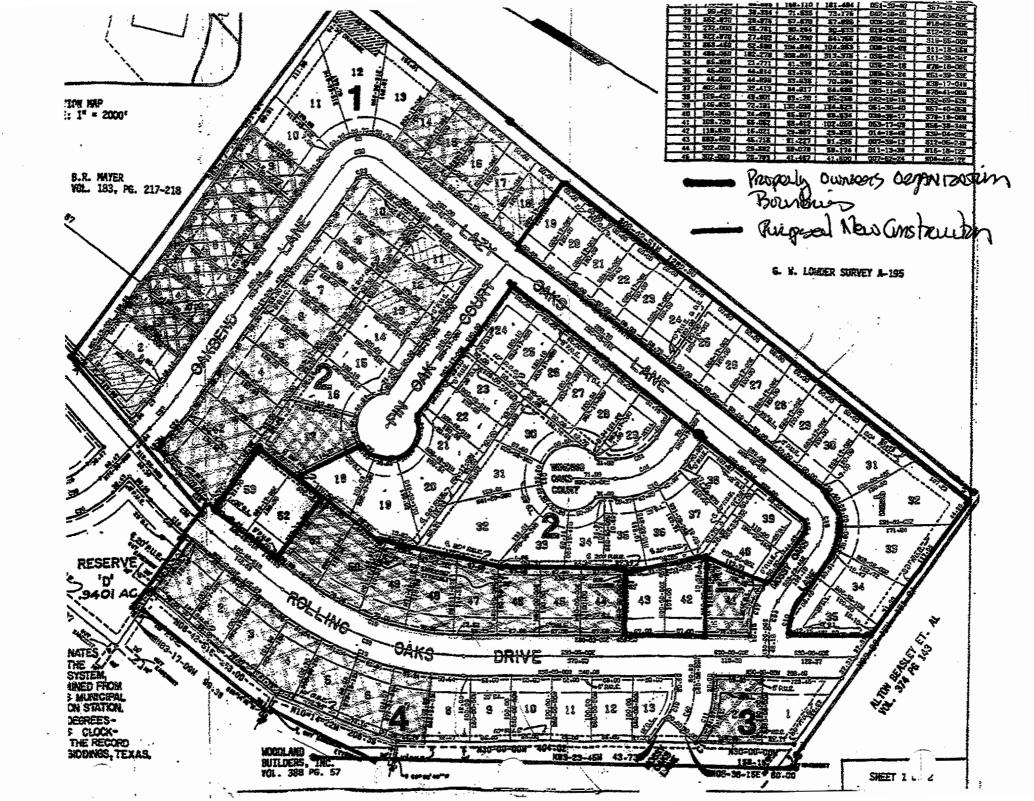
The issuance of this certificate does not authorize the use of a name in this state in violation of the rights of another under the federal Trademark Act of 1946, the Texas trademark law, the Assumed Business or Professional Name Act, or the common law.

Dated: 02/18/2011

Effective: 02/18/2011



Hope Andrade Secretary of State



#### **Neighborhood Organization Bylaws**

### Bylaws of the

#### **Rolling Oaks Neighborhood Organization**

#### A Texas Nonprofit Corporation

#### **Article I. Name and Purpose**

Section 1.01: NAME. The NAME of this organization shall be the Rolling Oaks Neighborhood Organization, Inc. hereafter referred to as THE ORGANIZATION. It shall be a nonprofit organization incorporated under the laws of the State of Texas.

Section 1.02: PURPOSE: The Bylaws shall govern the Corporation and its members and facilitate the fulfillment of the purposes provided in the Articles of Incorporation.

The general purposes for which the Organization is organized are for the efficient preservation and improvement of the values within the community and subdivision of Rolling Oaks, County of Lee, Giddings, State of Texas. The specific purposes for which the organization is organized are as follows:

- (a) To protect existing protective covenants of record relating to the subdivision and facilitate enforcement of city ordinances affecting the subdivision.
- (b) To serve in disseminating communications of notices of matters of common interest to the members of this organization.
- (c) To formulate and recommend for consent and enforcement by the members of the Organization any policies, standards or regulations relating to the improvement, maintenance and preservation of private property owned by said members which might further the general purposes above described and to prevent community deterioration.
- (d) To collect and disburse membership assessments and charges to further any of the above described general or specific purposes.

#### Article II. MEMBERSHIP.

SECTION 2.01: ELIGIBILITY FOR MEMBERSHIP. Any owner of property in, the Rolling Oaks Addition, Blocks 1,2,3,4 and Property described as: RC262621 A195 LOWDER, G.W. TRACT C012, and/or bounded by Oakbend Lane to the North, Lazy Oaks to the East, Mossy Oaks to the South and Rolling Oaks Drive to the west, Lee County, Giddings, Texas, is eligible for Membership in the Organization upon [full payment of the annual dues, and] completion of an Application for Membership form.

Section 2.02: HONORARY MEMBERSHIP. Any person may acquire Honorary membership in the Organization upon full payment of the membership dues, by a majority vote of the Membership at a regularly scheduled meeting. Honorary Membership entitles the person to all corespondents and free participation in neighborhood events for one year from the date of membership. Honorary Membership does not, however, include voting rights.

Section 2.03: ANNUAL DUES. The amount required for annual dues shall be \$25.00 each year, unless changed by a majority vote of the members in attendance at an annual meeting. Membership enrollment will take place each January. Full payment of the annual dues will entitle the Property Owner to full membership privileges for one year. Dues may, on occasion, be paid by donation of comparable products or services to the Organization, by prior approval of the Officers of the Organization.

Section 2.04: VOTING RIGHTS. The full payment of the annual dues will entitle one person over age eighteen in the Member's household (excluding Honorary Members) or if such case exists that a person or entity has multiple properties to one vote per home/lot in Organization elections.

Section 2.05: TERMINATION OF MEMBERSHIP. Membership in the Organization is automatically terminated whenever the Member is in default of payment of the annual dues. A member may also be removed by a majority vote of the membership.

Section 2.06: RESIGNATION. Any Member may resign by filing a written resignation with the Secretary of the Organization. Such resignation shall not relieve the resigning Member of the obligation to pay any dues, assessments, or other charges theretofore accrued and unpaid. Upon resignation, however, the resigning Member will be refunded any unaccrued dues on a pro-rated basis. And/Or, when the Member moves from the neighborhood.

#### ARTICLE III. OFFICERS.

Section 3.01: OFFICERS. The Organization shall have the following officers:

- 1) President,
- 2) Vice-President,
- 3) Treasurer, and Secretary.

Section 3.02: ELECTION OF OFFICERS. The Officers shall be elected by majority vote at the annual meeting of the full membership.

Section 3.03: TERM OF OFFICE. The Officers shall serve a one-year term, with no limitations on future terms.

Section 3.04: DUTIES. The duties of the Officers are as follows:

- 1) The **PRESIDENT** shall be the principal executive officer of the Organization and shall preside over all meetings, represent the Organization on public occasions, and make such committee appointments from the membership as shall be deemed advisable for the effective conduct of the work of the Organization.
- 2) The VICE-PRESIDENT shall assist the President as the President requests, and represent the Organization on appropriate occasions. The Vice-President shall also, in the absence or disability of the President, perform the duties and exercise the powers of the President of the Organization.
- 3) The TREASURER shall collect, safeguard, disburse and make periodic reports of all funds collected in the name of the Organization.
- 4) The SECRETARY shall keep attendance records and record the proceedings of all meetings, maintain adequate records of the Organizations activities, and conduct such official correspondence as shall be required.
- 5) The duties of the officers shall not be limited as enumerated above, but they may discharge in addition such duties as are assigned by the Organization Membership.
- 6) Unless so authorized, no officer shall have any power or authority to bind the Organization by any contract or engagement, to pledge its credit, or to render if liable pecuniarily for any purpose or in any amount.

Section 3.05: VACANCIES AND REMOVAL FROM OFFICE. Any Officer may be removed by a majority vote of the members of the Organization (excluding the Officer to be removed). Upon the death, removal, resignation, or incapacity of an Officer of the Organization, a majority of the Organization shall elect a successor.

Section 3.06: MANAGEMENT. The Organization shall be managed by the Officers so elected, with powers consistent with the Articles of Incorporation and these Bylaws of the Organization.

#### ARTICLE IV. MEETINGS OF MEMBERS.

Section 4.01: PLACE OF MEETINGS. Meetings of the Members shall be held at the principal business office of the Organization or at any other place the President or a majority of the Members may from time to time select.

Section 4.02: REGULAR MEETINGS. Regular meetings of the Organization shall be held semi annually at a time and place designated by the President.

Section 4.03: ANNUAL MEETING. An annual meeting of the Members shall be held in the month of January of each year, if possible. At such meeting, the Members shall elect the Officers of the Organization, receive reports on the affairs of the Organization, and transact any other business which is within the power of the Members. If an annual meeting has not been called and held within six months after the time designated for it, any Member may call the annual meeting.

Section 4.04: SPECIAL MEETINGS. Special meetings of the Members may be called by the President, or by a majority of the Officers of the Organization.

Section 4.05: NOTICE OF MEETINGS. A written or printed notice of each meeting, stating the place, day, and hour of the meeting, shall be given by the Secretary of the Organization, or by the person authorized to call the meeting, to each Member of record entitled to vote at the meeting. This notice shall be given at least seven (7) days before the date named for the meeting, with the exception of Regular Monthly Meetings for which, once a firm date, time and place have been publicized to all the members, no further notice shall be required.

Section 4.06: QUORUM. The Members present at any properly announced meeting shall constitute a quorum at such meeting.

#### ARTICLE V. VOTING.

Section 5.01: VOTING. All issues shall be decided by a majority vote of members present at the meetings.

Section 5.02: VOTING BY MAIL. Where Officers are to be elected by Members, or any changes in the Bylaws are to be voted on, or any other election is to be made whereby a count of the votes of all members may be desired, such election may be conducted by mail or by distribution ballot in such manner as the officers of the Organization shall determine advisable.

#### ARTICLE VI. COMMITTEES.

Section 6.01: AUTHORIZATION TO ESTABLISH COMMITTEES. The Organization may establish committees as deemed necessary to pursue its stated objectives. Members of Committees shall be appointed by the President.

#### ARTICLE VII. FINANCES.

Section 7.01: EXPENDITURES. Expenditures of funds amounting to over Five Hundred Dollars (\$500) in any month must be approved by majority vote of the Membership present at any properly-announced meeting of the Membership. Printing of Notices, Directories and Newsletters etc. are exempt by this rule.

Section 7.02: FINANCIAL REPORTS. Semi Annual and Annual Financial Reports shall be prepared by the Treasurer and presented to the Members at the quarterly and annual meetings.

#### ARTICLE VII. AMENDMENTS.

Section 8.01: PROCEDURE. These Bylaws may be amended by a two-thirds majority vote of those present at any regular meeting of the Members of the Organization, provided seven days written notice of the proposed amendment and of the meeting is given.

#### ARTICLE IX. ACCEPTANCE OF BYLAWS

Section 9.01: VOTING. Acceptance of these Bylaws shall be by a two-thirds majority vote of those present at any regular meeting of the Members of the Organization, provided written copies of the Bylaws and written notice of the meeting is given to all Members at least seven days prior to the meeting.

#### ARTICLE X. NON-COMPLIANCE WITH BYLAWS.

Section 10.01: NON-COMPLIANCE PENALTIES. Noncompliance with the Bylaws of the Organization may result in termination of membership for the offender, upon a two-thirds majority vote by the membership of the Organization. Under no circumstance will noncompliance with any section of these Bylaws constitute the forfeiture of the rights of the Organization to exist or the rights of the Organization.

#### Rolling Oaks Neighborhood Organization New Membership / Renewal Application

Membership dues are payable each year by January 1<sup>st</sup>. The amount for annual membership is \$25.00. Please complete to following information and make your checks payable to: Rolling Oaks Neighborhood Organization. You will be notified by the board and members on your acceptance.

NAME /NAMES:			····
ADDRESS:			
PHONE NMBERS: Home			
EMAIL:			
Do you wish to have your name and number in the	community directory?	Yes No	(please circle)
In an effort to keep the Organization's emergency cont recent information: THIS IS VOLUNTARY	act information current ple	ase provide u	s with your most
Emergency contact name:	- topo		
Relationship:			
Emergency Number:			
Comments or Suggestions:			

After completing this application, present the form along with the required annual dues to a board member or bring the application to a scheduled board member meeting. Thank you in advance for making the effort to improve our community

118 E. RICHMOND STREET, GIDDINGS, TX 78942

979 540-2710 FAX 979 542-0950

November 3, 2010

Mr. Michael Gerber, Executive Director Texas Department of Housing and Community Affairs 211 E. 11<sup>th</sup> Street Austin, TX 78701

Re: Villas of Rolling Oaks

Dear Mr. Gerber:

I would like to express my support for the development of the Villas of Rolling Oaks, which I understand is located on 13 lots in the Rolling Oaks subdivision in Giddings, Texas.

I have met with a representative of the developer and believe the quality development they propose will be a benefit to the surrounding neighborhood and city as a whole. I believe the City of Glddings is in need of additional single-family rental housing that benefits our working families. The use of State HOME funding to finance this development supports the city by bringing in outside funding to bolster the cities limited resources for advancing the housing needs of the community.

If you have any questions, you may contact me at (979) 540-2710 or <a href="mailto:charliebrown@giddings.net">charliebrown@giddings.net</a>. Thank you for your consideration of this development.

Sincerely,

Mayor Brown

#### City of Giddings, Texas

#### RESOLUTION NO. 292-2011

WHEREAS, GS Old Denton Housing, LP has proposed a development for affordable rental housing at up to 40 lots in the Rolling Oaks Subdivision named Villas of Giddings in the City of Giddings, Texas;

**WHEREAS,** GS Old Denton Housing, LP intends to submit a joint application to the Texas Department of Housing and Community Affairs (TDHCA) for 2011 Housing Tax Credits and HOME Investment Partnership Program funds for Villas of Giddings;

WHEREAS, §49.9(a)(5), Texas Administrative Code, which gives Housing Tax Credit points for the commitment of development funding by local political subdivisions, states that the TDHCA HOME Program funds will not qualify for points in this category "unless a resolution is submitted with the application from the Local Political Subdivision authorizing that the Applicant act on behalf of the Local Political Subdivision in applying for HOME or Housing Trust Funds from TDHCA for the particular application."

NOW, THEREFORE, BE IT RESOLVED BY THE CITY COUNCIL OF THE CITY OF GIDDINGS:

City of Giddings, appoints GS Old Denton Housing, LP to act on its behalf in applying for TDHCA HOME funds for Villas of Giddings.

PASSED, APPROVED, AND RESOLVED this 7th day of March 2011.

Annie o zono o concessione de la constitución de zono o concessione de la constitución de

City of Giddings

Charlie Brown, Mayor

## 11142- Veteran's Place

#### MULTIFAMILY FINANCE DIVISION BOARD ACTION REQUEST July 18, 2011

#### **Requested Action**

Deny the Applicant's appeal to reinstate four points for Application #11142, Veteran's Place.

**WHEREAS**, an application for tax credits was submitted for Veteran's Place on March 1, 2011; and

WHEREAS, points were requested in the Application under §49.9(a)(16)(E) of the 2011 Qualified Allocation Plan (QAP) for Developments considered to be located in a High Opportunity Area, particularly including the use of a four story or greater building with structural parking that is located within one quarter mile of existing major bus transfer centers, regional or local commuter rail transportation stations, and/or Transit Oriented Districts; and

**WHEREAS**, the submitted Application did not include structural parking component as required in order to be considered a High Opportunity area; therefore.

**BE IT RESOLVED**, that the appeal of #11142, Veteran's Place is hereby denied as presented in this meeting.

#### **Background**

Veteran's Place is a proposed 149-unit New Construction Development targeting the general population in Dallas.

The Applicant requested points under §49.9(a)(16)(E) of the QAP for Development Location; specifically, developments located in a high opportunity area. However, staff determined through review of the application that the Applicant was ineligible for the points requested because the development plan included all of the components required to qualify for being in a high opportunity with the exception of the structural parking for the development. The application for Veteran's Place includes the use of a four story building but also includes surface parking associated specifically with the development.

The Applicant's appeal stated that Veteran's Place is part of a much larger development plan that will include structured parking in the form of a parking garage to be available to everyone who uses the facilities planned in this larger development. The appeal further states that designated parking spaces for the residents of the tax credit Development will be provided. While it indicates that the larger development will include the structured parking component that will qualify for the points requested under this item, the Department has not received any information regarding this larger development plan. Additionally, a Memorandum of Understanding or other

formal agreement between the master developer and the tax credit Applicant to provide the structured parking to residents free of charge was not included in the application submission. It is also worth noting that the cost associated with the structural parking required for the point request is not reflected in the development costs for Veteran's Place which is in part why preference would be given to such a higher cost development. Therefore, providing points for an amenity not accounted for in the development's costs provides the Applicant with an unfair advantage over other Applicants who selected points for the exact same item and included the structural parking, along with the corresponding cost of constructing such parking, in their development plan.

Staff recommends denial of the appeal.



#### TEXAS DEPARTMENT OF HOUSING AND COMMUNITY AFFAIRS

www.idisca.state.txc.us

Rick Perry GOVERNOR BOARD MEMBERS
C. Kent Conine, Chair
Tom H. Gann, Vice Chair
Leslie Bingham-Escarefio
Lowell A. Keig
Juan S. Muñoz, Ph.D
J. Paul Oxer

June 23, 2011

Writer's direct # (512) 475-1676
Email: raquel\_morales@tdhcq.state.tx.us

Mr. Dru Childre Sapphire Road Development-Patriot Crossing South, LLC P.O. Box 797648 Dallas, TX 75379-7648

RE: Appeal of Scoring Notice for #11142, Veteran's Place

Dear Mr. Childre:

I have carefully reviewed the appeal received on June 8, 2011, by the Texas Department of Housing and Community Affairs (the "Department"), regarding your request to reinstate 4 points for Development Location pursuant to §49.9(a)(16)(E) of the 2011 Qualified Allocation Plan and Rules (QAP).

The points requested were not awarded because the proposal submitted in the tax credit application does not include structural parking as required in order to be considered a High Opportunity area. The application for Veteran's Place includes the use of a four story building but also includes surface parking associated specifically with the tax credit development.

You appeal that Veteran's Place is part of a much larger development plan that will include structured parking in the form of a parking garage to be available to everyone who uses the facilities planned in this larger development. You indicate that designated parking spaces for the residents of the tax credit application will be provided. While you indicate that the larger development will include the structured parking component that will qualify for the points requested under this item, the Department has not received any information regarding this larger development plan. Additionally, a Memorandum of Understanding or other formal agreement between the master developer and the tax credit Applicant to provide the structured parking to residents free of charge was not included in the application submission. It is also worth noting that the cost associated with the structural parking required for the point request is not reflected in the development costs for Veteran's Place. Therefore, providing points for an amenity not accounted for in the development's costs provides the Applicant with an unfair advantage over other Applicants who selected points for the exact same item and included the structural parking, along with the corresponding cost of constructing such parking, in their development plan.

Your appeal is denied.

Appeal of Scoring Notice for #11142, Veteran's Place June 23, 2011 Page 2

Pursuant to your request your appeal will be placed on the agenda for the July 18<sup>th</sup> Board meeting. If you wish to submit additional documentation for the Board appeal, please submit that information to the Department no later than 5:00 p.m. on June 29, 2011. If you have any questions, please do not hesitate to contact Raquel Morales at 512-475-1676 or raquel.morales@tdhca.state.tx.us.

Sincerely

Timothy K. Irvine Acting Director

Rbm

cc;



#### Housing Tax Credit Program - 2011 Application Round Scoring Notice - Competitive Housing Tax Credit Application

#### Appeal Election Form: 11142, Veterans Place

I am in receipt of my 2011 scoring notice and am filing a formal appeal to the Executive Director on or before Wednesday, June 8, 2011.

I	ſ	my appeal is	Ú	denied b	ÿ	the	Exec	ut	iv	e D	irector,:
---	---	--------------	---	----------	---	-----	------	----	----	-----	-----------

documention to the Executive Director will be utilized.	
I do not wish to appeal to the Board of Directors.	
e: If you do not wish to appeal this notice, you do not need to	submit this form.
Signed	
Signed MANAGBL	

Please fax or email to the attention of Raquel Morales:

Fax: (512) 475-0764 or (512) 475-1895

Email: mailto:raquel.morales@tdhca.state.tx.us

#### Veterans Place Sapphire Road Development Patriot Crossing South, LLC

June 8, 2011

Mr. Michael Gerber
Texas Department of Housing and Community Affairs
221 East 11th Street
Austin, Texas 78701

RE:

TDHCA #11142, Veterans Place

Dear Mr. Gerber,

Please accept this letter as a formal Appeal to Staff's decision to not award Veteran's Place application the 4 points requested for Selection category §49.9(a)(16) – Development Location.

We are claiming 4 points under the Development Location category based on the Development being located in a High Opportunity area. Developments located in a High Opportunity area must consist of a four story or greater living facility with structural parking that is proposed to be located within one-quarter mile of existing major bus transfer centers and/or Transit Oriented Districts. Veteran's Place will provide every one of these catagories.

As evidenced by the attached Master Development, Veteran's Place is part of a much larger development that will service and honor the Veterans of the United States that live in the Dallas area. It will consist of affordable housing for Veterans and their families, a Veterans Museum, a Pedestrian sky-bridge that will provide easy, comfortable access to the VA Hospital, and much needed medical office space, along with a retail and restaurant component. In addition to all of the facilities, Veteran's Place Master Development will provide structured parking that will be available to everyone who uses any and all of these facilities.

While dealing with the City of Dallas and complying with their parking ordinance, Veteran's Place affordable housing will provide the required parking spaces for the residence of Veteran's Place apartment living. These designated parking spaces will be available to, and only to, the residence and will have a separate entrance gate specific to the residents.

TDHCA Staff decided to remove the requested 4 points because they feel that Veteran's Place does not qualify as a High Opportunity area because of the structured parking situation. Veteran's Place will in fact include structural parking and that was explained in our Deficiency Response packet submitted on April 21, 2011 (included).

The consideration and approval of adding the 4 points back to the Veteran's Place scoring summary would be greatly appreciated by not only the residents that will live at Veteran's Place but all the individuals that will benefit from the overall Master Development.

Sincerely,

Dru Childre

Authorized Representative

Dru Cheller

Sapphire Road Development Patriot Crossing South, LLC



#### MULTIFAMILY FINANCE PRODUCTION DIVISION Housing Tax Credit Program - 2011 Application Round Scoring Notice - Competitive Housing Tax Credit Application

Sapphire Road Development - Patriot Crossing South, LLC

Yigal Lelah

P.O. Box 797648

Dallas, TX 75379-7648 Phone #: (214) 232-7700 Fax #: (972) 381-9400

Email:

yigal@veteransplace.net

Date Issued: June 01, 2011

THIS NOTICE WILL ONLY BE TRANSMITTED VIA EMAIL

Second Email: <u>vspicer@statestreethousing.com</u>

RE: 2011 Competitive Housing Tax Credit (HTC) Application for Veterans Place, TDHCA Number: 11142

Attention: Yigal Lelah

The Texas Department of Housing and Community Affairs (the "Department") has completed its Eligibility and Selection Criteria Review of the Application referenced above as further described in the 2011 Qualified Allocation Plan ("QAP"). Below, a summary is provided of the score requested, as calculated by the Applicant, followed by the score requested, as calculated by the Department. The two numbers differ if the Applicant's calculation was incorrect. The next score shown is the score awarded to the Application by the Department, followed by the difference between the score requested (as calculated by the Department) and the score awarded. An explanation of the reason(s) for any differences, including points denied, is provided at the top of the second page of this notice. The next scoring items show the number of points awarded for each of the three categories for which points could not be requested by the applicant: §49.9(a)(2) Quantifiable Community Participation (QCP); §49.9(a)(6) Level of Community Support from State Representative or State Senator; §49.9(a)(11) Demonstration of Community Input other than QCP. This is followed, in bold, by the final cumulative number of points awarded by the Department to the Application.

Please note that if you were awarded points under §49.9(a)(5), or (26) of the 2011 QAP this notice only provides an explanation of any point deductions for those items. In addition, note that should this application receive an award of tax credits, at the time the executed Commitment Notice is required to be submitted, the Applicant or Development Owner must provide evidence of a commitment approved by the governing body of a local political subdivision for the sufficient local funding and a commitment approved by a qualifying private, state, or federal source to the Department. Qualifying sources other than those submitted in the Application may be submitted to the Department at the time the executed Commitment Notice is required to be submitted pursuant to §49.9(a)(5) and (26) of the 2011 QAP.

To the extent that a threshold review is not yet completed for this application the final score may still change, in which case you will be notified.

Allocation: Urban	Set Asides:	□ USDA	□ Non Profit	□ At Risk	
Score Requested by Applicant (Does not incl	ude points for	§§49.9(a)(2),	(6) or (11) of the	2011 QAP):	172
Score Requested as Calculated by Departmen	nt (Does not in	clude points f	or §§49.9(a)(2), (	(6) or (11) of the 2011 C	(AP): 172
Score Awarded by Department (Does not inc	lude points for	§§49.9(a)(2)	, (6) or (11) of th	e 2011 QAP):	168
Difference between Requested and Awarded (Does not include points for §§49.9(a)(2), (6) or (11) of the 2011 QAP):					
Points Awarded for §49.9(a)(2), Quantifiable	Community F	Participation:			24
Points Awarded for §49.9(a)(6), Input from §	State Senator o	r Representat	ive:		0
Points Awarded for §49.9(a)(11), Community	y Input Other t	han QCP:			0
Final Score Awarded to Application by De	epartment:				192



# MULTIFAMILY FINANCE PRODUCTION DIVISION Housing Tax Credit Program - 2011 Application Round Scoring Notice - Competitive Housing Tax Credit Application

#### Page 2 of Final Scoring Notice: 11142, Veterans Place

Explanation for Difference between Points Requested and Points Awarded by the Department (explanation does not include points for §§49.9(a)(2), (6) and (11)):

§49.9(a)(16) - Development Location (4 pts): Applicant requested points for being in a High Opportunity area as defined in 49.5(d)(3)(i); however, while the proposed development includes the use of a four story building it does not include structural parking. The site plan submitted with the application reflects surface parking only associated with the tax credit development. Applicant has indicated that a parking garage will be built in the future and not related to the tax credit application; however, points requested and awarded must be associated to the tax credit application rather than future unrelated development.

A formal appeals policy exists for the Competitive HTC Program. If you wish to appeal this scoring notice (including Set-Aside eligibility), you must file your appeal with the Department no later than 5:00 p.m. (CST), Wednesday, June 8, 2011. If an appeal is denied by the Executive Director, an Applicant may appeal to the Department's Board.


In an effort to increase the likelihood that Board appeals related to scoring and Set-Asides are heard at the Board meeting, the Department has provided an Appeal Election Form for all appeals submitted to the Executive Director. In the event an appeal is denied by the Executive Director, the form requests that the appeal automatically be added to the Board agenda.

If you have any concerns regarding potential miscalculations or errors made by the Department, please contact Raquel Morales by facsimile at (512) 475-0764 or by email at raquel.morales@tdhca.state.tx.us.

Sincerely,

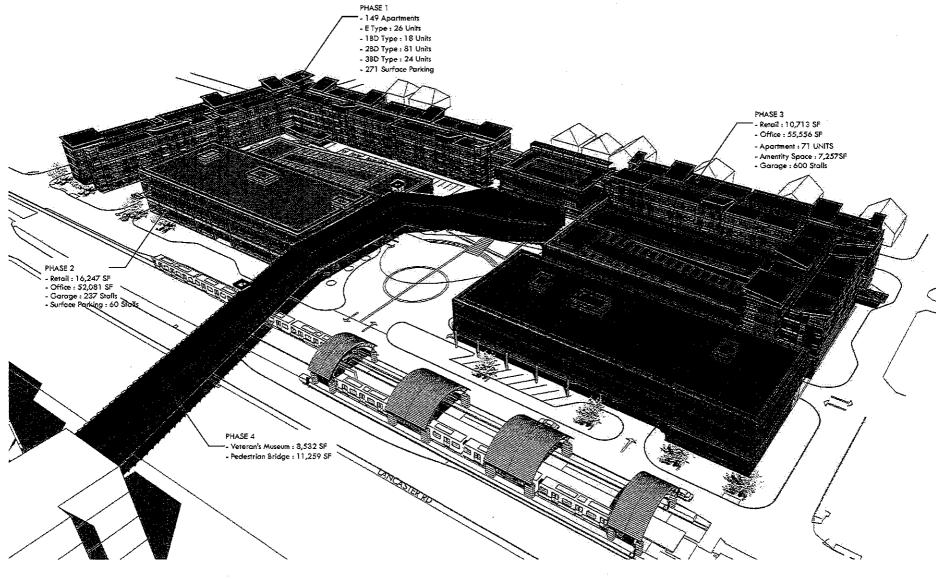
Robbye Meyer

Robbye Meyer Director of Multifamily Finance









#### Veterans Place Sapphire Road Development Patriot Crossing South, LLC

#### **Deficiency Response**

April 21, 2011

TDHCA Liz Cline

TDHCA - Multifamily Housing Specialist

(512) 475-3227

liz.cline@tdhca.state.tx.us

RE:

TDHCA #11142, Veterans Place; Deficiency Notice dated April 15, 2011

Liz,

This letter is in response to your Deficiency Notice dated April 15, 2011. Below I have listed each item and provided its respective response labeled underneath.

**Eligibility:** 

Request:

1. Volume 1, Tab 2, Rent Schedule:

Response:

Enclosed is a revised Rent Schedule and all applicable exhibits indicating the

correct percentage breakdown of units.

Request:

2. Volume 3, Tab 2, Design Items:

Response:

Revised floor plans labeling the location of the elevators are enclosed.

Request:

3. ESA:

Response:

A statement from the ESA report provider is enclosed.

Request:

4. ESA:

Response:

A statement from the ESA report provider is enclosed.

Request:

5. Appraisal:

Response:

A statement from the Appraisal report provider is enclosed.

Selection:

Request:

1. Volume 4, Tab 7, Rent Levels of Units:

Response:

A revised Rent Schedule indicating the correct number of units at the 30%

or 50% levels and all the applicable exhibits are enclosed.

Request:

2. Volume 4, Tab 11, Input Other Than QCP:

Response:

Evidence of the services provided and the area serviced by the organization

is enclosed.

Request:

3. Volume 4, Tab 13, Community Revitalization:

Response:

A revised exhibit indicating the correct option the Applicant is intending to

request points under is enclosed.

Request: Response: 4. Volume 4. Tab 16, Development Location:

The proposed Veterans Place development consists of one, four story residential building with the structured parking as a separate building. The site plan does not reflect the "future parking garage" due to the fact that it will not be constructed using Tax Credit proceeds within the financing. Veterans Place proposed housing development is one component of a larger Planned Development coordinated with the City of Dallas that will service Veterans, and more specifically disabled Veterans, that require periodic visits to the Veterans Hospital. The "future parking garage" will be constructed at the same time as the Veterans Place affordable housing community.

Request:

5. Volume 4, Tab 26, Leveraging of Private, State, & Federal Resources:

Response:

A statement that from the resource provider is enclosed.

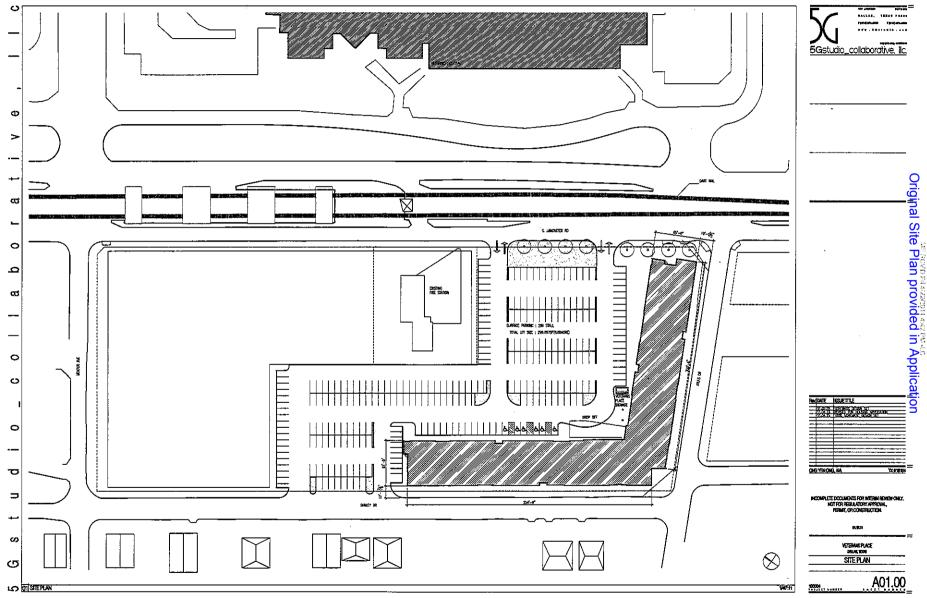
Please contact me at 214-850-2842 or dru@statestreethousing.com if you need any additional information.

Sincerely

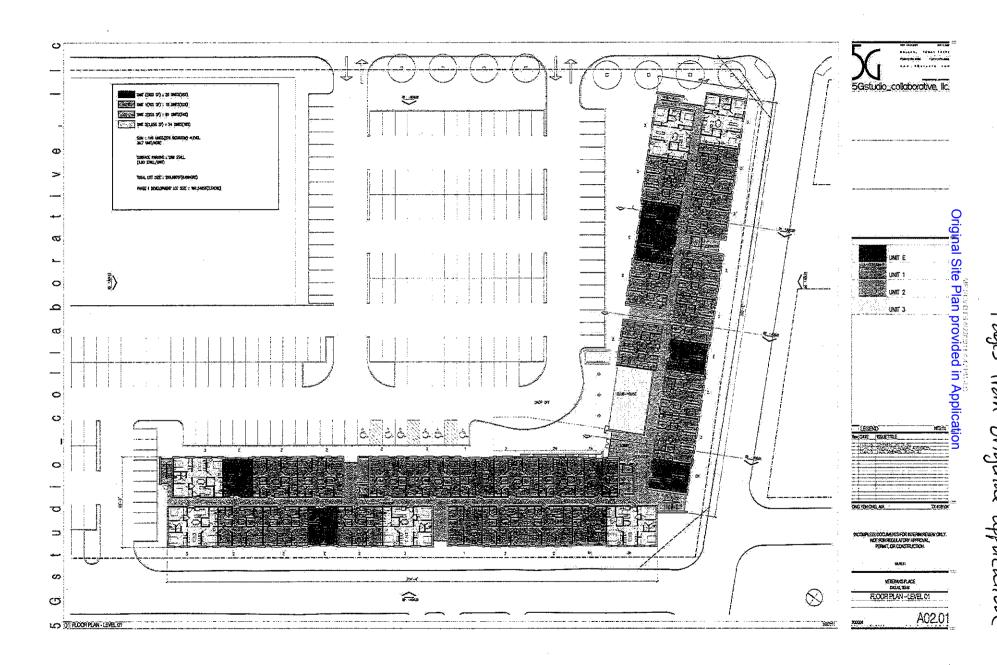
Dru Childre

Authorized Representative

Sapphire Road Development Patriot Crossing South, LLC



Original Site Plan provided in Application



# 11157- Andalusia Pointe (withdrawn)

# 11169- Merritt Bryan Station Senior Village

#### MULTIFAMILY FINANCE DIVISION BOARD ACTION REQUEST July 18, 2011

#### **Requested Action**

Deny the Applicant's appeal to reinstate fourteen points to the final score for Application #11169, Merritt Bryan Station Senior Village.

**WHEREAS**, an application for tax credits was submitted for Merritt Bryan Station Senior Village on March 1, 2011; and

**WHEREAS**, the Applicant was not awarded fourteen points for Community Support from a State Representative or Senator pursuant to §49.9(a)(16) because the support letter originally submitted by the State Representative was subsequently withdrawn prior to the June 1<sup>st</sup> deadline; therefore

**BE IT RESOLVED**, that the appeal of #11169, Merritt Bryan Station Senior Village is hereby denied.

#### **Background**

Merritt Bryan Station Senior Village is a proposed 144 unit new construction multifamily development targeted towards the elderly population in Bryan, Texas.

State Representative Fred Brown provided letters of support for this and other applications submitted during the 2011 competitive cycle. On March 30, 2011, two days prior to the April 1 initial deadline for support or opposition letters, Representative Brown's office contacted the Department and requested that support letters previously submitted on behalf of Representative Brown be withdrawn, with the exception of a support letter for another competing application. Given that this request was done prior to the June 1<sup>st</sup> withdrawal deadline provided for in the QAP, the Department complied with the Representative's request. The QAP provides a timeframe for legislators who have previously submitted a support or opposition letter for any application to withdraw that support or opposition as long as it is done prior to June 1<sup>st</sup>, bringing the legislator's position on the issue neutral. It does not, however, provide a legislator the opportunity to withdraw a previously withdrawn letter as is the case with this appeal.

The Applicant appeals that on March 30<sup>th</sup>, Representative Brown's office sent the Department an email asking that all of his support letters be withdrawn except for the letter expressing support for Application #11214, Cobblestone Village. The Applicant notes that this email does not specifically refer to withdrawing support for the subject application. However, while the email does not specifically list each application for which the Representative expressed a wish to withdraw support for, the letter clearly indicates his wish to support only one development. Additionally, staff confirmed this was the case through verbal communication with Representative Brown's office.

Since staff has no ability in the QAP to reinstate a withdrawn letter after the initial deadline, which has past, staff recommends denial of the appeal.



#### TEXAS DEPARTMENT OF HOUSING AND COMMUNITY AFFAIRS

www.idhea.state.tx.us

Rick Perry GOVERNOR BOARD MEMBERS C. Kent Conine, Chair Tom H. Gann, Vite Chair Leslie Bingham-Escarcño Lowell A. Keig Juan S. Muñoz, Ph.D J. Paul Oker

June 24, 2011

Writer's direct # (512) 475-3296 Email: <a href="mailto:tim.irvine@tdhca.state.tx.us">ttm.irvine@tdhca.state.tx.us</a>

Ms. Cynthia Bast Locke Lord Bissell & Liddell 100 Congress, Suite 300 Austin, TX 78701

RE: Appeal of Scoring Notice for #11169, Morritt Bryan Station Senior Village

Dear Ms. Bast:

I have carefully reviewed the appeal received on June 8, 2011, by the Texas Department of Housing and Community Affairs (the "Department"), regarding your request to reinstate 14 points for Community Support from State Representative/Senator pursuant to §49.9(a)(6) of the 2011 Qualified Allocation Plan and Rules (QAP).

The Department received a letter of support from Representative Fred Brown, dated January 26, 2011, for the proposed development prior to the April 1<sup>st</sup> deadline. However, on March 30<sup>th</sup> staff from Representative Brown's office contacted the Department via email and requested that all support letters previously submitted be withdrawn with the exception of one. Staff complied with Representative Brown's request since it was before the June 1, 2011 deadline. Thereafter, on May 11, 2011, Department staff was again contacted by Representative Brown's office asking that we re-instate his support letter for this particular application. Although the request to reinstate the letter was prior to the June 1<sup>st</sup> deadline, the withdrawal of the support was prior to the April 1<sup>st</sup> deadline. It is staff's view that the QAP does not contemplate or provide for reinstatement of a withdrawn letter.

Based on the information presented, your appeal to reinstate the points associated with Community Support from a State Representative or Senator is denied.

Pursuant to your request your appeal will be placed on the agenda for the July 18<sup>th</sup> Board meeting. If you wish to submit additional documentation for the Board appeal, please submit that information to the Department no later than 5:00 p.m. on June 29, 2011. If you have any questions, please do not hesitate to contact Raquel Morales at 512-475-1676 or raquel.morales@tdhca.state.tx.us.

Threethy K. Irvine Acting Director

Sincérely

rbm



Attorneys & Counselors

100 Congress, Suite 300 Austin, TX 78701 Telephone: 512-305-4700 Fax: 512-305-4800 www.lockelord.com

Cynthia L. Bast Direct Telephone: 512-305-4707 Direct Fax: 512-391-4707 cbast@lockelord.com

June 8, 2011

Mr. Michael Gerber Executive Director Texas Department of Housing and Community Affairs 221 East 11th Street Austin, Texas 78701

Re:

Merritt Bryan Station Senior Village (Bryan), TDHCA No. 11169 (the "Apartment

Community")

**Appeal for Scoring** 

Dear Mike:

We represent DDC Bryan TC, Ltd. ("Applicant"), which applied for low-income housing tax credits in the 2011 application round for the Apartment Community listed above. Applicant requested points under Section 49.9(a)(6) of the Qualified Allocation Plan (the "QAP")<sup>1</sup> for the receipt of a letter of support from State Representative Fred Brown, the representative of the district within which the Apartment Community is located. These points were not awarded.

#### Request

On behalf of Applicant, we request that Applicant receive fourteen (14) points under Section 49.9(a)(6) of the QAP (the "Support Points").

#### **Background**

On January 26, 2011, Representative Brown executed and submitted a letter of support for the Apartment Community. A copy of this letter of support is attached as <u>Exhibit A</u>. TDHCA does not dispute receipt of this letter. Representative Brown submitted letters of support for other proposed Developments within his district, as well.

On March 30, 2011, Representative Brown's office sent an email to TDHCA, indicating that he wanted all of his letters of support to be withdrawn except for the letter expressing his support for Application 11214 Cobblestone Village. A copy of this email is attached as <a href="Exhibit B">Exhibit B</a>. Note this email does not specifically refer to withdrawing support for Application 11169 Merritt Bryan Station Senior Village.

<sup>&</sup>lt;sup>1</sup> Capitalized terms used but not defined in this letter shall have the meanings given them in the QAP.

Subsequently, between April 1 and May 25, Representative Brown's office sent multiple email communications to TDHCA, indicating it wanted to withdraw certain support letters and reinstate others. After a conversation with Executive Director Gerber, this communication ended with a final email communication on May 25, 2011, in which Representative Brown expressed his clear intent that his support letter for the Applicant's Apartment Community receive Support Points under the QAP. A copy of that final email communication is attached as Exhibit C.

Notwithstanding the clear intent of Representative Brown expressed in the referenced email, TDHCA has not accepted Representative Brown's request for reinstatement of his letter of support for the Apartment Community.

#### **Analysis of Appeal**

In order to receive Support Points, a State Representative or State Senator must submit a letter of support for an Application by April 1. Once a letter is submitted, the QAP provides the legislators a two-month window in which to change their minds. Specifically, Section 49.9(a)(6) allows a legislator to withdraw any letter submitted prior to April 1, if such withdrawal is submitted in writing by June 1. A legislator is not allowed to <u>change</u> or <u>replace</u> a letter that was submitted prior to April 1.

In this case, Representative Brown's letter of support for the Apartment Community was submitted before the April 1 deadline. The purported withdrawal email was submitted before the June 1 deadline, however, it is not clear whether such withdrawal email was intended to apply to the Apartment Complex as it did not specifically refer to the Apartment Community, the Applicant, or its Application. What is clear is that: (a) Representative Brown experienced some confusion about which Applications he had expressed support for in accordance with the QAP and (b) TDHCA was specifically notified of this confusion. It is also clear that Representative Brown clarified the confusion and expressed his clear intent to support the Apartment Community. This clarification was submitted in writing prior to the June 1 deadline, satisfying the requirements set forth in Section 49.9(a)(6). Representative Brown did not take any action to change or replace any letters of support; he simply tried to clarify which letters of support he intended to withdraw.

We believe that Representative Brown's letter of support for the Apartment Community should be accepted, and accordingly, the Apartment Community should be given Support Points. The QAP does not specifically address the situation where a legislator purportedly withdraws a letter of support and then subsequently wants to reinstate it. However, the intent of Section 49.9(a)(6) is clear. TDHCA wanted to give legislators a period of time to reconsider their positions but also needed to impose a firm deadline, after which the legislators' positions are irrevocable, in order to ensure the fairness of the scoring process.

Although Representative Brown waivered and expressed some confusion between April 1 and May 25, his final position was made clear prior to the June 1 deadline. That position was submitted in writing and consistent with TDHCA rules. The original support letter dated January 26 should be allowed to stand, and the Applicant should receive the Support Points.

Mr. Michael Gerber June 8, 2011 Page 3

## Summary

We respectfully request that this appeal be granted by the Executive Director. If administrative approval is not possible, we request that this appeal be heard at the next available Board meeting.

Thank you, and feel free to contact me with any questions.

Sincerely,

Cynthia L. Bast

CC:

Robbye Meyer Raquel Morales **TDHCA** 

Colby Denison Denison Development

Exhibit A – Representative Brown's Letter of Support Exhibit B -- March 30, 2011 Email Exhibit C – May 25, 2011 Email

### **EXHIBIT A**

## Letter of Support



Fred Brown State Representative District 14

P.O. BOX 2910
AUSTIN, TEXAS 78768-2910
512/463-0698
FAX: 512/463-5109
CAPITOL OFFICE ROOM:
E2.608

1920 WEST VILLA MARIA ROAD SUITE 303 BRYAN, TEXAS 77807 979/822-9797 FAX 979/622-7979

January 26, 2011.

Mr. Michael Gerber Executive Director Texas Department of Housing and Community Affairs P.O. Box 13941 Austin, Texas 78711-3941 FAX: (512) 469-9606

Freel Brown

Re: Application by DDC BRYAN TC, Ltd., to the Texas Department of Housing and Community Affairs for a Housing Tax Credit Allocation to Build Affordable Housing for Independent Living Seniors on Old Reliance in Bryan, Texas.

Dear Mr. Gerber:

This letter is in support of the request for tax credits issued by the Texas Department of Housing and Community Affairs for the proposed Merritt Bryan Station in Bryan (TDHCA #11169), to be located on Old Reliance in Bryan. The application will be made by DDC BRYAN TC, Ltd. for the new construction of up to 160 units for low and moderate income seniors.

This new apartment community will contribute significantly in assisting the need for quality, safe, clean and affordable housing for the senior residents of Bryan and Brazos County. I trust the Merritt at Bryan Station will be given favorable consideration.

Sincerely,

Fred Brown

Committees:

Higher Education, Budget and Oversight, Chair • Appropriations • Chair, Sub-Committee on Regulatory

## **EXHIBIT B**

## Email dated March 30, 2011

----Original Message-----

From: MeLissa Nicholas [mailto:Melissa.Nicholas@house.state.tx.us]

Sent: Wednesday, March 30, 2011 4:55 PM

To: Robbye Meyer

Subject: RE: Letters of Support

Importance: High

## Dear Ms. Meyer:

I am respectfully requesting that the other support letters be withdrawn. The application that I truly support is #11214 Cobblestone Village. Thank you for your time and consideration.

Fred Brown State Representative

## **EXHIBIT C**

### Email dated May 25, 2011

From: MeLissa Nicholas < Melissa. Nicholas@house.state.tx.us >

Date: Wed, 25 May 2011 20:01:09 -0500

To: "robbye.meyer@tdhca.state.tx.us" <robbye.meyer@tdhca.state.tx.us> Cc: "michael.gerber@tdhca.state.tx.us" < michael.gerber@tdhca.state.tx.us>

Subject: Letters of support from Rep. Brown

## Dear Robbye:

I have spoken at length with my boss about this ordeal and he has come to the conclusion that we MUST do what is necessary to reinstate our support for the Merritt Bryan Station in Bryan, (TDHCA #11169). The Representative or I will be available to appear before the board or whatever process we have to go through to make sure that the attached Merritt Letter of support is reinstated. I am very sorry for all the confusion and we have learned a lesson about this process, but feel we need to make sure Bryan's interest are best represented. This absolutely will be the only letter we will be reinstating. \* Thank you for your time and cooperation. Sincerely, MeLissa Nicholas Chief of Staff

Office of Rep. Fred Brown

512-463-0698 (office)

<sup>\* --</sup> Emphasis added.

## 11195- Stonebridge of Lubbock

## MULTIFAMILY FINANCE DIVISION BOARD ACTION REQUEST July 18, 2011

## **Requested Action**

Deny the Applicant's appeal to reinstate three points to the final score for Application #11195, Stonebridge of Lubbock.

**WHEREAS**, an application for tax credits was submitted for Stonebridge of Lubbock on March 1, 2011; and

WHEREAS, the Applicant was not awarded three points for proposing a New Construction development located in an area that is part of a Community Revitalization Plan because the Applicant did not provide sufficient evidence to meet the definition of Community Revitalization Plan as defined in §49.2(8) or the requirements for scoring the points requested under §49.9(a)(13) of the 2011 Qualified Allocation Plan (QAP); therefore

**BE IT RESOLVED**, that the appeal of #11195, Stonebridge of Lubbock is hereby denied.

## **Background**

Stonebridge of Lubbock is a proposed 152 unit new construction multifamily development targeted towards the general population in Lubbock, Texas.

The Applicant was not awarded three points related to New Construction with Community Revitalization because the documentation provided did not meet the requirements of the QAP. In keeping with the definition, a Community Revitalization Plan must meet the following criteria to qualify for the points requested under §49.9(a)(13) of the 2011 QAP: (1) the document, under any name, was approved and adopted by the local Governing Body by ordinance, resolution or vote; and (2) the document targets specific geographic areas for revitalization and development of residential developments.

The original application included a plat along with a copy of a Drainage Analysis Report as the only evidence provided to qualify the application for the points requested. A deficiency was sent to the Applicant asking for clarification of how the submitted documentation evidenced a Community Revitalization Plan consistent with the definition in the 2011 QAP. The Applicant's response included a Certification of Consistency from the city whereby the Mayor certifies that the proposed development is consistent with and located within the boundaries of the city's Consolidated Plan. Staff did not accept the response because the Applicant provided new information for purposes of qualifying for the points rather than clarify to the Department how the original information provided met the intent and requirements of §49.9(a)(13).

The Applicant appeals that plat provided in the application was a Master Site Plan that was approved by the City of Lubbock. However, evidence of the city's approval of this master site plan along with evidence that the city approved the master site plan as its Community Revitalization Plan was not provided. In fact, the certification of consistency states plainly that the City of Lubbock's Consolidated Plan acts as its Community Revitalization Plan. Finally, the master site plan does not show that a specific area of the city was targeted for revitalization and development of residential developments.

Finally, staff has not been able to confirm the details of the consolidated plan to find that the site is located within any targeted revitalization area.

Staff recommends denial of the appeal.



## TEXAS DEPARTMENT OF HOUSING AND COMMUNITY AFFAIRS

www.tdlsca.state.tx.us

Rick Perty GOVERNOR BOARD MBMBBRS
C. Kent Conine, Chair
Tom H. Gann, Vite Chair
Leslie Bingham-Escarefio
Lowell A. Keig
Juan S. Muñoz, Ph.D
J. Paul Oxer

June 24, 2011

Writer's direct # (512) 475-3296 Email: tim.irvine@tdhca.state.tx.us

Mr. Dru Childre GS 71, LP 7110 Baxtershire Drive Dallas, TX 75230

RE: Appeal of Scoring Notice for #11195, Stonebridge of Lubbock

Dear Mr. Childre:

I have carefully reviewed the appeal received on June 8, 2011, by the Texas Department of Housing and Community Affairs (the "Department"), regarding your request to reinstate 3 points for New Construction with Community Revitalization pursuant to §49.9(a)(13) of the 2011 Qualified Allocation Plan and Rules (QAP).

The Department did not award the points because the information provided in the original application was insufficient to meet the requirements of a Community Revitalization Plan. A deficiency was issued to you on April 1<sup>st</sup> requesting that you indicate where the supporting documentation was in the original application submission. What you provided in response was not the location of information within the original application, but new information in the form of a Certification of Consistency signed by the Mayor of Lubbock on April 6, 2011. You appeal that the original submission included a plat of a master site plan that was approved by the City of Lubbock and that the proposed development is located within the boundaries of that master site plan. You further appeal that the City of Lubbock approved this master site plan, although no evidence of that approval was provided within the application or with your appeal.

In keeping with the definition, a Community Revitalization Plan must meet the following criteria to qualify for the points requested under this item: (1) the document, under any name, was approved and adopted by the local Governing Body by ordinance, resolution or vote; and (2) the document targets specific geographic areas for revitalization and development of residential developments. If you appeal that the original information satisfied these criteria, there was no evidence to document that the master site plan alone had been approved by the local governing body in any form. Further, the master site plan does not show that a specific area of the city was targeted for revitalization and development of residential developments. The certification of consistency that was provided in response to a deficiency does not make mention of this master site plan or that the master site plan acts as the city's Community Revitalization Plan. In fact, the certification of consistency indicates plainly that the city's Consolidated

Appeal of Scoring Notice for #11195, Stonebridge of Lubbock June 24, 2011 Page 2

Plan acts as the Community Revitalization Plan. Since your original application did not include a copy of the city's Consolidated Plan or even a certification of consistency from the Mayor signed prior to March 1, 2011, the application is not eligible for the points requested.

Based on the information presented, your appeal to reinstate the 3 points for New Construction with Community Revitalization is denied.

Pursuant to your request your appeal will be placed on the agenda for the July 18<sup>th</sup> Board meeting. If you wish to submit additional documentation for the Board appeal, please submit that information to the Department no later than 5:00 p.m. on June 29, 2011. If you have any questions, please do not hesitate to contact Raquel Morales at 512-475-1676 or raquel morales@tdhca.state.tx.us.

Timothy K. Irvine Acting Director

rbm

cc:

Jeff Spicer Victoria Spicer John Shackelford

## Stonebridge of Lubbock GS Housing 71, LP

## **Appeal Request**

June 8, 2011

Ms. Robbye Meyer
Director of Multifamily Finance
Texas Department of Housing and Community Affairs
221 East 11<sup>th</sup> Street
Austin, Texas 78701

RE: TDHCA #11195, Stonebridge of Lubbock

Dear Ms. Meyer,

Please accept this letter as a formal Appeal to Staff's decision to not award Stonebridge of Lubbock application the 3 points requested for Selection category §49.9(a)(13) — New Construction with Community Revitalization.

Evidence provided in the original application submission was a Plat of a Master Site Plan that was approved by the City of Lubboek. This Master Site Plan encompassed a large area that included a public middle school, public elementary school, single-family homes, a medical facility, a fire station, retail, commercial facilities, fast-food, an auto-dealership, office complexes and multi-family living. Stonebridge of Lubboek is located within this Master Site Plan. Evidence that this Master Site Plan was approved by the City of Lubbock confirms that it is consistent with the City's Consolidated Plan, "Revitalization Plan".

In a Deficiency Notice dated April 1, 2011, TDHCA Staff requested clarification of where the supporting documentation was. At that time, we obtained an additional letter from the City stating that the site is located within the City's Consolidated Plan, "Revitalization Plan".

Please consider reinstatement of the requested 3 points for evidence of Community Revitalization for the Stonebridge of Lubbock application.

Please contact me at 214-850-2842 or dru@statestreethousing.com if you need any additional information.

Sincerely,

Dru Childre

Authorized Representative

GS Housing 71, LP

cc:

Raquel Morales (via email)
Jeff Spicer (via email)
Victoria Spicer (via email)
John Shackelford (via email)
Tim Irvine (via email)



# MULTIFAMILY FINANCE PRODUCTION DIVISION Housing Tax Credit Program - 2011 Application Round Scoring Notice - Competitive Housing Tax Credit Application

## Appeal Election Form: 11195, Stonebridge of Lubbock

If my appeal is denied by the Executive Director,:

I am in receipt of my 2011 scoring notice and am filing a formal appeal to the Executive Director on or before Wednesday, June 8, 2011.

	en e
X	I do wish to appeal to the Board of Directors and request that my application be added to the
	Department Board of Directors meeting agenda. My appeal documentation, which identifies my
	specific grounds for appeal, is attached. If no additional documentation is submitted, the appeal
	documention to the Executive Director will be utilized.

I do not wish to appeal to the Board of Directors.

Note: If you do not wish to appeal this notice, you do not need to submit this form.

Signed Millaw List A

Title Managing General Partner

Date 06/07/2011

Please fax or email to the attention of Raquel Morales:

Fax: (512) 475-0764 or (512) 475-1895

Email: mailto:raquel.morales@tdhca.state.tx.us

## 11214- Cobblestone Village

## MULTIFAMILY FINANCE DIVISION BOARD ACTION REQUEST July 18, 2011

## **Requested Action**

Deny the Applicant's appeal to reinstate three points to the final score for Application #11214 Cobblestone Village.

**WHEREAS**, an application for tax credits was submitted for Cobblestone Village on March 1, 2011; and

WHEREAS, the Applicant was not awarded three points for proposing a New Construction development located in an area that is part of a Community Revitalization Plan because the Applicant did not provide sufficient evidence to meet the definition of Community Revitalization Plan as defined in §49.2(8) or the requirements for scoring the points requested under §49.9(a)(13) of the 2011 Qualified Allocation Plan (QAP); therefore

**BE IT RESOLVED**, that the appeal of #11214, Cobblestone Village is hereby denied.

## **Background**

Cobblestone Village is a proposed 68 unit new construction multifamily development targeted towards the elderly population in Bryan, Texas.

The Applicant was not awarded three points related to New Construction with Community Revitalization because the documentation provided did not meet the requirements of the QAP. In keeping with the definition, a Community Revitalization Plan must meet the following criteria to qualify for the points requested under §49.9(a)(13) of the 2011 QAP: (1) the document, under any name, was approved and adopted by the local Governing Body by ordinance, resolution or vote; and (2) the document targets specific geographic areas for revitalization and development of residential developments.

The Applicant's original submission included a letter from the City of Bryan stating only that the proposed development is located within the boundaries of Tax Increment Reinvestment Zone #22. Staff did not request further clarification from the Applicant because the Department was able to locate and review Ordinance No. 1658 which designates a tract of land within Bryan, Texas as a Tax Increment Reinvestment Zone #22. The ordinance further resolves that creation of this reinvestment zone is "a means of financing the installation of public improvements including but not limited to roads, water lines, sewer lines and drainage facilities" to encourage "orderly growth, private investment and development and expansion of the tax base within the zone." Based upon the Department's review of the ordinance, staff was able to confirm that the TIRZ #22 met the first of the two criteria stated previously in meeting the definition of a

Community Revitalization Plan. While the ordinance targets a specific area of the city of Bryan for the purpose of financing the installation of public improvements, it does not target a specific area for revitalization and the development of residential development and therefore does not meet the requirements of a community revitalization plan.

Staff recommends denial of the appeal.



## TEXAS DEPARTMENT OF HOUSING AND COMMUNITY AFFAIRS

יישעו tdlica, state, tx, iis

Rick Perry GOVERNOR BOARD MEMBERS
C. Kent Conine, Chair
Tom H. Gann, Vite Chair
Leslie Bingham-Escareño
Lowell A. Keig
Juan S. Muñoz, Ph.D
J. Paul Oxer

June 24, 2011

Writer's direct # (512) 475-3296 Email: tim.irvine@idhca.state.tx.us

Mr. Emanuel H. Glockzin, Jr. Cobblestone Village, Ltd. 4500 Carter Creek Parkway, Suite 101 Bryan, TX 77802

RE: Appeal of Scoring Notice for #11214, Cobblestone Village

Dear Mr. Glockzin:

I have carefully reviewed the appeal received on June 8, 2011, by the Texas Department of Housing and Community Affairs (the "Department"), regarding your request to reinstate 3 points for New Construction with Community Revitalization pursuant to §49.9(a)(13) and 6 points for Pre-Application Participation pursuant to §49.9(a)(14) of the 2011 Qualified Allocation Plan and Rules (QAP).

The Department did not award the points for Community Revitalization Plan because the evidence provided was insufficient to show that the Tax Increment Reinvestment Zone utilized for this point request met the requirements of the QAP. In keeping with the definition, a Community Revitalization Plan must meet the following criteria to qualify for the points requested under this item: (1) the document, under any name, was approved and adopted by the local Governing Body by ordinance, resolution or vote; and (2) the document targets specific geographic areas for revitalization and development of residential developments. You appeal that a letter from the Deputy City Manager of Bryan confirming that the development is located within TIRZ #22 was provided and have since provided another letter from the City of Bryan clarifying that the TIRZ 22 Plan is specific to the geographic area identified in the application and that the TIRZ serves as a tool for the community and the city for revitalization efforts specific to this location. Despite this additional letter, no other information has been provided for the Department to validate the statements made by city. Furthermore, the Department has been able to receive a copy of an ordinance that creates another TIRZ in the City of Bryan, and upon further review of that information it does not appear that the TIRZ meets the requirement of a Community Revitalization Plan, Based on the information provided with your appeal, the Department cannot determine that the TIRZ #22 was created for anything other than reinvestment. and while this may be interpreted to mean the same thing as revitalization, it still does not address the development of residential development as required by the QAP.

Appeal of Scoring Notice for #11214, Cobblestone Village June 24, 2011 Page 2

You also appeal the loss of 6 points for Pre-Application Participation, citing that at pre-application you had contracts on two adjoining sites, Site A and Site B. Site A was under a "Back-up Contract" because it was already under a separate contract with another competing Applicant. You further appeal that your site control was amended to eliminate the site that was under the "Back-up Contract" and that the remaining site was under control from pre-application to full application. Therefore, since the site under control was for a reduced portion of the Development site which is allowed in order to be eligible for the points requested under this item, the points should be reinstated.

As a result of the information presented your appeal to reinstate the 3 points for New Construction with Community Revitalization is denied. Your appeal to reinstate the 6 points for Pre-Application Participation is granted. A revised scoring notice reflecting the points reinstated as a result of this appeal is enclosed.

Pursuant to your request your appeal will be placed on the agenda for the July 18<sup>th</sup> Board meeting. If you wish to submit additional documentation for the Board appeal, please submit that information to the Department no later than 5:00 p.m. on June 29, 2011. If you have any questions, please do not hesitate to contact Raquel Morales at 512-475-1676 or raquel.morales@tdhca.state.tx.us.

Sincerely

Timothy K. Irvine Acting Director

rbm

## COBBLESTONE VICE AGE, L'ID).

4500 Carlor Creek Parkway, Suite 101, Bryan, TX 77802 (979) 546-5378 phone • (979) 546-5380 fax

June 8, 2011

Texas Department of Housing and Community Affairs P. O. Box 13941
Austin, TX 78701

Attn: Mr. Michael Gerber - Executive Director

Re: Cobblestone Village #11214

Dear Mr. Gerber:

We are writing this letter to appeal two items on the TDHCA Final Scoring Notice for Cobblestone Village #11214.

The first item is in relation to §49.9(a)(13) — New Construction with Community Revitalization for 3 points. The reason stated for the deduction in points is "Letter provided from Deputy City Manger of Bryan that development is located within TIRZ #22 and map of TIRZ 22 boundaries provided. Letter does not affirm that a Community Revitalization Plan exists or that the TIRZ acts as the City's Community Revitalization Plan." During the application review for scoring by TDHCA we did not receive a deficiency to provide additional documentation for this scoring item. We requested a letter and received the response attached (see copy) from the City of Bryan which states "the TIRZ Plan is specific to this geographic area and serves as a tool for the community and the city for revitalization efforts specific to this location."

The second item we would like to appeal is \$49.9(a)(14) Pre-Application Participation for 6 points. The reason stated for the deduction in points is that "At pre-application the Applicant had a site control contract that included a "back-up" contract for a tract of land that was under control by another competing application; therefore the Applicant did not have site control and is not eligible for the points requested under this item.

The Applicant, Cobblestone Village had contracts on two adjoining sites, Block A and Block B which together contained approximately 15.57 acres. Block A, the 8.5 acre tract was under a Back-up Contract and Block B, the 7.07 acre tract was not under site control by another competing application. This Block B tract was under contract and remained under contract by the Applicant from Pre-Application through Application phase. The Commercial Real Estate Contract was amended to eliminate the Block A back-up contract (8.5 acre tract) which reduced the number of units from 150 to 68. Per the Volume 4, Tab 14, Pre-Application Incentive Points, the site under control in the Application is for the identical Development Site, or a reduced portion of the Development site as the proposed Development Site under control in the Pre-Application. The 7.07 acre site is the same site as proposed at Pre-Application, and was not a back-up contract; therefore the applicant has had site control of the 7.07 tract from Pre-Application until the approximate closing date of Angust 16, 2011. In conclusion, we did not change development sites, we eliminated the Back-up contract and reduced the number of units to 68.

We would hereby appreciate your consideration of these two scoring items as we believe that the documentation submitted meets the requirement of the points requested. This development as it would greatly benefit the senior population of this area, and is fully supported by the City of Bryan as well as Senator Steve Ogden and Representative Fred Brown. The development is also supported by area residents and a property owners association, and there has been no negative response to the proposed application.

Please review the attached documentation, and let me know if you need any additional information.

Sincerely,

Emanuel H. Glockzin, Jr. Owner's Representative



# MULTIFAMILY FINANCE PRODUCTION DIVISION Housing Tax Credit Program - 2011 Application Round Scoring Notice - Competitive Housing Tax Credit Application

## Appeal Election Form: 11214, Cobblestone Village

1 am in receipt of my 2011 scoring notice and am filing a formal appeal to the Executive Director on or before Wednesday, June 8, 2011.

## If my appeal is denied by the Executive Director,:

M	I do wish to appeal to the Board of Directors and request that my application be added to the Department Board of Directors meeting agenda. My appeal documentation, which identifies my specific grounds for appeal, is attached. If no additional documentation is submitted, the appeal documention to the Executive Director will be utilized.
	I do not wish to appeal to the Board of Directors.

Note: If you do not wish to appeal this notice, you do not need to submit this form.

Signed

Title

Date

Please fax or email to the attention of Raquel Morales:

Fax: (512) 475-0764 or (512) 475-1895

Email: mailto:raquel.morales@tdhoa.state.tx.us



June 7, 2011

Re: Clarification on purpose of TIRZ #22

To Whom It May Concern:

The Proposed Cobblestone Village is located within the Highland Hills Planned Development. This Planned Development is part of the Tax Increment Reinvestment Zone (TIRZ) #22. For clarification purposes, the TIRZ 22 Plan is specific to this geographic area and serves as a tool for the community and the city for revitalization efforts specific to this location.

if you have any questions or need any additional information, please let me know.

Sincerely,

Lindsey Guindi

Assistant Director

Lumbey Counti

**Development Services** 

City of Bryan 979.209.5100

## ORDINANCE NO. 1658

AN ORDINANCE DESIGNATING A TRACT OF LAND CONSISTING OF 282 ACRES ALONG THE EAST SIDE OF STATE HIGHWAY 6 BYPASS AND BRIARCREST DRIVE WITHIN THE CORPORATE LIMITS OF THE CITY OF BRYAN, TEXAS AS A TAX INCREMENT FINANCING DISTRICT TO BE KNOWN AS "REINVESTMENT ZONE NUMBER 22, CITY OF BRYAN, TEXAS", ESTABLISHING A BOARD OF DIRECTORS FOR SUCH REINVESTMENT ZONE, AND ORDAINING OTHER MATTERS RELATING THERETO.

WHEREAS, the City of Bryan, Texas (the "City") has received a petition submitted by the owners of property constituting at least 50 percent of the appraised value of the property described in the petition, according to the most recent certified appraisal roll for Brazos County, the county in which the property is located, requesting that an area consisting of 282 acres along State Highway 6 Bypass and Briarcrest Drive be designated as a reinvestment zone by the City, as authorized by the Tax Increment Financing Act, Chapter 311 of the Texas Tax Code, Vernon's Texas Codes Annotated (the "Act"); and

WHEREAS, the City has received a preliminary reinvestment zone financing plan, a true and correct copy of which is attached to this Ordinance, and has presented the plan to the governing body of each taxing unit that levies taxes on real property in the proposed reinvestment zone; provided notice to each such taxing unit of the creation of the proposed reinvestment zone; and made a formal presentation to representatives of each such taxing unit pursuant to Section 311.003 of the Act, after receiving waivers from each such taxing unit of the 60 day notice requirement as set forth in Section 311.003(e) of the Act; and

WHEREAS, the preliminary reinvestment zone financing plan provides that the ad valorem taxes of the City constituting its tax increment are to be deposited into the hereinafter created Tax Increment Fund, and that ad valorem taxes of Brazos County, Texas constituting its tax increment may also be utilized for the purposes described in the preliminary financing plan; and

WHEREAS, in compliance with the Act, the City has called a public hearing to hear public comments on the creation of the proposed reinvestment zone and its benefits to the City and the property in the proposed reinvestment zone; and

WHEREAS, in compliance with the Act, notice of such public hearing was published in the Bryan-College Station Eagle, a daily paper of general circulation in the City, such publication date being not later than seven (7) days prior to the date of the public hearing; and

WHEREAS, such hearing was convened at the time and place mentioned in the published notice, to-wit, on the 23rd day of January, 2007, at 6:00 o'clock p.m., at the City Hall of the City, which hearing was conducted and then closed; and

WHEREAS, the City, at such hearing, invited any interested person, or the attorney thereof, to appear and contend for or against the creation of the reinvestment zone, the boundaries of the proposed reinvestment zone, whether all or part of the territory should be included in such proposed reinvestment zone, the concept of tax increment financing and the appointment of a board of directors for the proposed reinvestment zone; and

WHEREAS, all owners of property located within the proposed reinvestment zone and all other taxing units and other interested persons were given the opportunity at such public hearing to protest the creation of the proposed reinvestment zone and/or the inclusion of their property in such reinvestment zone; and

WHEREAS, the proponents of the reinvestment zone offered evidence, both oral and documentary, in favor of all of the foregoing matters relating to the creation of the reinvestment zone, and opponents, if any, of the reinvestment zone appeared to contest creation of the reinvestment zone;

NOW, THEREFORE, BE IT ORDAINED BY THE CITY COUNCIL OF THE CITY OF BRYAN, TEXAS:

<u>SECTION 1:</u> That the facts and recitations contained in the preamble of this Ordinance are hereby found and declared to be true and correct.

SECTION 2: That the City Council, after conducting such hearing and having heard such evidence and testimony, hereby makes the following findings and determinations based on the evidence and testimony presented to it:

- (a) That the public hearing on adoption of the reinvestment zone has been properly called, held and conducted and that notice of such hearing has been published as required by law and delivered to all taxing units overlapping the territory inside the proposed reinvestment zone.
- (b) That creation of the proposed reinvestment zone will result in benefits to the City, its residents and property owners, in general, and to the property, residents and property owners in the reinvestment zone.
- (c) That the reinvestment zone meets the criteria for the creation of a reinvestment zone as set forth in the Act in that:
  - (1) It is a contiguous geographic area located wholly within the corporate limits of the City.
  - (2) The area meets the requirements of Section 311.005 of the Act, specifically Section 311.005(a)(2), because of the existence of the following conditions:
    - a. the area is predominantly open, unproductive and underdeveloped;
    - b. the area lacks adequate public roads necessary to allow the area to develop:
    - c. the area lacks water and sewer infrastructure necessary to allow the area to develop;
    - d. the area contains landlocked parcels because of inadequate platting, which impairs development of the area;
    - e. these conditions will continue to impair the growth of this portion of the City of Bryan unless the City stimulates development by creating a reinvestment zone as a means of financing the installation of public improvements including but not limited to roads, water lines, sewer lines and drainage facilities;
- (d) That the total appraised value of all taxable real property in the proposed reinvestment zone according to the more recent appraisal rolls of the City, together with the total appraised value of taxable real property in all other

existing reinvestment zones within the City, according to the most recent appraisal rolls of the City, does not exceed fifteen (15) percent of the current total appraised value of taxable real property in the City and in the industrial districts created by the City, if any.

- (e) That the proposed reinvestment zone does not contain more than fifteen (15) percent of the total appraised value of real property taxable by a county or school district.
- (f) That the improvements proposed to be implemented in the proposed reinvestment zone will significantly enhance the value of all taxable real property in the proposed reinvestment zone.
- (g) That the development or redevelopment of the property in the proposed reinvestment zone will not occur solely through private investment in the reasonable foreseeable future.
- (h) That creation of the reinvestment zone and the installation of public improvements to be financed thereby will encourage orderly growth, private investment, and development and expansion of the tax base within the zone.

SECTION 3: That the City hereby creates a tax increment reinvestment zone over the 282 acre area described in Exhibits "A" and "B", which shall hereafter be identified as "Reinvestment Zone Number 22, City of Bryan, Texas" (the "Zone" or the "Reinvestment Zone"). The Zone is designated under Section 311.005(a)(5) of the Act.

SECTION 4: That there is hereby established a board of directors for the Zone (the "Board") which shall consist of nine (9) members. The Board of the Zone shall be appointed as follows:

The respective governing bodies of the Bryan Independent School District (the (a) "School District" and the County each may appoint one (1) member to the board; provided, however, that if either the School District or the County waives its right to appoint a member of the board, the City may appoint such board member in its stead. In addition, one (1) member of the board shall be appointed by the state senator representing State Senate District 5, the State Senate District in which the Zone is located (the "State Senator") and one member of the board shall be appointed by the state representative representing State House District 14, the State House District in which district the Zone is located (the "State Representative"). Under the provisions of Section 311.009(e) of the Act, the remaining members of the board are to be appointed by the City Council of the City. The members to the initial board of directors to be appointed by the School District and the County shall be appointed by resolution of the respective governing bodies of the School District and the County within sixty (60) days of the passage of this Ordinance or within a reasonable time thereafter. The members to the initial board of directors to be appointed by the State Representative and the State Senator shall be designated in writing to the City within sixty (60) days of the passage of this Ordinance or within a reasonable time thereafter. The members to the initial board of directors to be appointed by the City shall be appointed by resolution of the City Council within sixty (60) days of the passage of this Ordinance or within a reasonable time thereafter. All

members appointed to the board shall meet eligibility requirements as set forth in the Act.

- (b) The terms of the Board members shall be for two year terms. The City Council shall designate a member of the Board to serve as chairman of the Board, and the Board shall elect from its members a vice chairman and other officers as it sees fit.
- (c) The Board shall make recommendations to the City Council concerning the administration of the Zone. It shall prepare and adopt a project plan and reinvestment zone financing plan for the Zone and must submit such plans to the City Council for its approval. The Board shall possess all powers necessary to prepare, implement and monitor such project plan for the Reinvestment Zone as the City Council considers advisable, including the submission of an annual report on the status of the Zone.

SECTION 5: That the Zone shall take effect immediately upon the passage of this Ordinance, and that the termination of the Zone shall occur on December 31, 2027, or at an earlier time designated by subsequent ordinance of the City Council in the event the City determines in its sole discretion that the Zone should be terminated due to insufficient private investment, accelerated private investment or other good cause, or at such time as all project costs and tax increment bonds, if any, and the interest thereon, have been paid in full.

SECTION 6: That the Tax Increment Base for the Zone, which is the total appraised value of all taxable real property located in the Zone, is to be determined as of January 1, 2007, the date on which the Zone was designated a reinvestment zone.

SECTION 7: That there is hereby created and established a Tax Increment Fund for the Zone which may be divided into such accounts and subaccounts as may be authorized by subsequent resolution or ordinance, into which all Tax Increments, less any of the amounts not required to be paid into the Tax Increment Fund pursuant to the Act, are to be deposited. Any expenditure to be made from the Tax Increment Fund in excess of \$35,000, or any contract related thereto, must be approved by the City Council prior to such expenditure being made or contract being executed. The Tax Increment Fund and any accounts or subaccounts are to be maintained in an account at the City's depository bank and shall be secured in the manner prescribed by law of Texas cities. In addition, all revenues from the sale of any tax increment bonds and notes hereafter issued by the City, revenues from the sale of any property acquired as part of the tax increment financing plan and other revenues to be dedicated to and used in the Zone shall be deposited into such fund or account or subaccount from which money will be disbursed to pay project costs for the Zone or to satisfy the claims of holders of tax increment bonds or notes issued for the Zone.

SECTION 8: That the City Council hereby finds that the creation of the Zone and the expenditure of moneys on deposit in the Tax Increment Fund necessary or convenient to the creation of the Zone or to the implementation of the project plan for the Zone constitutes a program to promote local economic development and to stimulate business and commercial activity in the City.

SECTION 9: That the City Council hereby authorizes the Board of the Zone to exercise any of the City's powers with respect to the administration, management, or operation of the Zone or the implementation of the project plan for the Zone, except for the following powers:

- (a) the Board may not issue bonds:
- (b) the Board may not impose taxes or fees;

- (c) the Board may not exercise the power of eminent domain; and
- (d) the Board may not give final approval to the project plan.

<u>SECTION 10:</u> That if any section, paragraph, clause or provision of this Ordinance shall for any reason be held to be invalid or unenforceable, the invalidity or unenforceability of such section, paragraph, clause or provision shall not affect any of the remaining provisions of this Ordinance.

SECTION 11: This Ordinance shall take effect immediately upon its passage.

PRESENTED AND GIVEN first reading the 33 day of Jan., 2007, at a regular meeting of the City Council of the City of Bryan, Texas; and given second reading, passed and approved on the 13 day of February, 2007, by a vote of 4 ayes and nays at a regular meeting of the City Council of the City of Bryan, Texas.

ATTEST:

Mary Lynne Stratta, City Secretary

CITY OF BRYAN, TEXAS:

Ernie Wentreek, Mayor

APPROVED AS TO FORM:

Michael J. Cosentino, City Attorney

## 11232- River Valley Apartments

## MULTIFAMILY FINANCE DIVISION BOARD ACTION REQUEST July 18, 2011

## **Requested Action**

Deny the Applicant's appeal to reinstate one point to the final score for Application #11232, River Valley Apartments.

**WHEREAS**, an application for tax credits was submitted for River Valley Apartments on March 1, 2011; and

**WHEREAS**, one point was requested in the Application under §49.9(a)(27) of the 2011 Qualified Allocation Plan (QAP) for Third Party Funding Outside of Qualified Census Tracts; and

**WHEREAS**, the scoring item requires the funding equal at least 2% or greater of the total development costs without rounding; and

**WHEREAS**, the submitted Application did not reflect the 2% of the total development costs required; therefore,

**BE IT RESOLVED**, that the appeal of #11232, River Valley Apartments is hereby denied as presented in this meeting.

## **Background**

River Valley Apartments is a proposed 104-unit Reconstruction Development targeting the general population in Harlingen. While the Applicant requested points under §49.9(a)(27) of the QAP for Third Party Funding Outside of QCT, during staff's review of the Application it was determined the Application was not eligible for the points. The scoring item requires that the third party funding equal at least 2% or greater of the total development costs without rounding. The point was denied by staff because the amount of funds utilized for this request did not amount to 2% or greater of the total development costs.

The Applicant's appeal stated that the amount of the third party loan used for this point request fell just short of the required benchmark as a result of a discrepancy that occurred when the Applicant adjusted its total development costs during the course of preparing the Application. Specifically, the Applicant failed to make a corresponding adjustment to the amount of the third party loan to support the point request made. The Applicant states that the Department's template in the application for Volume 4, Tab 27 is flawed in that it automatically calculates the percentage of the third party funds used for this point request through links imbedded within the template, and rounds the result despite the fact that no rounding is allowed. Furthermore, the appeal stated that because the Department's template was not developed properly, it led the Applicant to believe the amount of the third party loan was sufficient to score the points.

The Department's application template has been changed in the last couple of years in order to provide the development community a more user friendly application, with auto-fill and auto-calculate functions imbedded throughout the application template as a check. However, the application was not created in its current format to be the sole verification mechanism for purposes of ensuring the points selected are, in fact, justified. The Applicant is expected to verify the information entered into the template, as well as any supporting documentation, is correct and supports the representations made in the application. Ultimately, it is the Applicant's responsibility when adjustments are made to one part of the application, that the Applicant has made the necessary corresponding adjustment to any other part of the application that is affected.

The appeal further states that the Applicant and the third party lender were trying to abide by the QAP and the Department's rules. The commitment letter between the Applicant and the Lender indicates the loan commitment will be for the specified amount of \$225K "or approximately 2 percent of the total development costs of the project." Had this issue been addressed through the Administrative Deficiency process, the lender would have adjusted the loan amount in order to comply with the rules for the requested points. However, staff did not issue an Administrative Deficiency in this case because there was no clarification required. The calculation for determining whether the point request was justified is simple and straightforward and any deficiency related to this item would result in a change to the application that would not be necessary had the Applicant independently verified the amount of the third party loan to ensure compliance with the requirements for the point requested.

Staff recommends denial of the appeal.



## TEXAS DEPARTMENT OF HOUSING AND COMMUNITY AFFAIRS

www.tdbca.state.tx.us

Rick Perry GOVERNOR BOARD MEMBERS
C. Kent Conine, Chair
Tom H. Gann, Vice Chair
Leslie Bingham-Escarefio
Lowell A. Keig
Juan S. Muñoz, Ph.D
J. Paul Oxer

June 21, 2011

(512) 475-1676

Email: raquel.morales@tdhca.state.tx.us

Ms. Cynthia L. Bast Locke Lord Bissell & Liddell 100 Congress, Suite 300 Austin, TX 78701

RE: Appeal of Scoring Notice for #11232, River Valley Apartments

Dear Ms. Bast:

I have carefully reviewed the appeal received on June 7, 2011, by the Texas Department of Housing and Community Affairs (the "Department"), regarding your request to reinstate 1 point to the final scoring for the application referenced above for Third Party Funding Outside of Qualified Census Tracts pursuant to §49.9(a)(27) of the 2011 Qualified Allocation Plan and Rules (QAP).

One point was requested for this item but denied because the amount of funds utilized for this request did not amount to 2% or greater of the total development cost without rounding. You appeal that the amount of the third party loan used for this point request fell just short of the required benchmark as a result of a discrepancy that occurred when the Applicant adjusted its total development costs during the course of preparing the Application. The Applicant failed to make a corresponding adjustment to the amount of the third party loan to support the point request made. However, you appeal that the Department's template in the application for Volume 4, Tab 27 is flawed in that it automatically calculates the percentage of the third party funds used for this point request through links imbedded within the template, and rounds the result despite the fact that no rounding is allowed. Further, you appeal that because the Department's template was not developed properly, it led the Applicant to believe the amount of the third party loan was sufficient to score the points.

The Department's application template has been changed in the last couple of years in order to provide the development community a more user friendly application, with auto-fill and auto-calculate functions imbedded throughout the application template as a check. However, the application was not created in its current format to be the sole verification mechanism for purposes of ensuring the points selected are, in fact, justified. The Applicant is expected to verify the information entered into the template, as well as any supporting documentation, is correct and supports the representations made in the application. Ultimately, it is the Applicant's responsibility when adjustments are made to one part of the application, that the Applicant has made the necessary corresponding adjustment to any other part of the application that is affected.

Finally, you appeal that the Applicant and the third party lender were trying to abide by the QAP and the Department's rules. The commitment letter between the Applicant and the Lender indicates the loan commitment will be for the specified amount of \$225K "or approximately 2 percent of the total development costs of the project." Had this issue been addressed through the Administrative Deficiency process, the lender would have adjusted the loan amount in order to comply with the rules for the requested points. However, staff did not issue

Appeal of Scoring Notice for #11232, River Valley Apartments June 21, 2011 Page 2

an Administrative Deficiency in this case because there was no clarification required. The calculation for determining whether the point request was justified is rather simple and any deficiency related to this item would result in a change to the application that would not be necessary had the Applicant independently verified the amount of the third party loan to ensure compliance with the requirements for the point requested.

Based on the information presented, your appeal requesting reinstatement of 1 point for Third Party Funding Outside of Qualified Census Tracts is denied.

Pursuant to your request your appeal will be placed on the agenda for the July 18<sup>th</sup> Board meeting. If you wish to submit additional documentation for the Board appeal, please submit that information to the Department no later than 5:00 p.m. on June 28, 2011. If you have any questions, please do not hesitate to contact Raquel Morales at 512-475-1676 or raquel morales@tdhca.state.tx.us.

Timothy K. Irvine Acting Director

rbm

cc: R

Rick Deyoe John Boyd



100 Congress, Suite 300 Austin, TX 78701 Telephone: 512-305-4700 Fax: 512-305-4800 www.lockelord.com

Cynthia L. Bast Direct Telephone: 512-305-4707 Direct Fax: 512-391-4707 cbast@lockelord.com

June 7, 2011

Mr. Michael Gerber Executive Director Texas Department of Housing and Community Affairs 221 East 11th Street Austin, Texas 78701

Re: River Valley Apartments (Harlingen), TDHCA No. 11232

Appeal for Scoring

#### Dear Mike:

We represent LV Housing, Ltd. ("Client"), which applied for low-income housing tax credits in the 2011 application round for the Development listed above. Client requested points under Section 49.9(a)(27) of the Qualified Allocation Plan (the "QAP")<sup>1</sup> for the receipt of third party funding outside a qualified census tract. The points were not awarded.

### Request

On behalf of Client, we request that Client receive one (1) point under Section 49.9(a)(27) of the QAP.

## **Background**

For any Development located outside of a qualified census tract, an Applicant may receive one point for showing evidence of funding from a third party, in the amount of 2% of the total development costs. The rules are clear that **rounding should not be used** for this calculation. Client submitted evidence of a third party loan in the amount of "\$225,000 or approximately 2 percent of the total development costs of the project." A copy of this evidence is attached as Exhibit A.

Client's final total development costs were \$11,329,703. If the third party loan were calculated at \$225,000, it would constitute 1.99% of the total development costs, just shy of the benchmark. This discrepancy occurred when Client adjusted its total development costs during the course of preparing its Application but did not make a corresponding adjustment to the amount of the third party loan.

<sup>&</sup>lt;sup>1</sup> Capitalized terms used but not defined in this letter shall have the meanings given them in the QAP.

Mr. Michael Gerber June 7, 2011 Page 2

While Client recognizes that a loan of \$225,000 does not constitute 2% of the total development costs, as required by the QAP, there are mitigating circumstances in this instance that must be considered and constitute good cause to grant this appeal.

## Reasons for Appeal

The first, and most critical, element of Client's appeal is that **TDHCA's own application template for Volume 4, Tab 27 is flawed.** Attached to this letter as <u>Exhibit B</u> is a screenshot of the template for Volume 4, Tab 27 from Client's Application, evidencing the flaw. You can see it shows Client's third party loan of \$225,000 being 2% of the total development costs.

The problem is derived as follows. When an Applicant inserts the amount of its third party loan under "Total Amount," the line item for "Percentage of Development Cost" is automatically calculated and inserted by TDHCA's application template (the "Template"). The Template divides the "Total Amount" that is inserted by an Applicant by the total development costs calculated in an earlier part of the Application. Then, **the Template rounds the result**, despite the fact that the rules prohibit rounding. For example, if an Applicant has \$3,000,000 of total development costs and inserts \$59,000 under "Total Amount" in Volume 4, Tab 27, the Template will calculate and display the "Percentage of Development Cost" as 2%.<sup>2</sup>

This flaw creates a misleading situation for Applicants. Because the various cells in the Template are linked, a change made in one cell can affect other cells throughout an Application. When Client changed its total development costs during the process of submitting its Application, the change did not trigger a corresponding change in Volume 4, Tab 27 because the Template was using an inappropriate rounding convention. Had the Template been developed properly, namely, to show the actual Percentage of Total Development Cost without rounding and using decimal places, Client would have received a visual trigger that the amount of the third party loan needed to be increased. The Percentage of Development Cost should have appeared on the Template as "1.99%."

Moreover, it is clear that Client and its proposed lender ("Lender") were trying to abide by the QAP and TDHCA's rules. The commitment letter between Client and Lender indicates a loan commitment of \$225,000 "or approximately 2 percent of the total development costs of the project." This language indicates that both Client and Lender were aware of the 2% threshold and were attempting to comply with it. Given Client's total development costs, in order to comply with the 2% threshold, the loan commitment should have been \$226,595 – just \$1,595 more than Lender's commitment. Given the intent expressed in the commitment letter to provide "2 percent of the total development costs of the project" and given that only a relatively small increase in the loan commitment would be required to comply with the 2% threshold, it is reasonable to assume that Lender would have increased the loan commitment as needed to meet the 2% threshold. To support that assumption, Lender has offered a revised commitment, showing its willingness to increase the loan to \$228,000. See the letter attached as Exhibit C.

This situation could have been capably resolved in an Administrative Deficiency process. An Administrative Deficiency is defined in the QAP as "[i]nformation requested by the Department that is required to clarify or correct inconsistencies in an Application that in the

<sup>&</sup>lt;sup>2</sup> The author performed this hypothetical herself and confirmed the Template's performance.

Mr. Michael Gerber June 7, 2011 Page 3

Department's reasonable judgment, may be cured by supplemental information or explanation which will not necessitate a substantial reassessment or re-evaluation of the Application."

Here, where the loan commitment was only \$1,595 short of satisfying the 2% threshold; the commitment letter indicated Client's and Lender's understanding of the 2% threshold and their intent to comply with it; and the Template provided by TDHCA rounded the results, despite rules to the contrary, resulting in Client's failure to realize it was not in compliance with the 2% threshold, it would have been reasonable for TDHCA staff to ask Client to cure this inconsistency with an Administrative Deficiency. They did not do so.

## Summary

A flaw in TDHCA's Template for Volume 4, Tab 27 led to Client's error with regard to its submission for this point item. TDHCA staff knows that an Applicant often changes numbers in its Application during the weeks leading up to the date the final Application is submitted. When a change in Volume 1, Tab 3, Part A (Development Cost Schedule) can affect Volume 4, Tab 27, positioned 62 tabs later in the spreadsheet, it is imperative that the calculations be precise so that the Applicant can identify any consequences derived from any of the changes made.

Client and Lender were clearly trying to abide by the rules of the QAP and expressed an intent to provide 2% of the total development costs. When Client's calculation came in at 1.99%, an Administrative Deficiency should have been issued to allow for correction.

Accordingly, we respectfully request that this appeal be granted by the Executive Director. If administrative approval is not possible, we request that this appeal be heard at the next available Board meeting.

Thank you, and feel free to contact me with any questions.

Sincerely.

Cynthia L. Bast

Cynthia & Bast

CC:

Robbye Meyer Raquel Morales TDHCA

Rick Deyoe John Boyd Henry Flores Realtex Development Corporation

Exhibit A - Volume 4, Tab 27 Exhibit B - Loan Commitment

Exhibit C - Updated Loan Commitment

### **EXHIBIT A**

## THIRD-PARTY FUNDING COMMITMENT OUTSIDE OF QUALIFIED CENSUS TRACTS (§49.9(a)(27))

#Wolline 4: Tab 274.

Complete the following information for 1 point under §49.9(a)(27) of the 2011 QAP. Use additional pages if necessary. For all sources, submit the funding commitment behind this tab. All sources must be included in the Volume 1, Tab 4, Part A. Summary of Sources and Uses form and Volume 1, Tab 4, Part B. Financing Narrative. Funding must equal at least 2% of the Total Housing Development Costs, without rounding, reflected in the Volume 1, Tab 3, Part A. Development Cost Schedule. The Development must be located outside a qualified census tract and have at least 10% of the units in the Development serving households at 30% AMGI or below. The funding source can not be a commercial lender. Funds from the Department's HOME and Housing Trust Fund sources are not eligible for these points:

Funding Source:	Generation Housing Development, LLC	
Total Amount:	\$225,000	•
Percentage of Develop	ment Cost	

[X] Copy of commitment of fluids is attached. The commitment must include a statement that the provider of fluids is not the Applicant, the Developer, Consultant, Related Party or any individual or entity acting on behalf of the proposed Application and that none of the fluids committed were first provided to the entity by the Applicant, the Developer, Consultant, Related Party or any individual or entity acting on behalf of the proposed Application.



REMEMBER TO SUBMIT EVIDENCE BEHIND THIS FORM

Texas Department of Housing Community Affairs - Multifamily Uniform Application (December 2010)

### **EXHIBIT B**



February 16, 2010

LV Housing, Ltd. 1101 S. Capital of Texas Hwy, Suite F200 Austin, Texas 78746 Attention: Rick J. Deyoc

RE: Private Funding Commitment, TCHCA Application #11232 (River Valley Apartments)

Dear Mr. Deyce,

Per the 2011 QAP (\$49.9(b) Section (27) 3<sup>rd</sup> Party Funding Outside QCT) please consider this to be a formal commitment of private funds to the above referenced application to be located in Harlingen, Texas. The commitment amount is TWO HUNDRED TWENTY FIVE THOUSAND DOLLARS AND NO/00 (\$225,000.00) or approximately 2 percent of the total development cost of the project. The repayment term of the loan is expected to last one year, the terms of which will be determined should the application receive an award from TDHCA.

Please note that I am not the Applicant, the Developer, Consultant, Related Party, or any individual acting on behalf of the proposed Application and that none of the funds that I have committed were first provided to me by the Applicant, the Developer, Consultant, Related party or any individual or entity acting on behalf of the proposed Application.

Sincerely.

Generation Housing Development, LLC

Adrian Iglesias, President

CC:

Texas Department of Housing and Community Affairs P.O. Box 13941

Austin, Texas 78701 Attention: Robbye Meyer

9600 Recomment Blvd Suite 745-101 · Austin, Texas 78749 · P- (512)971-9127 F- (512) 961-8048

## **EXHIBIT C**



June 7, 2011

LV Housing, Ltd. 1101 S. Capital of Texas Hwy, Suite F200 Austin, Texas 78746 Attention: Rick J. Deyoe

RE: Private Funding Commitment, TCHCA Application #11232 (River Valley Apartments)

Dear Mr. Deyoe,

Per the 2011 QAP (§49.9(b) Section (27) 3<sup>rd</sup> Party Funding Outside QCT) please consider this to be a formal commitment of private funds to the above referenced application to be located in Harlingen, Texas. The commitment amount is TWO HUNDRED TWENTY EIGHT THOUSAND DOLLARS AND NO/00 (\$228,000.00) or approximately 2 percent of the total development cost of the project. The repayment term of the loan is expected to last one year, the terms of which will be determined should the application receive an award from TDHCA.

Please note that I am not the Applicant, the Developer, Consultant, Related Party, or any individual acting on behalf of the proposed Application and that none of the funds that I have committed were first provided to me by the Applicant, the Developer, Consultant, Related party or any individual or entity acting on behalf of the proposed Application.

Sincerely,

Generation Housing Development, LLC

Adrian Iglesias, President

CC:

Texas Department of Housing and Community Affairs

P.O. Box 13941 Austin, Texas 78701 Attention: Robbye Meyer

#### **EXHIBIT C**



June 7, 2011

LV Housing, Ltd. 1101 S. Capital of Texas Hwy, Suite F200 Austin, Texas 78746 Attention: Rick J. Deyoe

RE: Private Funding Commitment, TCHCA Application #11232 (River Valley Apartments)

Dear Mr. Deyoe,

Per the 2011 QAP (§49.9(b) Section (27) 3<sup>rd</sup> Party Funding Outside QCT) please consider this to be a formal commitment of private funds to the above referenced application to be located in Harlingen, Texas. The commitment amount is TWO HUNDRED TWENTY EIGHT THOUSAND DOLLARS AND NO/00 (\$228,000.00) or approximately 2 percent of the total development cost of the project.

The Loan will be subject to the following described terms and conditions:

#### LOAN TERMS SUMMARY

Borrower:

LV Housing, Ltd.

Maximum Loan Amount:

\$228,000.00 or approximately 2% of total Development Cost of

Project

Purpose of Loan:

Interim Development Cost and Construction

Term:

The repayment term of the loan is expected to last one year, the terms of which will be determined should the application receive

an award from TDHCA.

Source of Funds:

**Private Funds** 

TDHCA Certification:

Lender hereby certifies that it is not the Applicant, the Developer, Consultant, Related Party, or any individual acting on behalf of the proposed Application and that none of the funds that have been committed were first provided to the entity by the Applicant, the Developer, Consultant, Related party or any individual or entity acting on behalf of the proposed Application (as such terms are

defined in the 2011 Texas Qualified Allocation Plan).

9600 Escarpment Blvd Suite 745-101 · Austin, Texas 78749 · P- (512)971-9127 F- (512) 961-8048

#### **EXHIBIT C**

Page 2 of 2

The acceptance of this commitment letter shall be indicated by Borrower's signature below.

LENDER:

By: A carry Chesias S

Name: Adrian Iglesias, Generation Housing Development, LLC

Title: President

ACCEPTED:

BORROW

By: Name: Rick, 1 DEYGE

Title: Avin. Rec. of LV Housing Lile, GP

CC:

Texas Department of Housing and Community Affairs P.O. Box 13941 Austin, Texas 78701

Attention: Robbye Meyer

9600 Escarpment Blvd Suite 745-101 · Austin, Texas 78749 · P- (512)971-9127 F- (512) 961-8048

# 11241- Park Hudson Senior

#### MULTIFAMILY FINANCE DIVISION BOARD ACTION REQUEST July 18, 2011

#### **Requested Action**

Deny the Applicant's appeal to reinstate fourteen points to the final score for Application #11241. Park Hudson Senior.

**WHEREAS**, an application for tax credits was submitted for Park Hudson Senior on March 1, 2011; and

**WHEREAS**, the Applicant was not awarded fourteen points for Community Support from a State Representative or Senator pursuant to §49.9(a)(16) because the support letter originally submitted by the State Representative was subsequently withdrawn prior to the June 1<sup>st</sup> deadline; therefore

**BE IT RESOLVED**, that the appeal for reinstatement of fourteen points for application #11241, Park Hudson Senior is hereby denied.

#### **Background**

Park Hudson Senior is a proposed 90 unit new construction multifamily development targeted towards the elderly population in Bryan, Texas.

The Applicant was not awarded fourteen points related to Community Support from a State Representative. State Representative Fred Brown provided a letter of support for Park Hudson Senior prior to the April 1<sup>st</sup> deadline. Subsequent to that submission, Representative Brown's office contacted the Department and requested that the support letter be withdrawn in order to keep his position neutral on this particular application. Subsequent to that request Representative Brown's office contacted the Department and indicated his support again for the subject application. However, while the Department's QAP allows for a legislator to submit a letter of support or opposition and subsequently withdraw that support or opposition prior to the withdrawal deadline, it does not provide for a legislator to withdraw a previous withdrawal and reinstate a support or opposition letter.

The Applicant appeals that Representative Brown has confirmed his support for the subject application. However, at the TDHCA Board's June 30<sup>th</sup> meeting, State Representative Fred Brown provided testimony with respect to the letters of support submitted by his office. Representative Brown confirmed his support for two HTC applications submitted during the 2011 application round, and the subject application was not one of the two mentioned.

Staff recommends denial of the appeal.



#### TEXAS DEPARTMENT OF HOUSING AND COMMUNITY AFFAIRS

www.tdhca.state.tx.us

Rick Perry GOVERNOR BOARD MEMBERS
C. Kent Conine, Chair
Tom FI. Gann, Via Chair
Leslie Bingham-Escareño
Lowell A. Keig
Juan S. Muñoz, Ph.D
J. Paul Oxer

June 24, 2011

Writer's direct # (512) 475-3296 Email: tim.irvine@tdhca.state.tx.us

Mr. Paul Milosevich Park Hudson Seniors, LP 5307 E. Mockingbird Lane, Ste. 1010 Dallas, TX 75206

RE: Appeal of Scoring Notice for #11241, Park Hudson Senior

Dear Mr. Milosevich:

I have carefully reviewed the appeal received on June 8, 2011, by the Texas Department of Housing and Community Affairs (the "Department"), regarding your request to reinstate 3 points for New Construction with Community Revitalization pursuant to §49.9(a)(13) and 14 points for Community Support from State Representative/Senator pursuant to §49.9(a)(6) of the 2011 Qualified Allocation Plan and Rules (QAP).

The Department received a letter of support from Representative Fred Brown, dated March 24, 2011, for the proposed development prior to the April 1<sup>st</sup> deadline. However, on March 30<sup>th</sup> staff from Representative Brown's office contacted the Department via email and requested that all support letters previously submitted be withdrawn with the exception of one. Staff complied with Representative Brown's request since it was before the June 1, 2011 deadline. Thereafter, on May 10, 2011, Department staff was again contacted by Representative Brown's office asking that we re-instate his support letter for this particular application. Although the request to reinstate the letter was prior to the June 1<sup>st</sup> deadline, the withdrawal of the support was prior to the April 1<sup>st</sup> deadline. It is staff's view that the QAP does not contemplate or provide for reinstatement of a withdrawn letter.

With respect to the Community Revitalization Plan, the Department did not award the points for Community Revitalization Plan because the evidence provided was insufficient to show that the Tax Increment Reinvestment Zone met the requirements of the QAP. In keeping with the definition, a Community Revitalization Plan must meet the following criteria to qualify for the points requested under this item: (1) the document, under any name, was approved and adopted by the local Governing Body by ordinance, resolution or vote; and (2) the document targets specific geographic areas for revitalization and development of residential developments. You appeal that when you approached the City of Bryan about whether Park Hudson was in any "revitalization" areas. They responded that the development would be located in TIRZ #8 and that the purpose of the TIRZ was to promote "reinvestment" which is similar to revitalization. The documentation provided included a copy of the

Appeal of Scoring Notice for #11241, Park Hudson Senior June 24, 2011 Page 2

ordinance that created TIRZ #8 and that information does not contain any reference to the TIRZ being created for both revitalization and the development of residential development. Therefore, based on the definition of a Community Revitalization Plan in the QAP, the TIRZ #8 does not appear to meet the requirements necessary to be eligible for the points requested.

Based on the information presented your appeal to reinstate the 3 points for New Construction with Community Revitalization and the 14 points for Support from State Representative/Senator is denied.

Pursuant to your request your appeal will be placed on the agenda for the July 18<sup>th</sup> Board meeting. If you wish to submit additional documentation for the Board appeal, please submit that information to the Department no later than 5:00 p.m. on June 29, 2011. If you have any questions, please do not hesitate to contact Raquel Morales at 512-475-1676 or raquel morales@tdhca.state.tx.us.

Timothy K. Irvine Acting Director

rbm

PARK HUDSON SENIORS, LP 5307 E. Mockingbird Lane, Ste 1010 Dallas, Texas 75206 817.742.1851 x14 817.742.1852 fax

June 8, 2011

Mr. Michael Gerber Executive Director Texas Department of Housing and Community Affairs 221 East 11<sup>th</sup> Street Austin, Texas 78701

RE: Park Hudson Senior (TDHCA #11241) - Final Scoring Appeal

Dear Mr. Gerber:

Please allow this letter to serve as an official request to review the scoring for the above referenced development. We are appealing two scoring items that did not receive points: Input from State Senator or Representative (14 points) and New Construction with Community Revitalization (3 points).

#### Input from State Senator or Representative

The Park Hudson Senior Development received a letter of support from Representative Fred Brown. The original letter of support is attached. This letter of support was submitted by Sarah Anderson on March 30, 2011, at 12:22 pm and also by Christina Schwartz on April 1, 2011, at 3:40 pm. At no time was there any indication that the letter was not accepted by TDHCA or withdrawn by Representative Brown. In fact, in response to Ms. Schwartz's submission, TDHCA staff acknowledged receipt of the letter stating, "I have received your letter," on April 1, 2011, at 3:46 pm. As of April 1, 2011, at 5 pm, the date and time that the legislative letters were due for the 2011 HTC application round, we believed that we had submitted a letter of support for the development that was accepted by TDHCA.

On May 9, 2011, we reviewed the "List of Letters Received from State Elected Officials" PDF file that was posted on the TDHCA website and realized that TDHCA did not record our letter of support from Representative Brown. We immediately emailed TDHCA staff and forwarded the email confirming receipt of our support letter, as we thought there was a mistake. Robbye Meyer then responded that Representative Brown had withdrawn his letter of support on March 30, 2011, and that "Misael was not aware, at the time, the letter had already been withdrawn when she confirmed receipt." This correspondence is attached.

We then contacted Representative Brown, as we had no idea that his letter had been withdrawn. Representative Brown indicated that he supported the Park Hudson Senior Development and that he was always in support of the development. Representative Brown indicated that he had a telephone discussion with Ms. Meyer who stated, "if you want points to matter only one deal needs to be supported." It is our understanding from discussions with the Representative Brown's staff that he believed that Ms. Meyer was directing him to support only one application and he did

not choose Park Hudson. We informed Representative Brown that multiple applications *could* be supported by a legislator and that there are other scoring criteria that is factored into a final score for an application. In response to this information Representative Brown then sent an email to Ms. Meyer on May 10, 2011, reiterating the fact that he always supported Park Hudson and stated that he expected that the application would received 14 points for his support. This correspondence is attached.

On May 17, 2011, we emailed Ms. Meyer to confirm that she received Representative Brown's email regarding his support of Park Hudson. Ms. Meyer stated that Representative Brown was "informed that since the letter was withdrawn prior to April 1st that the rules did not allow for reinstatement after April 1st."

Section 49.9(a)(6) states that letters will be accepted "on or before the Input from State Senator or Representative Delivery Date as identified in §49.3 of this chapter," which is April 1, 2011. This section further states that "A State Representative or State Senator may withdraw (in writing), but may not change or replace a letter that is submitted by the April 1st deadline on or before the Withdraw Deadline for State Senator or Representative Letters as identified in §49.3 of this chapter but may not submit a new letter." The "withdraw" deadline was June 1, 2011.

We have difficulty with this situation for many reasons.

First, we question the appropriateness of TDHCA staff's conversation with Representative Brown. The Park Hudson Senior Development is one of only two HTC applications in Bryan that received a resolution of support from the City. This resolution and the letter of support are attached. After the City of Bryan's resolution of support was passed, the City contacted Representative Brown requesting that he only support the developments that the City supported in their resolution. At that time, Representative Brown contacted TDHCA to rescind his support for the other applications that the City did not support. It was during this telephone conversation with Ms. Meyer that Representative Brown believed he was directed to only support one application for the round. He indicated that when Ms. Meyer said, "if you want points to matter only one deal needs to be supported," he thought she meant that he needed to pick only one application. It was not until our conversation with him on May 9 did he fully understand that he did not have to choose only one application and that he could have supported both applications. We believe that staff's comments regarding this matter amount to "coaching" and were inappropriate. There was no reason for Representative Brown to withdraw his support for Park Hudson if the City, just a few days prior, specifically told him that they supported the application. Representative Brown has graciously agreed to take time out of his schedule and discuss this situation with the Executive Director directly as needed.

Second, we believe that staff should have informed us, prior to the letter deadline, that Representative Brown withdrew his support letter on March 30, 2011. The deadline for the submission of legislative letters was April 1, 2011, at 5 pm. TDHCA staff indicated that Representative Brown withdrew his letter of support on March 30, but did not inform us of this fact when we submitted his letter of support on April 1, 2011. If TDHCA staff informed us that the letter was withdrawn, rather than stating that our letter was received, on April 1, 2011, at 3:46 pm, there was time before 5 pm for Representative Brown to contact TDHCA and confirm that he supported the application. Though Representative Brown emailed TDHCA staff about this situation on May 10, TDHCA staff indicated that his opinion would not be considered because the email was received after the April 1, 2011, deadline. Again, had TDHCA staff correctly told us on April 1 that the letter was previously withdrawn, there was time for the Representative to

contact TDHCA prior to 5 pm that same day. We find this especially troubling because Representative Brown withdrew his initial letter based on direction from TDHCA staff.

Third, while TDHCA staff received an email from Representative Brown on March 30 withdrawing his letter of support that was sent previously, we question why staff does not consider the support letter submitted by the Applicant on April 1 as a replacement of the withdrawal request. The letter of support was submitted by the Applicant on April 1, 2011, which is 2 days after Representative Brown's withdrawal email. It would make sense for TDHCA staff to either (1) ask the applicant to confirm that the support letter was current, considering the Representative withdrew his support a couple days prior or (2) confirm with Representative Brown directly whether he changed his mind and wanted his support letter on record. Neither was done by staff.

We have confirmed that Representative Brown has always supported the Park Hudson application. Based on our conversations with his staff, Representative Brown believes that he was inappropriately directed by TDHCA to only choose one application. We believe the inconsistencies and missteps regarding the handling of this matter call for a reconsideration of the points for this scoring item. Additionally, we encourage the Executive Director to have a direct conversation with the Representative regarding this matter to ensure that that a situation like this does not happen again.

#### **New Construction with Community Revitalization**

Section 49.9(a)(13)(D) states that an application may receive 3 points if "The Development is New Construction and is proposed to be located in an area that is part of a Community Revitalization Plan." For this scoring item, we submitted a letter from the City of Bryan that confirms that the development is located within Tax Increment Reinvestment Zone #8. Points were not awarded by TDHCA according to the following reasons:

Letter provided from Assistant Director of Development Services of Bryan that development is located within TIRZ #8 and map of TIRZ #8 boundaries provided. Letter does not state that a Community Revitalization Plan is in effect, that TIRZ #8 acts as the City's Community Revitalization Plan. The TIRZ #8 is not a published document.

The City of Bryan has passed an ordinance regarding TIRZ #8, so it is a published document that has been approved by City Council. This ordinance is attached. The ordinance states that the TIRZ is in effect from January 1, 1999, until December 31, 2019, so it is currently in effect. The TIRZ is a targeted area within the City of Bryan, as confirmed by the map of the TIRZ. When we initially approached the City of Bryan about whether Park Hudson was in any "revitalization" areas, they informed us that the development was in TIRZ #8 and would provide a letter stating such. A TIRZ is created for the purpose of "reinvestment," which is similar to revitalization, so we believe the TIRZ qualifies as a Community Revitalization Plan. We ask that points be reconsidered for this scoring item.

We would like to note that these issues were never raised by the Department during the review of the application and should have been addressed through the deficiency process rather than being released through the final scoring process, leaving us to work through an appeal for scoring points at this late date in the process. Thank you in advance for your consideration of this request. Please let me know if any additional information is necessary.

Sincerely)

Paul Milosevich



# FRED BROWN STATE REPRESENTATIVE DISTRICT 14

STATE CAPITOL P.O. BOX 2910 AUSTIN, TEXAS 78768-2910 512/463-0698 FAX: 512/463-5109 CAPITOL OFFICE ROOM 1N.09

March 24, 2011

DISTRICT
1920 WEST VILLA MARIA ROAD
SUITE 303
BRYAN, TEXAS 77807
979/822-9797
FAX: 979/822-7979

Texas Department of Housing and Community Affairs Multi-Family Finance Production Division Attn: Ms. Robbye Meyer, Director P.O. Box 13941 Austin, Texas 78711-3941

Re: Park Hudson Senior Development, TDHCA #11241

truel Brown

Dear Ms. Meyer,

It gives me great pleasure to write a letter on behalf of Park Hudson Senior Development slated for development beginning in 2011. This development will fulfill a need for safe, decent and affordable housing for our growing senior population in Bryan, College Station. By providing affordable housing to senior constituents, their mission not only includes community enrichment, but also numerous other services to our community and especially our seniors.

I offer my unconditional support for Park Hudson Senior Development and recommend them for an award in this 2011 allocation cycle. If you have any questions, please feel free to contact me anytime.

Best personal regards,

Fred Brown

State Representative

District 14

From: Sarah Anderson [mailto:sarah@sarahandersonconsulting.com]

Sent: Wednesday, March 30, 2011 12:22 PM

To: 'Raquel Morales'
Cc: 'Misael Arroyo'

Subject: submission of legislative letters

Raquel,

I've been asked to forward the attached legislative support letters:

- 11050: Palm Gardens
- 11045: Lexington Vista
- 11048: La Privada
- 11076: Saddlebrook Apartments
- 11200: Silvercreek I (2)
- 11249: Silvercreek II (2)
- 11227: Dolphins Landing
- 11241: Park Hudson

Regards,

## Sarah Anderson

S. Anderson Consulting

1305 E. 6th St., #12

Austin, TX 78702

512-554-4721

fax: 512-233-2269

6 attachments — <u>Download all attachments</u>

corpus Legislative Support 2011.pdf 102K View Download

Legislative Support Letters mixed 2011 Deals.pdf 278K View Download

Mike Robinson Legislative Support 2011.pdf
191K View Download

Overland Burkburnett Legislative Support 2011.pdf 97K <u>View Download</u>

Park Hudson Legislative Support 2011.pdf 130K View Download

Silver Creek I and II Support Letters 2011-03-30.pdf 909K View Download

----- Forwarded message -----

From: "Robbye Meyer" <robbye.meyer@tdhca.state.tx.us>

To: "misael.arroyo@tdhca.state.tx.us" <misael.arroyo@tdhca.state.tx.us>

Date: Wed, 30 Mar 2011 23:41:12 +0000

Subject: FW: Letters of Support

Misael,

This is the withdrawal for Rep. Fred Brown Support Letters. He is withdrawing support from #11241, 11094, 11057. Will you make the necessary changes and make copies of this email for each file.

#### Robbye G. Meyer

Director of Multifamily Finance

Texas Department of Housing and Community Affairs

221 E. 11th Street | Austin, TX 78701

Office: 512.475.2213

Fax: 512.475.0764

#### **About TDHCA**

The Texas Department of Housing and Community Affairs is the state agency responsible for affordable housing, community services, energy assistance, colonia housing programs, and disaster recovery housing programs. It currently administers over \$3 billion through for-profit, nonprofit, and local government partnerships to deliver local housing and community-based opportunities and assistance to Texans in need. For more information please visit <a href="https://www.tdhca.state.tx.us">www.tdhca.state.tx.us</a>.

From: MeLissa Nicholas [mailto: Melissa. Nicholas@house.state.tx.us]

Sent: Wednesday, March 30, 2011 4:55 PM

To: Robbye Meyer

Subject: RE: Letters of Support

Importance: High

#### Dear Ms. Meyer:

I am respectfully requesting that the other support letters be withdrawn. The application that I truly support is #11214 Cobblestone Village. Thank you for your time and consideration.

#### Fred Brown

#### State Representative

From: Robbye Meyer [mailto:robbye.meyer@tdhca.state.tx.us]

Sent: Wednesday, March 30, 2011 4:37 PM To: Robbye Meyer; MeLissa Nicholas

Cc: Robbye Meyer

Subject: RE: Letters of Support

Melissa,

We just received one more from an applicant.

#11241 Park Hudson Senior Development

Robbye G. Meyer

Director of Multifamily Finance

Texas Department of Housing and Community Affairs

221 E. 11th Street | Austin, TX 78701

Office: 512.475.2213

Fax: 512.475.0764

From: Robbye Meyer

Sent: Wednesday, March 30, 2011 3:45 PM To: <a href="mailto:melissa.nicholas@house.statc.tx.us">melissa.nicholas@house.statc.tx.us</a>

Cc: Robbye Meyer

Subject: Letters of Support

Melissa,

We have received letters of support from the Representative for the following applications:

#11094 Mariposa at Highway 6

#11214 Cobblestone Village

#11057 The Mercer

Let me know if you need any other information.

#### Robbye G. Meyer

Director of Multifamily Finance

Texas Department of Housing and Community Affairs

221 E. 11th Street | Austin, TX 78701

Office: 512.475.2213

Fax: 512,475.0764

#### **About TDHCA**

The Texas Department of Housing and Community Affairs is the state agency responsible for affordable housing, community services, energy assistance, colonia housing programs, and disaster recovery housing programs. It currently administers over \$3 billion through for-profit, nonprofit, and local government partnerships to deliver local housing and community-based opportunities and assistance to Texans in need. For more information please visit <a href="https://www.tdhca.state.tx.us">www.tdhca.state.tx.us</a>.

From: Robbye Meyer [mailto:robbye.meyer@tdhca.state.tx.us]

Sent: Monday, May 09, 2011 5:20 PM

To: Christina Schwartz; marroyo@tdhca.state.tx.us

Cc: Robbye Meyer

Subject: RE: Park Hudson - Support Letter

Ms. Schwartz,

We did receive the letter you sent. However, Representative Brown withdrew that letter on March 30, 2011. Misael was not aware, at the time, the letter had already been withdrawn when she confirmed receipt.

Robbye G. Meyer

Director of Multifamily Finance

Texas Department of Housing and Community Affairs

221 E. 11th Street | Austin, TX 78701

Office: 512.475.2213

Fax: 512.475.0764

About TDHCA

The Texas Department of Housing and Community Affairs is the state agency responsible for affordable housing, community services, energy assistance, colonia housing programs, and disaster recovery housing programs. It currently administers over \$3 billion through for-profit, nonprofit, and local government partnerships to deliver local housing and community-based opportunities and assistance to Texans in need. For more information please visit www.tdhca.state.tx.us < http://www.tdhca.state.tx.us/>.

From: Christina Schwartz [mailto:CSchwartz@integratedreg.com]

Sent: Monday, May 09, 2011 5:05 PM

To: Misael Arroyo (marroyo@tdhca.state.tx.us)

Cc: Robbye Meyer; Nicole Fisher (nieole.fisher@tdhca.statc.tx.us)

Subject: FW: Park Hudson - Support Letter

Hello Misael,

According to TDHCA's log, Park Hudson didn't receive legislative points. Please see the below email

confirming your receipt of the letter April 1, 2011. I've attached a copy of the letter for your reference.

Please let me know if you have any questions regarding this matter.

Best regards,

Christina Schwartz

Development Assistant

3110 West Southlake Boulevard, Suite 120

Southlake, Texas 76092

817.742.1851 x 15

817.742.1852 fax

From: Misael Arroyo [mailto:misael.arroyo@tdhca.state.tx.us]

Sent: Friday, April 01, 2011 3:46 PM

To: Christina Schwartz

Subject: RE: Park Hudson - Support Letter

I have received your letter.

Thanks,

Misael Arroyo

Administrative Assistant

Texas Department of Housing and Community Affairs

221 E. 11th Street | Austin, TX 78701

Office: <u>512.475.2596</u>

Fax: 512.475.0764

#### About TDHCA

The Texas Department of Housing and Community Affairs is the state agency responsible for affordable housing, community services, energy assistance, colonia housing programs, and disaster recovery housing programs. It currently administers over \$3 billion through for-profit, nonprofit, and local government partnerships to deliver local housing and community-based opportunities and assistance to Texans in need. For more information please visit www.tdhca.state.tx.us < http://www.tdhca.state.tx.us/>.

From: Christina Schwartz [mailto:CSchwartz@integratedreg.com]

Sent: Friday, April 01, 2011 3:40 PM

To: Misael Arroyo (marroyo@tdhca.state.tx.us)

Subject: Park Hudson - Support Letter

Importance: High

Misael,

Attached is the support letter for Park Hudson Senior, TDHCA #11241. Please confirm receipt.

Thank you in advance.

Christina Schwartz

Development Assistant

3110 West Southlake Boulevard, Suite 120

Southlake, Texas 76092

817.742.1851 x 15

817.742.1852 fax

From: MeLissa Nicholas [mailto: Mclissa. Nicholas@house.state.tx.us]

Sent: Tuesday, May 10, 2011 10:27 AM
To: robbye.meyer@tdhca.state.tx.us
Cc: Michael Warner; Fred Brown
Subject: Support for Park Hudson

Importauce: High

Please let it be known that I am, and have always been in support of TDHCA Application # 11241 (Park Hudson Seniors). I understand that there has been some confusion regarding this matter, but I want it on the record that I am in support of this application and expect that it will receive the full 14 points per the QAP.

Thank you for your time and consideration.

Sincerely,

Fred Brown

From: Robbye Meyer [mailto:robbye.mcycr@tdhca.state.tx.us]

Sent: Wednesday, May 18, 2011 11:57 AM

To: Christina Schwartz

Subject: RE: Park Hudson - Support Letter

Christina,

The Representative's office did send notice to the Department requesting reinstatement of the original letter. The Representative was informed that since the letter was withdrawn prior to April 1st that the rules did not allow for reinstatement after April 1st.

The letter cannot be reinstated at this time. There is no additional information that is needed.

Robbye G. Meyer

Director of Multifamily Finance

Texas Department of Housing and Community Affairs

221 E. 11th Street | Austin, TX 78701

Office: 512.475.2213

Fax: 512.475.0764

From: Christina Schwartz [mailto: CSchwartz@integratedreg.com]

Sent: Tuesday, May 17, 2011 8:21 AM

To: 'Robbye Meyer'

Subject: RE: Park Hudson - Support Letter

Ms. Meyer,

I am following up to confirm your receipt of the documentation from Representative Brown's office regarding their original intent to support Park Hudson Senior Development and the mistake that occurred regarding the withdrawal of their original letter.

Please let me know if additional information is needed from ourselves or Rep. Brown's office and we will help facilitate.

Best regards,

Christina Schwartz

Development Assistant

3110 West Southlake Boulevard, Suite 120

Southlake, Texas 76092

817.742.1851 x 15

817.742.1852 fax

From: Robbye Meyer [mailto:robbye.meyer@tdhca.state.tx.us]

Sent: Monday, May 09, 2011 6:35 PM

To: Christina Schwartz

Cc: raquel.morales@tdhca.statc.tx.us
Subject: RE: Park Hudson - Support Letter

Christina,

I am not sure of what "mistake" you are referring to. Representative Brown was specific when the letter was withdrawn. He was only supporting one development in Bryan and that was Cobblestone Village.

Since the letter was withdrawn prior to April 1st, the Department considers it as no letter received.

Robbye G. Meyer

Director of Multifamily Finance

Texas Department of Housing and Community Affairs

221 E. 11th Street | Austin, TX 78701

Office: 512.475.2213

Fax: 512.475.0764

**About TDHCA** 

The Texas Department of Housing and Community Affairs is the state agency responsible for affordable housing, community services, energy assistance, colonia housing programs, and disaster recovery housing programs. It currently administers over \$3 billion through for-profit, nonprofit, and local government partnerships to deliver local housing and community-based opportunities and assistance to Texans in need. For more information please visit <a href="http://www.tdhca.state.tx.us/">www.tdhca.state.tx.us/</a>.

From: Christina Schwartz [mailto:CSchwartz@integratedreg.com]

Sent: Monday, May 09, 2011 5:26 PM

To: 'Robbye Meyer'; marroyo@tdhca.state.tx.us Subject: RE: Park Hudson - Support Letter

Robbye,

There must be some confusion as this was one of only two developments that received approval from the City Gouncil to proceed. The City contacted each legislature requesting that they only support developments that the City supported. We were not informed of this mistake or we would have corrected it prior to the deadline.

Are we able to contact Representative Brown regarding reinstatement of the letter?

Christina Schwartz

**Development Assistant** 

3110 West Southlake Boulevard, Suite 120

Southlake, Texas 76092

817.742.1851 x 15

817.742.1852 fax

March 24, 2011



Michael Gerber, Executive Director
Texas Department of Housing and Community Affairs
221 E 11<sup>th</sup> St.
P.O. Box 13941
Austin, TX 78711-3941

Re: City of Bryan Support of Housing Tax Credit Application

Dear Mr. Gerber:

Please accept this letter in support of the housing tax credit application as submitted by:

#### Park Hudson Senior

for an affordable, multifamily Housing Tax Credit development proposed to be located in Bryan, Texas.

Per the enclosed resolution, the City of Bryan supports this development, and the application for Housing Tax Credits.

We strongly urge you to consider this application positively.

Sincerely,

Ann Horton, Mayor Pro Tempore

City of Bryan

Enc Resolution of Support

Cc: Fred Brown, State Representative, District 14

Stephen Ogden, State Senator, District 5



STATE OF TEXAS )( COUNTY OF BRAZOS )(

I, Mary Lynne Stratta, City Secretary of the City of Bryan, Texas, have legal custody of the written instrument(s) of record referred to herein, which are available for inspection, and I do hereby certify that the copy of such written instrument(s) of record attached to this Certificate are a true and correct copy of the original as same appears in the records of this office. The written instrument(s) or record(s) referred to herein and attached to this Certificate are described as follows:

Resolution No. 3345, approved by the Bryan City Council on March 24, 2011

In testimony whereof, I subscribed my name hereto officially under the corporate seal of the City of Bryan, Texas, on this the 24<sup>th</sup> day of March, 2011.

(SEAL)

Mary Lynne Stratta

City Secretary

CITY OF BRYAN, TEXAS

#### **RESOLUTION NO. 3345**

A RESOLUTION OF THE CITY OF BRYAN, TEXAS, DECLARING SUPPORT FOR THE COBBLESTONE VILLAGE AND PARK HUDSON SENIOR DEVELOPMENT HOUSING TAX CREDIT APPLICATIONS TO THE TEXAS DEPARTMENT OF HOUSING AND COMMUNITY AFFAIRS FOR THE YEAR 2011; AUTHORIZING THE MAYOR PROTEMPORE TO EXECUTE LETTERS OF SUPPORT; AND PROVIDING AN EFFECTIVE DATE.

WHEREAS, the City of Bryan, Texas ("City") is a home rule municipality duly incorporated and chartered under the Constitution and laws of Texas; and

WHEREAS, the City has the objective of providing for the development of low-to-moderate-income housing for citizens of the City; and

WHEREAS, the construction of affordable rental housing is in accordance with the City of Bryan 2010-2014 Consolidated Plan which demonstrates a need for this type development; and

WHEREAS, Cobblestone Village and Park Hudson Senior, ("Applicants"), share this common goal with the City; and have proposed developments for affordable rental housing located at Highpoint Drive near Briarcrest Drive, Bryan, Brazos County, Texas, for the development named Cobblestone Village, and located at the southwest corner of Cross Park and FM 158, Bryan, Brazos County, Texas, for the development named Park Hudson Senior, respectively; and

WHEREAS, the Applicants have submitted Housing Tax Credit applications to the Texas Department of Housing and Community Affairs (TDHCA) for 2011 Housing Tax Credits;

NOW, THEREFORE, BE IT RESOLVED BY THE CITY COUNCIL OF THE CITY OF BRYAN, TEXAS:

#### SECTION 1

That the City Council of the City of Bryan, Texas, hereby declares support of the applications to the Texas Department of Housing and Community Affairs.

#### **SECTION 2**

That the developments fulfill a need for additional affordable rental housing in accordance with the City of Bryan 2010-2014 Consolidated Plan.

#### SECTION 3

That the Mayor Pro Tempore is authorized to execute the attached letters of support.

#### **SECTION 4**

That this Resolution shall become effective immediately upon adoption.

PASSED, APPROVED AND ADOPTED on this 24th day of March, 2011 at a Special meeting of the City Council of the City of Bryan, Texas, which meeting was held in compliance with the Open Meetings Act, *Texas Government Code* §551.001, et. seq., at which meeting a quorum was present.

ATTEST:

CITY OF BRYAN

Mary Lynne Stratta, City Secretary

Ann Horton, Mayor Pro Tempore

APPROVED AS TO FORM:

Janis K. Hampton, City Attorney

### ORDINANCE NO. 1/52

AN ORDINANCE DESIGNATING A CERTAIN AREA WITHIN THE JURISDICTION OF THE CITY AS A TAX INCREMENT FINANCING DISTRICT TO BE KNOWN AS "REINVESTMENT ZONE NUMBER EIGHT, CITY OF BRYAN, TEXAS", ESTABLISHING A BOARD OF DIRECTORS FOR SUCH REINVESTMENT ZONE, AND OTHER MATTERS RELATING THERETO; REPEALING ALL ORDINANCES OR PARTS OF ORDINANCES IN CONFLICT THEREWITH; PROVIDING A SAVINGS CLAUSE; FINDING AND DETERMINING THAT THE MEETINGS AT WHICH ORDINANCE IS PASSED ARE OPEN TO THE PUBLIC AS REQUIRED BY LAW; AND PROVIDING AN EFFECTIVE DATE.

WHEREAS, the City Council of the City of Bryan, Texas (the "City") has received a petition submitted by the owners of property constituting at least fifty (50) percent of the appraised value of a certain contiguous geographic area within the jurisdiction of the City, requesting the creation of a reinvestment zone by the City, as authorized by the Tax Increment Financing Act, Chapter 311 of the Texas Tax Code, Vernon's Texas Codes Annotated (the "Act"); and

WHEREAS, the City has prepared a preliminary reinvestment zone financing plan, a true and correct copy of which is attached to this Ordinance, and has presented the plan to the governing body of each taxing unit that levies taxes on real property in the proposed reinvestment zone; provided notice to each such taxing unit of the creation of the proposed reinvestment zone; and made a formal presentation to representatives of each such taxing unit pursuant to Section 311.003 of the Act, after receiving waivers from each such taxing unit of the 60 day notice requirement as set forth in Section 311.003(e) of the Act; and

WHEREAS, the preliminary reinvestment zone financing plan provides that the ad valorem taxes of the City constituting its tax increment are to be deposited into the hereinafter created Tax Increment Fund, and that ad valorem taxes of the other taxing units constituting their respective tax increments may also be utilized for the purposes described in the preliminary financing plan; and

WHEREAS, in compliance with the Act, the City has called a public hearing to hear public comments on the creation of the proposed reinvestment zone and its benefits to the City and the property in the proposed reinvestment zone; and

WHEREAS, in compliance with the Act, notice of such public hearing was published in the *Bryan-College Station Eagle*, a daily paper of general circulation in the City, such publication date being not later than seven (7) days prior to the date of the public hearing; and

WHEREAS, such hearing was convened at the time and place mentioned in the published notice, to-wit, on the 15th day of December, 1998, at \_\_\_\_\_ o'clock f.m., at the City Hall of the City, which hearing was conducted and then closed; and

WHEREAS, the City, at such hearing, invited any interested person, or the attorney thereof, to appear and contend for or against the creation of the reinvestment zone, the boundaries of the proposed reinvestment zone, whether all or part of the territory (which is described by the metes and bounds description attached hereto as Exhibit "A" and depicted in the map attached hereto as Exhibit "B") should be included in such proposed reinvestment zone, the concept of tax increment financing and the appointment of a board of directors for the proposed reinvestment zone; and

WHEREAS, all owners of property located within the proposed reinvestment zone and all other taxing units and other interested persons were given the opportunity at such public hearing to protest the creation of the proposed reinvestment zone and/or the inclusion of their property in such reinvestment zone; and

WHEREAS, the proponents of the reinvestment zone offered evidence, both oral and documentary, in favor of all of the foregoing matters relating to the creation of the reinvestment zone, and opponents, if any, of the reinvestment zone appeared to contest creation of the reinvestment zone;

NOW, THEREFORE, BE IT ORDAINED BY THE CITY COUNCIL OF THE CITY OF BRYAN, TEXAS:

SECTION 1: That the facts and recitations contained in the preamble of this Ordinance are hereby found and declared to be true and correct.

SECTION 2: That the City Council, after conducting such hearing and having heard such evidence and testimony, hereby makes the following findings and determinations based on the evidence and testimony presented to it:

- (a) That the public hearing on adoption of the reinvestment zone has been properly called, held and conducted and that notice of such hearing has been published as required by law and delivered to all taxing units overlapping the territory inside the proposed reinvestment zone.
- (b) That creation of the proposed reinvestment zone with boundaries as described in Exhibits "A" and "B" will result in benefits to the City, its residents and property owners, in general, and to the property, residents and property owners in the reinvestment zone.
- (c) That the reinvestment zone, as defined in Exhibits "A" and "B", meets the criteria for the creation of a reinvestment zone as set forth in the Act in that:
  - (1) It is a contiguous geographic area located wholly within the corporate limits of the City.
  - (2) The area is as described in a petition requesting that the area be designated by a reinvestment zone, and that such petition was found to be submitted by the owners of property constituting at least fifty (50) percent of the appraised value of the property in said area according to the most recent certified appraisal roll for Brazos County.
- (d) That the total appraised value of all taxable real property in the proposed reinvestment zone according to the more recent appraisal rolls of the City, together with the total appraised value of taxable real property in

all other existing reinvestment zones within the City, according to the most recent appraisal rolls of the City, does not exceed fifteen (15) percent of the current total appraised value of taxable real property in the City and in the industrial districts created by the City, if any.

- (e) That the proposed reinvestment zone does not contain more than fifteen (15) percent of the total appraised value of real property taxable by a county or school district.
- (f) That the improvements proposed to be implemented in the proposed reinvestment zone will significantly enhance the value of all taxable real property in the proposed reinvestment zone.
- (g) That the development or redevelopment of the property in the proposed reinvestment zone will not occur solely through private investment in the reasonably foreseeable future.

SECTION 3: That the City hereby creates a reinvestment zone over the area described by the metes and bounds in Exhibit "A" attached hereto and depicted in the map attached hereto as Exhibit "B" and such reinvestment zone shall hereafter be identified as "Reinvestment Zone Number Eight, City of Bryan, Texas" (the "Zone" or the "Reinvestment Zone").

SECTION 4: That there is hereby established a board of directors for the Zone which shall consist of nine (9) members. The board of directors of the Zone shall be appointed as follows:

(a) The respective governing bodies of the Bryan Independent School District and Brazos County each may appoint one (1) member to the board; provided, however, that if either the School District or the County waives its right to appoint a member of the board, the City may appoint such board member in its stead. In addition, one (1) member of the board shall be appointed by State Senator Steve Ogden or his designee and one member of the board shall be appointed by the State Representative Fred

Brown or his designee. Under the provisions of Section 311.009(e) of the Act, the remaining members of the board shall be appointed by the Bryan City Council within sixty (60) days of the passage of this Ordinance or within a reasonable time thereafter. The members to the initial board of directors to be appointed by the School District and the County shall be appointed by resolution of the respective governing bodies of the School District and the County within sixty (60) days of the passage of this Ordinance or within a reasonable time thereafter. The members to the initial board of directors to be appointed by the State Representative and the State Senator shall be designated in writing to the City within sixty (60) days of the passage of this Ordinance or within a reasonable time thereafter. All members appointed to the board shall meet eligibility requirements as set forth in the Act.

- (b) The terms of the board members shall be for two years. Each year the City Council shall designate a member of the board to serve as chairperson of the board of directors, for a term of one year that begins on January 1 of the following year. The board may elect from its members a vice-chairperson to serve in the absence of the chairperson or when there is a vacancy in the office of chairperson. The board may elect other officers as it sees fit.
- (c) The board of directors shall make recommendations to the City Council concerning the administration of the Zone. It shall prepare and adopt a project plan and reinvestment zone financing plan for the Zone and must submit such plans to the City Council for its approval. The board of directors shall possess all powers necessary to prepare, implement and monitor such project plan for the Reinvestment Zone as the

City Council considers advisable, including the submission of an annual report on the status of the Zone.

SECTION 5: That the Zone shall take effect on January 1, 1999, and that the termination of the Zone shall occur on December 31, 2019, or at an earlier time designated by subsequent ordinance of the City Council in the event the City determines in its sole discretion that the Zone should be terminated due to insufficient private investment, accelerated private investment or other good cause, or at such time as all project costs and tax increment bonds, if any, and the interest thereon, have been paid in full.

)

SECTION 6: That the Tax Increment Base for the Zone, which is the total appraised value of all taxable real property located in the Zone, is to be determined as of January 1, 1998, the year in which the Zone was designated a reinvestment zone. For detailed information involving the appraised value of the property see attached Exhibit "C".

SECTION 7: That there is hereby created and established a Tax Increment Fund for the Zone which may be divided into such accounts and subaccounts as may be authorized by subsequent resolution or ordinance, into which all Tax Increments, less any of the amounts not required to be paid into the Tax Increment Fund pursuant to the Act, are to be deposited. Any expenditure to be made from the Tax Increment fund in excess of \$15,000, or any contract related thereto, must be approved by the City Council prior to such expenditure being made or contract being executed. The Tax Increment Fund and any accounts or subaccounts are to be maintained in an account at the City's depository bank and shall be secured in the manner prescribed by law for Texas cities. In addition, all revenues from the sale of any property acquired as part of the tax increment financing plan and other revenues to be dedicated to and used in the Zone shall be deposited into such fund or account or sub-account from which money will be disbursed to pay project costs for the Zone or to satisfy the claims of holders of tax increment bonds or notes issued for the Zone.

SECTION 8: That in accordance with the provisions of Section 311.004(c) of the Act, the City Council hereby specifies that the Zone is designated under Section 311.005(a) of the Act. In addition, the City Council further finds that the creation of the Zone and the expenditure of moneys on deposit in the Tax Increment Fund necessary or convenient to the creation of the Zone or to the implementation of the project plan for the Zone constitutes a program to promote local economic development and to stimulate business and commercial activity in the City.

SECTION 9: That if any section, paragraph, clause or provision of this Ordinance shall for any reason be held to be invalid or unenforceable, the invalidity or unenforceability of such section, paragraph, clause or provision shall not affect any of the remaining provisions of this Ordinance.

SECTION 10: This Ordinance shall go into effect immediately upon its final reading.

PRESENTED AND	GIVEN first reading the 15th day of	of December, 1998, at a
regular	meeting of the City Council of the	he City of Bryan, Texas; and given
second reading, passed and	approved on the 16th day of	he City of Bryan, Texas; and given December, 19 <u>98</u> , by
a vote of yeses and _	anoes at a special	meeting of the City Council of the
City of Bryan, Texas.	ð	

ATTEST:

Mary I vine Stratta City Secretary

CITY OF BRYAN

Lonnie Stahler Mayor

APPROVED AS TO FORM:

Michael J. Cosentino, City Attorney

#### PROPERTY (INCLUDING ANY IMPROVEMENTS):

Being all that certain tract or percei of land lying and being situated in the J.W. SCOTT SURVEY, Abstract No. 49 and the RICHARD CARTER SURVEY. Abstract No. 6 in Bryan, Brazos County, Texas, being: (1) Part of the 1530 acres described in the deed from Bert Wheeler's Inc. to M.O. Wheeler, Ltd. recorded in Volume 3008, page 1 of the Official Records of Brazos County, Texas and (2) All of the 111.11 acres described in the deed from Bort Wheeler's, Inc. to M.D. Wheeler, Ltd. recorded in Volume 3008, page 5 of the Official Records of Brazos County; and being more particularly described by metes and bounds as follows:

BEGINNING: at a found concrete monument marking the most southerly culback corner at the intersection of the westerly right-of-way fine of F.M. 60 (based on a variable width right-of-way and recorded in Volume 405, page 623, D.C.D.R.) and the south right-of-way line of F.M. 168 (based on a 100-foot width as described in Volume 131, page 184, B.C.D.R.);

THENCE: 8 25' 28' 10' E (called S 22' 20' 35' E) for a distance of 63,44 feet along the said variable width F.M. 60 right-of-way to a found concrete monument for comer:

THENCE: 797.32 feel in a clockwise direction along the arc of a curve in the northwest right-of-way line of said F.M. 60 (based on a 120-foot width at this location), said curve having a centrel angle of 09° 38′ 16′, a radius of 4740.00 feel, a langerst of 399,60 feet and a long chord bearing 8 37° 21′ 04′ W (called \$ 40° 26′ 39′ W) at a distance of 798,38 feel to a 1/2′ km rod sat for comer, from whence a found concrete monument for reference bears 8 60° 18′ 28′ W at a distance of 0.03 feet;

THENCE: S 42° t0° 12° W [catled \$ 45° 17° 47° W) continuing along said F.M. 60 line for a distance of 3370,82 feet to a set 1/2° from rod for the Point of Curvature of a curve to the right, from whence a found concrete monument for reference bears S 5° 03° 22° E at a distance of 0.38 feet;

**EXHIBIT "A"** 

THENCE: 988.06 feet along the arc of said curve having a central angle of 09° 18' 16', a radius of 6084,43 feet, a langent of 495.12 feet and a long chord boaring S 46° 49' 20' W (called S 49° 66' 55' W) at a distance of 986.97 feet to a set 1/2' fron rod for the Point of Tangency, from whences found concrete monument for reference bears S 47° 39' 57' W at a distance of 1.34 feet;

THENCE: S 51\* 28' 28' W (called S 54\* 35' 03' W) for a distance of 300.00 feet to a set 1/2' km rod an angle point in said F.M. 60 right-of-way line, from whence a found concrete monument for reference bears N 63\* 33' 34' E at a distance of 2.97 feet;

THENCE: S 54° 20' 12° W (catted S 57° 27° 47° W) along a width transition in the said F.M. 50 right-of-way for a distance of 300.37 feet to a 1/2° from rod set for corner, from whence a found concrete monument for reference bears S 22° 40° 33° W at a distance of 0.53 feet;

THENCE: 8 61° 26° 27° W (called S 54° 36° 03° W) along the F.M. 60 right-of-way (based on a 150-foot width) for a distance of 160,69 feet to a found 1/2° from rod marking the east corner of the Jim Sowell Construction Co., Inc. 145.00 acre tract described in Volume 2653, page 316;

THENCE: along the common line of this tract and the northeast lines of the said 145.00 acre tract for the following four (4) calls:

N 38\* 31\* 18\* W for a distance of 1254.02 feet (called N 38\* 32\* 35\* W - 1253.73\*) to a found 1/2\* Iron rod for comer;

2. 8 42" 28" 58" W for a distance of 903,18 feet (called \$ 42" 28" 06" W - 903.20") to a found 1/2" fron rod for comer;

3. "N 48" 47" 49" W for a distance of 511,14 feet (called N 48" 47" 54" W - 511,12") to a found 1/2" iron rod for comer and

4. N 41° 38° 45° W for a distance of 819,13 feet (cafled N 41° 39° 43' W - 820,05") to a 12° creesete post fence corner, said fence corner also marking the south corner of the 147,13 acre John A. Bradshaw tract as recorded in Volume 784, page 640 (O.R.B.C.);

THENCE: N 42° 03° 11° E (called N 45° 10° 27° E) along the said 147.13 acre Bradshaw tract, at 1581,68 feet pass a found concrete monument marking the south corner of Copperfield Drive right-of-way (based on an 80-foot width), and continuing along said line for a total distance of 2727.01 feet (called 2727.18°) to a found 1/2° from rod at an angle point in the southeast line of Lot 1, Block 1, Tillany Park Subdivision as recorded in Volume 2146, page 160, (O.R.B.C.);

THENCE: continuing along said Titlany Park Subdivision for the following three (3) calls:

1. N 23° 20' 32° E (called N 26° 27' 48° E) for a distance of 181.47 feet to a found 1/2° ken red for corner.

 N 09° 39° 29° W (called N 06° 32° 13° W) for a distance of 995,00 feet to a found 1/2° iron rod for corner, and

3. N 44° 20' 32' E (called N 47° 27' 48' E) along said line, at 309.48 leet pass a found 1/2' fron rod marking the common east comer of Lots 11 and 12, Block 1 of said Titiany Park Subdivision and continuing along said subdivision line for a total distance of 737.36 feet (called 740.25') to a set 1/2' fron rod for corner, said fron rod also being in the beforementioned south right-of-way line of F.M. 158 and from whence a fence comer for reference bears N 16' 32' 19' W at a distance of 5.01 feet;

THENCE: 109.84 feet in a counter-clockwise direction along the arc of a curve in said F.M. 158 line, said curve having a central angle of 04° 14′ 44′, a radius of 1482.38 feet, a tangent of 54.85 feet and a long chord bearing S 59° 08′ 08′ 08′ 0 a distance of 109.82 lest to a 1/2′ fron rod set for the Point of Tangency;

THENCE: S 71° 15' 30' E (called S 68' 39' E) for a distance of 201.42 feel to a set 1/2' from rod for comer, said from rod also marking the northwest corner of the City of Bryan 4,697 acre tract described in Volume 338, page 167 (B.C.O.R.);

THENCE: S 18" 25" 44" W (called S 21" 47" 51" W) for a distance of 462,00 feet along the northwest line of said 4,697 acre tract to a set 1/2" fron fod for comer;

THENCE: S 71° 21° 37° E (called S 67° 59° 30° E) for a distance of 448.52 feet along the southwest line of said 4.697 acre tract to a set 1/2° fron rod comer;

THENCE: N 18° 26' 31° E (called N 21° 48' 32° E) for a distance of 461,25 feet along the southeast line of said 4,697 acro tract to a set 1/2° fron rod for comer, said fron rod also being in the beforementioned south line of F.M. 168 right-of-way:

THENCE: 348.11 feet in a counter-clockwise direction along the arc of a curve in said F.M. 158 line, said curve having a central angle of 66° 60° 34°, a radius of 2914.79 feet, a tangent of 174.26 feet and a long chord bearing 8 76° 00° 10° E, at a distance of 347.91 feet to a set 1/2° from rod for the Point of Tengency;

THENCE: 8 76° 25' 27" E for a distance of 4.76 feet (called \$ 76° 00' E - 7.9') to a set 1/2" from rod for the Point of Curvature of a curve to the left;

THENCE: 364.59 feet along the arc of said curve having a central angle of 97° 10° 00°, a radius of 2914.79 feet, a langent of 182.53 feet and a long chord bearing S 82° 00° 27° E at a distance of 364.35 feet to a set 1/2° fron rod for the Point of Tangancy:

THENCE: S 85° 35' 27' E continuing along said F.M. 168 fine for a distance of 527.97 feet (called S 63° 50' E • 467.4') to a set 1/2' iron rod for the Point of Curvature of a curve to the right;

THENCE: 25.13 feet along the arc of sald curve having a central angle of 00° 15° 13°, a radius of 5679.58 feet, a tangent of 12.67 feet and a long chord bearing S 85° 27° 51° E at a distance of 25.13 feet to a sal 1/2° fron rod for the Point of Tangency;

THENCE: S 85° 20' 13' E for a distance of 1018,99 feet [called S 82° 37' E - 1136.4'] to a set 1/2' fron rod for the Point of Curvature of a curve to the right;

THENCE: 214.50 feet along the arc of said curve having a central angle of 02° 09° 50°, a radius of 6879,58 feet, a tangent of 107.26 feet and a long chord bearing \$ 84° 15° 18° E at a distance of 214,49 feet to a set 1/2° from rod for the Point of Yangency;

THENCE: S 83° 10° 23° E (called S 80° 32° E) continuing along said F.M. 158 line for a distance of 926.52 feet to the POINT OF BEGINNING and containing 351.933 acres of land, more or less.

#### SAVE AND EXCEPT:

Being all that certain tract or percei of land lying and being situated in the J.W. SCOTT SURVEY, Abstract No. 49 and the RICHARD CARTER SURVEY, Abstract No. 8 in Bryan, Brazos County, Texas, being: (1) Part of the 1530 acres described in the deed from Bert Whoeler's, Inc. to M.D. Wheeler, Ltd. recorded in Volume 3008, page 1 of the Olicial Records of Brazos County (O.R.B.C.) and (2) Part of the 111.11 acres described in the deed from Bert Whoeler's, Inc. to M.D. Wheeler, Ltd., recorded in Volume 3008, page 5 of the Olicial Records of Brazos County (O.R.B.C.) and being more particularly described by motes and bounds as follows:

BEGINNING: et a found 1/2° kon rod marking the east corner of the Jim Sowell Construction Co., Inc. 145.00 acre tract described in Yolume 2653, page 318 (O.R.B.C.), said corner also being in the northwest right-of-way line of F.M. 60 (based on a 150-joot width and recorded under County Clerk's File No. 149523);

THENCE: N 38\* 31\* 16\* W along the northeast line of said 145.00 acre tract for a distance of 849.25 feet for corner.

THENCE: N 08° 43' 32' E for a distance of 1636,15 foot for comer,

THENCE: S 83° 32' 04" E for a distance of 135.17 (set to the Point of Curvature of a curve to the right;

THENCE: 1121,69 feet along the arc of sald curve having a central angle of 35° 42' 16', a radius of 1800,00 feet, a tangent of 679,73 feet and a long chord bearing S 65° 40' 56' E at a distance of 1103,63 feet to the Point of Tangency;

THENCE: S 47" 49" 48" E for a distance of 600,00 feet for corner in the beforesald nontineest right-of-way line of F.M. 60;

THENCE: S 42\* 10\* 12\* Walong said F.M. 80 line for a distance of 155.80 leet to the Point of Curvature of a curve to the right;

THENCE: 988,05 feet along the arc of said curve having a central angle of 09° 18° 16°, a radius of 5084.43 feet, a tangent of 495.12 feet and a long chord bearing S 45° 49° 20° W (called S 49° 56' 55' W) at a distance of 986.97 feet to a set 1/2° from rod for the Point of Tangency;

THENCE: S 61° 28' 26' W (called S 64' 36' 03' W) for a distance of 300.00 lest to a set 1/2' from rad at an angle point in said F.M. 60 right-of-way line;

THENCE: S 54° 20° 12° W (called \$ 57° 27° 47° W) along a width transition in the said F.M. 60 right-of-way for a distance of 300.37 feet to a 1/2° fron rod sat for comer.

THENCE: S 51° 28' 27' W (called S 54° 36' 03' W) continuing along the F.M. 60 right-of-way for a distance of 160.59 feet to the POINT OF BEGINNING and containing 52.500 acres of land, more or less.

#### FURTHER SAVE AND EXCEPT:

Being all that certain tract or parcel of land lying and being situated in the J.W. SCOTT SURVEY, Abstract No. 49 in Bryan, Brazos Courny, Texas, being: (1) Part of the 1530 acras described in the deed from Bert Wheeler's, Inc. to M.D. Wheeler, Ltd. recorded in Volume 3008, page 1 of the Official Records of Brazos Courny (O.P.B.C.) and (2) Part of the 111.11 acres described in the deed from Bert Wheeler's, Inc. to M.D. Wheeler, Ltd., recorded in Volume 3008, page 5 of the Official Records of Brazos Courny (O.P.B.C.) and being more particularly described by metes and bounds as follows:

COMMENCING: at a found concrete monument marking the most southerly cutback comer at the intersection of the westerly right-of-way line of F.M. 60 (based on a variable width right-of-way and recorded under County Clerk's File No. 149523) and the south right-of-way line of F.M. 156 (based on a 100-loot width as described in Volume 131, page 184 of the Brazos County Deed Records (8.C.D.R.);

THENCE: 797.32 lest in a clockwise direction along the arc of a curve in the northwest right-of-way line of said F.M. 60 (based on a 120-foot width at this location), said curve having a central angle of 09° 38° 18°, a radius of 4740.00 feet, a langem of 399.60 feet and a long chord bearing S 37° 21° 04° W (celled S 40° 28° 39° W) at a distance of 795.38 feet to a 1/2° fron rod set for corner.

from whence a found concrete monument for reference bears \$ 68° 16' 28' W at a distance of 0.60 feet;

THENCE: S 42° 10' 12' W (called S 45° 17' 47' W) continuing along said F.M. 60 line for a distance of 642.83 feet to the POINT OF BEGINNING of this 50.000 acre tract;

THENCE: S 42° 10' 12' W continuing along said F.M. 60 line for a distance of 1250.00 feet for the most southerly corner of this 50.000 acre tract;

THENCE: Into the interior of the said 1500 acre and the 111.11 acre tracts for the following three (3) calls:

- (1) N 47\* 49' 48' W for a distance of 1845,83 lest,
- (2) N 42" 10" 12" E for a distance of 1109,92 feet and
- (3) S 52" 10" 12" E for a distance of 1851.13 feet to the POINT OF BEGINNING and containing 50,000 acres of land, more or less.

#### RESERVATIONS FROM AND EXCEPTIONS TO CONVEYANCE AND WARRANTY:

- (1) Right-of-Way Essement from H. P. Dansby Estate to Magnolla Pipe Line Co., Inc., dated October 29, 1948, recorded in Volume 127, page 422. Daed Records of Brazos County, Texas; defined as a 60 wide essement in Partial Release Agreement dated March 24, 1981, recorded in Volume 111, page 571, Release Records of Brazos County, Texas; and as shown on survey plat dated August 24, 1998, prepared by Michael R. McClure, Registered Professional Land Surveyor, State of Texas, No. 2659.
- (2) Right-of-Way Easement from R.H. Carroll, et ux to Magnolla Pipe Une Co., Inc., dated October 30, 1946, recorded in Volume 127, page 423, Deed Records of Brazos County, Texas; defined as a 50' wide easement in Partial Retease Agreement dated August 17, 1998, recorded in Volume 3231, page 196, Official Records of Brazos County, Texas; and as shown on survey plat dated August 24, 1998, prepared by Michael R. McClure, Registered Professional Land Surveyor, State of Texas, No. 2859.
- (3) 20' Easement, parallel to FM 158, from Bert Wheeler's Beverage Stores, inc. to Wixon Water Supply Corp., dated November 1, 1971, recorded in Volume 310, page 118, Deed Records of Brazos County, Texas; and as shown on survey plat dated August 24, 1998, prepared by Michael R. McClure, Registered Professional Land Surveyor, State of Texas, No. 2859.
- (4) Alghi-of-Way Essement from Robert L. Carroll, et ux to Texas Municipal Power Agency, dated June 28, 1979, recorded in Volume 427, page 106, Deed Records of Brazos County, Texas; and as shown on survey pist dated August 24, 1998, prepared by Michael R. McClure, Registered Professional Land Surveyor, State of Texas, No. 2859.
- (5) Right-of-Way Easement from Bert Wheeler's, Inc. to Texas Municipal Power Agency, dated March 1, 1985, recorded in Volume 773, page 402, Official Records of Brazos County, Texas; and as shown on survey plat dated August 24, 1998, prepared by Michael R. McClure, Registered Professional Land Surveyor, State of Texas, No. 2859.
- (6) 30' Right-of-Way Easements from Bert Wheeler's, Inc. to Ferguson-Burteson County Gas Gethering System, dated July 14, 1992, recorded in Volume 1722, page 336, and Volume 1723, pages 7 and 11. Official Records of Brazos County, Texas; and as shown on survey plat dated August 24, 1998, prepared by Michael R. McClure, Registered Professional Land Surveyor, State of Texas, No. 2859.

ر .'

- (7) 80° Drainage Easement from Bert Wheeler Beverage Stores, Inc. to the City of Bryan, dated June 11, 1993, recorded in Volume 1821, page 262, Official Records of Brazos County, Texas; and as shown on survey plat dated August 24, 1998, prepared by Michael R. McClure, Registered Professional Land Surveyor, State of Texas, No. 2659.
- (8) 30' Public Utility Easement from Bert Wheeler Beverage Stores Inc. to the City of Bryan, dated June 11, 1993, recorded in Volume 1821, page 285, Official Records of Brazos County, Texas; and corrected in Instrument August 24, 1993, recorded in Volume 1890, page 295, Official Records of Brazos County, Texas; and as shown on survey plat dated August 24, 1998, prepared by Michael R. McClure, Registered Professional Land Surveyor, State of Texas, No. 2859.
- (9) 50' Orainage Easement from Bert Wheeler Baverage Stores, Inc. to the City of Bryan, dated June 11, 1993, recorded in Volume 1821, page 268, Official Records of Brazos County, Texas; and as shown on survey plat dated August 24, 1998, prepared by Michael R. McClure, Registered Professional Land Surveyor, State of Texas, No. 2859.
- (10) 30' Public Utility Easement from Bert Wheeler Beverage Stores, Inc. to the City of Bryan, deted June 11, 1993, recorded in Volume 1821, page 271, Official Records of Brazos County, Texas; and as shown on survey plat dated August 24, 1998, prepared by Michael R. McClure, Registered Professional Land Surveyor, State of Texas, No. 2859.
- (11) 20° Public Ullity Easement from Bert Wheeler Beverage Storés, Inc. to the City of Bryan, dated November 9, 1993, recorded in Volume 1989, page 16, Official Records of Brazos County, Texas; and as shown on survey plat dated August 24, 1998, prepared by Michael R. McCkire, Registered Professional Land Surveyor, State of Texas, No. 2859.
- [12] 5' Easement and Right-of-Way, parallel to FM 60, from Bert Wheeler's, Inc. to GTE Southwest incorporated, dated October 20, 1994, recorded in Volume 2276, page 283, Official Records of Brazos County, Taxas; and as shown on survey plat dated August 24, 1998, prepared by Michael R. McClure, Registered Professional Land Surveyor, State of Texas, No. 2859.
- (13) 20' Right-of-Way Easement, parallel to FM 158, from M.D. Wheeler, Ltd. to The City of Bryan, dated July 15, 1998, recorded in Volume 3192, page 318, Official Records of Brazos County, Texas; and as shown on survey plat dated August 24, 1998, prepared by Michael R. McChire, Registered Professional Land Surveyor, Stale of Texas, No. 2859.
- (14) 150' Right-of-Way Easement from M.D. Wheeler, Ltd. to The City of Bryan, dated July 15, 1998, recorded in Volume 3192, page 322, Official Records of Brazos County, Texas; and as shown on survey plat dated August 24, 1998, prepared by Michael R. McClure, Registered Professional Land Surveyor, State of Texas, No. 2859.
- (15) 40' Electrical Easement, parallel to FM 158, from M.D. Wheeler, Ltd. to The City of Bryan, dated July 15, 1998, recorded in Volume 3192, page 328, Official Records of Brazos County, Texas; and as shown on survey plot dated August 24, 1998, propered by Michael R. McCluro, Registered Professional Land Surveyor, State of Texas, No. 2859.
- (15) 20' Right-ol-Way Easement, parallel to FM 50, from M.D. Wheeler, Ud. to The City of Bryan, dated July 15, 1998, recorded in Volume 3192, page 334, Official Records of Brazos County, Texas; and as shown on survey plat dated August 24, 1998, prepared by Michael R. McClure, Registered Professional Land Surveyor, State, of Texas, No. 2859.

٠.,

- (17) 20' Right-ol-Way Essement from M.D. Wheeler, Lid. to The Chy of Bryan, dated July 15, 1998, recorded in Volume 3192, page 340, Official Records of Branos County, Texas; and as shown on survey plat dated August 24, 1998, prepared by Michael R. McClure, Registered Professional Land Surveyor, State of Texas, No. 2859.
- (18) Service utilities as shown on survey plat dated August 24, 1998, prepared by Michael R. McClure, Registered Professional Land Surveyor, State of Texas, No. 2859.
- (19) Royalty reservation in Deed from The Carroll Family Partnership, et al to Bert Wheeler's, Inc. executed August 31, 1983 as to be effective September 12, 1983, recorded in Volume 602, page 781, Official Records of Brazos County, Texas; corrected in instrument dated July 14, 1992, recorded in Volume 1552, page 206, Official Records of Brazos County, Toxas,
- (20) Mineral and/or Royalty Deed from Haltie Caldwell to M. F. Dansby, dated August 21, 1929, recorded in Volume 75, page 299, Deed Records of Brazos County, Texas.
- (21) Mineral and/or Royalty Deed from Hattle Caldwell to Roy W. Nunn, acknowledged June 28, 1930, recorded in Volume 77, page 572, Deed Records of Brazos County, Texas.
- (22) Mineral Deed from Bert Wheeler's, Inc. to M. D. Wheeler, Ltd., dated December 19, 1997, recorded in Volume 3007, page 327, Official Records of Brazos County, Texas.
- (23) Estate created by Oil and Ges Lease from Bert Wheeler's, Inc. a/Wa Bert Wheeler, Inc. to J.L. Schnelder and Company, dated April 5, 1991, recorded in Volume 1248, page 279, Official Records of Brazos County, Texas; Amended and ratified in Instruments recorded in Volume 1439, page 74; Volume 1469, page 182; Volume 1552, page 208; and Volume 1579, page 280, Official Records of Brazos County, Texas.
- (24) All oil, gas and other minerals in and under the herein described properly, together with any rights of ingress and egress, mining or drilling privileges heretofore reserved or conveyed by predecessors in title.
- (25) SAVE AND EXCEPT, Grantor hereby reserves unto itself, its successors and assigns, all of the oil, gas and other minerals in, on and under end that may be produced from the above described property, provided however, Grantor hereby waives and releases unto Grantee any and all rights of Grantor, Grantor's successors and assigns, in and to the surface of the subject property and the right of logress, egress and regress on over or across the surface of the above described property for any purposes whatsoever, including the purposes of inking for or conducting any operations for oil, gas or other minerals or using the same for slorage or for the transporting of oil, gas and other minerals. Further, Grantor covenants and agrees for itself, its successors and assigns that when the existing wells are plugged there will be no further surface activity of any kind and any and all future leases will not provide for any surface use whatsoever.

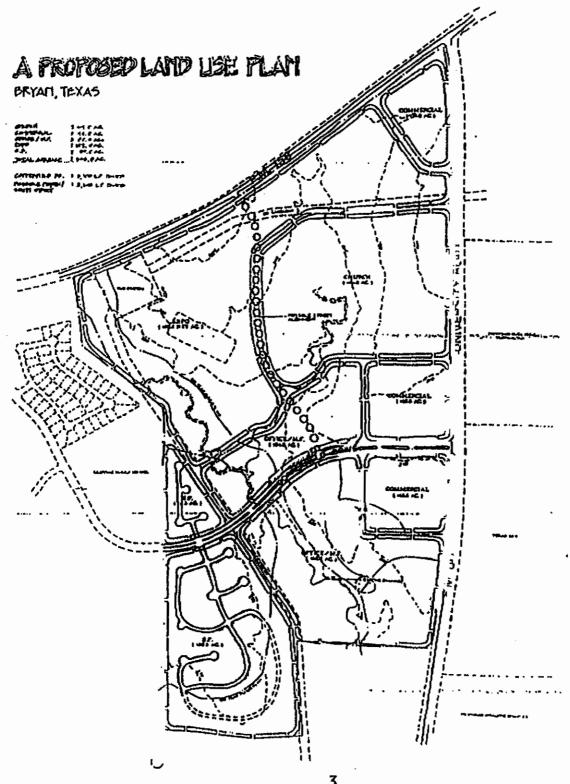


EXHIBIT."B'

Brazos County Appraisal District 1673 Briancrest Dr., Sulie A-101 Bryan, Texas 77802 (409) 774-4100 Fax (409) 774-4196



Gerald L. "Buddy" Winn Chief Apprehia

November 13, 1998

By Paccimile to:

409-361-3895

Mr. Tom Coyle Director of Development Services P. O. Box 1000 Bryan, TX 77808

Re: J51.933 acres, J. W. Scott Abat. 49; Proposed Tax Increment Finance Zone - Painvestment Zone #8 R13531; 0004901-0043-0000 R103319; 0004901-0043-0010 R103320; 0004901-0043-0020

Dear Hr. Coyle:

I have reviewed the records of the Brazos County Appraisal District concerning the above described property. Tentative values, as of January 1, 1999, for these properties are as follows:

R13531 t	249.433acs farm bldg	Market Value \$1,746,030 \$ 800	Taxable Value \$29,930 (ag value) 800
	Total	\$1,746,830	\$30,730
R103319	52.50 aca	\$ 367,500	\$ 6,300
•••	Total	\$ 367,500	\$ 6,300
R103320	50.00 acs	\$ 250,000	\$ 6,000
	Total	360,000	\$ 6,000
	TOTAL FOR ZONE	\$2,463,530	\$43,030

It is my understanding that an investment zone created during 1998 would take effect on January 1, 1999 (is the year following the year in which to ordinance is adopted) per Section 311.004(a)(J). Therefore, the 1999 value of the zone will determine the base year value from which captured value amounts will be calculated in future years as per Section 311.012(c).

EXHIBIT "C"

Please bear in mind that 1999 values are proliminary at this time. This is a reappraisal year for this type property and the appraisers are still working on site inspections and value analysis.

If you need any additional information, I may be reached at the above telephone number.

Sincerely,

Hary Landreth, RPA Administrative Assistant

explicit behind the period of 